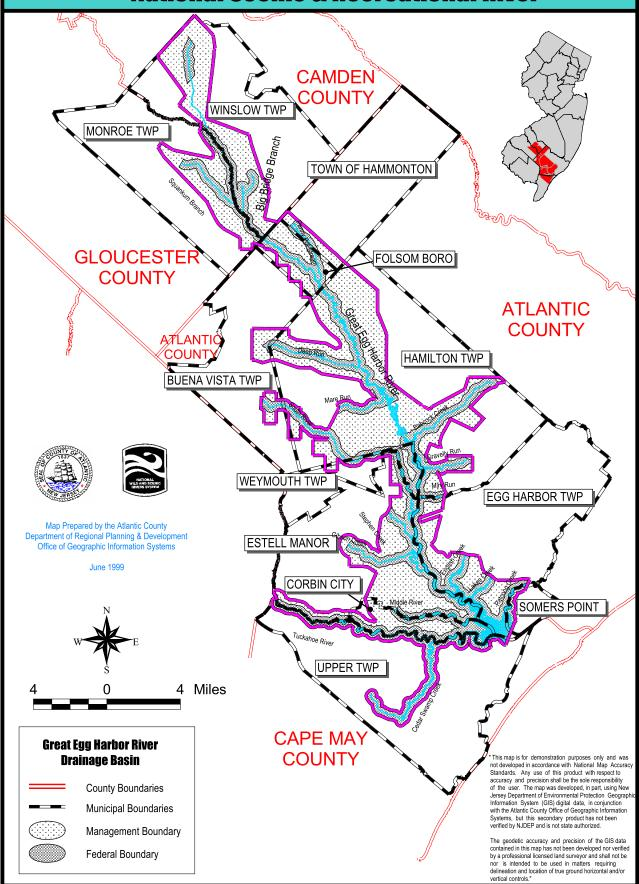
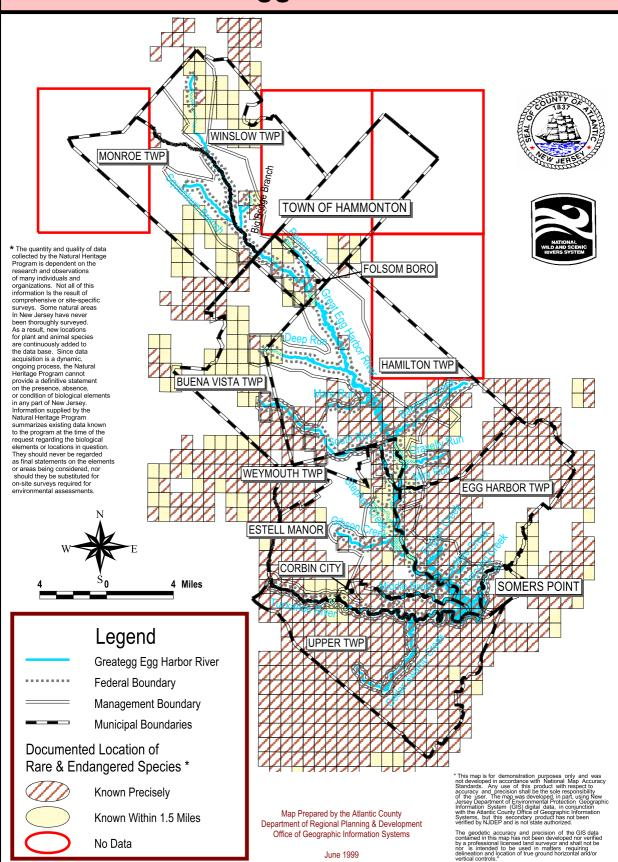
Great Egg Harbor National Scenic & Recreational River



Rare & Endangered Species Great Egg Harbor River

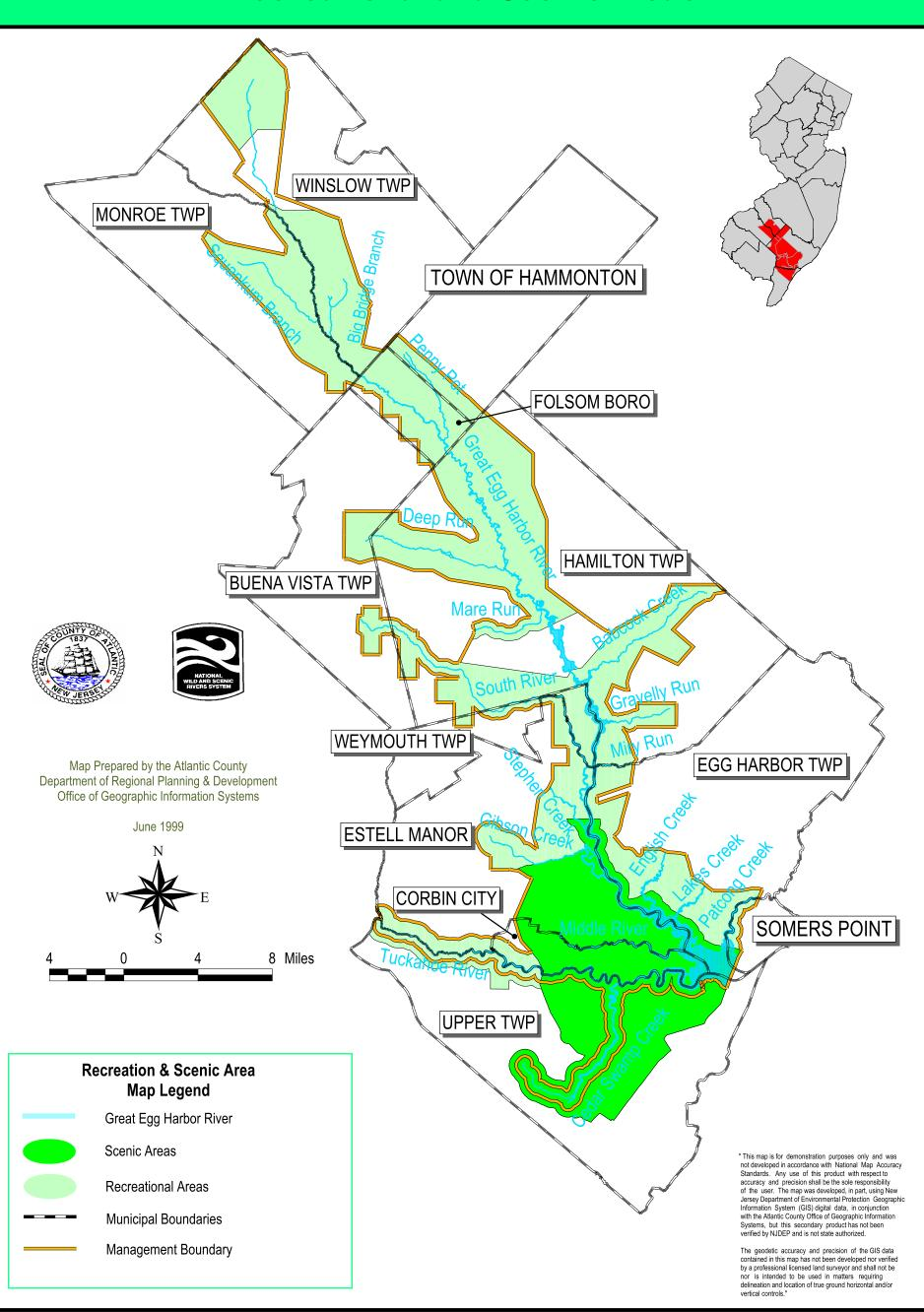


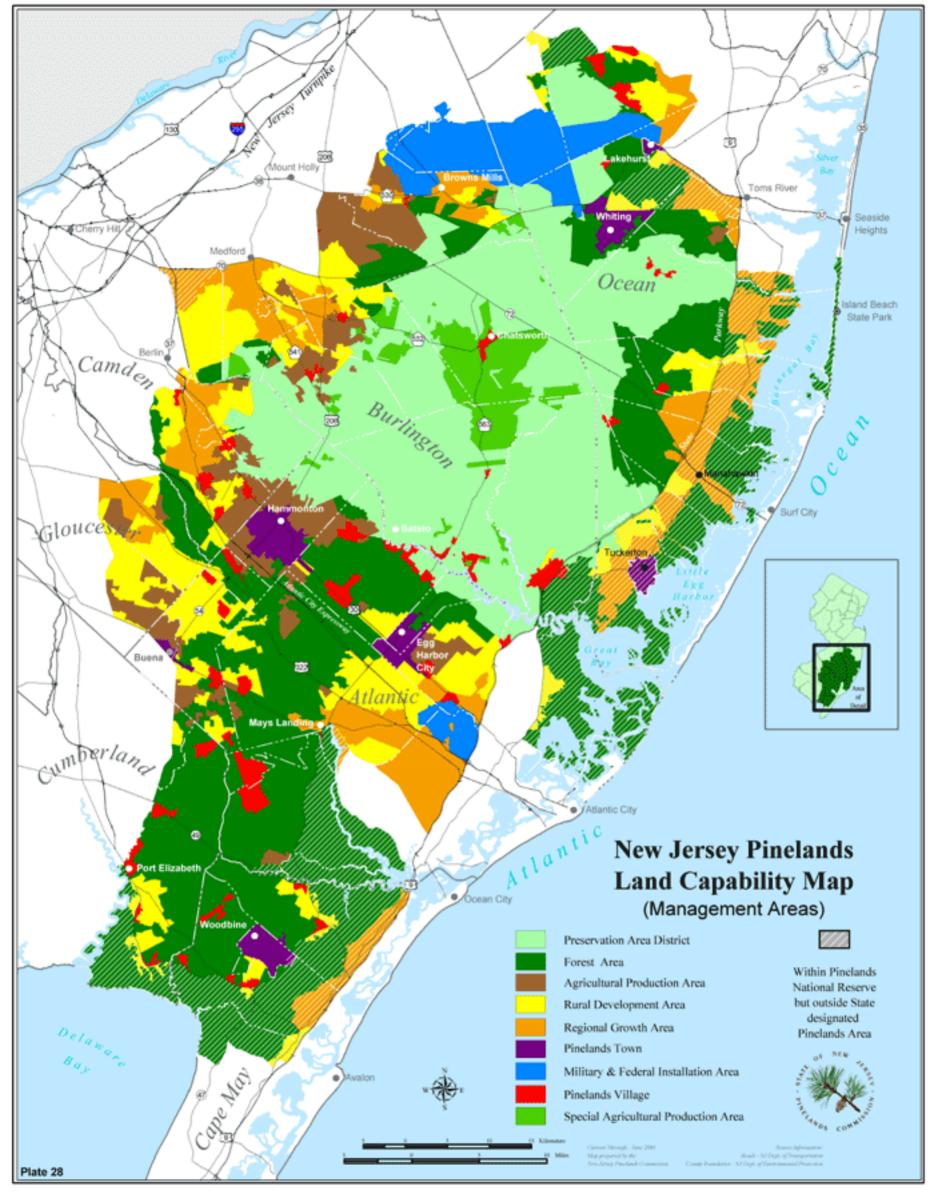
Rare & Endangered Species Great Egg Harbor River

The quantity and quality of data collected by the Natural Heritage Program is dependent on the research and observations of many individuals and organizations. Not all of this information Is the result of comprehensive or site-specific surveys. Some natural areas In New Jersey have never been thoroughly surveyed. As a result, new locations for plant and animal species are continuously added to the database. Since data acquisition is a dynamic, ongoing process, the Natural Heritage Program cannot provide a definitive statement on the presence, absence, or condition of biological elements in any part of New Jersey. Information supplied by the Natural Heritage Program summarizes existing data known to the program at the time of the request regarding the biological elements or locations in question. They should never be regarded as final statements on the elements or areas being considered, nor should they be substituted for on-site surveys required for environmental assessments.

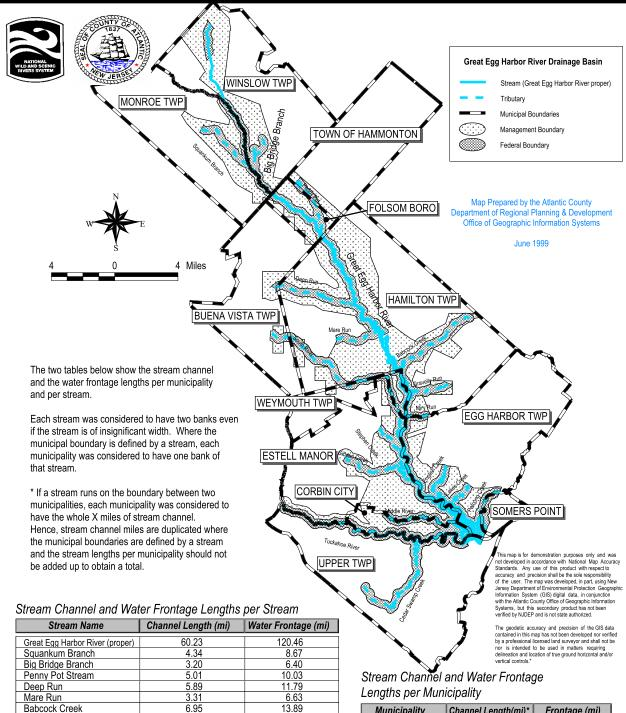
* NOTE: This is not a complete map of rare and endangered species habitat for this area. It reflects data on known occurrences compiled as of OCTOBER 1997. It includes both historically and recently documented habitat. Additional occurrences may be found on unsurveyed habitat. For more information contact the Office of Natural Lands Management CN404, Trenton, NJ 08625.

Great Egg Harbor River Recreational and Scenic Areas





Channel Length and Water Frontage Great Egg Harbor River



5.03

3.18

30.28

5.23

14.97

8.19

5.30

11.85

34.71

18.40

321.53

Gravelly Run

South River

Stephen Creek

Gibson Creek

English Creek Lakes Creek

Middle River Patcong Creek

Tuckahoe River Cedar Swamp Creek

Great Egg Harbor (total)

Miry Run

2.52

1.59

15.14

2.62

7.49

4.09

2.65

5.92

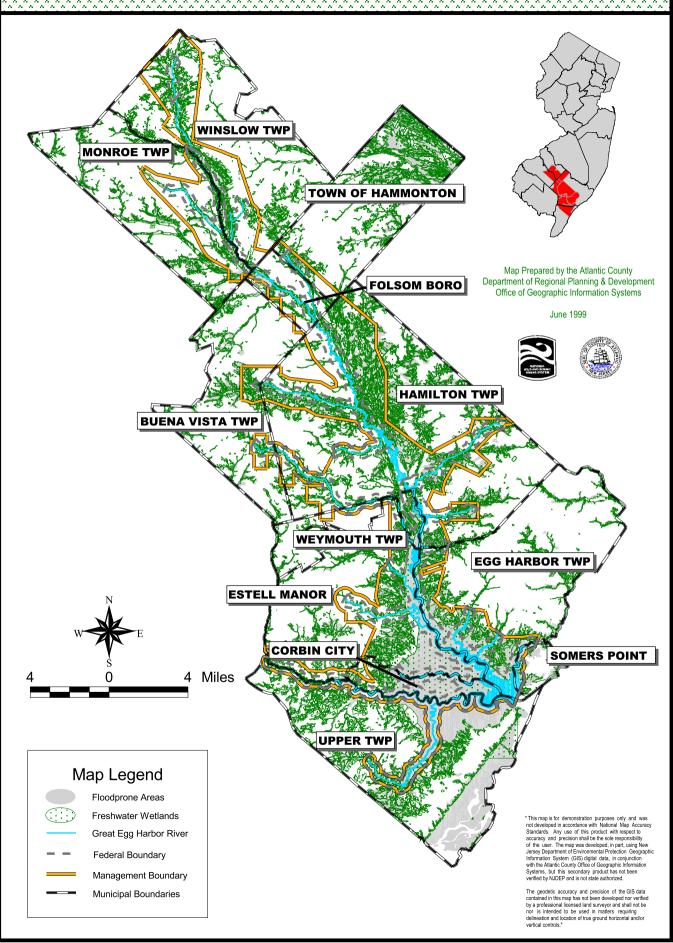
17.36

9.20

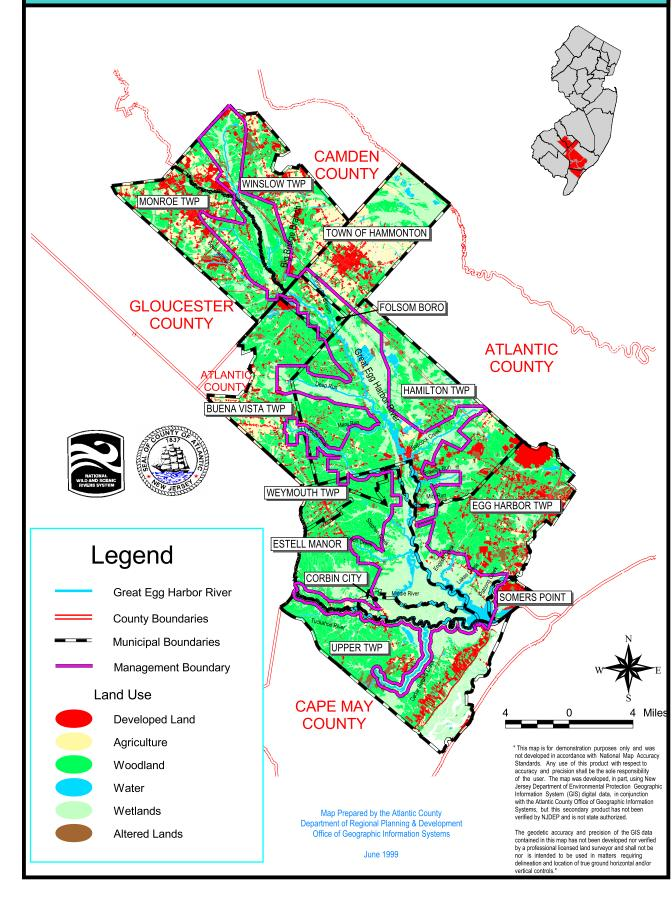
160.76

Municipality	Channel Length(mi)*	Frontage (mi)
Buena Vista Twp	1.67	3.35
Egg Harbor Twp	25.13	31.89
Estell Manor	38.87	50.81
Folsom Boro	8.89	17.77
Hamilton Twp	52.53	98.16
Hammonton	2.53	5.07
Monroe Twp	13.24	17.58
Somers Point	3.69	3.69
Upper Twp	28.08	37.27
Weymouth Twp	9.32	10.53
Winslow Twp	17.65	26.39
Corbin City	19.01	19.01

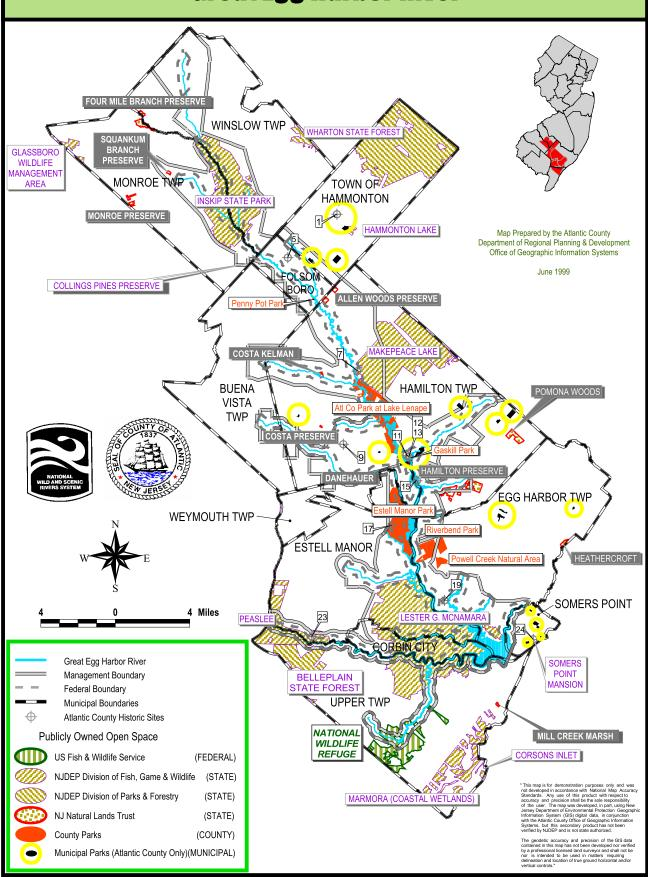
Wetlands and Flood Prone Areas Great Egy Harbor Scenic & Recreational River



Generalized Land-use Great Egg Harbor River



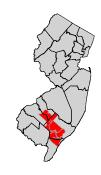
Publicly Owned Open Space and Historic Sites Great Egg Harbor River



Publicly Owned Open Space and Historic Sites Great Egg Harbor River







No.	Historic Sites (Atlantic County only)		
1	William L. Black House		
5	Jacobus Evangelical Lutheran Church		
7	Weymouth Furnace		
9	Balic Winery		
11	Mays Landing Presbyterian Church		
12	Samuel Richards Hotel		
13	American Hotel		
15	Schooner Weymouth Wreck		
17	Estellville Glassworks District		
19	Captain Jeffreys Burial Marker		
23	Head of River Church		
24	Somers Mansion		

		Agency
Park	43.95	Atlantic County
Park	1811.09	Atlantic County
Park	8.82	Atlantic County
Park	63.25	Atlantic County
Park	5.20	Atlantic County
Park	1708.06	Atlantic County
Park	0.57	Atlantic County
Park	20.85	Atlantic County
Park/Open Space	148.78	Atlantic County
Park	457.29	Atlantic County
Park	203.25	Atlantic County
Park	0.65	Atlantic County
Park	3.41	Atlantic County
PRESERVE	79.11	NJ Natural Lands Trust
STATE FOREST	10163.60	NJDEP Division of Parks & Forestry
PRESERVE	5.71	NJ Natural Lands Trust
STATE PARK	136.92	NJDEP Division of Parks & Forestry
PRESERVE	4.67	NJ Natural Lands Trust
PRESERVE	4.49	NJ Natural Lands Trust
PRESERVE	23.25	NJ Natural Lands Trust
PRESERVE	9.44	NJ Natural Lands Trust
PRESERVE	158.54	NJ Natural Lands Trust
WILDLIFE MANAGEMENT AREA	2341.46	NJDEP Division of Fish, Game & Wildlife
PRESERVE	476.06	NJ Natural Lands Trust
MISC	96.00	NJDEP Division of Parks & Forestry
PRESERVE	49.34	NJ Natural Lands Trust
WILDLIFE MANAGEMENT AREA	14462.81	NJDEP Division of Fish, Game & Wildlife
WILDLIFE MANAGEMENT AREA	7190.25	NJDEP Division of Fish, Game & Wildlife
WILDLIFE MANAGEMENT AREA	2480.32	NJDEP Division of Fish, Game & Wildlife
PRESERVE	12.55	NJ Natural Lands Trust
PRESERVE	55.40	NJ Natural Lands Trust
NATIONAL WILDLIFE REFUGE	2428.25	US Fish & Wildlife Service
WILDLIFE MANAGEMENT AREA	19213.50	NJDEP Division of Fish, Game & Wildlife
PRESERVE	176.47	NJ Natural Lands Trust
HISTORIC SITE	0.58	NJDEP Division of Parks & Forestry
PRESERVE	16.60	NJ Natural Lands Trust
STATE PARK	100682.11	NJDEP Division of Parks & Forestry
WILDLIFE MANAGEMENT AREA	7053.20	NJDEP Division of Fish, Game & Wildlife
	Park Park Park Park Park Park Park Park	Park 1811.09 Park 8.82 Park 63.25 Park 5.20 Park 1708.06 Park 0.57 Park 20.85 Park/Open Space 148.78 Park 457.29 Park 203.25 Park 0.65 Park 3.41 PRESERVE 79.11 STATE FOREST 10163.60 PRESERVE 5.71 STATE PARK 136.92 PRESERVE 4.67 PRESERVE 4.49 PRESERVE 9.44 PRESERVE 9.44 PRESERVE 158.54 WILDLIFE MANAGEMENT AREA 2341.46 PRESERVE 49.34 WILDLIFE MANAGEMENT AREA 14462.81 WILDLIFE MANAGEMENT AREA 14462.81 WILDLIFE MANAGEMENT AREA 2480.32 PRESERVE 55.40 NATIONAL WILDLIFE REFUGE 2428.25 WILDLIFE MANAGEMENT AREA 19213.50

Great Egg Harbor River Resource Protection Area

