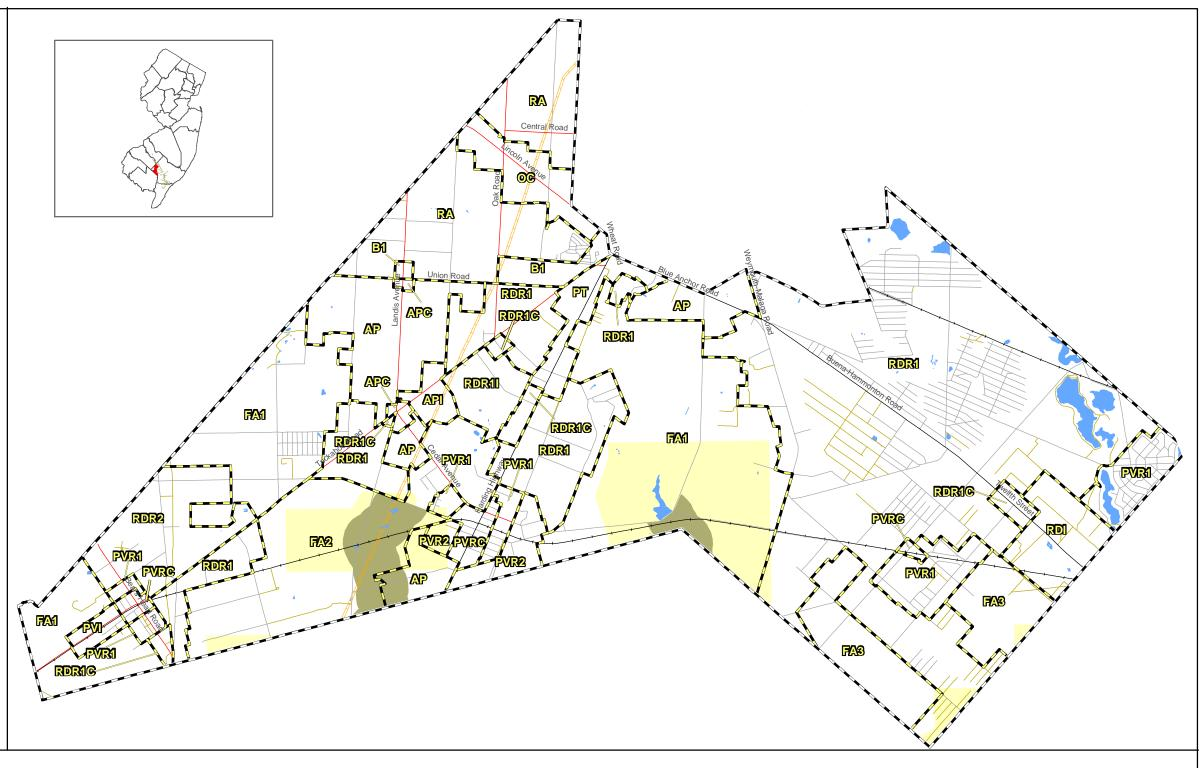


ZONE	DESCRIPTION
AP	Agricultural Production
APC	Agricultural Production Commerce
API	Agriculural Industrial
B1	Business
FA2	Forested Area
FA3	20 acres (min)
OC	Office Campus District
PT	Pinelands Town
PVI	Pinelands Village Industrial
PVR1	Pinelands Village Residence 2.5 Acre
PVR2	Pinelands Village Residence 5 Acre
PVRC	Pinelands Village Residence/Commerce
RA	Residence/Agriculture
RDI	Rural Development Exclusive Industry
RDR1	Rural Development Residence
RDR1C	Rural Development Residence/Commerce
RDR1I	Rural Development Residence/Industry
RDR2	Rural Development Residence



Map Prepared by the Atlantic County
Department of Regional Planning & Development
Office of Geographic Information Systems
In Cooperation with the National Park Service

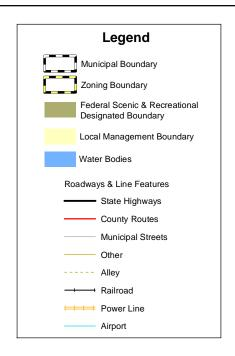
Joseph Maher - Department Head Barry Hackett - Director of GIS Prepared October 1997 Printed July 2004 Great Egg Harbor National Scenic & Recreational River System

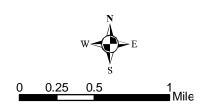
Zoning and Management Boundaries
Buena Vista Township
Atlantic County, NJ

This map is for demonstration purposes only and was not developed in accordance with National Map Accuracy Standards. Any use of this product with respect to accuracy and precision shall be the sole responsibility of the user. The map was developed, in part, using New Jersey Department of Environmental Protection Geographic Information System (GIS) digital data, in conjunction with the Atlantic County Office of Geographic Information Systems, but this secondary product has not been verified by NJDEP and is not state authorized.

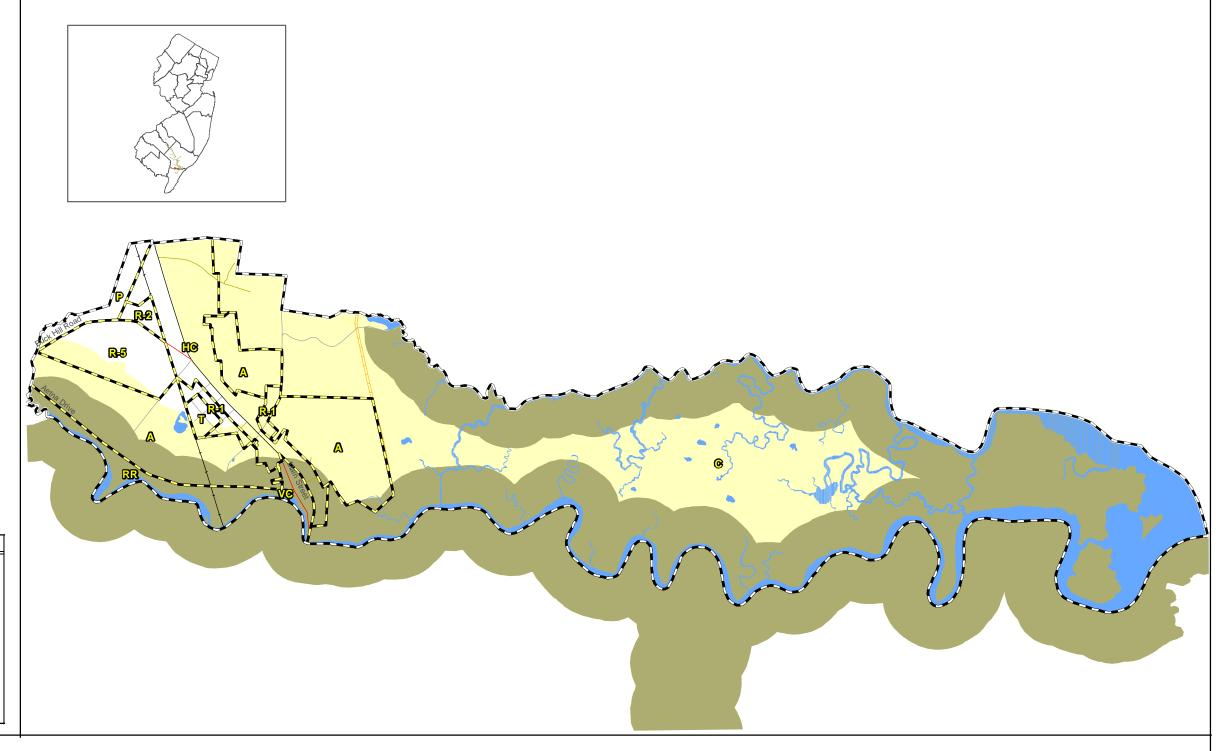
The geodetic accuracy and precision of the GIS data contained in this map has not been developed nor verified by a professional licensed land surveyor and shall not be nor is intended to be used in matters requiring delineation and location of true ground horizontal and/or vertical controls.

Map Document: BUV.mxd 7/8/2004





ZONE	DESCRIPTION
A	Agricultural
С	Conservation
HC	Highway Commercial
Р	Pinelands Forest Area
R-1	1 Acre Residential
R-2	2 Acre Residential
R-5	5 Acre Residential
RR	River Residential
T	Trailer/ Mobile Home Park
VC	Village Commercial



Map Prepared by the Atlantic County
Department of Regional Planning & Development
Office of Geographic Information Systems
In Cooperation with the National Park Service

Joseph Maher - Department Head Barry Hackett - Director of GIS Prepared June 1999 Printed July 2004 Great Egg Harbor National Scenic & Recreational River System

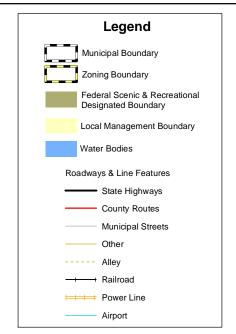
Zoning and Management Boundaries
Corbin City
Atlantic County, NJ



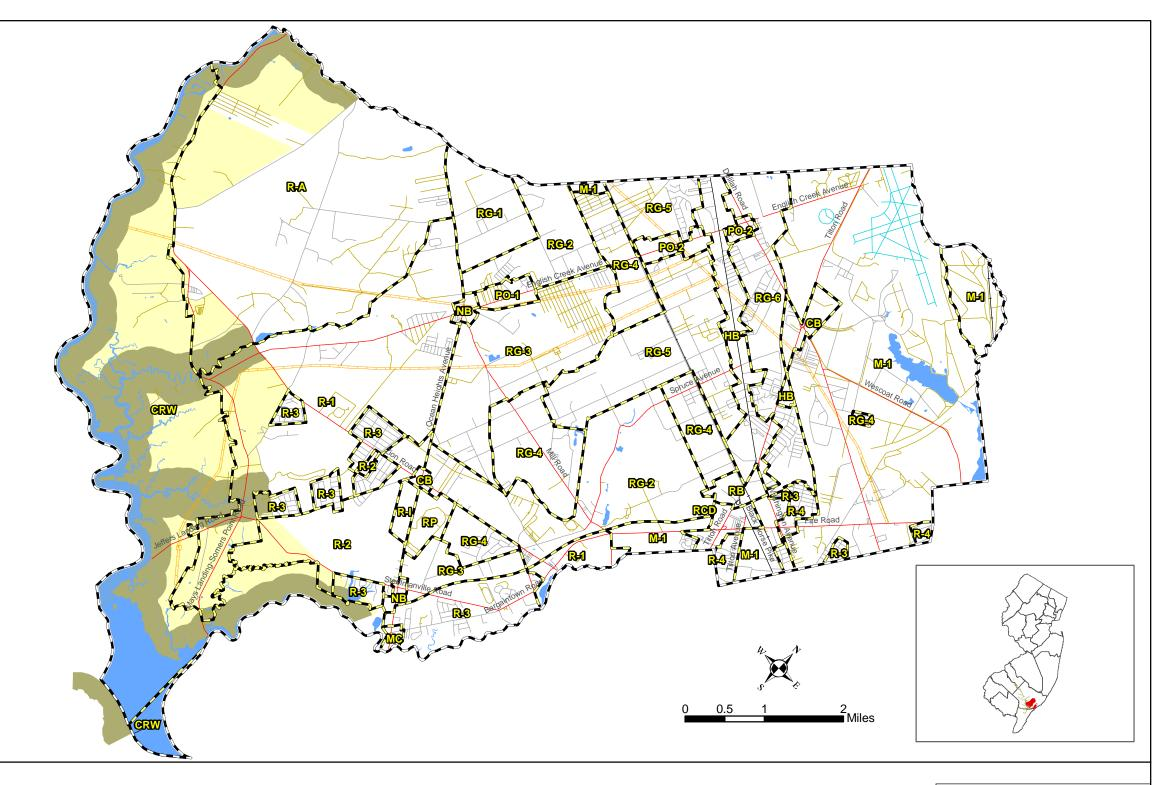
This map is for demonstration purposes only and was not developed in accordance with National Map Accuracy Standards. Any use of this product with respect to accuracy and precision shall be the sole responsibility of the user. The map was developed, in part, using New Jersey Department of Environmental Protection Geographic Information System (GIS) digital data, in conjunction with the Atlantic County Office of Geographic Information Systems, but this secondary product has not been verified by NJDEP and is not state authorized.

The geodetic accuracy and precision of the GIS data contained in this map has not been developed nor verified by a professional licensed land surveyor and shall not be nor is intended to be used in matters requiring delineation and location of true ground horizontal and/or vertical controls.

Map Document: COR.mxd 7/8/2004



ZONE	DESCRIPTION
СВ	Community Business
CRW	Conservational Recreational Wetlands
НВ	Highway Business
M-1	Light Industrial
MC	Marine Commercial
NB	Neighborhood Business
PO-1	Professional Offices
PO-2	Professional Offices
R-1	Residential
R-2	Low density single family Residential
R-3	Residential single family detached
R-4	Residential
R-5	Residential
R-5 (APT)	Apt. Residential
R-6	Residential
R-A	Residential
RB	Regional Business
RCD	Regional Commercial Development District
RG-1	Residential single family detached
RG-2	Residential
RG-3	Residential Growth
RG-4	Residential
RG-5	Residential
RG-6	Growth Residential
R-I	Restricted Industrial
RP	Recreational Park
SHD	Special Highway Development



Map Prepared by the Atlantic County
Department of Regional Planning & Development
Office of Geographic Information Systems
In Cooperation with the National Park Service

Joseph Maher - Department Head Barry Hackett - Director of GIS Prepared June 1999 Printed July 2004 Great Egg Harbor National Scenic & Recreational River System

Zoning and Management Boundaries

Egg Harbor Township

Atlantic County, NJ

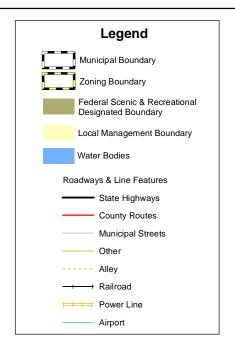


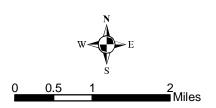
This map is for demonstration purposes only and was not developed in accordance with National Map Accuracy Standards. Any use of this product with respect to accuracy and precision shall be the sole responsibility of the user. The map was developed, in part, using New Jersey Department of Environmental Protection Geographic Information System (GIS) digital data, in conjunction with the Atlantic County Office of Geographic Information Systems, but this secondary product has not been verified by NJDEP and is not state authorized.

The geodetic accuracy and precision of the GIS data contained in this map has not been developed nor verified by a professional licensed land surveyor and shall not be nor is intended to be used in matters requiring delineation and location of true ground horizontal and/or vertical controls.

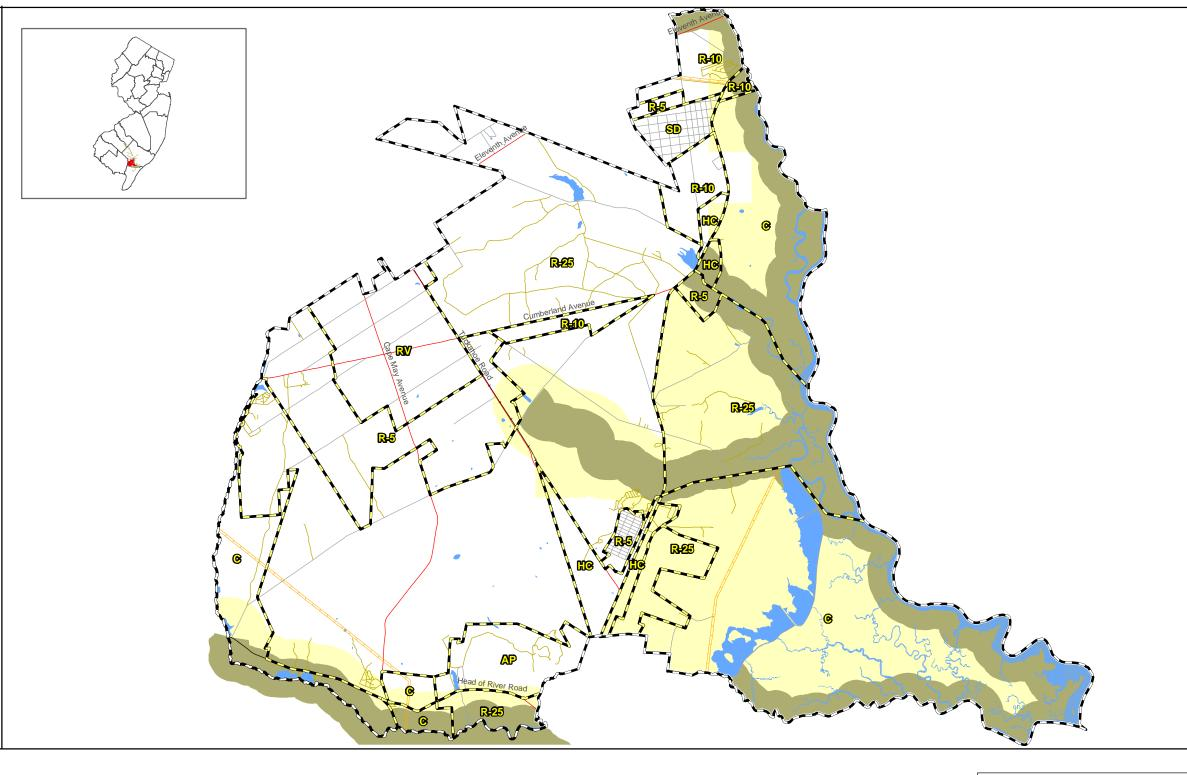
vertical controls.

Map Document: EHT.mxd 7/8/2004





ZONE	DESCRIPTION
AP	Agricultural Production
С	Conservation
HC	Highway Commercial
R-10	Residential
R-25	Rural Residential
R-5	Residential
RV	Village Residential
SD	Special District



Map Prepared by the Atlantic County
Department of Regional Planning & Development
Office of Geographic Information Systems
In Cooperation with the National Park Service

Joseph Maher - Department Head Barry Hackett - Director of GIS Prepared June 1999 Printed July 2004 Great Egg Harbor National Scenic & Recreational River System

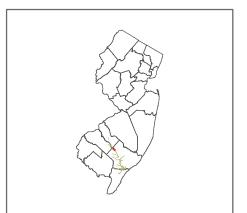
Zoning and Management Boundaries
Estell Manor
Atlantic County, NJ

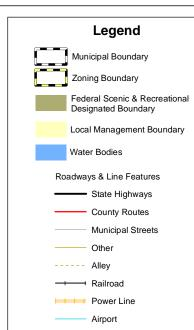


This map is for demonstration purposes only and was not developed in accordance with National Map Accuracy Standards. Any use of this product with respect to accuracy and precision shall be the sole responsibility of the user. The map was developed, in part, using New Jersey Department of Environmental Protection Geographic Information System (GIS) digital data, in conjunction with the Atlantic County Office of Geographic Information Systems, but this secondary product has not been verified by NJDEP and is not state authorized.

The geodetic accuracy and precision of the GIS data contained in this map has not been developed nor verified by a professional licensed land surveyor and shall not be nor is intended to be used in matters requiring delineation and location of true ground horizontal and/or vertical controls.

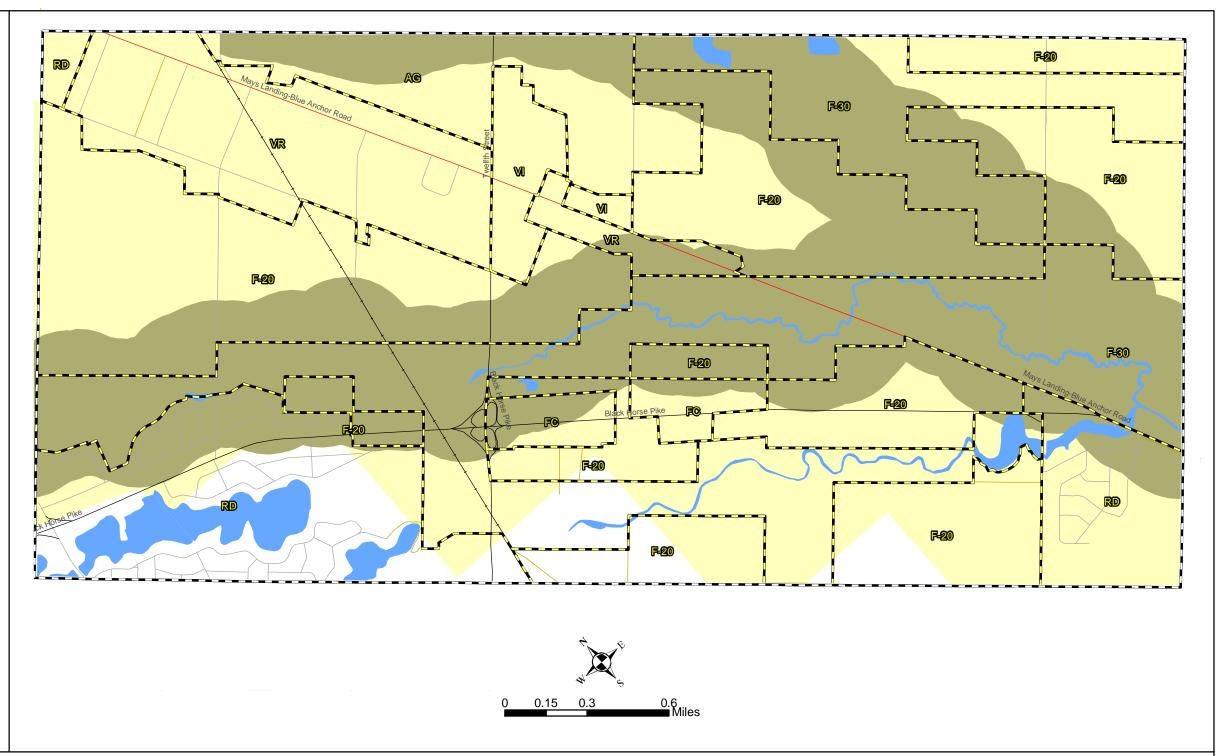
Map Document: EST.mxd 7/8/2004





Zone Description Key

-		
	ZONE	DESCRIPTION
ľ	AG	Agricultural
	F-20	Forest (20 acres)
	F-30	Forest (30 Acres)
	FC	Forest Commercial
	RD	Rural Development
	RD	Rural Development
	VI	Village Industrial
	VR	Village Residential



Map Prepared by the Atlantic County Department of Regional Planning & Development Office of Geographic Information Systems In Cooperation with the National Park Service

> Joseph Maher - Department Head Barry Hackett - Director of GIS Prepared June 1999

Great Egg Harbor National Scenic & Recreational River System

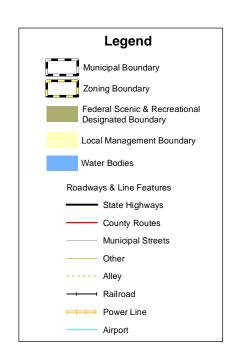
Zoning and Management Boundaries Folsom Borough Atlantic County, NJ

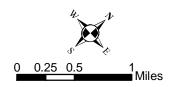


This map is for demonstration purposes only and was not developed in accordance with National Map Accuracy Standards. Any use of this product with respect to accuracy and precision shall be the sole responsibility of the user. The map was developed, in part, using New Jersey Department of Environmental Protection Geographic Information System (GIS) digital data, in conjunction with the Atlantic County Office of Geographic Information Systems, but this secondary product has not been verified by NJDEP and is not state authorized.

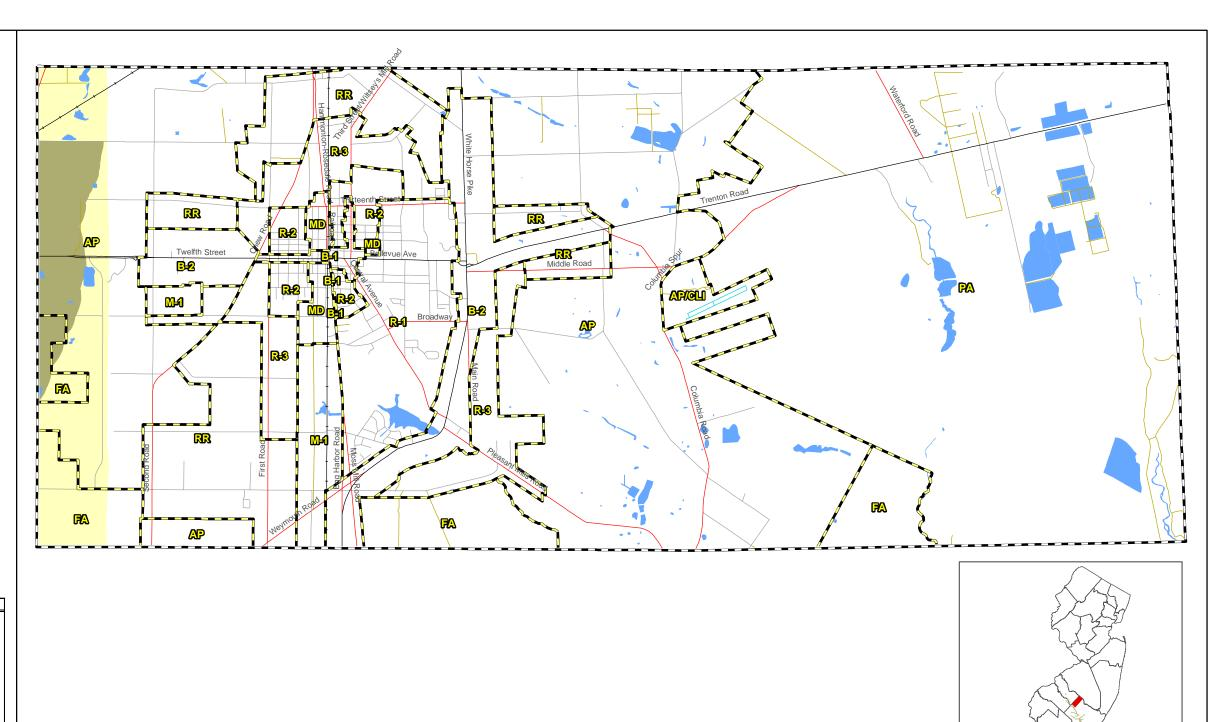
The geodetic accuracy and precision of the GIS data contained in this map has not been developed nor verified by a professional licensed land surveyor and shall not be nor is intended to be used in matters requiring delineation and location of true ground horizo vertical controls.

Map Document: FOL.mxd 7/8/2004





ZONE	DESCRIPTION
AP	Agricultural Production
AP/CLI	Agricultural Production/Compatible Light Industry
B-1	Town Business
B-2	Highway Business
FA	Forest Area
M-1	Industrial Park
MD	Mixed Use
PA	Preservation Area
R-1	Residential - 1
R-2	Residential - 2
R-3	Residential - 3
RR	Rural Residential



Map Prepared by the Atlantic County
Department of Regional Planning & Development
Office of Geographic Information Systems
In Cooperation with the National Park Service

Joseph Maher - Department Head Barry Hackett - Director of GIS Prepared June 1999 Printed July 2004 Great Egg Harbor National Scenic & Recreational River System

Zoning and Management Boundaries

Hammonton

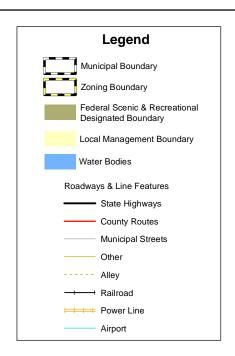
Atlantic County, NJ



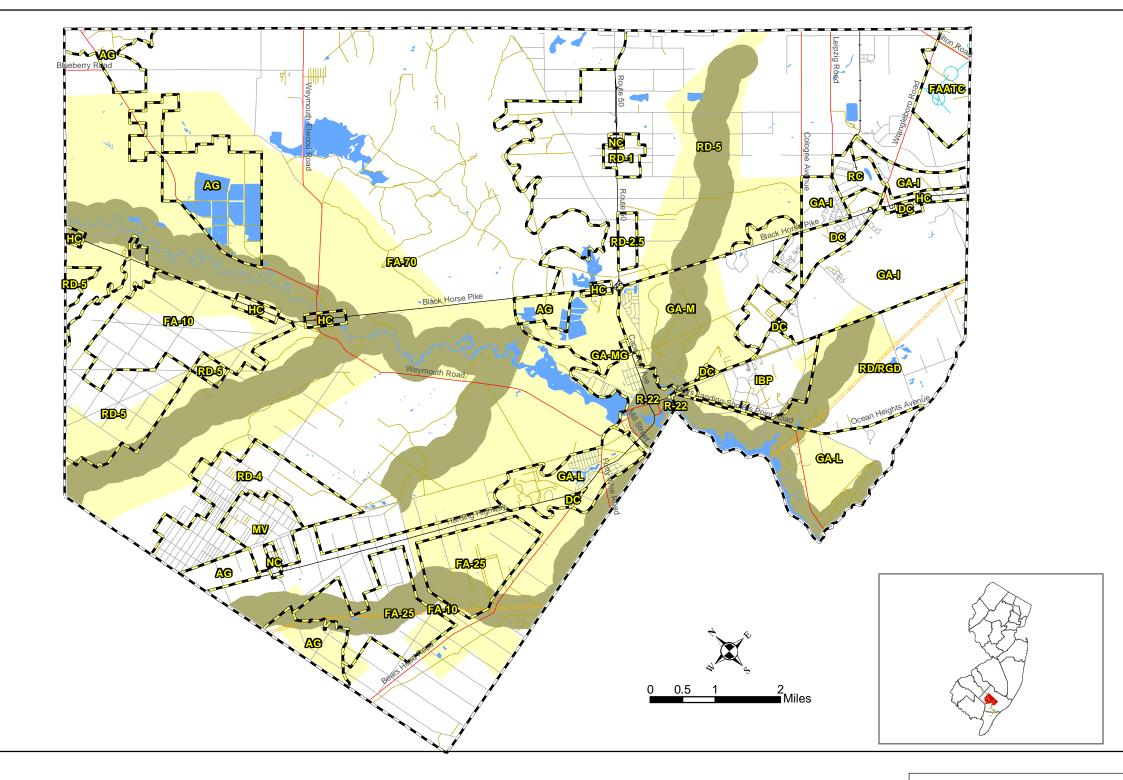
This map is for demonstration purposes only and was not developed in accordance with National Map Accuracy Standards. Any use of this product with respect to accuracy and precision shall be the sole responsibility of the user. The map was developed, in part, using New Jersey Department of Environmental Protection Geographic Information System (GIS) digital data, in conjunction with the Atlantic County Office of Geographic Information Systems, but this secondary product has not been verified by NJDEP and is not state authorized.

The geodetic accuracy and precision of the GIS data contained in this map has not been developed nor verified by a professional licensed land surveyor and shall not be nor is intended to be used in matters requiring delineation and location of true ground horizontal and/or vertical controls.

Map Document: HAM.mxd 7/8/2004



ZONE	DESCRIPTION
AG	Agricultural
DC	Design Commercial
FA-10	Forest Area - 10 Acres
FA-25	Forest Area - 25 Acres
FA-70	Forest Area - 70 Acres
FAATC	FAA Technical Center
GA-I	Growth Area - Intensive
GA-L	Growth Area - Low
GA-M	Growth Area - Moderate
GA-MG	Growth Area - Municipal Government
HC	Highway Commercial
IBP	Industrial Commercial Park
MV	Mizpah Village
NC	Neighborhood Commercial
R-22	Residential
R-9	Residential
RC	Recreational Commercial
RD/RGD	Reserve Growth District
RD-1	Rural Development
RD-2.5	Rural Development
RD-4	Rural Development
RD-5	Rural Development



Map Prepared by the Atlantic County Department of Regional Planning & Development Office of Geographic Information Systems In Cooperation with the National Park Service

> Joseph Maher - Department Head Barry Hackett - Director of GIS Prepared June 1999

Great Egg Harbor National Scenic & Recreational River System

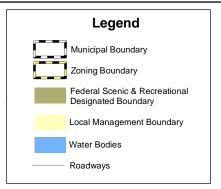
Zoning and Management Boundaries Hamilton Township Atlantic County, NJ

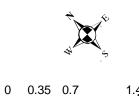


This map is for demonstration purposes only and was not developed in accordance with National Map Accuracy Standards. Any use of this product with respect to accuracy and precision shall be the sole responsibility of the user. The map was developed, in part, using New with the Atlantic County Office of Geographic Information Systems, but this secondary product has not been verified by NJDEP and is not state authorized.

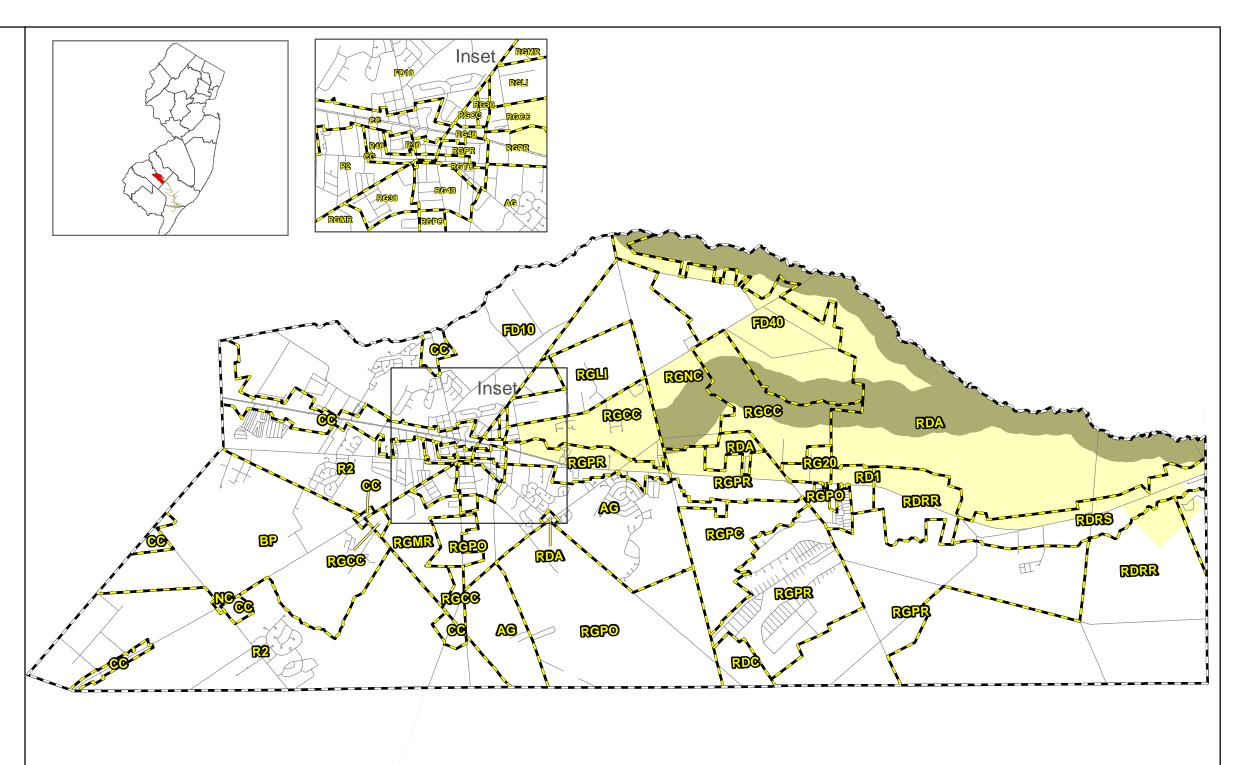
The geodetic accuracy and precision of the GIS data contained in this map has not been developed nor verified by a professional licensed land surveyor and shall not be by a procession incensed ind surveyor and situation for is intended to be used in matters requiring delineation and location of true ground horizontal and/or vertical controls.

Map Document: HML.mxd 7/8/2004





Z	one Description Key
Zone	Zone Description
AG	AGRIC PRODUCT DIS
AG	RURAL DEV AGRIC DIS
BP	BUS PARK DIST
CC	CMTY COMM DIST
FD10	FOREST RES DIS 10
FD40	FOREST RES DIS 40
NC	NHOOD COMM DIST
R2	SUBURB RES OPT DIST
R30	RESID DIST 30
R40	RESID DIST 40
RD1	RURAL DEV INDUS DIS
RDA	RURAL DEV AGRIC DIS
RDC	RURAL DEV COMM DIS
RDRR	RURAL DEV RES RCVNG
RDRS	RURAL DEV RES SNDG
RG20	RGNL GRWTH RES DIS20
RG30	RGNL GRWTH RES DIS30
RG30	RGNL GRWTH RES DIS30
RG40	RGNL GRWTH TWN COMM
RG40	RGNL GRWTH TWN DIS40
RGCC	RGNL GRWTH CMTY COMM
RGLI	RGNL GRWTH LT INDUS
RGMR	RGNL GRWTH MOD RES
RGNC	RGNL GRWTH NHOOD RES
RGPC	RGNL GRWTH PLND COMM
RGPO	RGNL GRWTH PLND OFF
RGPR	RGNL GRWTH PLND RES
RGTC	RGNL GRWTH TWN COMM



Map Prepared by the Atlantic County
Department of Regional Planning & Development
Office of Geographic Information Systems
In Cooperation with the National Park Service

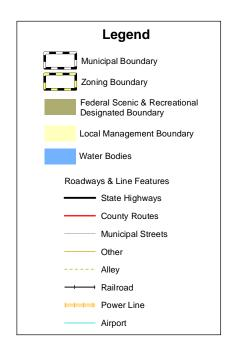
Joseph Maher - Department Head Barry Hackett - Director of GIS Prepared October 1999 Printed July 2004 Great Egg Harbor National Scenic & Recreational River System

Zoning and Management Boundaries
Monroe Township
Gloucester County, NJ

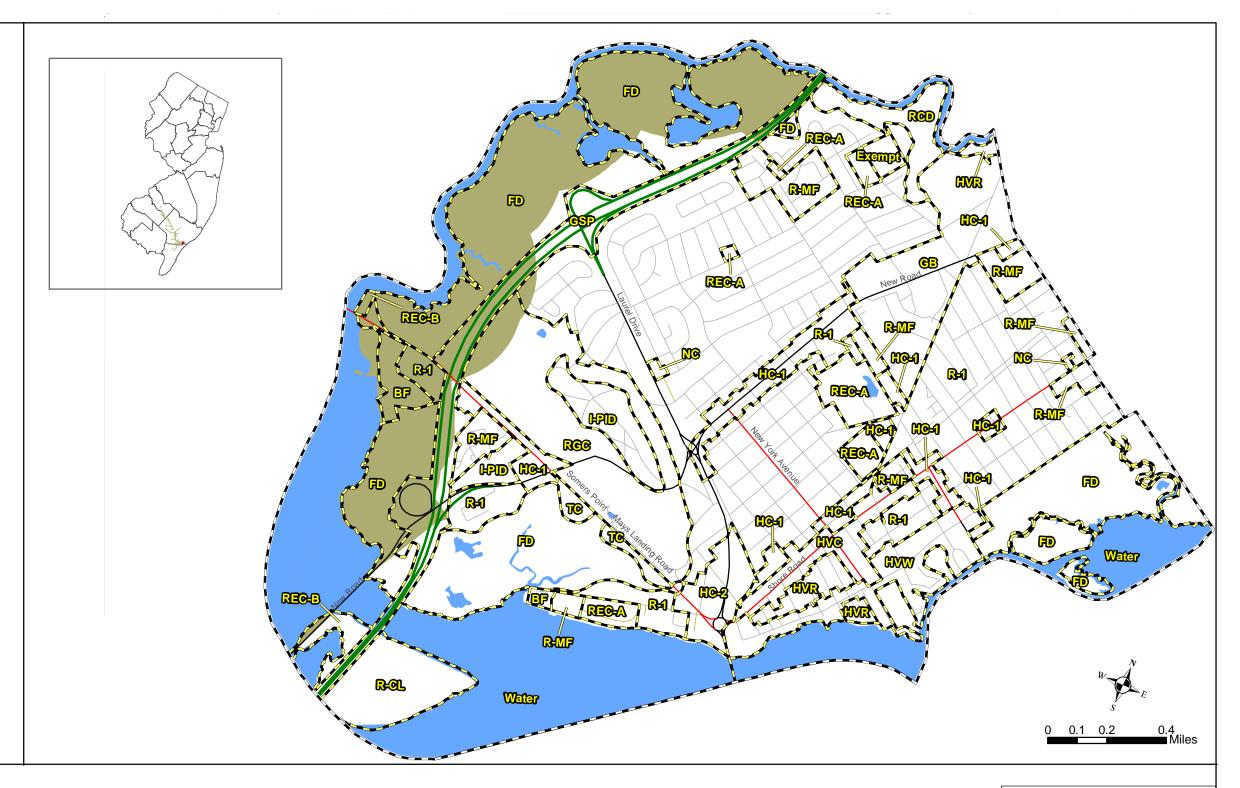
This map is for demonstration purposes only and was not developed in accordance with National Map Accuracy Standards. Any use of this product with respect to accuracy and precision shall be the sole responsibility of the user. The map was developed, in part, using New Jersey Department of Environmental Protection Geographic Information System (GIS) digital data, in conjunction with the Atlantic County Office of Geographic Information Systems, but this secondary product has not been verified by NJDEP and is not state authorized.

The geodetic accuracy and precision of the GIS data contained in this map has not been developed nor verified by a professional licensed land surveyor and shall not be nor is intended to be used in matters requiring delineation and location of true ground horizontal and/or vertical controls.

Map Document: Buv.mxd 7/8/20



ZONE	DESCRIPTION
BF	Bay Front District
Exempt	Exempted City Owned
FD	Flood District
GB	General Business
GSP	Garden State Parkway
HC-1	Highway Commercial - One
HC-2	Highway Commercial - Two
HVC	Historic Village Commercial
HVR	Historic Village Residential
HVW	Historic Village Waterfront
I-PID	Planned Industrial District
NC	Neighborhood Commercial
R-1	Single Family Residential
RCD	River Conservation District
R-CL	Residential Cluster
REC-A	Recreational Land
REC-B	Recreational Land - Marine
RGC	Recreational Golf Course
R-MF	Residential Multi Family
TC	Transient Commercial
Water	Patcong Creek
Water	Steelman Bay
Water	Ship Channel/Launch Creek
Water	Drag Channel/Great Egg Harbor Bay
Water	Great Egg Harbor Bay




Map Prepared by the Atlantic County Department of Regional Planning & Development Office of Geographic Information Systems

Joseph Maher - Department Head Barry Hackett - Director of GIS Prepared June 1999 Printed July 2004

Great Egg Harbor National Scenic & Recreational River System

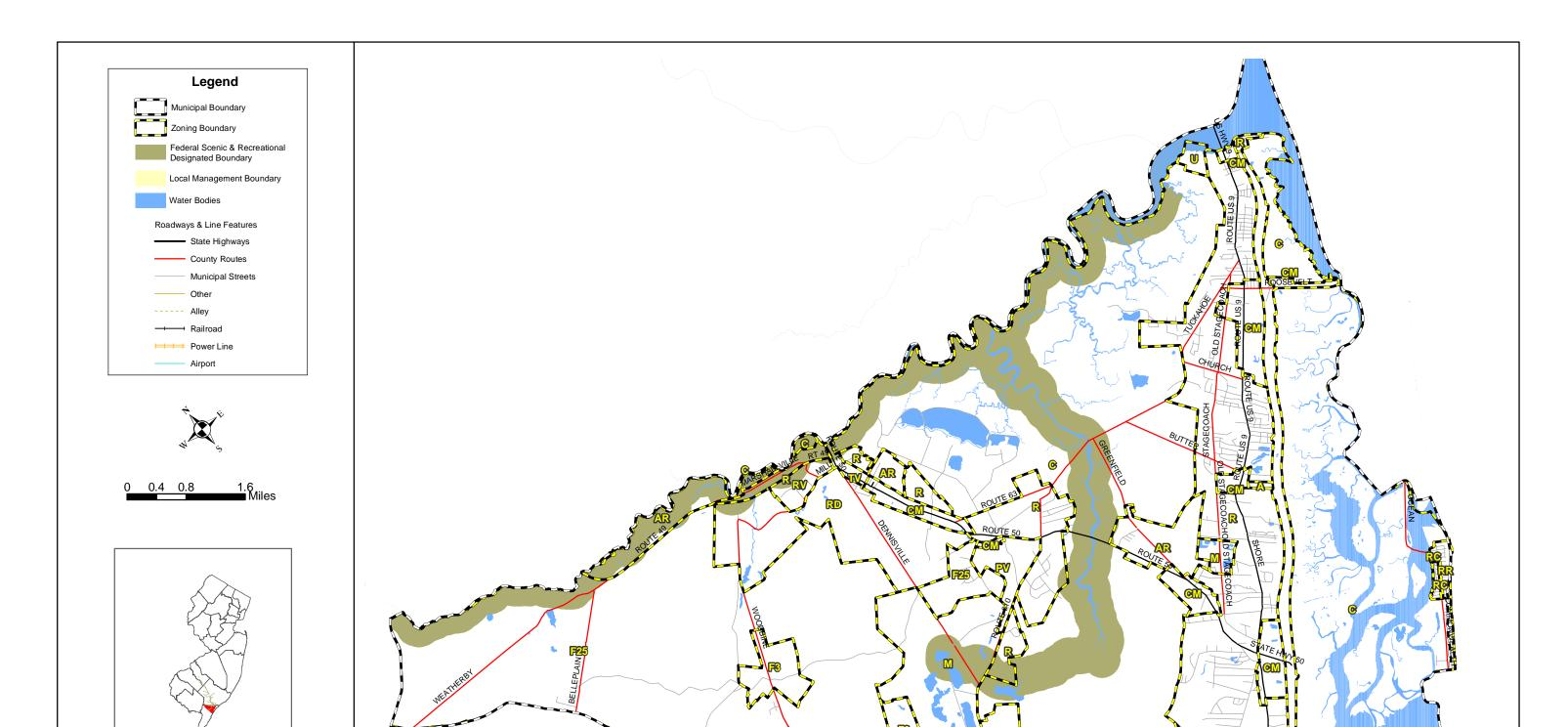
Zoning and Management Boundaries Somers Point Atlantic County, NJ



The geodetic accuracy and precision of the GIS data contained in this map has not been developed nor verified by a professional licensed land surveyor and shall not be nor is intended to be used in matters requiring delineation and location of true ground horizontal and/or

vertical controls.

Map Document: SOM.mxd 7/8/2004



Map Prepared by the Atlantic County
Department of Regional Planning & Development
Office of Geographic Information Systems
In Cooperation with the National Park Service

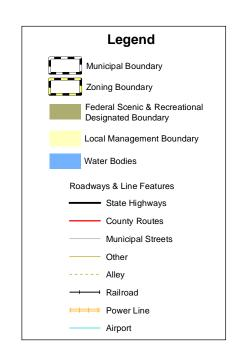
Joseph Maher - Department Head Barry Hackett - Director of GIS Prepared June 1999 Printed July 2004 Great Egg Harbor National Scenic & Recreational River System

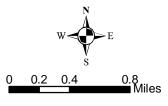
Zoning and Management Boundaries
Upper Township
Cape May County, NJ

This map is for demonstration purposes only and was not developed in accordance with National Map Accuracy Standards. Any use of this product with respect to accuracy and precision shall be the sole responsibility of the user. The map was developed, in part, using New Jersey Department of Environmental Protection Geographi Information System (GIS) digital data, in conjunction with the Atlantic County Office of Geographic Information Systems, but this secondary product has not been verified by NJDEP and is not state authorized.

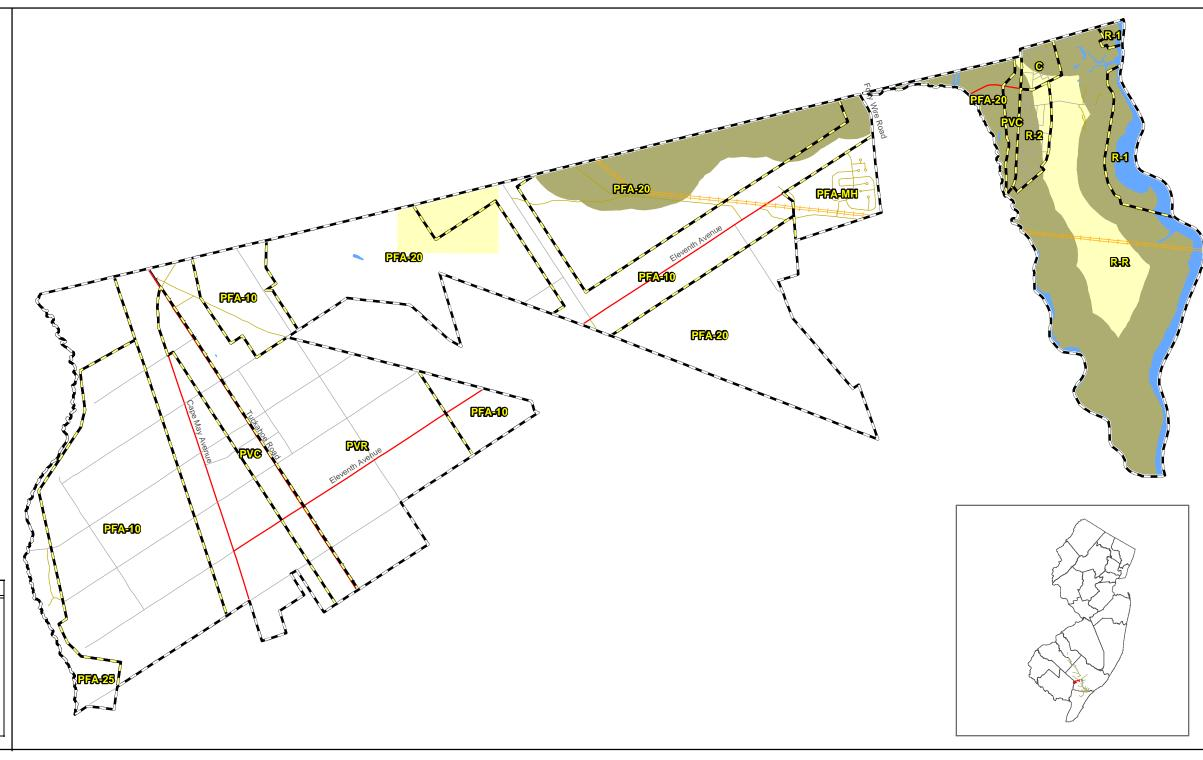
The geodetic accuracy and precision of the GIS data contained in this map has not been developed nor verified by a professional licensed land surveyor and shall not be nor is intended to be used in matters requiring delineation and location of true ground horizontal and/or vertical controls.

Map Document: UPP.mxd 7/8/2004





ZONE	DESCRIPTION
С	Commercial
PFA-10	Pinelands Forest Area - 10 Acres
PFA-20	Pinelands Forest Area - 20 Acres
PFA-25	Pinelands Forest Area - 25 Acres
PFA-MH	Mobile Home Park
PVR	Pinelands Village Residential
R-1	Single Family Residential
R-2	Single Family Residential
R-R	Rural Residential - 5 Acre



Map Prepared by the Atlantic County
Department of Regional Planning & Development
Office of Geographic Information Systems
In Cooperation with the National Park Service

Joseph Maher - Department Head Barry Hackett - Director of GIS Prepared June 1999 Printed July 2004 Great Egg Harbor National Scenic & Recreational River System

Zoning and Management Boundaries
Weymouth Township
Atlantic County, NJ



This map is for demonstration purposes only and was not developed in accordance with National Map Accuracy Standards. Any use of this product with respect to accuracy and precision shall be the sole responsibility of the user. The map was developed, in part, using New Jersey Department of Environmental Protection Geographic Information System (GIS) digital data, in conjunction with the Atlantic County Office of Geographic Information Systems, but this secondary product has not been verified by NJDEP and is not state authorized.

The geodetic accuracy and precision of the GIS data contained in this map has not been developed nor verified by a professional licensed land surveyor and shall not be nor is intended to be used in matters requiring delineation and location of true ground horizontal and/or vertical controls.

Map Document: WEY.mxd 7/8/2004