

United States Department of Agriculture

Forest Service

November 2008



Final Environmental Impact Statement

Wild and Scenic River Suitability Study for National Forest System Lands in Utah

Ashley, Dixie, Fishlake, Manti-La Sal, and Uinta-Wasatch-Cache National Forests



The U.S. Department of Agriculture (USDA) prohibits discrimination in all its programs and activities on the basis of race, color, national origin, gender, religion, age, disability, political beliefs, sexual orientation, or marital or family status. (Not all prohibited bases apply to all programs.) Persons with disabilities who require alternative means for communication of program information (Braille, large print, audiotape, etc.) should contact USDA's TARGET Center at (202) 720-2600 (voice and TDD). To file a complaint of discrimination, write USDA, Director, Office of Civil Rights, Room 326-W, Whitten Building, 14th and Independence Avenue, SW, Washington, DC 20250-9410, or call (202) 720-5964 (voice and TDD). USDA is an equal opportunity provider and employer.

Wild and Scenic River Suitability Study for National Forest System Lands in Utah

Final Environmental Impact Statement

Counties: Box Elder, Cache, Carbon, Daggett, Duchesne, Emery, Garfield, Grand, Kane, Millard, Piute, Salt Lake, Sanpete, San Juan, Sevier, Summit, Uintah, Utah, Wasatch, Washington, and Weber Counties, Utah; Montrose County, Colorado; Uinta County, Wyoming

Lead Agency:	U.S. Department of Agriculture, Forest Service	
Cooperating Agencies:	State of Utah; Bureau of Land Management (Utah State Office); Sweetwater County Conservation District; Uinta County Conservation District; and Sweetwater and Lincoln County, Wyoming	
Responsible Officials:	KEVIN B. ELLIOTT, FOREST SUPERVISOR Ashley National Forest, 355 North Vernal Avenue Vernal, Utah 84078	
	ROB MACWHORTER, FOREST SUPERVISOR Dixie National Forest, 1789 North Wedgewood Lane Cedar City, Utah 84720	
	ALLEN ROWLEY, FOREST SUPERVISOR Fishlake National Forest, 115 East 900 North Richfield, Utah 84701	
	PAMELA BROWN, FOREST SUPERVISOR Manti-La Sal National Forest, 599 West Price River Dr. Price, Utah 84501	
	BRIAN A. FEREBEE, FOREST SUPERVISOR Uinta-Wasatch-Cache National Forest, 88 West 100 North Provo, Utah 84601 or 125 South State Street Salt Lake City, Utah 84138	
For Information Contact:	CATHERINE KAHLOW, USFS WSR TEAM LEADER 8236 Federal Building, 125 South State Street, Salt Lake City, UT 84138 Phone: 801-733-2675	

Abstract: The Forest Service is conducting an environmental analysis to evaluate the suitability of 86 eligible river segments (840 miles) on the National Forests in Utah for recommendation for inclusion in the National Wild and Scenic Rivers System. The area affected by the proposal includes National Forest System lands on the Ashley, Dixie, Fishlake, Manti-La Sal, and Uinta-Wasatch-Cache National Forests in Utah. Portions of those National Forests extend into Colorado and Wyoming, and those areas will be included in this study. The Forest Service evaluation also considered the cumulative impacts of designation of eligible river segments managed by other agencies, such as the Bureau of Land Management and National Park Service.

The Preferred Alternative (Alternative 7) recommends a suitable determination be made for 10 river segments including 74 miles classified as Wild, 22 miles classified as Scenic, and 12 miles classified as Recreational.

Summary

The Forest Service is conducting an environmental analysis to evaluate the suitability of 86 eligible river segments on the National Forests in Utah for recommendation for inclusion in the National Wild and Scenic Rivers System. The area affected by this study includes National Forest System lands on the Ashley, Dixie, Fishlake, Manti-La Sal, and Uinta-Wasatch-Cache National Forests in Utah. Portions of those National Forests extend into Colorado and Wyoming, and those areas were included in this study. The Forest Service evaluation also considered the cumulative impacts of designation of eligible river segments managed by other Federal agencies such as the Bureau of Land Management (BLM) and National Park Service (NPS). The purpose of this study is to assess the suitability of 86 eligible river segments (840 miles) and then make a preliminary administrative recommendation on which river segments on the National Forests in Utah are suitable for inclusion in the Wild and Scenic Rivers System.

National Forests in Utah have evaluated river segments on the National Forest System lands for their potential eligibility for designation into the National Wild and Scenic Rivers System. The eligibility inventory and tentative classification for 78 of the segments took place during forest land and resource management plan revision processes. In addition, eight stream segments on the Dixie National Forest were found eligible for suitability consideration by an interagency planning process that included the Grand Staircase Escalante National Monument (BLM) and the Glen Canyon National Recreation Area (NPS). Interim protection for the resulting 86 eligible river segments is contained in Forest Plan standards, guidelines, and/or agency policies for those Forest Plans that do not contain direction on wild and scenic rivers.

From scoping comments on the Notice of Intent published in the *Federal Register* on April 30, 2007, and 17 public meetings held around the State of Utah, including two meetings in Wyoming and Colorado, six key issues emerged as a concern and were analyzed in depth in Chapter 3 of this FEIS. These six key issues that guided the development and evaluation of the alternatives are:

Issue 1 – Designation of river segments into the National Wild and Scenic River System may affect existing and future water resource project developments.

Issue 2 – Uses and activities may be precluded, limited or enhanced if the river segment and its corridor were included in the Wild and Scenic Rivers System (National System).

Issue 3 – Designation of a Wild and Scenic River could change the economy of a community.

Issue 4 – Designation offers long-term protection of resource values.

Issue 5 – Consistency with wild and scenic river studies conducted by the BLM and NPS.

Issue 6 – Consistency with state, county, and local government laws and plans.

On December 7, 2007 a Notice of Availability was published in the *Federal Register* announcing the availability of the Draft Environmental Impact Statement (EIS). Ten public meetings were held January to February 2008 in Utah and Wyoming with the comment period for the Draft EIS ending February 15, 2008.

The Forest Supervisors decided to develop a seventh alternative based on the issues analyzed in depth described in Draft EIS, Chapter 1, comments received during public open houses and over 2,500 written comments from Draft EIS reviewers, and on an assessment of factors documented in the Suitability Evaluation Reports (see Final EIS, Appendix A – Suitability Evaluation Reports). The Forest Service developed seven alternatives to the proposed action including: 1) No action, maintain eligibility of all river segments, 2) No rivers recommended, 3) Recommend rivers that best represent Utah ORVS while having the least affect on existing or reasonably foreseeable future water resources projects and other developmental activities, 4) Recommend rivers that best represent Utah ORVs that could be adversely affected by existing or reasonably foreseeable future water resources projects and other developmental activities, 5) Recommend rivers with low cost for management that are consistent with other Federal wild

and scenic studies and which have limited negative impact to community economic development, 6) Recommend river segments recognized by public groups that represent a diversity of river systems in Utah and those that face future threats, and 7) Recommend river segments that reflect the broad range of public comments and emphasize specific suitability factors.

The Preferred Alternative (Alternative 7) recommends a suitable determination be made for 10 river segments totaling approximately 108 miles (74 miles classified as Wild, 22 miles classified as Scenic, and 12 miles classified as Recreational). Based upon the effects of the alternatives, the responsible officials will decide: Which, if any, of the eligible river segments under consideration should be recommended to the Congress of the United States for inclusion in the National Wild and Scenic Rivers System.

Table of Contents

VOLUME I – CHAPTERS 1 - 6

CHAPTER 1. PURPOSE OF AND NEED FOR ACTION

1.1 Background	1-1
1.2 Document Structure	1-1
1.3 Wild and Scenic Rivers Act	1-2
General Overview of the Act	1-2
General Overview of the Process	1-3
1.4 Purpose of and Need for Action	
1.5 Proposed Action	1-5
1.6 River Study Areas	1-5
1.7 Decision Framework	1-8
1.8 Cooperating Agencies	1-8
1.9 Interrelationships	1-10
1.10 Public Involvement	
1.11 Issues	1-14
Issues to be Analyzed in Depth	1-14
Other Issues	

CHAPTER 2. DESCRIPTION OF ALTERNATIVES

2.1 Introduction	2-1
2.2 Alternatives Considered in Detail	2-1
Alternative 1 – No action, maintain eligibility of all river segments.	2-1
Alternative 2 – No rivers recommended.	
Alternative 3 – Recommend rivers that best represent Utah ORVs while having the least affect o existing or reasonably foreseeable future water resources projects and other developmental activities.	n 2-2
Alternative 4 – Recommend rivers that best represent Utah ORVs that could be adversely	
affected by existing or reasonably foreseeable future water resources projects and other	
developmental activities.	2-6
Alternative 5 – Recommend rivers with low cost for management that are consistent with other Federal wild and scenic studies and which have limited negative impact to community economic	
development	2-9
Alternative 6 – Recommend river segments recognized by public groups that represent a diversit of river systems in Utah and those that face future threats.	ty 2-13
Alternative 7 - Recommend river segments that reflect the broad range of public comments and	
emphasize specific suitability factors	2-17
2.3 Alternatives Considered but Eliminated from Detailed Study	
2.4 Comparison of Alternatives	
2.5 Preferred Alternative	2-32
2.6 Environmentally Preferred Alternative	2-32

CHAPTER 3. AFFECTED ENVIRONMENT AND ENVIRONMENTAL CONSEQUENCES

3.1 Introduction	3-1
3.2 General Environment	3-4
3.3 Outstandingly Remarkable Values	3-11
3.3a Scenic Values	3-11
3.3b Recreational Values	3-20
3.3c Fish and Aquatic Habitat Values	3-26
3.3d Wildlife Values	3-33
3.3e Historic and Cultural Values	3-39
3.3f Geologic and Hydrologic Values	3-44
3.3g Ecological Values	3-55
3.4 Botanical Resources	
3.5 Fish and Other Aquatic Species	3-66

3.6 Mineral Resources	3-77
3.7 Range	
3.8 Recreation	3-93
3.9 Roads/Rights of Way	3-97
3.10 Social and Economic Resources	
3.11 Timber Harvest	3-144
3.12 Water Resources and Water Developments	3-148
3.13 Wildlife (Terrestrial) Resources	3-190
3.14 Cumulative Effects Analysis	
3.15 Short-term Uses and Long-term Productivity	
3.16 Unavoidable Adverse Effects	3-207
3.17 Irreversible and Irretrievable Commitments of Resources	
3.18 Environmental Justice	3-208

CHAPTER 4. CONSULTATION AND COORDINATION

4.1 Preparers and Contributors	.4-1	
4.2 Distribution of the Environmental Impact Statement	.4-2	

CHAPTER 5. REFERENCES AND GLOSSARY

5.1 References	5-1
5.2 Glossary	5-9

CHAPTER 6. AGENCY RESPONSES TO PUBLIC COMMENT 6.1 Responses to Public Comment

6.1 Responses to Public Comment	6-1
A. Introduction	6-1
B. Public Involvement	6-3
C. Alternatives	6-15
D. Laws, Regulations, and Policy	6-32
E. Determination of Eligibility and Suitability	
F. Scenery	6-49
G. Recreation	
H. Fish and Other Aquatic Species/Habitat	
I. Wildlife (Terrestrial) Species/Habitat	
J. Cultural Resources	
K. Geologic and Hydrologic Values	
L. Ecology	
M. Botanical Resources	
N. Mineral Resources	
O. Range/Grazing	
P. Roads/Rights of Way/Access/Easements	
Q. Social and Economic Resources	6-71
R. Timber Harvest	
S. Water Resources and Other Developments and Water Rights	
T. Private Property	
U. Suitability Evaluation Reports	
V. Out of Scope	
6.2 Copies of Government Agency Letters	6-118

VOLUME II – APPENDICES A - E

APPENDICES

Appendix A. Suitability Evaluation Reports	A-1
Appendix B. BLM and NPS List of Rivers	
Appendix C. Wild and Scenic River Management Statutory Requirements	
Appendix D. Effects of Managing a River as a Component of the National Wild and Scenic Rivers	
System	D-1
Appendix E. Valid Existing Water Rights Maps	

CHAPTER 1

PURPOSE OF AND NEED FOR ACTION

Changes in Chapter 1 between Draft and Final EIS

<u>Section 1.8 – Cooperating Agencies</u> has been updated.

<u>Section 1.10 – Public Involvement</u> has been updated.

CHAPTER 1. PURPOSE OF AND NEED FOR ACTION

1.1 Background

The Forest Service is conducting an environmental analysis to evaluate the suitability of 86 eligible river segments on the National Forests in Utah for recommendation for inclusion in the National Wild and Scenic Rivers System. This action is conducted pursuant to the Wild and Scenic Rivers Act of 1968 (Public Law 90-542) section 5(d)(1) and complies with the National Environmental Policy Act of 1969 (NEPA), as amended (42 U.S.C. 4321-4346). Section 5(d)(1) of the Wild and Scenic Rivers Act requires agencies to consider and evaluate rivers on lands they manage for potential designation while preparing their broader land and resource management plans.

Over the past decade, National Forests in Utah have evaluated river segments on the National Forests for their potential eligibility for designation into the National Wild and Scenic Rivers System (National System). In order to be eligible, the river segment must be free-flowing and possess at least one outstandingly remarkable value (ORV). River segments determined to be eligible were assigned a tentative classification as Wild, Scenic, or Recreational based on the level of development and access along the river corridor. (For more information on the Utah National Forest's WSR study process see: http://www.fs.fed.us/r4/rivers/index.shtml)

The eligibility inventory and tentative classification for 78 of the segments took place during forest land and resource management plan revision (USDA Forest Service - Ashley NF 2005; Fishlake and Dixie NF 2004, 2007; Manti-La Sal NF 2003, 2006, 2007; Uinta NF 1998; Wasatch-Cache NF 1999). In addition, eight stream segments on the Dixie National Forest were found eligible for suitability consideration by an interagency planning process that included the Grand Staircase Escalante National Monument, Bureau of Land Management (BLM) and the Glen Canyon National Recreation Area, National Park Service (NPS) (USDI BLM 2000). The results of that eligibility analysis are found within the Grand Staircase Escalante National Monument Management Plan and Final Environmental Impact Statement (USDI BLM 2000).

Eighty-six river segments were determined eligible during these studies. Management activities and uses that have the potential to affect the free-flowing condition, outstandingly remarkable values and/or the Wild, Scenic, or Recreational classification of the eligible river segments are generally precluded until such time that suitability studies are completed and a new management emphasis is developed. Interim protection for these eligible river segments is contained in Forest Plan standards, guidelines, and agency policies.

In April 2007 the Forest Service announced its intent to prepare the Draft Environmental Impact Statement (EIS) in cooperation with the State of Utah to complete suitability analysis for these river segments. In December 2007 the Forest Service announced the release of the Draft EIS.

1.2 Document Structure _____

The Forest Service has prepared this Final EIS in compliance with NEPA and other relevant Federal and State laws and regulations. This Final EIS discloses the direct, indirect, and cumulative environmental impacts that would result from the alternatives. The document is organized into six chapters:

• *Chapter 1. Purpose of and Need for Action:* The chapter includes information on the history of the project proposal, the purpose of and need for the project, and the agency's proposed action for achieving that purpose and need. This chapter details how the Forest Service informed the public of the proposal and how the public responded. This chapter also describes issues.

- *Chapter 2. Description of Alternatives:* This chapter provides a detailed description of the agency's alternative methods for achieving the stated purpose and need and proposed action. Alternatives were developed based on issues raised by the public and other agencies. Finally, this chapter provides a summary table of the environmental consequences associated with each alternative.
- *Chapter 3. Affected Environment and Environmental Consequences*: This chapter describes the character and resources of the eligible river corridors and the current conditions. This chapter also describes the environmental effects of implementing the alternatives. This analysis is organized by resource category.
- *Chapter 4. Consultation and Coordination:* This chapter provides a list of resource specialists involved in the preparation of the Final EIS and distribution of the Final EIS.
- *Chapter 5. References and Glossary:* This chapter provides a list of references used for the project. It also provides a glossary of terms used in the Final EIS.
- *Chapter 6. Agency Responses to Public Comment:* This chapter provides responses to public comments received during the comment period for the Draft EIS. It also includes copies of letters received from government agencies.
- *Appendices:* The appendices provide more detailed information to support the analyses presented in the Final EIS.

Appendix A – Suitability Evaluation Reports (SERs). This appendix describes rivers and suitability factors. It includes a map of each segment.

Appendix B – Bureau of Land Management (BLM) and National Park Service (NPS) List of Rivers. This appendix describes rivers currently being considered in the BLM resource management plans and NPS management plans.

Appendix C – Wild and Scenic River Management Statutory Requirements (January 2005). Appendix D – Effects of Managing a River as a Component of the National Wild and Scenic Rivers System.

Appendix E – Valid Existing Water Rights Maps.

Additional documentation, including more detailed analyses of program-area resources, may be found in the planning record located at the Salt Lake Supervisor's Office, 8236 Federal Building, 125 South State Street, Salt Lake City, Utah.

1.3 Wild and Scenic Rivers Act

General Overview of the Act

The Wild and Scenic Rivers Act was passed in 1968 to balance water development with river protection. To accomplish this goal, Congress created the National Wild and Scenic Rivers Act.

"It is hereby declared to be the policy of the United States that certain selected rivers of the Nation which, with their immediate environments, possess outstandingly remarkable scenic, recreational, geologic, fish and wildlife, historic, cultural, or other similar values, shall be preserved in a freeflowing condition, and that they and their immediate environments shall be protected for the benefit and enjoyment of present and future generations. The Congress declares that the established national policy of dam and other construction at appropriate sections of the rivers of the United States needs to be complemented by a policy that would preserve other selected rivers or sections thereof in their free-flowing condition to protect the water quality of such rivers and to fulfill other vital national conservation purposes." (Wild and Scenic Rivers Act, Sec. 1(b)).

As of 2008, the National Wild and Scenic Rivers System (National System) had grown from its initial eight components to protect 166 rivers totaling more than 11,400 miles in 38 states and the Commonwealth of Puerto Rico; this is a little more than one quarter of one percent of the nation's rivers.

By comparison, more than 60,000 large and small dams across the country have modified at least 600,000 miles, or about 17 percent, of the nation's rivers. (<u>http://www.rivers.gov/</u>). Rivers in the National System are administered by four federal agencies and, for eighteen rivers, by several states. There are no designated Wild and Scenic Rivers in Utah.

General Overview of the Process

The National Forests in Utah are following a three-step process (listed below) to consider potential rivers and streams for wild and scenic river designation. Step 1 (Determination of Eligibility) and Step 2 (Tentative Classification) have been completed. Step 3 (Determination of Suitability) is now being completed and the results documented in this Final EIS.

1) <u>Determination of Eligibility</u>: An objective inventory of river conditions. To be determined eligible, a river must be free-flowing and, with its adjacent land area, possess one or more outstandingly remarkable values (ORVs). The Wild and Scenic Rivers Act identifies scenic, recreational, geologic, fish and wildlife, historic, cultural and other similar values as potential ORVs. National Forests in Utah, in conjunction with the State of Utah, National Park Service, and the Bureau of Land Management crafted a working paper for Wild and Scenic River reviews in Utah. (Process and Criteria for Interagency Use, July 1996). In addition, the Forest Service used the eligibility criteria offered in the Forest Service Handbook (FSH) 1909.12, Sec. 82.14a. The criteria are intended to set minimum thresholds to identify ORVs, provide consistency in application of regions of comparison, and a common methodology for wild and scenic river studies in Utah. The criteria are illustrative and not all-inclusive. Criteria used for each Forest can be found in their eligibility reports (USDA Forest Service - Ashley NF 2005; Fishlake and Dixie NF 2004, 2007; Manti-La Sal NF 2003, 2006, 2007; Uinta NF 1998; Wasatch-Cache NF 1999).

There are 86 eligible river segments on the five National Forests in Utah.

2) <u>Tentative Classification</u>: River segments may be classified as Wild, Scenic, or Recreational based on the extent of development and accessibility along each river section. Section 2(b) of the Act generally describes three classification categories for eligible rivers:

Wild river areas: Those rivers or sections of rivers that are free of impoundments and generally inaccessible except by trail, with watersheds or shorelines essentially primitive and waters unpolluted. These represent vestiges of primitive America.

Scenic river areas: Those rivers, or sections of rivers that are free of impoundments, with shorelines or watersheds still largely primitive and shorelines largely undeveloped, but accessible in places by roads.

Recreational river areas: Those rivers, or sections of rivers, that are readily accessible by road or railroad, that may have some development along their shorelines, and that may have undergone some impoundment or diversion in the past.

More detailed criteria for determining classification is found in "Wild and Scenic River Review in The State of Utah, Process and Criteria for Interagency Use," an Interagency Whitepaper, July 1996.

3) <u>Determination of Suitability</u>: The purpose of the suitability study is to document the Forest Service's analysis and conclusions as to whether an eligible river is a worthy addition to the National System.

Under Forest Service Handbook 1909.12, Sec. 82.4 the determination of suitability is based on the following considerations:

1. Should the river's free-flowing character, water quality, and outstandingly remarkable values be protected, or are one or more other uses important enough to warrant doing otherwise?

- 2. Will the river's free-flowing character, water quality, and outstandingly remarkable values be protected through designation? Is designation the best method for protecting the river corridor? In answering these questions, the benefits and impacts of wild and scenic river designation must be evaluated and alternative protection methods considered.
- 3. Is there a demonstrated commitment to protect the river by any nonfederal entities that may be partially responsible for implementing protective management?

As provided in Sections 4(a) and 5(c) of the Wild and Scenic Rivers Act, the following suitability factors should be considered and, as appropriate, documented as a basis for the suitability determination of each river:

- 1. Characteristics which do or do not make the area a worthy addition to the National System.
- 2. The current status of land ownership and use in the area.
- 3. The reasonably foreseeable potential uses of the land and water that would be enhanced, foreclosed, or curtailed if the area were included in the National System.
- 4. The federal agency that will administer the area should it be added to the National System.
- 5. The extent to which the agency proposes that administration of the river, including the costs thereof, be shared by state and local agencies.
- 6. The estimated cost to the United States of acquiring necessary lands and interests in land and of administering the area should it be added to the National System.
- 7. A determination of the degree to which the state or its political subdivisions might participate in the preservation and administration of the river should it be proposed for inclusion in the National System.

The following additional suitability factors may also be considered:

- 8. An evaluation of the adequacy of local zoning and other land use controls in protecting the river's outstandingly remarkable values by preventing incompatible development.
- 9. The state/local government's ability to manage and protect the outstandingly remarkable values on nonfederal lands.
- 10. Support or opposition to designation.
- 11. The consistency of designation with other agency plans, programs, or policies and in meeting regional objectives.
- 12. The contribution to river system or basin integrity.
- 13. The potential for water resources development.

Suitability factors are described by river segment in Appendix A – Suitability Evaluation Report. Information regarding the river segment and suitability factors from the SERs was used to inform the analysis in Chapter 3 of the Final EIS.

Following completion of this three-step process, the Record of Decision (ROD) documents a preliminary administrative recommendation for wild and scenic river designation. This preliminary recommendation will receive further review and possible modification by the Chief of the Forest Service, Secretary of Agriculture, and the President of the United States before a final recommendation is made to Congress. The Congress has reserved the authority to make final decisions on designation of rivers as part of the National System.

If a river is designated by Congress, the Federal agency charged with its administration shall prepare a comprehensive management plan for such river segment to provide for the protection of river values.

1.4 Purpose of and Need for Action _____

The Forest Service needs to complete the process for determining which, if any, eligible rivers on the

National Forests in Utah should be recommended for inclusion in the National Wild and Scenic Rivers System. All five National Forests in Utah have completed eligibility studies. There has been concern raised about leaving eligible river segments under interim protection for an extended period without completing suitability studies. The State of Utah and many counties desire the Forest Service to complete the suitability step of wild and scenic river analysis. The purpose of this study is to assess the suitability of 86 eligible river segments and to initiate the process for making recommendations to Congress.

1.5 Proposed Action

The five Forest Supervisors of the National Forests in Utah will make preliminary recommendation of suitable additions to the National System from the 86 eligible river segments studied. Factors considered in the determination are: tradeoffs in management scenarios other than designation; land ownership status; historical, currently existing, and future potential uses of that segment that could be affected; interest expressed by the public, and Tribal, Federal, State, and local agencies; estimated costs for management and protection of identified outstandingly remarkable values; and the ability of agency to manage and/or protect the river.

1.6 River Study Areas

U.S. Department of Agriculture, Forest Service

The river study areas are located on the Ashley, Dixie, Fishlake, Manti-La Sal, and Uinta-Wasatch-Cache National Forests in Utah (See Vicinity Map in this Section). There is one river segment located on a portion of the Manti-La Sal National Forest in Montrose County, Colorado and one segment located on a portion of the Wasatch-Cache National Forest in Uinta County, Wyoming, and those areas are included in the river study areas. In addition, river segments are located in the following Utah Counties: Box Elder, Cache, Carbon, Daggett, Duchesne, Emery, Garfield, Grand, Kane, Millard, Piute, Salt Lake, Sanpete, San Juan, Sevier, Summit, Uintah, Utah, Wasatch, Washington, and Weber. See Appendix A – Suitability Evaluation Reports for individual maps of each river study area.

The Ashley National Forest, with the Supervisor's Office in Vernal, Utah, is located in northeastern Utah and southwestern Wyoming. It encompasses nearly 1.4 million acres (1,287,909 acres in Utah and 96,223 acres in Wyoming). There are 24 eligible river segments totaling 325 miles being studied for suitability.

The Dixie National Forest, with the Supervisor's Office in Cedar City, Utah, occupies almost two million acres and stretches for about 170 miles across southern Utah. There are ten river segments totaling 46 miles being studied for suitability. Four of the ten segments are located on the Dixie National Forest, but administered by the Fishlake National Forest.

The Fishlake National Forest is located in central Utah, with its Supervisor's Office in Richfield, Utah. It encompasses approximately 1.5 million acres and administers approximately 1.7 million acres. There are five river segments totaling 32 miles being studied for suitability.

The 1,413,111-acre Manti-La Sal National Forest is located in southeastern Utah and western Colorado with its Supervisor's Office in Price, Utah. There are ten river segments totaling 157 miles being studied for suitability.

In 2008 following the release of the Draft EIS, the Wasatch Cache and Uinta National Forests combined into one administrative unit named the Uinta-Wasatch-Cache National Forest. The analysis in the Draft EIS was written as two separate forests. Although the forests are now combined into one administrative unit the analysis is separate by forest to make comparison easier for the reader from DEIS to FEIS. The

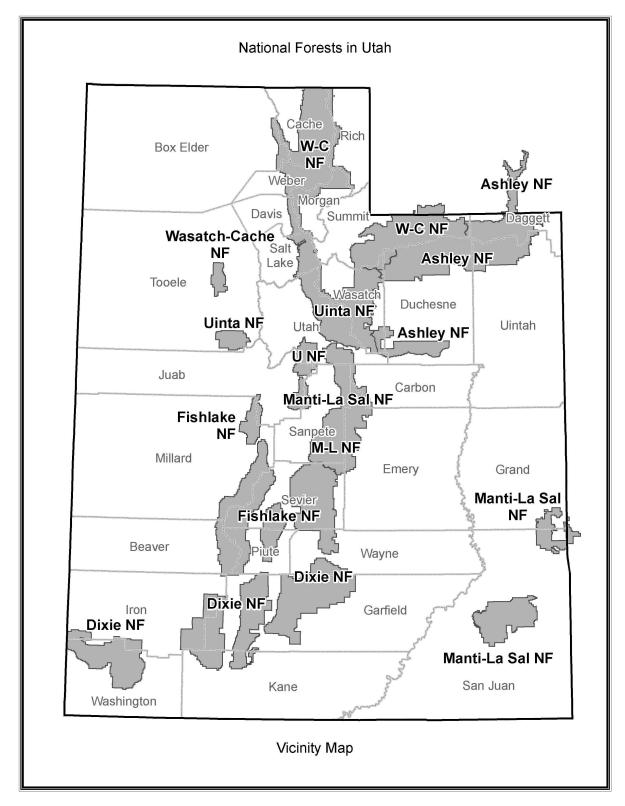
approximately 897,390-acre Uinta portion of the Uinta-Wasatch-Cache National Forest is located in central Utah with its Supervisor's Office in Provo, Utah. There are four river segments totaling 13 miles being studied for suitability. The Wasatch-Cache portion of the Uinta-Wasatch-Cache National Forest encompasses nearly 1.3 million acres of northern Utah and southwestern Wyoming with its Supervisor's Office located in Salt Lake City, Utah. There are 33 river segments totaling 267 miles being studied for suitability.

U.S. Department of the Interior, Bureau of Land Management (BLM)

Ten river segments flow from or directly onto BLM lands, or BLM lands are located on part of the segment. These include: Green River, Lower Dry Fork Creek, Ashley Gorge Creek, Slickrock Canyon, Cottonwood Canyon, The Gulch, Steep Creek, Mamie Creek, Death Hollow Creek, Chippean Canyon and Allen Canyon, Lower Dark Canyon, and Huntington Creek. Two river segments North Fork Virgin River and Mill Creek Gorge flow across private lands before reaching BLM lands. As described in Chapter 1, Section 1.8 – Cooperating Agencies, the BLM is a cooperating agency. For more information and analysis on which rivers the BLM found eligible and/or suitable, refer to Chapter 3, Section 3.14 – Cumulative Effects Analysis and Appendix B – BLM and NPS List of Rivers.

U.S. Department of the Interior, National Park Service (NPS)

None of the river segments being studied are directly connected to segments within National Park Service lands. Some Segments may flow a short distance through other lands before traveling into NPS lands. For more information and analysis, refer to Chapter 3, Section 3.14 – Cumulative Effects Analysis and Appendix B – BLM and NPS List of Rivers.



Note: In 2008 the Wasatch-Cache and Uinta National Forests combined into one administrative unit named the Uinta-Wasatch-Cache National Forest. They are shown separately on the map.

1.7 Decision Framework

Given the purpose and need, the responsible officials will review the proposed action, the other alternatives, and the environmental consequences in order to make the following decision:

Which, if any, of the eligible river segments should be determined suitable for eventual recommendation to the Congress of the United States for inclusion in the National Wild and Scenic Rivers System. The Forest Service may determine that all, some, or none of the segments are suitable for recommendation.

Forest Plan Amendments

The final Record of Decision may also include amendments to the Land and Resource Management Plans (Forest Plans) for the National Forests in Utah to provide direction for management of river segments determined to be suitable for inclusion in the National Wild and Scenic Rivers System.

Forest Plans will be amended as needed to eliminate interim protection language for those eligible river segments that are found not suitable through this study. Some Forests do not have specific interim protection language and will not require amendment. However, the list of eligible river segments will be adjusted to reflect the results of this study. Appendix C - Wild and Scenic River Statutory Requirements and Appendix D - Effects of Managing a River as a Component of the National Wild and Scenic Rivers System identifies the current management direction for wild and scenic rivers under study and the specific changes that would result if a river is found not suitable.

Forest Plans with rivers determined suitable through this study will be amended to include the following standard:

Suitable river segments will be protected consistent with the management guidelines in FSH 1909.12, Chapter 80, Section 82.5. For river segments that were determined eligible but are not determined suitable for inclusion in the National Wild and Scenic Rivers System, these river segments are no longer afforded agency protection as potential wild and scenic rivers.

1.8 Cooperating Agencies

While the management of any wild and scenic river segment in this study designated by Congress would be the primary responsibility of the Forest Service, a number of other government entities are interested in the future of these river segments. The Intermountain Region of the Forest Service has entered into co-operative agreements with the following entities to better understand and address local concerns for the suitability study and Environmental Impact Statement.

State of Utah

The State of Utah is a cooperating agency in the preparation of this EIS. The State and the Forest Service signed a Memorandum of Understanding (MOU) that specified how they would participate. The following is a summary of that MOU:

- 1. Facilitate participation of political subdivisions by coordinating the incorporation of information and comments provided by said entities, as appropriate, into the Wild and Scenic River Suitability analysis process.
- 2. Assist the Forest Service with organizing, planning and coordinating meetings with, and disseminating information and documents to the various political subdivisions for review and comment.
- 3. Provide the Forest Service with special expertise and comments regarding inventories,

assessments and reports completed in association with the Wild and Scenic River Suitability Study and the EIS.

- 4. Participate with the Wild and Scenic River Suitability Analysis Team in the preparation of the various components of the EIS and related documents.
- 5. Assist the Forest Service with the planning and organization of public meetings and with disseminating information and documents to the public.
- 6. Provide review and analysis of the documents leading up to the Draft EIS and review and analysis of the Draft EIS prior to and during public release.
- 7. During the public review periods for the Draft EIS, provide the Forest Service with any comments or recommendations on the Draft EIS and any associated documents that the State believes are useful.
- 8. Provide, at any appropriate time, any other background information that the State believes will be useful to the Wild and Scenic River Suitability Analysis Team.
- 9. Be available to discuss with the Wild and Scenic River Suitability Analysis Team any documents or analyses the State provides.
- 10. Fund its own expenses associated with participation as a Cooperating Agency in the EIS process.

Bureau of Land Management (BLM), Utah State Office

The Utah BLM is a cooperating agency in the preparation of this Draft EIS. The Utah BLM and the Forest Service signed a MOU that specified how they would participate. The following is a summary of that MOU:

- 1. Provide the Forest Service special expertise and comments with regards to inventories, assessments and reports completed in association with the proposed action, and the proposed action itself.
- 2. Provide review and analysis of the Draft EIS prior to and during public release.
- 3. Review and provide comments for first drafts of each section of the Draft EIS.
- 4. Provide the Forest Service with an analysis of how the alternatives to be studied in detail may affect the Utah BLMs constituents, mission and resources. Information from this analysis will be considered to the maximum extent possible and incorporated as appropriate into the draft and Final EIS.
- 5. During the public review periods for the Draft EIS, provide the Forest Service with any comments or recommendations on those documents that the Utah BLM believes are useful.
- 6. Provide, at any time, any other backgrounds information that the Utah BLM believes will be useful to the Wild and Scenic River Suitability analysis team.
- 7. Be available to discuss with the Wild and Scenic River Suitability team any documents or analyses provided by the Utah BLM including withdrawals.
- 8. Fund its own expenses associated with its participation as a Cooperating Agency in the EIS Process.
- 9. Apply BLM expertise towards addressing statewide impacts in the cumulative impact section of the EIS and towards striving for collaborative consistent management across agency boundaries.

Sweetwater County, Sweetwater County Conservation District, Uinta County Conservation District, and Lincoln County, Wyoming.

The Sweetwater County, Sweetwater County Conservation District, Uinta County Conservation District, and Lincoln County, Wyoming, are cooperating agencies in the preparation of this EIS. These entities and the Forest Service signed a Memorandum of Understanding (MOU) that specified how they would participate. The following is a summary of those MOUs:

- 1. Facilitate participation of political subdivisions by coordinating the incorporation of information and comments provided by said entities, as appropriate, into the Wild and Scenic River Suitability analysis process.
- 2. Provide the Forest Service with special expertise and comments regarding inventories,

assessments and reports completed in association with the Wild and Scenic River Suitability Study and the EIS.

- 3. Advise and provide supporting information to the Forest Service about significant environmental, social or economics issues affecting their respective county.
- 4. Advise and provide supporting information to the Forest Service about existing water projects, water needs, and the role that water developments play.
- 5. Provide, at any appropriate time, any other background information that the County believes will be useful to the Wild and Scenic River Suitability Analysis Team.
- 6. Be available to discuss with the Wild and Scenic River Suitability Analysis Team any documents or analyses the County provides.
- 7. Fund its own expenses associated with participation as a Cooperating Agency in the EIS process.

1.9 Interrelationships

By their nature rivers often flow through multiple ownerships and jurisdictions. While the management of any wild and scenic river segments designated by Congress would be primarily the responsibility of the Forest Service, a number of other government entities may be involved in the administration of designated river segments. Hence it is important for these entities to be involved from the outset in the planning for river designations. The Forest Service has consulted with a number of other Federal and state agencies, tribes, and local governments in the preparation of this study.

Tribal Consultation

Through government-to-government meetings and correspondence, agency line officers or a designated official on each of the National Forests in Utah, offered to initiate formal Government-to-Government consultation with Tribal officials during scoping. The goal for these contacts was to share information, answer questions, and ensure that all parties had an adequate understanding of the proposal so they could effectively comment when the Draft EIS was released. J.R. Kirkaldie, Roosevelt/Duchesne District Ranger, Ashley National Forest met and consulted with the Ute Tribe on August 6, 2007 (Kirkaldie 2007). In addition, Tribal officials received notification in the form of scoping and Draft EIS documents and a brief presentation which was given by Faye Krueger, Forest Supervisor on August 10, 2007 at the Utah Tribal Leaders meeting in Pocatello, Idaho. Following scoping and meetings, one comment letter was received from Mr. Tony H. Joe, Jr., Program Manager, Historic Preservation Department/Traditional Culture Program, The Navajo Nation, in response to the Dixie National Forest segments.

Following the release of the Draft EIS, J.R. Kirkaldie also represented the Forest Service at a consultation meeting with the Ute Indian Tribal Business Committee concerning the Draft EIS on September 3, 2008. In September and October 2008, David R. Myers, Deputy Forest Supervisor of the Uinta-Wasatch-Cache National Forest made contact with affected tribes for National Forests in Utah and documented government-to-government consultation (Myers 2008). The Forest Service has consulted with Tribal Governments and will continue to do so, as part of the ongoing process.

Department of the Interior Agencies

Bureau of Land Management (BLM)

The Bureau of Land Management, State of Utah Office is a Cooperating Agency (see description under Section 1.8 – Cooperating Agencies).

Bureau of Reclamation (BOR)

Members of the Wild and Scenic Rivers Team met with the Bureau of Reclamation in August 2007,

February 2008, and July 2008 to get more information regarding BOR projects and withdrawals.

National Park Service (NPS)

In partial fulfillment of the Section 5(d) requirements of the Wild and Scenic Rivers Act, the National Park Service has compiled and maintains a Nationwide Rivers Inventory (NRI), a register of river segments that potentially qualify as national wild, scenic or recreational river areas. The NRI qualifies as a comprehensive plan under Section 10(a)(2)(A) of the Federal Power Act.

The Nationwide Rivers Inventory (NRI) is a listing of more than 3,400 free-flowing river segments in the United States that are believed to possess one or more "outstandingly remarkable" natural or cultural values judged to be of more than local or regional significance. Under a 1979 Presidential directive, and related Council on Environmental Quality procedures, all federal agencies must seek to avoid or mitigate actions that would adversely affect one or more NRI segments. The NRI is a source of information for statewide river assessments and federal agencies involved with stream-related projects.

A presidential directive requires each federal agency, as part of its normal planning and environmental review processes, to take care to avoid or mitigate adverse effects on rivers identified in the Nationwide Rivers Inventory compiled by the NPS. Further, all agencies are required to consult with the NPS prior to taking actions which could effectively foreclose wild, scenic or recreational status for rivers on the inventory.

Pursuant to Section 11 of the Wild and Scenic Rivers Act, the NPS has been providing technical assistance to states in the conduct of statewide river assessments and inventories. These efforts provide a source for potential future additions to the Nationwide Rivers Inventory and the National Wild and Scenic Rivers System especially as State administered components. (http://www.ncrc.nps.gov/rtca/nri/auth.html)

Fish and Wildlife Service (FWS)

The Fish and Wildlife Service is on the mailing list to receive copies of the scoping letter, Draft EIS, and any other further correspondence. Depending on the results of the Biological Assessment and Biological Evaluation, biologists on the Wild and Scenic Rivers Team may be required to consult with the FWS and this will be documented in the Record of Decision.

Other Federal Agencies

Federal Energy Regulatory Commission (FERC)

The Federal Energy Regulatory Commission, or FERC, is an independent agency that regulates the interstate transmission of electricity, natural gas, and oil. FERC also reviews proposals to build liquefied natural gas terminals and interstate natural gas pipelines as well as licensing hydropower projects. (http://www.ferc.gov/about/ferc-does.asp)

On rivers determined eligible or suitable through the 5(d)(1) process, the Forest Service is charged to protect the river's free-flowing condition to the extent of Forest Service authority. The Forest Service would affect actions of other agencies including FERC through voluntary partnership.

When river segments are designated, Section 7(a) of the Wild and Scenic Rivers Act directs all federal agencies to protect the river's free-flowing condition and other values. More specifically, the Act prohibits the FERC from licensing the construction of hydroelectric facilities on rivers that have been designated as components of the National System. Further, the Act prohibits other federal agencies from assisting in the construction of any water resources project that would have a direct and

adverse effect on a designated river. Section 7(a) of the Act recognizes that water resource projects, above or below a designated wild and scenic river would not be precluded from licensing provided the project does not invade the area or unreasonably diminish the river values present at the time of designation. Determinations under Section 7(a) are made by the river-administering agency.

Refer to the *Wild and Scenic Rivers Act: Section 7*, a technical paper of the Council (May 1997), for a discussion of standards and presentation of procedures to evaluate the effects of proposed water resources projects. The Department of Agriculture has regulations governing the applicability of Section 7 at 36 CFR Part 297.

U.S. Environmental Protection Agency (EPA)

All environmental impact statements (EISs) prepared by federal agencies are filed with EPA. Each week, the EPA publishes in the *Federal Register* a "Notice of Availability" for all of the EISs filed with EPA. The EPA "Notice of Availability" is the official start of the public comment period required under the Council on Environmental Quality's regulations implementing NEPA. In addition, the EPA provides comments on NEPA projects.

State Agencies

State of Utah

The State of Utah is a cooperating agency in the preparation of the Draft and Final EIS. See description under Section 1.8 – Cooperating Agencies. Mr. Val Payne was a member of the Wild and Scenic Rivers Interdisciplinary Team. The Forest Service, along with Mr. Payne presented approximately 17 public meetings in the State of Utah, in Lyman, Wyoming, and Paradox, Colorado during scoping in 2007. Mr. Payne attended the majority of the 10 public meetings held in the State of Utah and Lyman, Wyoming during the Draft EIS comment period in 2008. Mr. Payne was also present at most meetings with the Forest Service, various Counties and Associations of Governments (AOGs).

State Historical Preservation Officers (SHPOs)

The SHPOs received correspondence regarding this project during scoping. During the analysis, if the archaeologist determines the project will cause impacts to archaeological sites, the archaeologist will seek archaeological clearance with the SHPOs. This will be documented in the Record of Decision.

State Congressional Delegations

Members of the Utah, Wyoming, and Colorado Congressional Delegations received correspondence and briefings from the Wild and Scenic Rivers Team and the State/Forest Service Coordinator, Mr. Tim Garcia. Local congressional staff has been briefed regularly by individual forests.

See Chapter 4 for a list of state agencies that received correspondence regarding this project.

Counties

The Forest Service and the State of Utah provided briefings to many counties and the regional Associations of Governments (AOGs).

1.10 Public Involvement

The Notice of Intent (NOI) to prepare a Draft EIS was published in the *Federal Register* on April 30, 2007. Approximately 2,700 postcards and scoping letters were mailed to government officials,

organizations, and the public. Since April 2007, a website has been maintained including study newsletters, public meeting notices, maps, list of rivers, and other relevant information (http://www.fs.fed.us/r4/rivers/). In addition, as part of the public involvement process, the Forest Service has listed the project on the Forest Service Schedule of Proposed Actions (SOPA) since April 2007. The SOPA is posted on the Forest Service web page at: http://www.fs.fed.us/sopa/index.php.

In May, June, and July 2007, news releases were sent to and appeared in various newspapers in Utah, Wyoming, and Colorado announcing project details and upcoming meetings. The Forest Service in conjunction with the State of Utah held 17 public open houses, met with counties and regional AOGs and Tribal Governments, and held informal meetings upon request. Fliers were posted in local towns to announce open houses. Approximately 290 people attended public open houses held in Lyman, Wyoming; Paradox, Colorado; and Moab, Castle Dale, Ephraim, Richfield, Cedar City, Escalante, Logan, Park City, Vernal, Heber City, Oakley, Provo, Saint George, Salt Lake City, and Monticello, Utah. County officials, Congressional staff, landowners, mining claimants, local residents, interest group members, and others who had interest regarding the river segments attended the workshops

Over 3,000 scoping comments were received and reviewed. Scoping comments were summarized and posted on the website on July 23, 2007 (see project record Summary of Scoping Comments, Draft Version – July 19, 2007) and updated on January 9, 2008 (see project record Summary of Scoping Comments, Final Version – January 9, 2008). The Forest Service used the insights from the scoping comments to identify issues and concerns that were not identified through internal deliberations, to identify potential alternatives to the proposed action, and to obtain a preliminary assessment of potential environmental, social, and economic effects. The interdisciplinary team evaluated and considered the content of scoping comments from the public, other agencies, and the interdisciplinary team, the forest supervisors developed a list of six issues to be analyzed in depth (see Section 1.11 – Issues).

On December 7, 2007 a Notice of Availability was published in the *Federal Register* announcing the availability of the Draft EIS. Notices were published in newspapers and approximately 3,000 copies of the Draft EIS or postcards were sent to the public announcing availability of the Draft EIS. Ten public meetings were held January to February 2008 in Lyman, Wyoming and Provo, Escalante, St. George, Richfield, Monticello, Huntington, Vernal, Ephraim, Salt Lake City, and Logan, Utah. The comment period for the Draft EIS ended February 15, 2008. The Draft EIS comment period elicited approximately 375 original responses and 2,183 organized campaign responses for a total of 2,558 total responses. All comments on the Draft EIS, oral or written or electronic, that were postmarked, e-mailed, or delivered by February 15, 2008, were included in the public comment content analysis process, recorded in a database, and summarized for use by the NEPA Services Group and sent to the Wild and Scenic Rivers Interdisciplinary Team and the officials responsible for the decision. See Chapter 6 – Agency Responses to Public Comment.

Petitions in support of several Utah river segments were received approximately four months after the close of comment period for the DEIS. Those petitions contain over 15,000 signatures in support of river segments. They include: petition in support of Utah's Renowned Rivers; petition in support of Fish and Gooseberry Creeks; petition in support of the Green River; and petition in support of the Logan River system. The petitions were signed by a variety of interested publics. Utah's Renowned Rivers is a list of Utah rivers that Utah Rivers Council developed that contain qualities that they believe support a suitability determination. They are: the Green River, the Logan River System, Headwaters of the Bear River, Upper Uinta River, Upper Yellowstone river, North fork of the Virgin River, Segments of the Provo River, East Fork Blacks Fork, Henry's Fork, and Whiterocks River system.

1.11 Issues

The Forest Supervisors considered all relevant issues raised by the public and other agencies during the scoping and Draft EIS process to develop the alternatives (40 CFR 1501.7). As a result of that process, six issues to be analyzed in depth guided the development and evaluation of alternatives.

Issues to be Analyzed in Depth

The Forest Supervisors identified the following six issues during scoping which will be analyzed in depth in Chapter 3:

Issue 1 – Designation of river segments into the National Wild and Scenic River System may affect existing and future water resource project developments.

Water resource projects by definition include: dams, diversions, and other modifications of the waterway (WSR Act 16b). Of concern are the impacts on existing and potential water resources projects or facilities on, below, or adjacent to eligible streams being considered for designation. Respondents expressed concerns that a Wild and Scenic River designation may affect the management or delivery of water supplies from existing or future authorized water resources development projects or facilities.

The Wild and Scenic Rivers Act prohibits the Federal Energy Regulatory Commission (FERC) from licensing the construction of hydroelectric facilities on rivers that have been designated as components of the National System. Further, the Act prohibits other federal agencies from assisting in the construction of any water resources project that would have a direct and adverse effect on a designated river. Section 7(a) of the Act recognizes that water resource projects, above or below a designated wild and scenic river would not be precluded from licensing provided the project does not invade the area or unreasonably diminish the river values present at the time of designation. Determinations of proposed water resources projects under Section 7(a) are made by the river-administering agency.

Measurement Indicator(s):

- Miles of river affected by water resources projects.
- List of reasonably foreseeable potential water development projects by river.
- Social / economic impacts (see Issue 3).

Issue 2 – Uses and activities may be precluded, limited or enhanced if the river segment and its corridor were included in the National System.

Depending on the classification of a river, designation could preclude, limit, or enhance some uses and activities. A variety of existing and potential uses and activities including: grazing / agricultural, transportation system maintenance or development, access, recreation, mining/minerals/energy development, and habitat and/or watershed restoration projects occur within or near the eligible rivers. Respondents were concerned that a suitability finding would preclude or limit certain types of activities. Others suggested suitability would enhance some uses and activities.

Measurement Indicators:

- Miles by Wild, Scenic, or Recreational classification.
- List of existing and reasonably foreseeable multiple use activities affected by designation.

Table 1.12.1 gives a brief explanation of the impacts of designation on various activities. See Chapter 3 for a more detailed explanation.

Table 1.12.1. Activities that might be affected by a Wild, Scenic, and/or Recreational designation.			
Activity	Impacts of Designation		
Grazing /	Generally, existing agricultural practices (e.g., livestock grazing activities) and related structures		
Agricultural	would not be affected by designation. The Act does not give federal agencies authority to regulate		
	private land.		
	Activities and practices inside the corridor are dependent on the type of classification (Wild,		
	Scenic, or Recreational); the values for which the river was designated; and land use		
	management objectives. The level of protection should be commensurate with the identified river		
	values.		
	Guidelines issued by the Secretary of Agriculture and the Secretary of the Interior indicate that		
	livestock grazing and agricultural practices should be similar in nature and intensity to those		
	present in the area at the time of designation.		
Transportation	Wild. New roads are not generally compatible with this classification. A few existing roads		
System	leading to the boundary of the river corridor may be acceptable. New trail construction should		
Maintenance or	generally be designed for nonmotorized uses. However, limited motorized uses that are		
Development	compatible with identified values and unobtrusive trail bridges may be allowed. New airfields may		
	not be developed.		
	Scenic . New roads and railroads are permitted to parallel the river for short segments or bridge		
	the river if such construction fully protects river values (including river's free-flowing character).		
	Bridge crossings and river access are allowed. New trail construction or airfields must be		
	compatible with and fully protect identified values. Recreational . New roads and railroads are permitted to parallel the river if such construction fully		
	protects river values (including river's free-flowing character). Bridge crossings and river access		
	are allowed. New trail construction or airfields must be compatible with and fully protect identified		
	values.		
	Federal WSR-administering agencies need to work with the Federal Highway Administration		
	(FHWA) pursuant to Section 4(f) of the Department of Transportation Act of 1966 in protecting the		
	values for which the river was designated and in accordance with the river management plan. Any		
	FHWA projects which may affect free flow (i.e., bridges, roadway improvements, etc.) are also		
	subject to evaluation by the river-administering agency under Section 7 of the Act.		
Access	Wild . Motorized travel on land or water may be permitted, but is generally not compatible with		
7.00000	this classification.		
	Scenic, Recreational. Motorized travel on land or water may be permitted, prohibited, or		
	restricted to protect the river values.		
Recreation	Section 10(d) of the WSR Act provides the USFS the authority to use its general statutory		
	authorities to protect WSR values. Some of the most important laws applicable to the USFS		
	include the Organic Administration Act, Multiple Use-Sustained Yield Act, and National Forest		
	Management Act.		
	This section also allows the USFS to require special-use permits for all commercial guiding		
	services on WSRs flowing through federal or private lands. The authority is codified in regulation		
	(36 CFR, Part 261), with its scope defined as "an act or omission" within the designated		
	boundaries of a component of the National Wild and Scenic Rivers System." Specifically, Section		
	261.10(c) prohibits conducting any business activity within the boundaries of a WSR "unless		
	authorized by federal law, regulation, or special-use authorization." If use regulation is necessary		
	to protect river values, Section 261.58(z) allows the USFS to prohibit by order "entering or being		
	on lands or waters within the boundaries of a component of the National Wild and Scenic Rivers		
	System."		
	Requiring special-use permits for commercial guides and, as appropriate, nonregulatory or		
	regulatory permits for private on-river and/or in-corridor river use allows the USFS to provide a		
	level of public safety, to maintain a desired recreation experience, and to protect biological and		
	physical values. On-river limitations may include, for example, restrictions on the numbers of		
	private and commercial boaters, timing of use, and type and size of craft. In-corridor limitations		
	may include, for example, restrictions on party size, timing of use, and type of activities.		
Mining/	Federal lands within the boundaries of river areas (one-quarter mile from the bank on each side of		
Minerals/	the river) designated and classified as <u>Wild</u> are withdrawn from appropriation under the mining		
Energy	and mineral leasing laws by Sections 9(a) and 15(2) of the Act. Federal lands within the		
Development	boundaries of river areas designated and classified as Scenic or Recreational are not withdrawn		
	under the Act from the mining and mineral leasing laws.		
	Existing valid claims or leases within the river boundary remain in effect, and activities may be		
	allowed subject to regulations that minimize surface disturbance, water sedimentation, pollution,		
	and visual impairment. Reasonable access to mining claims and mineral leases will be permitted.		
1	Mining claims, subject to valid existing rights, can be patented only as to the mineral estate and		

Table 1.12.1. Activities that might be affected by a Wild, Scenic, and/or Recreational designation.

Activity	Impacts of Designation	
	not the surface estate, subject to proof of discovery prior to the effective date of designation.	
	For rivers designated as <u>Wild</u> , no new mining claims or mineral leases can be granted; however,	
	existing valid claims or leases within the river boundary remain in effect, and activities may be	
	allowed subject to regulations that minimize surface disturbance, water sedimentation, pollution	
	and visual impairment.	
	For rivers designated as <u>Scenic or Recreational</u> , filing of new mining claims or mineral leases is	
	allowed but is subject to reasonable access and regulations that minimize surface disturbance,	
	water sedimentation, pollution, and visual impairment.	
Habitat /	Section 13(a) of the WSR Act clarifies that the role of the states in management of fish and wildlife	
Watershed	is unaffected by the Act. The river-administering agency remains responsible, however, for	
Restoration	evaluation of components of fish or wildlife restoration or enhancement projects that are also	
Projects	water resources projects and subject to Section 7(a) of the Act. In most instances, such projects	
	would have a beneficial effect on WSR values; however, they must be designed to avoid adverse	
	effects on free flow and other river-related values.	

Source: FSH 1909.12, Chapter 80, Section 82.51; Marsh 2006.

Issue 3 – Designation of a Wild and Scenic River could change the economy of a community.

Many people expressed concern that finding a river segment suitable would have an impact on the local economy and current lifestyle of a community because certain activities may not be allowed and future water resources projects may be prohibited. Some were concerned that designation would affect future water rights and limit the potential for community growth. Others commented that designation would bring additional tourism and provide an economic benefit to communities.

Measurement Indicators:

- List of river segments by county.
- General population / expected growth of counties.
- Social and economic impacts of river segments by county.

Issue 4 – Designation offers long-term protection of resource values.

Many people commented that they would like to see river segments designated into the National Wild and Scenic Rivers System to provide long-term protection of in-stream, shoreline, and upland resources values. Specifically they commented that designation of a river can help protect unique or rare river values and basin integrity and provide ecological benefits. Some commented that long-term protection can be provided by designation where existing local, state, and federal regulations are seen as inadequate to protect in-stream and shoreline resources. Others believe designation would help preserve recreational activities and the ORVs for which the segment was found eligible. Some felt designation would protect segments from future activities including water development projects.

Measurement Indicators:

- Miles by Wild, Scenic, or Recreational classification.
- Analysis of the impacts to outstandingly remarkable values (ORVs) by river.

Issue 5 – Consistency with wild and scenic river studies conducted by the Bureau of Land Management and National Park Service.

The public and the three federal river study agencies (FS, BLM, and NPS) identified a concern about consistency in the study process. All three agencies have river studies in various stages of completion. There should be consideration that the outcome of this suitability study should be consistent among the agencies for rivers that flow from the National Forest onto lands administered by these other agencies.

None of the river segments being studied are directly connected to segments within the National Park Service. This study does not consider connections with NPS segments because of their distance from the National Forests.

Measurement Indicators:

- Miles of river by alternative that connect to other agencies.
- Miles of river flowing onto other agency lands, and what tentative classification and suitability findings are being considered.

Issue 6 – Consistency with state, county, and local government laws and plans.

Some respondents expressed concern about collaborating with state agencies (including Colorado and Wyoming). Some respondents were concerned about the impact to the Colorado River Interstate Compact (WSR Act 13(e) interstate compacts are unaffected by the Act). Some counties expressed that support would be withheld until the process is consistent with Section 63-38d-401 of the Utah Code Annotated, which defines the State of Utah's policies and positions on Wild and Scenic River designations, of which one concern has been that there is a demonstrated presence of water flowing at all times. Some counties expressed that designation of river segments is not compatible with county plans. Other counties expressed support for finding segments suitable for designation in Wilderness or on some segments in their county. Many Counties expressed they would not be involved with future river management, including funding.

Measurement Indicators:

- Consistent with Section 63-38d-401(8)(a)(i) of the Utah Code Annotated.
- Consistency with county plans.

Other Issues

Other Issues were identified as those: 1) outside the scope of the proposed action; 2) already decided by law, regulation, Forest Plan, or other higher level decision; 3) irrelevant to the decision to be made; or 4) conjectural and not supported by scientific or factual evidence. The Council on Environmental Quality (CEQ) NEPA regulations explain this delineation in Sec. 1501.7, "...identify and eliminate from detailed study the issues which are not significant or which have been covered by prior environmental review (Sec. 1506.3)..."

The following issues were determined to fit under "Other Issues" and will not be analyzed in depth in Chapter 3:

Impacts to other landowners. Wild and Scenic river designation does not authorize the Forest Service to regulate or control activities on private land. However, projects on private land that may require the use of designated federal land would be subject to additional study and requirements and some may be precluded if they adversely affect wild and scenic river values. Impacts to other land owners did not drive an alternative because most river segments studied have few private inholdings. Perceived impacts to other landowners are discussed under other issue statements (e.g., Issue 1 discusses water resources projects, Issue 2 discusses other uses and activities, Issue 3 discusses economic analysis, Issue 5 discusses consistency with BLM and NPS, etc.).

Under the Wild and Scenic Rivers Act, designation neither gives nor implies government control of private lands within the river corridor. The Forest Service has no authority to regulate or zone private lands and would not seek authority to do so. People living within a river corridor would be able to use

their property as they had before designation. Land use controls on private lands are solely a matter of state and local zoning. The federal government has no power to regulate or zone private lands under the Act; however, administering agencies may highlight the need for amendment to local zoning (where state and local zoning occurs). Although the Act includes provisions encouraging the protection of river values through state and local governmental land use planning, there are no binding provisions on local governments. (Interagency Wild and Scenic Rivers Coordinating Council Q & A Compendium, 2006).

The final decision will apply only to river segments located on National Forest System lands. If Congress chooses to add any of the determined suitable river segments to the National Wild and Scenic River System, the Forest Service would be required to develop Comprehensive River Management Plan (CRMP). Section 3(b) of the Wild and Scenic Rivers Act requires the establishment of detailed boundaries (an average of not more than 320 acres per river mile). At that time, the boundary would be adjusted to exclude private, State, or other Federal agency land located at the end or beginning of the river segment. Congress could include private lands (in holdings) within the boundaries of the designated river area, however, management restrictions would apply only to public lands.

Impacts to water rights. Of concern is the impact on water rights if a river segment is found suitable and designated by Congress. Designation as a wild and scenic river would not affect existing, valid water rights. The Wild and Scenic Rivers Act creates a federal reserved water right for a quantity of water sufficient to meet the purposes of the Act on designated river segments, but that federal reserved water right would be junior to existing water rights. The Forest Service would have the responsibility to preserve each designated segment in its free-flowing condition to protect its outstandingly remarkable values. The quantity of water necessary to fulfill that responsibility would be determined through assessments of instream flow needs, which would define the federal reserved water right.

A new federal reserved water right asserted by a wild and scenic river designation would be junior to all valid and existing rights in accordance with Utah State water law. This action would have no impact on existing water rights whether upstream or downstream because it would be junior to any existing right.

Appendix E – Valid Existing Water Rights, includes maps identifying current valid existing water rights in the proposed Wild and Scenic River segments were created using the Utah Division of Water Rights (UDWRT) Water Right Points of Diversion GIS data available for download from the UDWRT website. This mapped data is displayed on the UDWRT website specifically for this Wild and Scenic River Suitability Study and can be found on their website. For color maps visit: http://utstnrwrt6.waterrights.utah.gov/mapserver/wildscenic/startup.htm and for black and white maps visit: http://utstnrwrt6.waterrights.utah.gov/mapserver/wildscenic/startup.htm and for black and white maps visit: http://utstnrwrt6.waterrights.utah.gov/mapserver/wildscenic/startup.htm and for black and white maps visit: http://utstnrwrt6.waterrights.utah.gov/mapserver/wildscenic/startup.htm and for black and white maps visit: http://utstnrwrt6.waterrights.utah.gov/mapserver/wildscenic/startup.htm and for black and white maps visit: http://utstnrwrt6.waterrights.utah.gov/mapserver/wildscenic/startup.htm. The maps show the Wild and Scenic River segments, their drainage basin and the UDWRT Points of Diversion within the basin. The mapped Points of Diversion include water uses for domestic, municipal, irrigation, mining, power, stock watering, and other uses and include approved, perfected, and unapproved water right applications. Valid existing water rights depicted belong to a variety of entities from private to government.

Redundancy in protection / dual designation. Dual designation refers to the designation of a wild and scenic river located in an area already protected by Congressional designation, such as Wilderness, or a riparian national conservation area. Some respondents commented that those river segments with current protection, such as Wilderness, should be found suitable because they would be the easiest to manage since there are current restrictions on types of activities. Some respondents commented that segments in designated Wilderness areas are already protected; therefore, they don't need an additional layer of protection. Others commented that rivers should not be found suitable because outstandingly remarkable values are already being protected by Forest Plans. This issue did not drive an alternative. The Interdisciplinary Team looked at alternatives regarding designating segments in Wilderness, but felt that the ORVs and other values didn't stop at the Wilderness boundary. Some also commented that congressional designation provided better protection of river segments than those currently under administrative designations in forest land and resource management plans because they would not be subject to change through future administrative study.

Cost to Federal government of administering and managing river segments. Some respondents were concerned about the perceived high cost of administering wild and scenic rivers and wanted this to be a separate issue considered. However, addressing the cost of administrating and managing designated wild and scenic rivers is one of the suitability factors in the analysis and will be considered in this context.

CHAPTER 2

DESCRIPTION OF ALTERNATIVES

Changes in Chapter 2 between Draft and Final EIS

Section 2.2 – Alternatives Considered in Detail.

River segments in Alternatives 3 and 4 have been modified due to the clarification of the definition of a reasonably foreseeable water project and updates from information submitted during the DEIS comment period. The difference between the two alternatives was that Alternative 3 contained those river segments that did not have existing or reasonably foreseeable water projects or other developmental activities and Alternative 4 contained segments that could have been adversely affected by existing or reasonably foreseeable future water resource projects or other developmental activities. In the Draft EIS, river segments in Alternatives 3 and 4 included the best representation of outstanding remarkable values and were based on the best available information about potential projects at the Draft EIS release. Between the Draft and Final EIS, new information was found or presented about reasonably foreseeable developments that caused shifting of rivers between Alternatives 3 and 4.

A description of Alternative 7 has been added. Alternative 7 was developed based on the key issues described in Chapter 1, comments received during public open houses and over 2,500 written comments from DEIS reviewers, and an assessment of factors documented in the Suitability Evaluation Reports (Appendix A – Suitability Evaluation Reports).

<u>Section 2.4 – Comparison of Alternatives</u> has been updated.

<u>Section 2.5 – Preferred Alternative</u> changed from Alternative 3 in the Draft EIS to Alternative 7 in the Final EIS.

Section 2.5 - Environmentally Preferred Alternative was added.

CHAPTER 2. DESCRIPTION OF ALTERNATIVES

2.1 Introduction

This chapter describes and compares seven alternative groupings of eligible river segments to recommend for wild and scenic river designation. It includes a map and list of rivers for each action alternative considered. It also describes alternatives considered, but dismissed from detailed study.

Section 2.4 of this chapter summarizes the environmental effects presented in Chapter 3 and presents the alternatives in comparative form, sharply defining the differences between each alternative and providing a clear basis for choice among options by the decision makers and the public. Some of the information used to compare the alternatives is based upon the design of the alternative and some of the information is based upon the environmental effects of implementing each alternative.

2.2 Alternatives Considered in Detail ____

The Forest Service developed seven alternatives, including the no action and the six action alternatives, in response to issues raised by the public during the scoping process and the Draft Environmental Impact Statement (EIS) comment period. Action alternatives range from an alternative with no river segments, to one with three river segments (45 miles), to an alternative with 50 river segments (530 miles) that are found suitable for designation in the National Wild and Scenic Rivers System (National System). The no action alternative maintains the eligibility of all 86 rivers and continues interim management protections, but does not make a suitability determination at this time. Section 2.2 describes the alternatives considered in detail.

Following release of the DEIS, river segments in Alternatives 3 and 4 have been modified due to the clarification of the definition of a reasonably foreseeable water project and updates from information submitted during the DEIS comment period. The difference between the two alternatives was that Alternative 3 contained those river segments that did not have existing or reasonably foreseeable water projects or other developmental activities and Alternative 4 contained segments that could have been adversely affected by existing or reasonably foreseeable future water resource projects or other developmental activities. In the Draft EIS, river segments in Alternatives 3 and 4 included the best representation of outstanding remarkable values and were based on the best available information about potential projects at the Draft EIS release. Between the Draft and Final EIS, new information was found or presented about reasonably foreseeable developments that caused shifting of rivers between Alternatives 3 and 4.

Following the release of the DEIS, Alternative 7 was developed based on the key issues described in Chapter 1, comments received during public open houses and over 2,500 written comments from DEIS reviewers, and an assessment of factors documented in the Suitability Evaluation Reports (Appendix A – Suitability Evaluation Reports).

Alternative 1 – No action, maintain eligibility of all river segments.

In the no action alternative suitability findings would be deferred and current management practices would continue. All 86 river segments (a total of 840 miles) would continue to be managed as "eligible" for their potential inclusion into the National Wild and Scenic Rivers System (National System), and the Forest Service would continue to use its existing authorities to protect free flow, water quality, ORVs, and recommended tentative classifications (interim management outlined in FSH 1909.12, Chapter 80 - Wild

and Scenic River Evaluation). Management would continue to be in accordance with existing laws and regulations and land and resource management plans. No amendments to Forest Plans would be necessary as this alternative maintains the status quo.

For a complete list of all 86 river segments, see Chapter 3, Table 3.2.1.

Immediate Actions:

- Suitability study would not be completed.
- All 86 river segments would continue to be considered "eligible" for designation.
- Continue existing interim protection of free flow, ORVs and recommended classification as provided by direction in Forest Plans, and existing laws and regulations.
- Use conflicts between eligible river segments and other proposed actions would be dealt with on a case-by-case basis.

Alternative 2 – No rivers recommended.

In this alternative, all 86 river segments would be determined "not suitable" for designation. Consequently, none of the river segments would be recommended for inclusion in the National System, and interim protection as potential wild and scenic rivers would be removed. Protection of river values would revert to the direction provided in the underlying land and resource management plans for the area. Forest Plan amendments would be made as necessary to remove any specific interim protections as eligible river segments.

For a complete list of all 86 river segments, see Chapter 3, Table 3.2.1.

Immediate Actions:

- All river segments would be found not suitable.
- No rivers would be recommended for designation.
- All 86 river segments would have no wild and scenic river status.
- Forest Plans would be amended to remove any wild and scenic eligible river interim measures to protect free flow, ORVs, and recommended classification, for river segments in this study.
- These river segments would be managed under remaining Forest Plan direction, regulations and law.

Alternative 3 – Recommend rivers that best represent Utah ORVs while having the least affect on existing or reasonably foreseeable future water resources projects and other developmental activities.

In this alternative, a suitable determination would be made for 43 river segments including 179 miles classified as Wild, 98 miles classified as Scenic, and 94 miles classified as Recreational, that best represent Utah ORVs while having the least impact to future planned development. The Forest Supervisors chose river segments that would contribute regional uniqueness to the Wild and Scenic Rivers System that would also have the least affect on reasonably foreseeable future water resources projects (dam, diversion, and other modification of the waterway (WSR ACT 16B)) or other activities (e.g., potential road building projects, mining, etc.) that would result in an irretrievable commitment or loss of ORVs. This alternative contributes to the diversity of the National System while having the least adverse economic effect to the State of Utah.

Criteria:

1) Recognized those segments that contribute uniqueness and/or diversity of ORVs to a National System as represented by the best examples on the National Forests in Utah.

2) Reasonably foreseeable future water resources projects include those dams, diversions, or other modification of waterways that have completed and approved plans, project documents that are in the final stages of the NEPA process (e.g., final or draft environmental impact statement or an environmental assessment), or projects that are documented as approved and ready to implement.

Definitions: Other activities include reasonably foreseeable future road building projects, mining, incompatible withdrawals, that would result in an irretrievable commitment of ORVs. Reasonably foreseeable future projects has been defined as those Federal or Non-Federal projects not yet undertaken that are based on information presented to the Wild and Scenic Rivers Interdisciplinary Team which includes: completed and approved plans, project documents that are in the final stages of the NEPA process (e.g., final or draft environmental impact statement or an environmental assessment), or projects that are documented as approved and ready to implement.

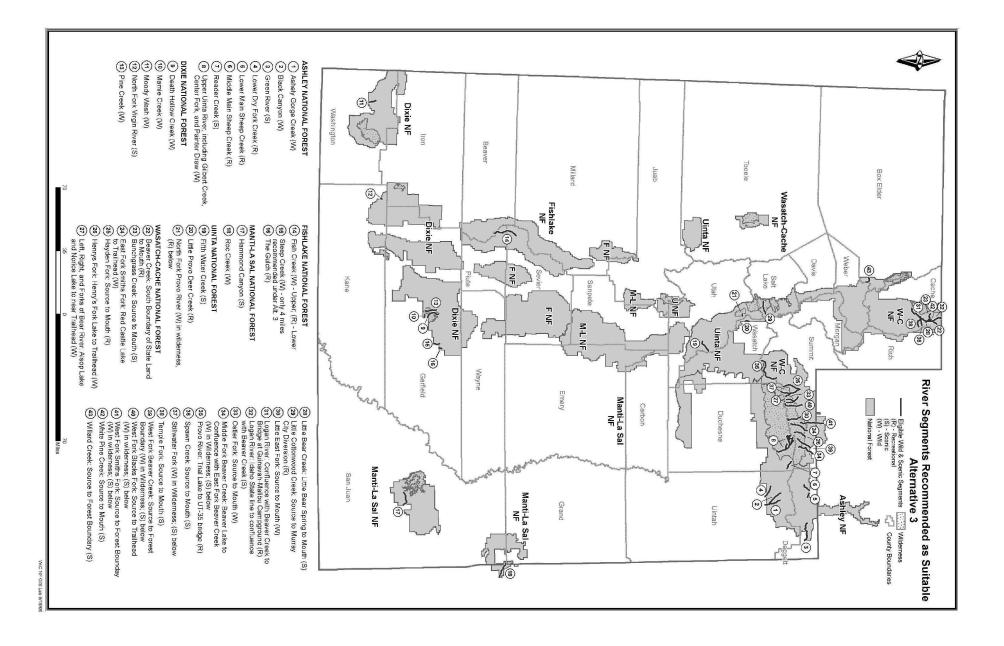
Immediate Actions:

- 43 river segments totaling 370 miles would be determined suitable.
- 43 river segments including 179 miles classified as Wild, 98 miles classified as Scenic, and 94 miles classified as Recreational would be recommended for designation.
- Forest Plans would be amended, as needed, to provide interim measures to protect free flow, ORVs, and recommended classification for these 43 river segments as provided in FSH 1909.12, Chapter 80, Section 82.5.
- 43 river segments would not be recommended for inclusion in the National System, and interim protection as potential wild and scenic rivers would be removed. Protection of river values would revert to the direction provided in the underlying land and resource management plans for the area. Forest Plan amendments would be made as necessary to remove any specific interim protections as eligible river segments.

Alternative 3 – River Segments	Miles	Classification
Ashley National Forest		
Ashley Gorge Creek	10	Wild
Black Canyon	10	Wild
Green River	13	Scenic
Lower Dry Fork Creek	7	Recreational
Lower Main Sheep Creek	4	Recreational
Middle Main Sheep Creek	5	Recreational
Reader Creek	6	Scenic
Upper Uinta River, including Gilbert Creek, Center Fork, and Painter Draw	40	Wild
Dixie National Forest		
Death Hollow Creek	10	Wild
Mamie Creek	2	Wild
Moody Wash	5	Wild
North Fork Virgin River	1	Scenic
Pine Creek	8	Wild
Fishlake National Forest		
Fish Creek	15	Wild - Upper (4.3 mi.); Recreational - Lower (10.5 mi.)
Steep Creek – Only 4 miles is recommended as suitable under this alternative. (This segment is located on the Dixie NF, but is administered by the Fishlake NF.)	4	Wild
The Gulch (This segment is located on the Dixie NF, but is administered by the Fishlake NF.)	2	Recreational
Manti-La Sal National Forest		
Hammond Canyon	10	Scenic
Roc Creek	9	Wild

Table 2.2.1. River segments included in Alternative 3.

Alternative 3 – River Segments	Miles	Classification
Uinta National Forest		
Fifth Water Creek	8	Scenic
Little Provo Deer Creek	3	Recreational
North Fork Provo River	1	Wild within Wilderness
		(0.9 mi.); Recreational
		below Wilderness (0.4
		mi.)
Wasatch-Cache National Forest		
Beaver Creek: South Boundary of State Land to Mouth	3	Recreational
Bunchgrass Creek: Source to Mouth	5	Scenic
East Fork Smiths Fork: Red Castle Lake to Trailhead	12	Wild
Hayden Fork: Source to Mouth	12	Recreational
Henry's Fork: Henry's Fork Lake to Trailhead	8	Wild
Left, Right, and East Forks Bear River: Alsop Lake and Norice Lake to near	13	Wild
Trailhead		- ·
Little Bear Creek: Little Bear Spring to Mouth	1	Scenic
Little Cottonwood Creek: Source to Murray City Diversion	8	Recreational
Little East Fork: Source to Mouth	9	Wild
Logan River: Confluence with Beaver Creek to Bridge at Guinavah-Malibu	19	Recreational
Campground		- ·
Logan River: Idaho State line to confluence with Beaver Creek	7	Scenic
Ostler Fork: Source to Mouth	4	Wild
Middle Fork Beaver Creek: Beaver Lake to Confluence with East Fork Beaver	11	Wild in Wilderness (6.9
Creek		mi.); Scenic below
		wilderness (4.2 mi.)
Provo River: Trial Lake to U35 Bridge	20	Recreational
Spawn Creek: Source to Mouth	4	Scenic
Stillwater Fork: Source to Mouth	14	Wild within Wilderness
		(6 mi.); Scenic below
Tomala Farly Course to Mouth		Wilderness (8 mi.)
Temple Fork: Source to Mouth West Fork Beaver Creek: Source to Forest Boundary	<u>6</u> 10	Scenic Wild in Wilderness (4.6
West Fork beaver creek. Source to Forest boundary	10	mi.); Scenic below
West Fork Blacks Fork: Source to Trailhead	12	wilderness (5.5 mi.) Wild in Wilderness (8.0
West Fork Blacks Fork. Source to Trainleau	12	mi.); Scenic below
		Wilderness (3.9 mi.)
West Fork Smiths Fork: Source to Forest Boundary	14	Wild (4 mi.); Scenic (10
west for chilling for. Oblice to forest boundary	14	mi.)
White Pine Creek: Source to Mouth	1	Scenic
Willard Creek: Source to Forest Boundary	4	Scenic
Total	370	21 Wild classifications
i otai	miles	(178.7 miles)
		17 Scenic
		classifications (97.6 miles)
		12 Recreational
		classifications
		(93.9 miles)



Alternative 4 – Recommend rivers that best represent Utah ORVs that could be adversely affected by existing or reasonably foreseeable future water resources projects and other developmental activities.

In this alternative, a suitable determination would be made for three river segments including no miles classified as Wild, 22 miles classified as Scenic, and 23 miles classified as Recreational, that best represent Utah ORVs that are also most at risk of future planned development. The Forest Supervisors chose river segments that would contribute regional uniqueness to the Wild and Scenic Rivers System that would also be potentially adversely affected by reasonably foreseeable future water resources projects (dam, diversion, and other modification of the waterway (WSR ACT 16B)) or other activities (e.g., potential road building projects, mining, etc.) that would result in an irretrievable commitment or loss of ORVs. This alternative would protect the unique river values that are representative of Utah that are most in danger of being developed in the reasonably foreseeable future.

Criteria:

- 1) Recognized those segments that contribute uniqueness and/or diversity of values and features to a National System as represented by the best examples on the National Forests in Utah.
- 2) Reasonably foreseeable future water resources projects include those dams, diversions, or other modification of waterways that have completed and approved plans, project documents that are in the final stages of the NEPA process (e.g., final or draft environmental impact statement or an environmental assessment), or projects that are documented as approved and ready to implement.

Definitions: Other activities include reasonably foreseeable future road building projects, mining, incompatible withdrawals, that would result in an irretrievable commitment of ORVs. Reasonably foreseeable future projects has been defined as those Federal or Non-Federal projects not yet undertaken that are based on information presented to the Wild and Scenic Rivers Interdisciplinary Team which includes: completed and approved plans, project documents that are in the final stages of the NEPA process (e.g., final or draft environmental impact statement or an environmental assessment), or projects that are documented as approved and ready to implement.

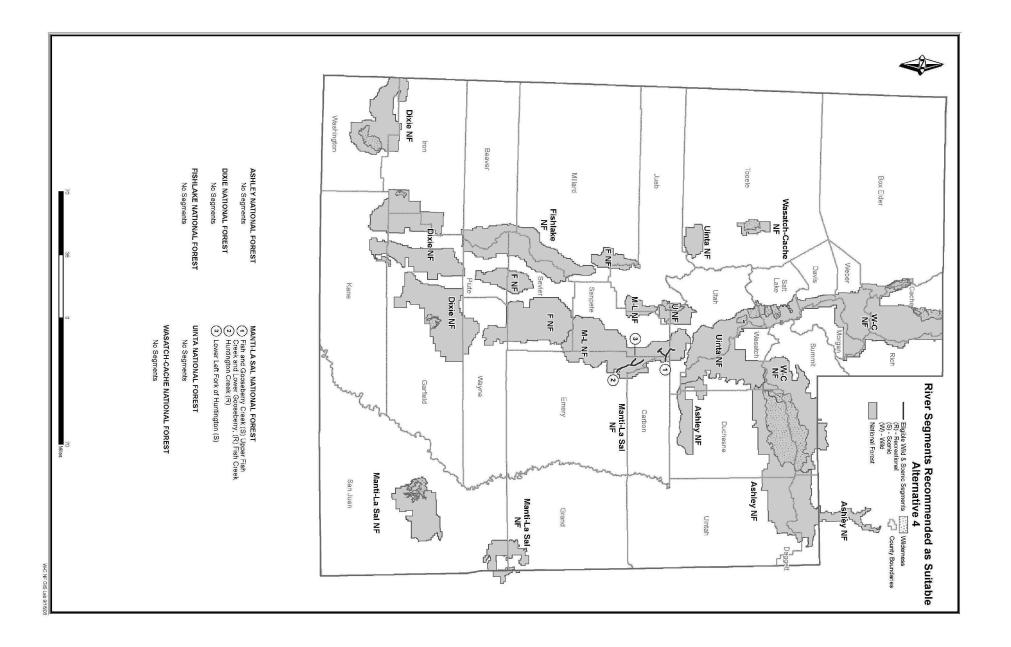
Immediate Actions:

- 3 river segments totaling 45 miles would be determined suitable.
- 3 river segments including no miles classified as Wild, 22 miles classified as Scenic, and 23 miles classified as Recreational, would be recommended for designation.
- Forest Plans would be amended, as needed, to provide interim measures to protect free flow, ORVs, and recommended classification for these 3 river segments as provided in FSH 1909.12, Chapter 80, Section 82.5.
- 83 river segments would not be recommended for inclusion in the National System, and interim protection as potential wild and scenic rivers would be removed. Protection of river values would revert to the direction provided in the underlying land and resource management plans for the area. Forest Plan amendments would be made as necessary to remove any specific interim protections as eligible river segments.

Alternative 4 – River Segments	Miles	Classification
Ashley National Forest		
No segments	0	N/A
Dixie National Forest		
No Segments.	0	N/A.
Fishlake National Forest		
No Segments.	0	N/A

Table 2.2.2. River segments included in Alternative 4.

Alternative 4 – River Segments	Miles	Classification
Manti-La Sal National Forest		
Fish Creek and Gooseberry Creek	21	Scenic – Upper
		Fish Creek and
		Lower
		Gooseberry
		(17.05 miles);
		Recreational
		Fish Creek (3.6
		miles)
Huntington Creek	19	Recreational
Lower Left Fork of Huntington	5	Scenic
Uinta National Forest		
No Segments	0	N/A
Wasatch-Cache National Forest		
No Segments	0	N/A
Total	45	0 Wild
	miles	classifications
		(0 miles)
		2 Scenic
		classifications
		(22.05 miles)
		2 Recreational
		classifications
		(22.6 miles)



Alternative 5 – Recommend rivers with low cost for management that are consistent with other Federal wild and scenic studies and which have limited negative impact to community economic development.

In this alternative, a suitable determination would be made for 50 river segments including 394 miles classified as Wild, 89 miles classified as Scenic, and 48 miles classified as Recreational, that have low management costs if designated and that are compatible with other Federal agency wild and scenic river studies and recommendations. Forest Supervisors selected segments they thought would have limited negative impact to community economic development and might have the potential to stimulate tourism and related economic growth through designation. Rather than focusing on highlighting Utah's diversity of river values, this alternative would recommend rivers where management costs are perceived to be low and that the impacts to community development would be limited or positive.

Criteria:

- Other Federal agencies include, but are not limited to: the Bureau of Land Management, National Park Service, Bureau of Indian Affairs, Bureau of Reclamation, and the U.S. Fish and Wildlife Service.
- 2) Low cost for management includes those segments that would be relatively inexpensive for the administering agency to manage. For example, another agency already assists with management of the area or protection is already partially accomplished by another designation such as Wilderness or administrative management areas with protective restrictions. Monitoring would already be in place or compatible with existing efforts.
- 3) Include segments that will have limited negative impact to community economic development and/or would have the potential for economic growth and tourism development through designation.

Immediate Actions

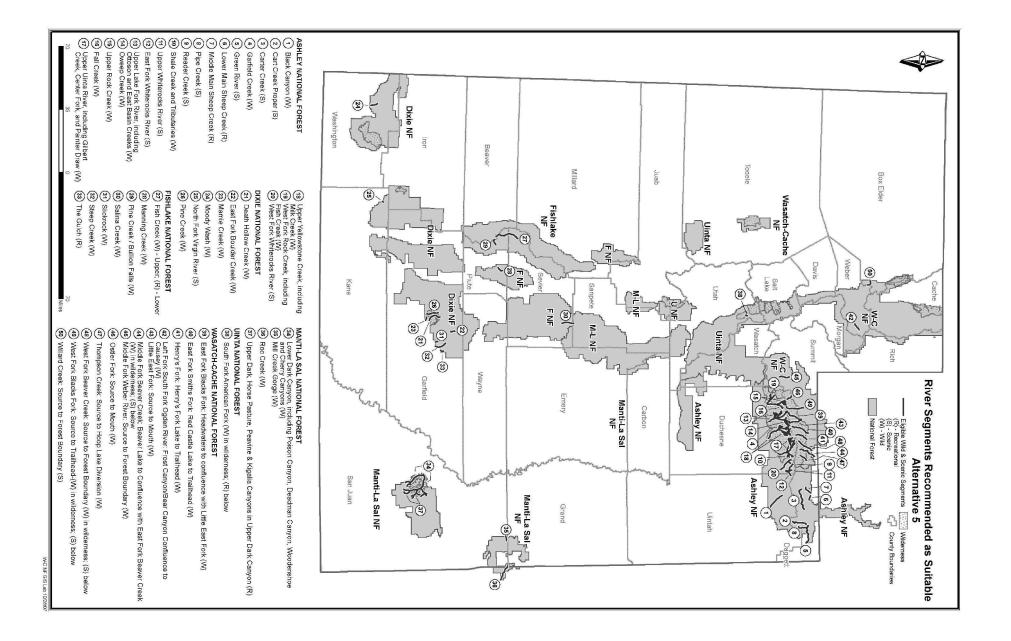
- 50 river segments totaling 530 miles would be determined suitable.
- 50 river segments including 394 miles classified as Wild, 89 miles classified as Scenic and 48 miles classified as Recreational, would be recommended for designation.
- Forest Plans would be amended, as needed, to provide interim measures to protect free flow, ORVs, and recommended classification for these 50 river segments as provided in FSH 1909.12, Chapter 80, Section 82.5.
- 36 river segments would not be recommended for inclusion in the National System, and interim protection as potential wild and scenic rivers would be removed. Protection of river values would revert to the direction provided in the underlying land and resource management plans for the area. Forest Plan amendments would be made as necessary to remove any specific interim protections as eligible river segments.

Alternative 5 – River Segments	Miles	Classification
Ashley National Forest		
Black Canyon	10	Wild
Cart Creek Proper	10	Scenic
Carter Creek	16	Scenic
Garfield Creek	17	Wild
Green River	13	Scenic
Lower Main Sheep Creek	4	Recreational
Middle Main Sheep Creek	5	Recreational
Pipe Creek	6	Scenic
Reader Creek	6	Scenic

Table 2.2.3. River segments included in Alternative 5.

Alternative 5 – River Segments	Miles	Classification
Shale Creek and Tributaries	10	Wild
Upper Whiterocks River and	4	Scenic
East Fork Whiterocks River	4	Scenic
(Upper and East Fork discussed together in SER)		
Upper Lake Fork River, including Ottoson and East Basin Creeks and	35	Wild
Oweep Creek	20	Wild
(Upper Lake Fork and Oweep discussed together in SER)	21	Wild
Upper Rock Creek and Fall Creek	6	Wild
(Upper Rock and Fall Creek discussed together in SER)	0	vv iid
Upper Uinta River, including Gilbert Creek, Center Fork, and Painter Draw	40	Wild
Upper Yellowstone Creek, including Milk Creek	33	Wild
West Fork Rock Creek, including Fish Creek	13	Wild
West Fork Whiterocks River	11	Scenic
Dixie National Forest		
Death Hollow Creek	10	Wild
East Fork Boulder Creek	3	Wild
Mamie Creek	2	Wild
Moody Wash	5	Wild
North Fork Virgin River	1	Scenic
Pine Creek	8	Wild
Fishlake National Forest		
Fish Creek	15	Wild - Upper (4.3
		mi.); Recreational -
Manning Creek	4	Lower (10.5 mi.) Wild
Pine Creek / Bullion Falls	4	Wild
Salina Creek	7	Wild
Slickrock (This segment is located on the Dixie NF, but is administered by the	2	Wild
Fishlake NF.)	2	VVIIC
Steep Creek (This segment is located on the Dixie NF, but is administered by	7	Wild
the Fishlake NF.)	-	
The Gulch (This segment is located on the Dixie NF, but is administered by	2	Recreational
the Fishlake NF.)		
Manti-La Sal National Forest		
Lower Dark Canyon, including Poison Canyon, Deadman Canyon,	41	Wild
Woodenshoe and Cherry Canyons		
Mill Creek Gorge	3	Wild
Roc Creek	9	Wild
Upper Dark, Horse Pasture, Peavine & Kigalia Canyons in Upper Dark	26	Recreational
Uinta National Forest		
South Fork American Fork	1	Wild within
	'	Wilderness (1.1
		mi.); Recreational
		below Wilderness
		(0.3 mi.)
Wasatch-Cache National Forest		
East Fork Blacks Fork: Headwaters to confluence with Little East Fork	10	Wild
East Fork Smiths Fork: Red Castle Lake to Trailhead	12	Wild
Henry's Fork: Henry's Fork Lake to Trailhead	8	Wild
Left Fork South Fork Ogden River: Frost Canyon/Bear Canyon Confluence to	5	Wild
Causey Little East Fork: Source to Mouth	0	Wild
Middle Fork Beaver Creek: Beaver Lake to Confluence with East Fork Beaver	9 11	Wild within
Creek		Wilderness (6.9
		mi.); Scenic below
		Wilderness (4.2
		mi.)
		Wild

Alternative 5 – River Segments	Miles	Classification
Ostler Fork: Source to Mouth	4	Wild
Thompson Creek: Source to Hoop Lake Diversion	5	Wild
West Fork Beaver Creek: Source to Forest Boundary	10	Wild within Wilderness (4.6 mi.); Scenic below Wilderness (5.5 mi.)
West Fork Blacks Fork: Source to Trailhead	12	Wild within Wilderness (8.0 mi.); Scenic below Wilderness (3.9 mi.)
Willard Creek: Source to Forest Boundary	4	Scenic
Total	530	36 Wild classifications (393.9 miles) 13 Scenic classifications (88.6 miles) 6 Recreational classifications (47.8 miles)



Alternative 6 – Recommend river segments recognized by public groups that represent a diversity of river systems in Utah and those that face future threats.

Alternative 6 was submitted by a coalition of environmental groups, including Utah Rivers Council, Utah Environmental Congress, and Grand Canyon Trust in response to scoping. In this alternative, a suitable determination would be made for 40 river segments including 216 miles classified as Wild, 113 miles classified as Scenic, and 112 miles classified as Recreational to protect the most outstanding river segments that represent the diversity of river systems in Utah and those segments that face future threats to development as recognized by these groups. This alternative represents the viewpoint of conservation groups interested in wild and scenic river designations.

Criteria:

- 1) The conservation groups ranked each river based on the identified ORVs. They ranked some ORV values heavier than others and acknowledged the importance of multiple ORVs.
- 2) The conservation groups considered current and future development threats to each river segment based on published sources.
- 3) The conservation groups considered possible public support for protection.
- 4) The conservation groups considered representation of different riparian systems and areas with special status (e.g., rare habitat for a species, wilderness areas).
- 5) The conservation groups considered additional values provided by protecting multiple pieces of a system (such as a headwaters area or upstream/downstream stretches).

Immediate Actions:

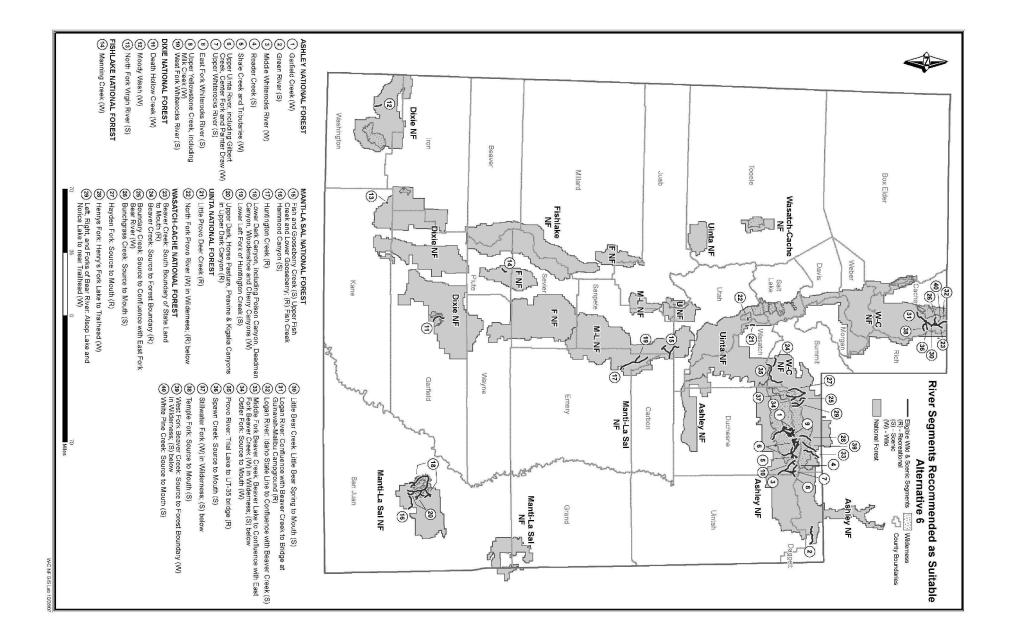
- 40 river segments totaling 441 miles would be determined suitable.
- 40 river segments including 216 miles classified as Wild, 113 miles classified as Scenic, and 112 miles classified as Recreational, would be recommended for designation.
- Forest Plans would be amended, as needed, to provide interim measures to protect free flow, ORVs, and recommended classification for these 40 river segments as provided in FSH 1909.12, Chapter 80, Section 82.5.
- 46 river segments would not be recommended for inclusion in the National System, and interim protection as potential wild and scenic rivers would be removed. Protection of river values would revert to the direction provided in the underlying land and resource management plans for the area. Forest Plan amendments would be made as necessary to remove any specific interim protections as eligible river segments.

Alternative 6 – River Segments	Miles	Classification
Ashley National Forest		
Garfield Creek	17	Wild
Green River	13	Scenic
Middle Whiterocks River	9	Wild
Reader Creek	6	Scenic
Shale Creek and Tributaries	10	Wild
Upper Uinta River, including Gilbert Creek, Center Fork and Painter Draw	40	Wild
Upper Whiterocks River and	4	Scenic
East Fork Whiterocks River (Upper and East Fork Whiterocks discussed together in SER)	4	Scenic
Upper Yellowstone Creek, including Milk Creek	33	Wild
West Fork Whiterocks River	11	Scenic

Table 2.2.4. River segments included in Alternative 6.

Alternative 6 – River Segments	Miles	Classification
Dixie National Forest	40	
Death Hollow Creek	10	Wild
Moody Wash	5	Wild
North Fork Virgin River Fishlake National Forest	1	Scenic*
	4	Wild
Manning Creek	4	VVIId
Manti-La Sal National Forest	01	Coorio Urror
Fish and Gooseberry Creek	21	Scenic – Upper Fish Creek and Lower Gooseberry (17.05 miles); Recreational – Fish Creek (3.6 miles)
Hammond Canyon	10	Scenic
Huntington Creek	19	Recreational
Lower Dark Canyon, including Poison Canyon, Deadman Canyon, Woodenshoe and Cherry Canyons	41	Wild
Lower Left Fork of Huntington Creek	5	Scenic
Upper Dark, Horse Pasture, Peavine & Kigalia Canyons in Upper Dark Canyon	26	Recreational
Uinta National Forest		
Little Provo Deer Creek	3	Recreational
		wilderness (0.9 miles); Recreational below Wilderness (0.4 miles)
Wasatch-Cache National Forest		
Beaver Creek: South Boundary of State Land to Mouth	3	Recreational
Beaver Creek: Source to Forest Boundary	6	Recreational
Boundary Creek: Source to Confluence with East Fork Bear River	4	Wild
Bunchgrass Creek: Source to Mouth	5	Scenic
Hayden Fork: Source to Mouth	12	Recreational
Henrys Fork: Henry's Fork Lake to Trailhead	8	Wild
Left, Right, and Forks of Bear River: Alsop Lake and Norice Lake to near Trailhead	13	Wild
Little Bear Creek: Little Bear Spring to Mouth	1	Scenic
Logan River: Confluence with Beaver Creek to Bridge at Guinavah-Malibu Campground	19	Recreational
Logan River: Idaho State Line to Confluence with Beaver Creek	7	Scenic
Middle Fork Beaver Creek: Beaver Lake to Confluence with East Fork Beaver Creek	11	Wild within Wilderness (6.9 miles): Scenic below Wilderness (4.2 miles)
Ostler Fork: Source to Mouth	4	Wild
Provo River: Trial Lake to UT-35 bridge	20	Recreational
Spawn Creek: Source to Mouth	4	Scenic
Stillwater Fork	14	Wild within Wilderness (6 miles): Scenic below Wilderness (8 miles)
Temple Fork: Source to Mouth	6	Scenic

Alternative 6 – River Segments	Miles	Classification
West Fork Beaver Creek: Source to Forest Boundary	10	Wild within Wilderness (4.6 miles): Scenic below Wilderness (5.5 miles)
White Pine Creek: Source to Mouth	1	Scenic
Total	441 Miles	17 Wild classifications (216.4 miles)
		18 Scenic classifications (112.75 miles)
		10 Recreational classifications (112 miles)



Alternative 7 - Recommend river segments that reflect the broad range of public comments and emphasize specific suitability factors.

In this alternative, a suitable determination would be made for 10 river segments including 74 miles classified as Wild, 22 miles classified as Scenic, and 12 miles classified as Recreational. Alternative 7 was developed based on comments received during public open houses and over 2,500 written comments from Draft EIS reviewers and on an assessment of factors documented in the Suitability Evaluation Reports (Final EIS and Appendix A – Suitability Evaluation Reports). The significant issues described in Chapter 1 of the Draft and Final EIS were also used in the development of this alternative. These rivers would make a significant contribution to the National Wild and Scenic River System. The key suitability criteria the Forest Supervisors considered in developing this alternative include the following:

Criteria:

- 1) The river segment contains multiple ORVs, ORVs underrepresented in the National System, or significant nationally. This factor helped determine river segments with ORVs or a combination of ORVs significant at a national scale.
- The river segment contains multiple ORVs, ORVs underrepresented in the study segments, or significant within Utah's five National Forests. This factor helped design an alternative with representative rivers across the five National Forests in Utah.
- 3) The river segment(s) contribute to a river system. This factor recognizes the importance of managing some rivers at a watershed scale to best protect values.
- 4) The river segment would be best managed through designation under the Wild and Scenic Rivers Act. This alternative contains those segments where the river's free-flowing condition, water quality and ORVs would be best protected if designated under the Wild and Scenic Rivers Act.
- 5) Designation of the river segment would be compatible with, or will enhance other federal agency wild and scenic river plans and recommendations, will complement other national forest management activities, and has potential to stimulate tourism and related economic growth if designated.
- 6) Support from a broad range of public entities (federal agencies, state, local and tribal governments; and national and local publics). Through this factor river segments were included if supported by all parties, or with only limited opposition. This factor helped identify those segments that generally have a broad base of support.

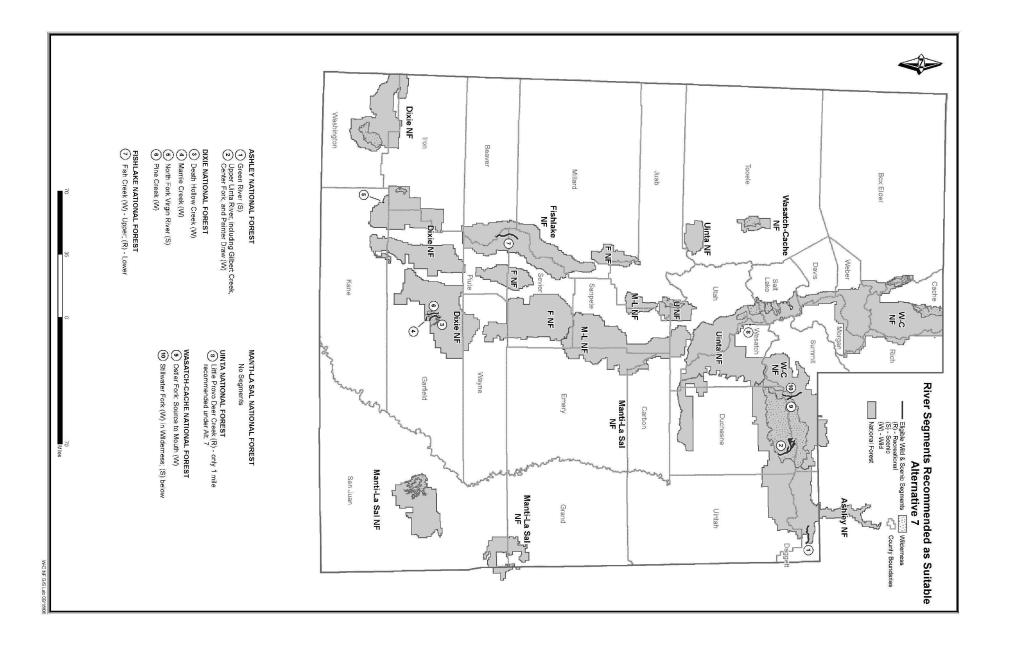
Immediate Actions:

- 10 river segments totaling 108 miles would be determined suitable.
- 10 river segments including 74 miles classified as Wild, 22 miles classified as Scenic, and 12 miles classified as Recreational would be recommended for designation.
- Forest Plans would be amended, as needed, to provide interim measures to protect free flow, ORVs, and recommended classification for these 10 river segments as provided in FSH 1909.12, Chapter 80, Section 82.5.
- 76 river segments would not be recommended for inclusion in the National System, and interim protection as potential wild and scenic rivers would be removed. Protection of river values would revert to the direction provided in the underlying land and resource management plans for the area. Forest Plan amendments would be made as necessary to remove any specific interim protections as eligible river segments.

Table 2.2.5. River segments included in Alternative 7.

Alternative 7 – River Segments	Miles	Classification
Ashley National Forest		
Green River	13	Scenic

Alternative 7 – River Segments	Miles	Classification
Upper Uinta River, including Gilbert Creek, Center Fork, and Painter Draw	40	Wild
Dixie National Forest		
Death Hollow Creek	10	Wild
Mamie Creek	2	Wild
North Fork Virgin River	1	Scenic
Pine Creek	8	Wild
Fishlake National Forest		
Fish Creek	15	Wild - Upper (4.3 mi.); Recreational - Lower (10.5 mi.)
Manti-La Sal National Forest		
No segments.	0	N/A
Uinta National Forest		
Little Provo Deer Creek – Only 1 mile is recommended as suitable under this alternative.	1	Recreational
Wasatch-Cache National Forest		
Ostler Fork: Source to Mouth	4	Wild
Stillwater Fork: Source to Mouth	14	Wild within Wilderness (6 mi.); Scenic below Wilderness (8 mi.)
Total	108 miles	7 Wild classifications (74.3 miles)
		3 Scenic classifications (22 miles)
		2 Recreational classifications (11.5 miles)



Future Actions Associated with Interim Protection Direction (Alternatives 1, 3 through 7)

For all action alternatives suitable river segments will be protected to preserve the opportunity for designation by Congress. Specific interim protection direction varies by activity and is described in detail in FSH 1909.12, Chapter 80, Section 82.5. This direction is intended to protect the free-flowing character of each river from modification, to protect outstanding remarkable values, and to ensure maintenance of the existing classification (setting and development scale, e.g., Wild, Scenic, or Recreational).

Future Actions Associated with Designation (Alternatives 3 through 7)

For all action alternatives there are specific consequences associated with recommending and then designating river segments. Management responsibilities associated with a designated wild and scenic river (WSR) are explained in detail in the Interagency Wild and Scenic Rivers Coordinating Council's (Council) technical report, *Wild and Scenic River Management Responsibilities (March 2002)*. A synopsis of effects associated with designation is described in Appendix D – Effects of Managing a River as a Component of the National Wild and Scenic Rivers System v. 042607 which is a distillation of the Council paper by the Forest Service. These two documents describe the effects of managing a river as a component of the National System, based on the direction in the Wild and Scenic Rivers Act.

2.3 Alternatives Considered but Eliminated from Detailed Study _____

Federal agencies are required by the National Environmental Policy Act (NEPA) to rigorously explore and objectively evaluate all reasonable alternatives and to briefly discuss the reasons for eliminating any alternatives that were not developed in detail (40 CFR 1502.14). Public comments received in response to the Proposed Action provided suggestions for alternative methods for achieving the purpose and need. Some of these alternatives may have been outside the scope of project, duplicative of the alternatives considered in detail, or determined to have components that would cause unnecessary environmental harm. Therefore, a number of alternatives were considered, but dismissed from detailed consideration for reasons summarized below.

Find suitable all river segments that were determined to be eligible.

In this alternative, all of the 86 river segments would be recommended for inclusion into the National Wild and Scenic River System. This would protect all of the eligible rivers and their outstandingly remarkable values (ORVs). It forecloses impoundment of these rivers for water supply or other uses. Native and sensitive aquatic species which require free-flowing water for their survival would be protected. Sensitive plant species and habitat for threatened, endangered, and sensitive wildlife species would also be protected. All of the inventoried river classifications would be represented under this alternative.

This alternative was dismissed from detailed study because it is too expensive and not practical. This alternative assumes all the costs, while not recognizing competing trade-offs for other planned development and uses on these river segments. It fails to recognize the differing levels of support that exist for and against designation.

From a strictly cost standpoint, if a river is designated by Congress, "the Federal agency charged with the administration of each component of the National Wild and Scenic Rivers System shall prepare a comprehensive management plan for such river segment...3 full fiscal years after the date of designation." (Wild and Scenic Rivers Act, Section 3(d)(1)). Based on 2001 data (which doesn't account for inflation over the past six years, but is the best available data), it was estimated that annual management costs for a high complexity river would be \$200,000; a moderate complexity river would be

\$50,000; and a low complexity river at \$25,000. Using an average of complexity, it would cost the Forest Service around \$9.1 million dollars annually to administer 100 rivers or around \$7.8 million annually for 86 segments. The actual cost of preparing the comprehensive management plans for 86 segments would range from \$100,000 to \$300,000 over a two to three year period, dependent on complexity of issues. As an example, using an average of \$200,000 per plan, it would cost approximately \$17.2 million the first two to three years to develop comprehensive management plans. This cost far exceeds funding available for this task. (Estimated Costs of Wild and Scenic Rivers Program - V. 091104).

Find suitable those segments with existing and potential water resource projects that also have underrepresented outstandingly remarkable values in the National System.

In this alternative a determination is made that all river segments with existing and potential water resource projects (dam, diversion, and other modification of the waterway) that also have underrepresented ORVs in the National System are suitable.

This alternative was dismissed from detailed study because threats from reasonably foreseeable water resources projects are covered under Alternative 4. Unique Utah river values are also adequately covered in Alternatives 3, 4, 6, and 7.

Find suitable those segments with underrepresented outstandingly remarkable values when compared with the National System of rivers.

Under this alternative, a determination is made that all segments with ORV values that are underrepresented in the National System are suitable. This alternative would include river segments with ORVs that are not currently represented, or those with only a minimal number of similar ORVs represented on rivers currently in the National System.

This alternative was dismissed from detailed study because unique Utah ORV values that might be underrepresented nationally were thoroughly considered in Alternatives 3, 4, 6, and 7.

Find suitable those segments within specific geographic areas of the State.

In this alternative, a determination is made that all segments within certain geographic areas are suitable.

This alternative was dismissed because it did not produce results much different than the other action alternatives. Alternatives 3 through 7 consider river segments from different geographic areas while also representing the uniqueness of the State of Utah.

Find suitable those segments located within designated Wilderness.

In this alternative, a determination is made that all river segments located within designated Wilderness areas are suitable.

This alternative was dismissed from detailed study because some river segments and ORVs do not end at the Wilderness boundary. By ending a river segment at a boundary on a map, this alternative may compromise the integrity and value of finding suitable a complete river segment or system. In addition, this alternative would exclude segments located outside of Wilderness boundaries that might make a worthy addition to the system.

River segments located within Wilderness areas were considered in Alternatives 3, 4, 5, 6, and 7. More specifically, one of the criteria used for Alternative 5 was to consider river segments with a low cost for

management, i.e., those segments that would be relatively inexpensive for the administering agency to manage.

Find suitable those segments located within an inventoried roadless area.

In this alternative, a determination is made that all river segments located within an inventoried roadless area are suitable.

This alternative was dismissed from detailed study because some river segments and ORVs do not end at an inventoried roadless area boundary. By ending a river segment at a boundary, this alternative may compromise the integrity and value of the river system. In addition, this alternative would exclude segments located outside of roadless area boundaries that might make a worthy addition to the system.

River segments located in inventoried roadless areas were considered in Alternatives 3, 4, 5, 6, and 7. More specifically, one of the criteria used for Alternative 5 was to consider river segments with a low cost for management, i.e., those segments that would be relatively inexpensive for the administering agency to manage.

Find suitable those segments that are not wholly or partially protected by Congressional designation or agency designated Research Natural Areas (RNAs).

In this alternative, a determination is made that all river segments not partially or wholly protected by Congressional designation or agency designated RNAs are suitable.

This alternative was dismissed from detailed study because it represented all segments under some type of threat which is covered by Alternatives 4 and 6. This alternative was dismissed from detailed study because some river segments and ORVs do not begin at these administrative boundaries. This alternative may arbitrarily compromise the integrity and value of the river system. In addition, this alternative would exclude segments located inside of a Congressional designation or RNA that might make a worthy addition to the system.

Find suitable those river segments that could receive support from the State of Utah.

In this alternative, a determination is made that all river segments that could receive support from the State of Utah are found suitable.

This alternative was based on comments regarding consistency with Utah State Law Codified at Section 63-38d-401(a and b). This alternative was dismissed from detailed study because there is not enough information at this time to determine which river segments are supported by the State of Utah. The Team also dismissed this alternative because two segments are located in Wyoming and Colorado.

Find suitable all river segments with public support.

This alternative was dismissed from detailed study because it is highly variable. Responses to scoping ranged from finding suitable no river segments to all river segments, and many combinations in between. Alternatives 3 through 7 capture river segments with some degree of public support.

Find suitable river segments with the highest number of outstandingly remarkable values (ORVs).

This alternative was suggested by the Utah Rivers Council and Center for Biological Diversity because it would provide priority for protection to segments where protection would deliver the most diverse values (by one measure – number of ORVs) to the American public. This alternative was dismissed from detailed study because it would eliminate those river segments that may have only one ORV, but which could be a worthy addition to the National System. This alternative is partially covered by Alternatives 3 through 7 which have river segments with multiple ORVs.

2.4 Comparison of Alternatives

This section provides a summary of the effects of implementing each alternative. Information in the table is focused on activities and effects where different levels of effects can be distinguished quantitatively or qualitatively among alternatives. Table 2.4.1 compares the totals and number of segments found suitable and number of rivers by classification for each of the alternatives.

		Alt. 1	Alt. 2	Alt. 3	Alt. 4	Alt. 5	Alt. 6	Alt. 7
Number of Classifications*	Wild Scenic Recreational	0 0 0	0 0 0	21 17 12	0 2 2	36 13 6	17 18 10	7 3 2
Total Number of River Segments*		0	0	43	3	50	40	10
Miles of River Segment by Classification	Wild Scenic Recreational	0 0 0	0 0 0	178.7 97.6 93.9	0 22.05 22.6	393.9 88.6 47.8	216.4 112.75 112	74.3 22 11.5
Total Miles of River Segments		0	0	370	45	530	441	108

 Table 2.4.1. Comparison of Segments Found Suitable by Alternatives.

* Some river segments have more than one classification (e.g., a portion of the river segment is classified as Scenic and a portion is classified as Recreational, etc.)

Resource	Altornativo 1	Alternative 2	Alternative 3	Alternative 4	Alternative 5	Altornativo 6	Alternative 7
Category General	Alternative 1 Suitability	All 840 miles of	370 miles	45 miles	530 miles	Alternative 6 441 miles	108 miles
Alternative Comparison	decisions deferred on 840 miles of stream. River's free- flowing, ORVs,	stream determined not suitable. No miles determined	determined suitable for designation; these river's free- flowing, ORVs, and recommended classifications will be	determined suitable for designation; these river's free- flowing, ORVs, and recommended classifications will	determined suitable for designation; these river's free- flowing, ORVs, and recommended classifications will	determined suitable for designation; these river's free- flowing, ORVs, and recommended classifications will	determined suitable for designation; these river's free- flowing, ORVs, and recommended classifications will
	and preliminary classification protected to the extent of Forest Service's authority; these values will not be protected	suitable and recommended for inclusion in the National System. Forest Plans would be amended to	protected to the extent of the Forest Service's authority; these river values are not protected under the WSR act until designation.	be protected to the extent of the Forest Service's authority; these river values are not protected under the WSR act until designation.	be protected to the extent of the Forest Service's authority; these river values are not protected under the WSR act until designation.	be protected to the extent of the Forest Service's authority; these river values are not protected under the WSR act until designation.	be protected to the extent of the Forest Service's authority; these river values are not protected under the WSR act until designation.
	under the WSR Act.	remove any WSR interim protection measures.	470 miles determined not suitable and interim protection is removed.	795 miles determined not suitable and interim protection is removed.	310 miles determined not suitable and interim protection is removed.	399 miles determined not suitable and interim protection is removed.	732 miles determined not suitable and interim protection is removed.
			Forest Plans would be amended to provide for/or remove interim protection.	Forest Plans would be amended to provide for/or remove interim protection.	Forest Plans would be amended to provide for/or remove interim protection.	Forest Plans would be amended to provide for/or remove interim protection.	Forest Plans would be amended to provide for/or remove interim protection.
Outstandingly Remarkable Scenic Value (Section 3.3a)	458 miles of stream with Scenic ORV would remain eligible for potential inclusion in the National System.	No long-term protection for 458 miles of stream with Scenic ORVs; streams would be managed to existing laws, regulations and Forest Plans.	220 miles of Scenic ORVs will have interim protection and are determined suitable for designation into the National System; no WSR protection for 238 miles of stream with Scenic ORVs.	24 miles of Scenic ORVs will have interim protection and are determined suitable for designation into the National System; no WSR protection for 434 miles of stream with Scenic ORVs.	290 miles of Scenic ORVs will have interim protection and are determined suitable for designation into the National System; no WSR protection for 168 miles of stream with Scenic ORVs.	212 miles of Scenic ORVs will have interim protection and are determined suitable for designation into the National System; no WSR protection for 246 miles of stream with Scenic ORVs.	43 miles of Scenic ORVs will have interim protection and are determined suitable for designation into the National System; no WSR protection for 415 miles of stream with Scenic ORVs.
Outstandingly Remarkable Recreational Value (Section 3.3b)	180 miles of stream with Recreational ORVs would remain eligible for potential inclusion in the National System.	No long-term protection for 180miles of stream with Recreational ORVs; streams would be managed to	120 miles of Recreational ORVs will have interim protection and are determined suitable for designation into the National System; no WSR protection	19 miles of Recreational ORVs will have interim protection and are determined suitable for designation into the National System; no WSR	104 miles of Recreational ORVs will have interim protection and are determined suitable for designation into the National System; no WSR	117 miles of Recreational ORVs will have interim protection and are determined suitable for designation into the National System; no WSR	34 miles of Recreational ORVs will have interim protection and are determined suitable for designation into the National System; no WSR

 Table 2.4.2. Comparison of Environmental Effects by Alternative.

Resource	Alternative 1	Alternative 2	Alternative 3	Alternative 4	Alternative 5	Alternative 6	Alternative 7
Category	Alternative	existing laws, regulations and Forest Plans.	for 60 miles of stream with Recreational ORVs.	protection for 161 miles of stream with Recreational ORVs.	protection for 76 miles of stream with Recreational ORVs.	protection for 63 miles of stream with Recreational ORVs.	protection for 146 miles of stream with Recreational ORVs.
Outstandingly Remarkable Fish and Aquatic Habitat Values (Section 3.3c)	100 miles of stream with Fish ORVs would remain eligible for potential inclusion in the National System.	No long-term protection for 100 miles of stream with Fish ORVs; streams would be managed to existing laws, regulations and Forest Plans.	89 miles of Fish ORVs will have interim protection and are determined suitable for designation into the National System; no WSR protection for 11 miles of stream with Fish ORVs.	0 miles of Fish ORVs will have interim protection and are determined suitable for designation into the National System; no WSR protection for 100 miles of stream with Fish ORVs.	54 miles of Fish ORVs will have interim protection and are determined suitable for designation into the National System; no WSR protection for 46 miles of stream with Fish ORVs.	74 miles of Fish ORVs will have interim protection and are determined suitable for designation into the National System; no WSR protection for 26 miles of stream with Fish ORVs.	28 miles of Fish ORVs will have interim protection and are determined suitable for designation into the National System; no WSR protection for 72 miles of stream with Fish ORVs.
Outstandingly Remarkable Wildlife Value (Section 3.3d)	233 miles of stream with Wildlife ORVs would remain eligible for potential inclusion in the National System. Wildlife resources within segments are protected by existing laws. However, designation would add additional protection to 19 segments containing Wildlife ORVs due to increased protection from development.	No long-term protection for 233 miles of stream with Wildlife ORVs; streams would be managed to existing laws, regulations and Forest Plans.	156 miles of Wildlife ORVs will have interim protection and are determined suitable for designation into the National System; no WSR protection for 78 miles of stream with Wildlife ORVs. Wildlife resources within segments are protected by existing laws. However, designation would add additional protection to 14 segments containing Wildlife ORVs due to increased protection from development.	21 miles of Wildlife ORVs will have interim protection and are determined suitable for designation into the National System; no WSR protection for 212 miles of stream with Wildlife ORVs. Wildlife resources within segments are protected by existing laws. However, designation would add additional protection to 1 segment containing Wildlife ORVs due to increased protection from development.	180 miles of Wildlife ORVs will have interim protection and are determined suitable for designation into the National System; no WSR protection for 53 miles of stream with Wildlife ORVs. Wildlife resources within segments are protected by existing laws. However, designation would add additional protection to 15 segments containing Wildlife ORVs due to increased protection from development.	142 miles of Wildlife ORVs will have interim protection and are determined suitable for designation into the National System; no WSR protection for 91 miles of stream with Wildlife ORVs. Wildlife resources within segments are protected by existing laws. However, designation would add additional protection to 8 segments containing Wildlife ORVs due to increased protection from development.	68 miles of Wildlife ORVs will have interim protection and are determined suitable for designation into the National System; no WSR protection for 165 miles of stream with Wildlife ORVs. Wildlife resources within segments are protected by existing laws. However, designation would add additional protection to 3 segments containing Wildlife ORVs due to increased protection from development.
Outstandingly Remarkable	244 miles of stream with	No long-term protection for 244	71 miles of Historical/Cultural	0 miles of Historical/Cultural	171 miles of Historical/Cultural	117 miles of Historical/Cultural	28 miles of Historical/Cultural

Resource Category	Alternative 1	Alternative 2	Alternative 3	Alternative 4	Alternative 5	Alternative 6	Alternative 7
Historic and	Historical/Cultur	miles of stream	ORVs will have	ORVs will have	ORVs will have	ORVs will have	ORVs will have
(Section 3.3e)	al ORVs would remain eligible for potential inclusion in the National System. Cultural resources within segments are protected by existing laws. However,	with Historic/Cultural ORVs; streams would be managed to existing laws, regulations and Forest Plans.	interim protection and are determined suitable for designation into the National System; no WSR protection for 173 miles of stream with Historical/ Cultural ORVs. Cultural resources within segments are	interim protection and are determined suitable for designation into the National System; no WSR protection for 244 miles of stream with Historical/ Cultural ORVs.	interim protection and are determined suitable for designation into the National System; no WSR protection for 73 miles of stream with Historical/ Cultural ORVs.	interim protection and are determined suitable for designation into the National System; no WSR protection for 127 miles of stream with Historical/ Cultural ORVs.	interim protection and are determined suitable for designation into the National System; no WSR protection for 216 miles of stream with Historical/ Cultural ORVs. Cultural resources
	designation would add additional protection to 20 segments containing cultural resources due to increased protection from development.		protected by existing laws. However, designation would add additional protection to 7 segments containing cultural resources due to increased protection from development.	within segments are protected by existing laws. However, designation would add additional protection to 0 segments containing cultural resources due to increased protection from development.	within segments are protected by existing laws. However, designation would add additional protection to 12 segments containing cultural resources due to increased protection from development.	within segments are protected by existing laws. However, designation would add additional protection to 6 segments containing cultural resources due to increased protection from development.	within segments are protected by existing laws. However, designation would add additional protection to 7 segments containing cultural resources due to increased protection from development.
Outstandingly Remarkable Geologic and Hydrologic Values (Section 3.3f)	231 miles of stream with Geologic/ Hydrologic ORVs would remain eligible for potential inclusion in the National System.	No long-term protection for 231 miles of stream with Geologic/Hydrolo gic ORVs; streams would be managed to existing laws, regulations and Forest Plans.	154 miles of Geological/ Hydrological ORVs will have interim protection and are determined suitable for designation into the National System; no WSR protection for 77 miles of stream with Geological/ Hydrological ORVs.	0 miles of Geological/ Hydrological ORVs will have interim protection and are determined suitable for designation into the National System; no WSR protection for 231 miles of stream with Geological/ Hydrological ORVs.	146 miles of Geological/ Hydrological ORVs will have interim protection and are determined suitable for designation into the National System; no WSR protection for 85 miles of stream with Geological/ Hydrological ORVs.	156 miles of Geological/ Hydrological ORVs will have interim protection and are determined suitable for designation into the National System; no WSR protection for 75 miles of stream with Geological/ Hydrological ORVs.	50 miles of Geological/ Hydrological ORVs will have interim protection and are determined suitable for designation into the National System; no WSR protection for 181 miles of stream with Geological/ Hydrological ORVs.
Outstandingly Remarkable Ecological Values (Section 3.3g)	223 miles of stream with Ecological ORVs would remain eligible for potential inclusion in the	No long-term protection for 223 miles of stream with Ecological ORVs; streams would be managed to	190 miles of Ecological ORVs will have interim protection and are determined suitable for designation into the National System;	0 miles of Ecological ORVs will have interim protection and are determined suitable for designation into the National	130 miles of Ecological ORVs will have interim protection and are determined suitable for designation into the National	110 miles of Ecological ORVs will have interim protection and are determined suitable for designation into the National	44 miles of Ecological ORVs will have interim protection and are determined suitable for designation into the National

Resource							
Category	Alternative 1	Alternative 2	Alternative 3	Alternative 4	Alternative 5	Alternative 6	Alternative 7
	National System.	existing laws, regulations and Forest Plans.	no WSR protection for 33 miles of stream with Ecological ORVs.	System; no WSR protection for 223 miles of stream with Ecological ORVs.	System; no WSR protection for 93 miles of stream with Ecological ORVs.	System; no WSR protection for 113 miles of stream with Ecological ORVs.	System; no WSR protection for 179 miles of stream with Ecological ORVs.
Botanical Resources (Section 3.4)	No ground disturbing activities. No impacts to management indicator species (MIS), endangered (E), threatened (T), candidate (C), or Forest Service sensitive (S) plants and habitat protected by existing Forest Plans and laws and regulations.	No impacts to management indicator species (MIS), endangered (E), threatened (T), candidate (C), or Forest Service sensitive (S) plants and habitat protected by existing Forest Plans and laws and regulations.	No ground disturbing activities. No impact to MIS or TESC plant species or habitat. Designation could give additional protection to plants on 370 miles of stream beyond existing laws such as ESA and Forest Plans through development of comprehensive river management plans.	Same as Alternative 3. However, would protect the least (45 miles) of stream.	Same as Alternative 3. However, would protect the most (530 miles) of stream.	Same as Alternative 3. However, would protect more (441 miles) of stream.	Same as Alternative 3. However, would protect less (108 miles) of stream.
Fish and Other Aquatic Species (Section 3.5)	No ground disturbing activities. Provides protection for the most (840) miles of stream and related aquatic resources and offer protection above what exists in Forest Plans and laws and regulations.	No streams found suitable; No long-term protection for 840 miles of stream; streams would be managed to existing laws, regulations and Forest Plans.	No ground disturbing activities. No impact to MIS or TESC fish or other aquatic species or habitat. Designation could give additional protection to aquatic species beyond existing laws such as ESA and Forest Plans through development of comprehensive river management plans. However, would protect 370 miles of stream.	Same as Alternative 3. However, would protect less (45 miles) of stream.	Same as Alternative 3. However, would protect the most (530 miles) of stream.	Same as Alternative 3. However, would protect more (441 miles) of stream.	Same as Alternative 3. However, would protect less (108 miles) of stream.
Mineral Resources (Section 3.6)	All segments receive interim management, using current tools to limit	No streams found suitable, No long-term protection for 840 miles of stream;	52 river miles classified as Wild and their corridors would be additionally	0 river miles classified as Wild and their corridors would be additionally	78 river miles classified as Wild and their corridors would be additionally	26 river miles classified as Wild and their corridors would be additionally	4.3 river miles classified as Wild and their corridors would be additionally

Resource							Alterna etime 7
Category	Alternative 1 impact of mineral development. No additional miles would be withdrawn from mineral entry.	Alternative 2 streams would be managed to existing laws, regulations and Forest Plans. No additional restrictions on mining.	Alternative 3 withdrawn from mineral entry if designated. 159 river miles with active mineral development would be found suitable.	Alternative 4 withdrawn from mineral entry if designated. 45 river miles with active mineral development would be found suitable.	Alternative 5 withdrawn from mineral entry if designated. 32 river miles with active mineral development would be found suitable.	Alternative 6 withdrawn from mineral entry if designated. 83 river miles with active mineral development would be found suitable.	Alternative 7 withdrawn from mineral entry if designated. 16 river miles with active mineral development would be found suitable.
Range (Section 3.7)	Grazing practices continue in accordance with allotment management plans and Forest Plans and existing laws and regulations. No impact to grazing practices or activities on 727 miles of stream.	Same as Alternative 1.	No impact to grazing on 320 river miles. Grazing would be reviewed during comprehensive river management plan. If activities are inconsistent with protecting and enhancing ORVs, then changes to livestock and / or grazing practices may be required.	No impact to grazing on 45 river miles. Grazing would be reviewed during comprehensive river management plan. If activities are inconsistent with protecting and enhancing ORVs, then changes to livestock and / or grazing practices may be required.	No impact to grazing on 458 river miles. Grazing would be reviewed during comprehensive river management plan. If activities are inconsistent with protecting and enhancing ORVs, then changes to livestock and / or grazing practices may be required.	No impact to grazing on 386 river miles. Grazing would be reviewed during comprehensive river management plan. If activities are inconsistent with protecting and enhancing ORVs, then changes to livestock and / or grazing practices may be required.	No impact to grazing on 96 river miles. Grazing would be reviewed during comprehensive river management plan. If activities are inconsistent with protecting and enhancing ORVs, then changes to livestock and / or grazing practices may be required.
Recreation (Section 3.8)	Recreation would continue to be managed in accordance with Forest Plans and existing laws and regulations.	Recreation would continue to be managed in accordance with Forest Plans and existing laws and regulations.	Would allow full range of recreation opportunities, and developments from primitive to facilities with boat ramps and roads. This Alternative would provide long-term protection to one blue ribbon fishery.	Would allow reduced range of recreation opportunities. This Alternative would provide long-term protection for two blue ribbon fisheries.	Would allow most opportunity for a variety of recreation opportunities in the widest range of landscapes, and developments from primitive to facilities with boat ramps and roads. This Alternative would provide long-term protection for one blue ribbon fishery.	Would allow a range of recreation opportunities, landscapes, and developments from primitive to facilities with boat ramps and roads. This Alternative would provide long-term protection for four blue ribbon fisheries.	Would allow a range of recreation opportunities, landscapes, and developments from primitive to facilities with boat ramps and roads. This Alternative would provide long-term protection for one blue ribbon fishery.
Roads/ Rights of Way (Section 3.9)	No new roadways would be built in corridors classified as Wild under Forest Service authority.	No streams found suitable, No long-term protection for 840 miles of stream; streams would be managed to existing laws,	45 river miles and their corridors classified as Wild not located in a designated Wilderness or Research Natural Area would have	0 river miles and their corridors classified as Wild not located in a designated Wilderness or Research Natural Area would have	68 river miles and their corridors classified as Wild not located in a designated Wilderness or Research Natural Area would have	26 river miles and their corridors classified as Wild not located in a designated Wilderness or Research Natural Area would have	0 river miles and their corridors classified as Wild not located in a designated Wilderness or Research Natural Area would have

Resource Category	Alternative 1	Alternative 2	Alternative 3	Alternative 4	Alternative 5	Alternative 6	Alternative 7
	No withdrawal or comprehensive management plans would be created allowing rights of way and easements to occur in accordance with Forest Plans and existing laws and regulations.	regulations and Forest Plans. No additional restrictions on road construction or rights of way except on ~400 miles of stream corridor are already in areas which restrict road development, or rights of way authorization.	road restrictions if designated.	road restrictions if designated.	road restrictions if designated.	road restrictions if designated.	road restrictions if designated.
Social and Economic Resources (Section 3.10)	No change in social or economic effects from the current management situation is projected. No additional costs for designation or river management plans would occur.	Same as Alternative 1.	Minimal social and economic impacts due to segments not containing reasonably foreseeable projects. Possible positive economic impacts from tourism or higher property values.	Most potential for social and economic impacts, due to several reasonably foreseeable projects. Modest social and economic impacts due to tourism.	Same as Alternative 3.	Similar to Alternative 4.	Same as Alternative 3.
Timber Harvest (Section 3.11)	Timber harvesting could not impact the ORVs on 281 river miles with reasonably foreseeable timber projects. River corridors would continue to be protected by Forest Plans, and existing laws and regulations to protect riparian zones and	Same as Alternative 1.	Same as Alternative 1, only on 12 segments (107 miles).	Same as Alternative 1, only on 2 segments (24 miles).	Same as Alternative 1, only on 14 segments (127 miles).	Same as Alternative 1, only on 14 segments (131 miles).	Same as Alternative 1, only on 1 segment (1 mile).

Resource Category	Alternative 1	Alternative 2	Alternative 3	Alternative 4	Alternative 5	Alternative 6	Alternative 7
	wetlands.						
Water Resources (Section 3.12)							
Free-flowing Stream	 840 miles of free-flowing stream would remain eligible for potential inclusion in the National System. 840 miles of free-flowing stream is protected to the extent of the Forest Service's authority; the free-flowing value will not be protected under the WSR Act. 	No long-term protection for free-flowing conditions for 840 miles of stream.	 370 miles of free- flowing stream is protected to the extent of the Forest Service's authority; the free-flowing value will not be protected under the WSR Act until designated. 470 miles of free- flowing stream would not be protected under the WSR Act. 	45 miles of free- flowing stream is protected to the extent of the Forest Service's authority; the free-flowing value will not be protected under the WSR Act until designated. 795 miles of free- flowing stream would not be protected under the WSR Act.	 530 miles of free-flowing stream is protected to the extent of the Forest Service's authority; the free-flowing value will not be protected under the WSR Act until designated. 310 miles of free-flowing stream would not be protected under the WSR Act. 	 441 miles of free- flowing stream is protected to the extent of the Forest Service's authority; the free-flowing value will not be protected under the WSR Act until designated. 399 miles of free- flowing stream would not be protected under the WSR Act. 	 108 miles of free- flowing stream is protected to the extent of the Forest Service's authority; the free-flowing value will not be protected under the WSR Act until designated. 732 miles of free- flowing stream would not be protected under the WSR Act.
Existing Water Developments	May be restrictions to management of existing water developments to maintain free- flowing condition on 540 miles of stream.	No restrictions to management of existing water developments to maintain free- flowing condition on 540 miles of stream.	May be restrictions to management of existing water developments on 214 miles of stream. No restrictions to management on 326 miles of stream.	May be restrictions to management of existing water developments on 45 miles of stream. No restrictions to management on 495 miles of stream.	May be restrictions to management of existing water developments on 343 miles of stream. No restrictions to management on 197 miles of stream.	May be restrictions to management of existing water developments on 274 miles of stream. No restrictions to management on 266 miles of stream.	May be restrictions to management of existing water developments on 54 miles of stream. No restrictions to management on 486 miles of stream.
Reasonably Foreseeable Water Developments	May preclude reasonably foreseeable water development projects on 45 miles of stream.	No restrictions to maintain free- flowing condition on 45 miles of stream, reasonably foreseeable projects could be	Would not preclude reasonably foreseeable projects on 45 miles of stream, reasonably foreseeable projects could be built if feasible.	May preclude reasonably foreseeable projects on 45 miles of stream, reasonably foreseeable projects could not	Same as Alternative 3.	Same as Alternative 4.	Same as Alternative 3.

Resource Category	Alternative 1	Alternative 2 built if feasible.	Alternative 3	Alternative 4 be built.	Alternative 5	Alternative 6	Alternative 7
Wildlife Resources (Section 3.13)	Provides protection for the most miles of stream and related wildlife resources and offer protection above what exists in Forest Plans and laws and regulations.	Provides no additional protection for wildlife resources above what exists in Forest Plans and laws and regulations on 840 miles of stream.	No impact to MIS or TESC wildlife species or habitat. Designation could give additional protection to wildlife species beyond existing laws such as ESA and Forest Plans through development of comprehensive river management plans. Would protect 370 miles of stream.	Same as Alternative 3. However, would protect the least (45 miles) of stream.	Same as Alternative 3. However, would protect the most (530 miles) of stream.	Same as Alternative 3. However, would protect more (441 miles) of stream.	Same as Alternative 3. However, would protect less (108 miles) of stream.

2.5 Preferred Alternative

The Preferred Alternative is Alternative 7 – Recommend river segments that reflect the broad range of public comments and emphasize specific suitability factors.

This alternative was developed based on comments received during public open houses and over 2,500 written comments from Draft EIS reviewers, an assessment of factors documented in the Suitability Evaluation Reports (Final EIS and Appendix A – Suitability Evaluation Reports), and the issues analyzed in depth described in Chapter 1, Section 1.11 – Issues. The Forest Supervisor's feel this alternative will reflect a broad range of public comment and they considered the following when determining which rivers fit into Alternative 7:

- Recognition of multiple, nationally significant, or underrepresented ORVs that would contribute to the National Wild and Scenic River System.
- Contribution to a river system.
- Segments that would be best managed through designation under the Wild and Scenic Rivers Act.
- Designation of the river segment would be compatible with, or will enhance other federal agency wild and scenic river recommendations, will complement other national forest management activities and has potential to stimulate tourism and economic growth.
- Support from a broad range of public entities (federal agencies; state, local and tribal governments; and national and local publics).

2.6 Environmentally Preferred Alternative _____

Alternative 1 – No action, maintain eligibility of all river segments is the environmentally preferred alternative. In this alternative suitability findings would be deferred and current management practices would continue. All 86 river segments (a total of 840 miles) would continue to be managed as "eligible" for their potential inclusion into the National System, and the Forest Service would continue to use its existing authorities to protect free flow, water quality, ORVs, and recommended tentative classifications (interim management outlined in FSH 1909.12, Chapter 80 - Wild and Scenic River Evaluation). Management would continue to be in accordance with existing laws and regulations and land and resource management plans. Use conflicts between eligible river segments and other proposed actions would be dealt with on a case-by-case basis.

CHAPTER 3

AFFECTED ENVIRONMENT AND ENVIRONMENTAL CONSEQUENCES

Changes in Chapter 3 between Draft and Final EIS

<u>Section 3 – Table 3.1.2.</u> The Basic Assumptions about Alternatives Table has been modified removing the active verb "will" and replacing it with "may" in the following sentence; The river segments would be determined suitable and <u>may</u> be recommended for designation.

<u>Section 3.2 – General Environment and throughout the document</u>. The paragraph describing the inclusion of private land in maps and descriptions has been updated.

<u>Section 3.2 – General Environment; Section 3.3f – Geologic and Hydrologic Values; Section 3.3g – Ecological Values</u>. Geological and Ecological outstanding remarkable values were removed from Mamie creek.

<u>Section 3.2 – General Environment; 3.3g – Ecological Values</u>. Ecological outstandingly remarkable value was removed from Death Hollow Creek.

<u>Sections 3.3 to 3.18</u> have been modified to include the analysis of Alternative 7, the changes in rivers in Alternative 3 and 4, as well as the clarification of the definition of reasonably foreseeable water project and updates from information submitted during the DEIS comment period. The difference between the Alternatives 3 and 4 was that Alternative 3 contained those river segments that did not have existing or reasonably foreseeable water projects or other developmental activities and Alternative 4 contained segments that could have been adversely affected by existing or reasonably foreseeable future water resource projects or other developmental activities. In the Draft EIS, river segments in Alternatives 3 and 4 included the best representation of outstanding remarkable values and were based on the best available information about potential projects at the Draft EIS release. Between the Draft and Final EIS, new information was found or presented about reasonably foreseeable developments that caused shifting of rivers between Alternatives 3 and 4.

<u>Section 3.3a – Scenic Value</u>. Scenic outstanding remarkable value descriptions have been reviewed and revised to ensure that the scenic value occurs within the ¹/₄ mile corridor.

<u>Section 3.6 – Mineral Resources</u>. Areas already designated Wilderness was exactly defined in table. The section and table were adapted to reflect the fact that Research Natural Areas are not necessarily withdrawn from mineral entry

<u>Section 3.10 – Social and Economic Resources</u>. References consulted expanded for environmental consequences. Potential economic and social impacts discussion expanded.

<u>Section 3.12 – Water Resources and Water Developments and throughout the document</u>. Comments on the DEIS provided more detailed information regarding the locations of projects, withdrawn lands, and the development of feasibility studies. These changes resulted in additions to or omissions of water development projects that are currently being analyzed. Following receipt of new information from the DEIS comments, the Forest Service determined that many of the water development projects were not reasonably foreseeable and changes are reflected in FEIS Section 3.12 and throughout the document.

<u>Section 3.12 – Water Resources and Water Developments</u>. Limits to Water Resource Development Analysis removed. West Fork Whiterocks River diversion added to Table 3.12.3. Definition of Reasonably Foreseeable Water Development added. Tables 3.12.6 -3.12.9 removed. Information added to 3.12.4.

<u>Section 3.14 – Cumulative Effects Analysis</u>. Section updated following release of BLM Proposed Resource Management Plans and Final EISs in 2008.

CHAPTER 3. AFFECTED ENVIRONMENT AND ENVIRONMENTAL CONSEQUENCES

3.1 Introduction

This chapter focuses on selected resources in the 86 eligible river segment study areas. Only those resources relevant to the issues identified in Chapter 1, Section 1.11 – Issues are described and analyzed in Chapter 3. The chapter summarizes the physical, biological, social, and economic environments of selected resources and describes the environment that could be affected by implementation of the alternatives. It also describes the effects of implementing each alternative on that environment and uses and activities that may be precluded, limited or enhanced if the river segment and its corridor were included in the National System. Direct and indirect effects are described by resource area in Sections 3.3 to 3.13, and Section 3.14 describes the cumulative effects analysis. This chapter also presents the scientific and analytical basis for the comparison of alternatives presented in Chapter 2, Section 2.4 – Comparison of Alternatives.

The techniques and methodologies used in this analysis consider the best available science. The analysis references scientific sources relied on. When appropriate, the conclusions are based on the scientific analysis that shows a thorough review of relevant scientific information.

The information for Table 3.1.1 was obtained from FSH 1909.12, Chapter 80, Section 82.51, Management Guidelines for Eligible or Suitable Rivers. It describes the guidelines that apply to interim management of eligible or suitable rivers identified through agency planning as Section 5(d)(1) study rivers. The protection necessary to maintain a river segment as a potential wild and scenic river may be modified or discontinued for identified rivers upon a finding of ineligibility or nonsuitability. Management of river segments would continue to be in accordance with existing laws, regulations, and land and resource management plans (Forest Plans). If a river is designated, refer to Appendix C – Wild and Scenic River Management Statutory Requirements and Appendix D – Effects of Managing a River as a Component of the National Wild and Scenic Rivers System.

Table 3.1.1. Restriction to activities within stream corridors based on classification.

A Responsible Official may authorize site-specific projects and activities on National Forest System lands within river corridors eligible or suitable where the project and activities are consistent with the following:

Water Resources Projects (Water Supply/Flood Control)

Wild, Scenic, Recreational. A water resources project is defined in Title 36, Code of Federal Regulations part 297 (36 CFR part 297) as the construction of developments that affect the river's free-flowing characteristics. Water resources projects proposed on a section 5(d)(1) study river will be analyzed as to their effect on a river's free-flow, water quality, and outstandingly remarkable values (ORVs), with adverse effects prevented to the extent of existing agency authorities (such as special-use authority).

Hydroelectric Power

<u>Wild, Scenic, Recreational</u>. Section 5(d)(1) study rivers found eligible are to be protected pending a suitability determination. Protect section 5(d)(1) study rivers found suitable for inclusion in the National Wild and Scenic Rivers System (National System) for their free-flowing condition, water quality, and ORVs.

Wild.

(1) <u>Locatable</u>. Existing or new mining activity on a section 5(d)(1) study river are subject to regulations in 36 CFR part 228 and shall be conducted in a manner that minimizes surface disturbance, sedimentation and pollution, and visual impairment.

Minerals

(2) <u>Leasable</u>. Leases, licenses, and permits under mineral leasing laws are subject to conditions necessary to protect the values of the river corridor in the event it is subsequently included in the National System.

(3) Saleable. Disposal of saleable mineral material is prohibited to protect river values.

Scenic, Recreational

(1) <u>Locatable</u>. Existing or new mining activity on a section 5(d)(1) study river are subject to regulations in 36 CFR part 228 and must be conducted in a manner that minimizes surface disturbance, sedimentation and pollution, and visual impairment.

(2) <u>Leasable</u>. Leases, licenses, and permits under mineral leasing laws would be subject to conditions necessary to protect the values of the river corridor in the event it is subsequently included in the National System.
 (3) Saleable. Saleable mineral material disposal is allowed if the values for which the river may be included in the

(3) <u>Saleable</u>. Saleable mineral material disposal is allowed if the values for which the river may be included in the National System are protected.

Transportation System

<u>Wild</u>. New roads are not generally compatible with this classification. A few existing roads leading to the boundary of the river corridor may be acceptable. New trail construction should generally be designed for nonmotorized uses. However, limited motorized uses that are compatible with identified values and unobtrusive trail bridges may be allowed. New airfields may not be developed.

Scenic. New roads and railroads are permitted to parallel the river for short segments or bridge the river if such construction fully protects river values (including river's free-flowing character). Bridge crossings and river access are allowed. New trail construction or airfields must be compatible with and fully protect identified values.

<u>Recreational</u>. New roads and railroads are permitted to parallel the river if such construction fully protects river values (including river's free-flowing character). Bridge crossings and river access are allowed. New trail construction or airfields must be compatible with and fully protect identified values.

Utility Proposal

<u>Wild, Scenic, Recreational</u>. New transmission lines such as gas lines, water lines, and so forth are discouraged. Where no reasonable alternative exists, additional or new facilities should be restricted to existing rights-of-way. Where new rights-of-way are indicated, the project shall be evaluated as to its effect on the river's ORVs and classification. Any portion of a utility proposal that has the potential to affect the river's free-flowing character shall be evaluated as a water resources project.

Recreation Development

Wild. Major public-use areas such as large campgrounds, interpretive centers, or administrative headquarters should be located outside the river corridor. Minimum facilities may be provided in keeping with the essentially primitive character. If sanitation and convenience facilities are necessary, locate them at access points or at a sufficient distance from the river bank so that they are not visible from the river. Prevent impacts to water quality and other identified river values.

Scenic. Public-use facilities such as moderate-size campgrounds, simple sanitation and convenience facilities, public information centers, administrative sites, or river access developments and so forth are allowed within the river corridor. All facilities shall be located and designed to harmonize with their natural and cultural settings, protect identified river values including water quality, and be screened from view from the river to the extent possible.

<u>Recreational</u>. Recreation, administrative, and river access facilities may be located in close proximity to the river. However, recreational classification does not require extensive recreation development. All facilities shall be located and designed to harmonize with their natural and cultural settings, protect identified river values including water quality, and be screened from view from the river to the extent possible.

Motorized Travel

<u>Wild</u>. Motorized travel on land or water may be permitted, but is generally not compatible with this classification. <u>Scenic, Recreational</u>. Motorized travel on land or water may be permitted, prohibited, or restricted to protect the river values.

Wildlife and Fish Projects

<u>Wild</u>. Construction of minor structures and vegetation management to protect and enhance wildlife and fish habitat should harmonize with the area's essentially primitive character and fully protect identified river values. Any portion of a wildlife or fisheries restoration or enhancement project that has the potential to affect the river's free-flowing character shall be evaluated as a water resources project.

<u>Scenic</u>. Construction of structures and vegetation management to protect and enhance wildlife and fish habitat should harmonize with the area's largely undeveloped character and fully protect identified river values. Any portion of a wildlife or fisheries restoration or enhancement project that has the potential to affect the free-flowing character shall be evaluated as a water resources project.

<u>Recreational</u>. Construction of structures and vegetation management to protect and enhance wildlife and fish habitat should fully protect identified river values. Any portion of a wildlife or fisheries restoration or enhancement project that has the potential to affect the river's free-flowing character shall be evaluated as a water resources project.

Vegetation Management

<u>Wild</u>. Cutting of trees and other vegetation is not permitted except when needed in association with a primitive recreation experience such as to clear trails or to protect users or the environment, including wildfire suppression.

Prescribed fire and wildland fire use may be used to restore or maintain habitat for threatened, endangered, or sensitive species and/or restore the historic range of variability.

Scenic, Recreational. A range of vegetation management and timber harvest practices are allowed, provided that these practices are designed to protect, restore, or enhance the river environment, including the long-term scenic character.

Domestic Livestock Grazing

<u>Wild</u>. Domestic livestock grazing should be managed to protect identified river values. Existing structures may be maintained. New facilities may be developed to facilitate livestock management so long as they maintain the values for which a river was found eligible or suitable, including the area's essentially primitive character.

<u>Scenic</u>. Domestic livestock grazing should be managed to protect identified river values. Existing structures may be maintained. New facilities may be developed to facilitate livestock management so long as they maintain the values for which a river was found eligible or suitable, including the area's largely undeveloped character.

<u>Recreational</u>. Domestic livestock grazing should be managed to protect identified river values. Existing structures may be maintained. New facilities may be developed to facilitate livestock management so long as they maintain the values for which a river was found eligible or suitable.

Table 3.1.2 is a basic set of assumptions for alternatives. This basic set of assumptions helped to define the parameters the Interdisciplinary Team based the effects analysis on.

Table 3.1.2. Basic set of assumptions for alternatives.

Alternative 1 Assumptions

- Suitability findings would be deferred and current management practices would continue. All 86 river segments (a total of 840 miles) would continue to be managed as "eligible" for their potential inclusion into the National System.
- No amendments to Forest Plans would be necessary as this alternative maintains the status quo.
- Management of river segments would continue to be in accordance with existing laws and regulations and Forest Plans.
- The Forest Service would continue to use its existing authorities and interim protection of free flow, water quality, ORVs, and recommended tentative classifications as provided by direction in Forest Plans, and existing laws and regulations. To the extent the Forest Service is authorized by statute, a Responsible Official may authorize sitespecific projects and activities on National Forest System lands within river corridors eligible or suitable only where the projects and activities are consistent with the following (FSH 1909.12, Chapter 80, Section 82.5):
 - The free-flowing character is not modified by construction or development of stream impoundments, diversions, or other water resources projects.
 - ORVs are protected.
 - Classification (Wild, Scenic, and Recreational) must be maintained as inventoried unless a suitability study (decision) is completed that recommends management at a less restrictive class (e.g., change from Wild to Scenic).
- Site-specific activities may be authorized as long as they are consistent with activities listed in Table 3.1.1.
 Proposed site-specific activities would be analyzed in a separate NEPA document.
- Projects of others, for which the Forest Service has no or limited authority (e.g., development of a federal dam or licensing of a hydropower plant), may occur.
- No Comprehensive River Management Plan would be developed.

Alternative 2 Assumptions

- All 86 river segments (840 miles) would be determined "not suitable" for designation. Consequently, none of the river segments would be recommended for inclusion in the National System.
- Forest Plans would be amended to remove any wild and scenic eligible river interim measures to protect free flow, ORVs, and recommended classification, for river segments in this study.
- Reservoirs and other water projects may be constructed following site-specific NEPA analysis.
- Management of river segments would continue to be in accordance with existing laws and regulations and Forest Plans.
- No Comprehensive River Management Plans would be developed.

Alternatives 3 through 7 Assumptions

Segments Determined Suitable (for a list of rivers by alternative, refer to Chapter 2, Tables 2.2.1 through 2.2.4:

- River segments would be determined suitable and may be recommended for designation.
- Forest Plans would be amended, as needed, to provide interim measures to protect free flow, ORVs, and recommended classification for river segments found suitable for designation.
- Management of river segments would continue to be in accordance with existing laws and regulations and Forest Plans.

- The Forest Service would continue to use its existing authorities and interim protection of free flow, water quality, ORVs, and recommended tentative classifications as provided by direction in Forest Plans, and existing laws and regulations. To the extent the Forest Service is authorized by statute, a Responsible Official may authorize site-specific projects and activities on National Forest System lands within river corridors eligible or suitable only where the projects and activities are consistent with (FSH 1909.12, Chapter 80, Section 82.5):
 - The free-flowing character is not modified by construction or development of stream impoundments, diversions, or other water resources projects.
 - ORVs are protected.
 - Classification (Wild, Scenic, and Recreational) must be maintained as inventoried unless a suitability study (decision) is completed that recommends management at a less restrictive class (e.g., change from Wild to Scenic).
- There are no ground disturbing activities associated with this project. Site-specific activities may be authorized as long as they are consistent with activities listed in Table 3.1.1. Proposed site-specific activities would be analyzed in a separate NEPA document.
- Segments that are ultimately designated by Congress, receive a Comprehensive River Management Plan.

Segments Determined "Not Suitable" for Designation:

- Segments would be determined "not suitable" for designation. Consequently, none of these river segments would be recommended for inclusion in the National System.
- Interim protection as potential wild and scenic rivers would be removed. Forest Plan amendments would be made as necessary to remove any specific interim protections as eligible river segments.
- Reservoirs and other water projects may be constructed following site-specific NEPA analysis.
- Management of river segments would continue to be in accordance with existing laws and regulations and Forest Plans.
- No Comprehensive River Management Plans would be developed.

3.2 General Environment

Table 3.2.1 displays information about eligible river segments administered by the National Forests in Utah. It includes: river segment name, classification, outstandingly remarkable value (ORV), ranger district, county, and river miles.

Table 3.2.1. River segments eligible for inclusion in the wild and scenic rivers suitability study by forest. (All mileages are approximate).

Ashley NF Eligible River Segment	Miles	Classification	Outstandingly Remarkable Values	Ranger District	County
Middle Main Sheep Creek	5	Recreational	Scenic, Geologic/ Hydrologic, Wildlife	Flaming Gorge	Daggett
Lower Main Sheep Creek	4	Recreational	Recreational, Geologic/ Hydrologic, Fish, Wildlife, Other Similar Values	Flaming Gorge	Daggett
Carter Creek	16	Scenic	Historic, Cultural	Flaming Gorge	Daggett
Cart Creek Proper	10	Scenic	Cultural	Flaming Gorge	Daggett
Green River	13	Scenic	Scenic, Recreational, Fish, Wildlife, Historic, Cultural	Flaming Gorge	Daggett
Pipe Creek	6	Scenic	Cultural	Flaming Gorge	Daggett
Reader Creek	6	Scenic	Scenic, Recreational, Geologic/ Hydrologic, Fish, Wildlife, Other Similar Values	Vernal	Duchesne
West Fork Whiterocks River	11	Scenic	Scenic, Recreation	Vernal	Duchesne

Ashley National Forest

Wild and Scenic River Suitability Study for National Forests in Utah Final EIS

Ashley NF Eligible River Segment	Miles	Classification	Outstandingly Remarkable Values	Ranger District	County
Upper Whiterocks River and	4	Scenic	Scenic, Recreation	Vernal	Duchesne
East Fork Whiterocks River *(Upper and East Fork Whiterocks combined in SER)	4	Scenic	Scenic	Vernal	Uintah & Duchesne
Middle Whiterocks River	9	Wild	Scenic	Vernal	Uintah & Duchesne
Lower Dry Fork Creek	7	Recreational	Geologic/Hydrologic, Wildlife, Historic, Cultural	Vernal	Uintah
South Fork Ashley Creek	15	Scenic	Geologic/Hydrologic, Wildlife, Scenic	Vernal	Uintah
Black Canyon	10	Wild	Scenic, Geologic/Hydrologic, Wildlife	Vernal	Uintah
Ashley Gorge Creek	10	Wild	Scenic, Geologic/Hydrologic, Wildlife, Historic, Other Similar Value	Vernal	Uintah
Upper Rock Creek and	21	Wild	Scenic	Duchesne	Duchesne
Fall Creek *(Upper Rock Creek and Fall Creek combined in SER)	6	Wild	Scenic	Duchesne	Duchesne
West Fork Rock Creek, including Fish Creek	13	Wild	Scenic, Historic	Duchesne	Duchesne
Upper Lake Fork River, including Ottoson and East Basin Creeks and	35	Wild	Scenic	Duchesne	Duchesne
Oweep Creek *(Upper Lake Fork and Oweep Creek combined in SER)	20	Wild	Scenic	Duchesne	Duchesne
Upper Yellowstone Creek, including Milk Creek	33	Wild	Scenic, Geologic/Hydrologic, Wildlife	Duchesne	Duchesne
Garfield Creek	17	Wild	Cultural	Duchesne	Duchesne
Upper Uinta River, including Gilbert Creek, Center Fork and Painter Draw	40	Wild	Geologic/Hydrologic, Wildlife	Roosevelt/ Duchesne	Duchesne
Shale Creek and Tributaries ⁽¹⁾	10	Wild	Historic, Cultural	Duchesne	Duchesne
	325 Miles Total	Total by Classification: Wild - 12 Scenic - 9 Recreational - 3			

* Suitability Evaluation Reports (SERs) are located in Appendix A. The following eligibility errors were discovered during scoping and are now being corrected: ⁽¹⁾ Shale Creek and Tributaries – An error was made which included Fox Reservoir and the short section upstream of the reservoir in the segment. The locations of these water developments were clarified and mileage was recalculated to begin at the outlet of Fox reservoir.

Dista NE					
Dixie NF Eligible River Segment	Miles	Classification	Outstandingly Remarkable Values	Ranger District	County
North Fork Virgin River ⁽¹⁾	1	Scenic	Scenic, Geologic, Recreational	Cedar City	Kane
East Fork Boulder Creek	3	Wild	Scenic, Recreational, Fish	Escalante	Garfield
Pine Creek	8	Wild	Scenic, Recreational, Geological, Ecological	Escalante	Garfield
Mamie Creek ⁽²⁾	2	Wild	Scenic, Recreational	Escalante	Garfield
Death Hollow Creek (3)	10	Wild	Scenic, Recreational	Escalante	Garfield
Moody Wash ⁽⁴⁾	5	Wild	Ecological, Fish, Geological/ Hydrological	Pine Valley	Washing -ton
Slickrock Canyon – (Located on Dixie NF, but administered by Fishlake NF)	2	Wild	Scenic, Recreational, Cultural, Ecological	Fremont River	Garfield
Cottonwood Canyon – (Located on Dixie NF, but administered by Fishlake NF)	6	Wild	Scenic, Recreational, Cultural	Fremont River	Garfield
The Gulch ⁽⁵⁾ – (Located on Dixie NF, but administered by Fishlake NF)	2	Recreational	Scenic, Recreational, Cultural	Fremont River	Garfield
Steep Creek – (Located on Dixie NF, but administered by Fishlake NF)	7	Wild	Scenic, Recreational, Ecological	Fremont River	Garfield
	46 Miles Total	Total by Classification: Wild – 8 Scenic – 1 Recreational – 1			

Dixie National Forest

The following eligibility errors were discovered during scoping and the DEIS and are now being corrected:

⁽¹⁾ North Fork Virgin River - An error was made during the classification of the North Fork of Virgin River. It was classified as Wild, but needs to be changed to Scenic. There are significant signs of human activity and road access from the private land within ½ mile of the river corridor and road access from Federal lands is within ½ mile of river corridor.
⁽²⁾ Mamie Creek - During the interagency process (between the Dixie National Forest, Grand Staircase-Escalante N.M., and Glen Canyon NRA), eligible river segments were identified across agency boundaries. ORVs were determined across the interagency segments. At the beginning of this Forest Service Utah Statewide Suitability project, the Forest Service revalidated the presence of individual ORVs on these river segments. Some ORVs were present on lands administered by other agencies (e.g., downstream on GSENM), but not found on the Forest Service administered segment. The ecological, cultural, wildlife, fish and geological ORVs identified in the interagency report are not found to be regionally significant on the Forest Service portions of the segment.

⁽³⁾ <u>Death Hollow</u> - During the interagency process (between the Dixie National Forest, Grand Staircase-Escalante N.M., and Glen Canyon NRA), eligible river segments were identified across agency boundaries. ORVs were determined across the interagency segments. At the beginning of this Forest Service Utah Statewide Suitability project, the Forest Service revalidated the presence of individual ORVs on these river segments. Some ORVs were present on lands administered by other agencies (e.g., downstream on GSENM), but not found on the Forest Service administered segment. The ecological, cultural, wildlife, and paleontological ORVs identified in the interagency report is not found to be regionally significant on the Forest Service portions of the segment.

⁽⁴⁾ <u>Moody Wash</u> - Eligibility determinations were made pending "ground truthing" of ORVs. Upon ground truthing Moody Wash, it was determined that only 5.08 miles contained the ORV. The new segment reflects the segment that meets eligibility criteria.

⁽⁵⁾ <u>The Gulch</u> - An error was made during the classification of The Gulch. It was classified as Wild, but needs to be changed to Recreational, due to the presence of a road within the stream corridor.

Fishlake National Forest

Fishlake NF Eligible River Segment	Miles	Classification	Outstandingly Remarkable Values	Ranger District	County
Salina Creek	7	Wild	Recreational	Richfield	Sevier
Fish Creek	15	Wild - (4.3 mi.); Recreational - lower (10.5 mi.)	Prehistoric / Historic, Wildlife / Ecology, Fish	Beaver	Sevier & Piute
Corn Creek	2	Scenic	Recreational	Fillmore	Millard
Pine Creek / Bullion Falls	4	Wild	Wildlife / Ecology, Fish	Beaver	Piute
Manning Creek	4	Wild	Fish	Richfield	Piute
	32 Miles Total	Total by Classification: Wild - 4 Scenic - 1 Recreational - 1			

Manti-La Sal National Forest

Manti-La Sal NF Eligible River Segment	Miles	Classification	Outstandingly Remarkable Values	Ranger District	County
Miners Basin (Placer Creek)	2	Recreational	Historic	Moab	Grand
Mill Creek Gorge	3	Wild	Scenic, Geologic/ Hydrologic, Other Similar Values	Moab	San Juan
Roc Creek	9	Wild	Scenic, Geologic/ Hydrologic	Moab	San Juan & Montrose,CO
Huntington Creek	19	Recreational	Scenic, Recreational	Ferron/Price	Emery
Fish Creek and Gooseberry Creek	21	Scenic - Upper Fish Creek and Gooseberry (17.05 Mi); Recreational – Fish Creek (3.6 mi)	Wildlife	Ferron/ Price	Carbon, Sanpete & Utah
Lower Left Fork of Huntington	5	Scenic	Scenic	Ferron/Price	Emery
Hammond Canyon	10	Scenic	Geologic, Scenic, Cultural	Monticello	San Juan
Chippean and Allen Canyons	21	Scenic:Chippean Canyon (2.6 mi); Recreational: Allen Canyon (19 mi)	Cultural	Monticello	San Juan
Upper Dark, Horse Pasture, Peavine & Kigalia Canyons in Upper Dark Canyon	26	Recreational	Geologic, Cultural	Monticello	San Juan
Lower Dark Canyon, including Poison Canyon, Deadman Canyon, and Woodenshoe and Cherry Canyons	41	Wild	Cultural	Monticello	San Juan
	157 Miles Total	Total by Classification: Wild - 3 Scenic - 4 Recreational - 5			

Uinta National Forest

Uinta NF Eligible River Segment	Miles	Classification	Outstandingly Remarkable Values	Ranger District	County
North Fork, Provo River	1	Wild within Wilderness; Recreational below Wilderness	Scenic	Pleasant Grove	Utah
South Fork, American Fork River	1	Wild within Wilderness; Recreational below Wilderness	Scenic	Pleasant Grove	Utah
Little Provo Deer Creek	3	Recreational	Geological/ Hydrological, Ecological	Pleasant Grove	Wasatch
Fifth Water Creek	8	Scenic	Recreational	Spanish Fork	Utah
	13 Miles Total	Total by Classification: Wild - 2 Scenic - 1 Recreational - 3			

Wasatch-Cache National Forest

Wasatch-Cache NF Eligible River Segment	Miles	Classification	Outstandingly Remarkable Values	Ranger District	County
Henry's Fork: Henry's Fork Lake to Trailhead	8	Wild	Scenic, Recreational, Wildlife, Ecology	Mountain View	Summit
West Fork Beaver Creek: Source to Forest Boundary	10	Wild within Wilderness (4.6 Mi.); Scenic below Wilderness (5.5 Mi.)	Wildlife, Ecology	Mountain View	Summit
Middle Fork Beaver Creek: Beaver Lake to Confluence with East Fork Beaver Creek	11	Wild within Wilderness (6.9 Mi.); Scenic below Wilderness (4.2 Mi.)	Wildlife, Ecology	Mountain View	Summit
Thompson Creek: Source to Hoop Lake Diversion	5	Wild	Wildlife	Mountain View	Summit
West Fork Blacks Fork: Source to Trailhead	12	Wild within Wilderness (8 Mi.); Scenic below Wilderness (3.9 Mi.)	Scenic, Ecology	Mountain View	Summit
East Fork Blacks Fork: Headwaters to confluence with Little East Fork	10	Wild	Ecology	Evanston	Summit
Little East Fork: Source to Mouth	9	Wild	Ecology	Evanston	Summit
Blacks Fork: Confluence of West Fork and East Fork to Meeks Cabin Reservoir	3	Recreational	History	Evanston	Summit

Wasatch-Cache NF Eligible River Segment	Miles	Classification	Outstandingly Remarkable Values	Ranger District	County
West Fork Smiths Fork: Source to Forest Boundary ⁽¹⁾			Mountain View	Summit (Utah) & Uinta (Wyoming)	
East Fork Smiths Fork: Red Castle Lake to Trailhead	12	Wild	Scenic, Recreational, Wildlife, Ecology	Mountain View	Summit
Hayden Fork: Source to Mouth	12	Recreational	Scenic, Ecology	Evanston	Summit
Stillwater Fork: Source to Mouth ⁽²⁾	14	Wild within Wilderness (6 Mi.); Scenic below Wilderness (8 Mi.)	Scenic, Ecology	Evanston	Summit
Ostler Fork: Source to Mouth	4	Wild	Ecology	Evanston	Summit
Left, Right, and East Forks Bear River: Alsop Lake and Norice Lake to near Trailhead	13	Wild	Scenic, Geology/ Hydrology, Ecology	Evanston	Summit
Boundary Creek: Source to Confluence with East Fork Bear River	4	Wild	Ecology	Evanston	Summit
High Creek: High Creek Lake to Forest Boundary ⁽³⁾	7	Wild (4 miles); Recreational (3 mi.)	Ecology	Logan	Cache
Left Hand Fork Blacksmiths Fork: Source to Mouth	15	Recreational	Scenic	Logan	Cache
Logan River: Idaho State line to confluence with Beaver Creek	7	Scenic	Fish	Logan	Cache
Logan River: Confluence with Beaver Creek to Bridge at Guinavah-Malibu Campground	19	Recreational	Scenic, Recreational, Geology/ Hydrology, Fish, Ecology	Logan	Cache
Beaver Creek: South Boundary of State Land to Mouth	3	Recreational	Fish	Logan	Cache
White Pine Creek: Source to Mouth ⁽⁴⁾	1	Scenic	Fish	Logan	Cache
Temple Fork: Source to Mouth	6	Scenic	Fish	Logan	Cache
Spawn Creek: Source to Mouth	4	Scenic	Fish	Logan	Cache
Bunchgrass Creek: Source to Mouth	5	Scenic	Fish	Logan	Cache
Little Bear Creek: Little Bear Spring to Mouth	1	Scenic	Fish	Logan	Cache
Main Fork Weber River: Source to Forest Boundary	6	Scenic	Scenic	Kamas & Evanston	Summit
Middle Fork Weber River: Source to Forest Boundary	6	Wild	Scenic	Kamas	Summit
Beaver Creek: Source to Forest Boundary	6	Recreational	Recreational	Kamas	Summit
Provo River: Trial Lake to U35 Bridge	20	Recreational	Scenic, Recreational	Kamas	Summit
Left Fork South Fork Ogden River: Frost Canyon/Bear Canyon Confluence to Causey	5	Wild	Scenic	Ogden	Weber
Willard Creek: Source to Forest Boundary	4	Scenic	Scenic, Wildlife	Ogden	Box Elder

Wasatch-Cache NF Eligible River Segment	Miles	Classification	Outstandingly Remarkable Values	Ranger District	County
Red Butte Creek: Source to Red Butte Reservoir	3	Scenic	Ecology	Salt Lake	Salt Lake
Little Cottonwood Creek: Source to Murray City Diversion ⁽⁵⁾	8	Recreational	Scenic, Geology/ Hydrology, Ecology	Salt Lake	Salt Lake
	267 Miles Total	Total by Classification: Wild - 16 Scenic - 14 Recreational - 9			

The following eligibility errors were discovered during scoping and are being corrected:

⁽¹⁾ <u>West Fork Smiths Fork</u> - The classification of the West Fork Smiths Fork segment was changed from 15 miles (Scenic) to 14 miles (Wild 4 mi. and Scenic 10 mi.) to reflect the lack of development within the stream corridor that is within the Wilderness boundary. This classification pattern is consistent with the classification of other stream segments on the North Slope of the Uintas that have sections classified as Wild in the Wilderness and Scenic below the Wilderness boundary.

⁽²⁾ <u>Stillwater Fork</u> - The Stillwater Fork segment length changed from 12 miles (Wild 6 mi. and Scenic 6 mi.) to 14 miles (Wild 6 mi and Scenic 8 mi.) because the length was calculated with stream ending at the confluence with Main Fork, which was incorrect. The length is now correctly calculated to show the segment ending at the confluence with Hayden Fork.

⁽³⁾ <u>High Creek</u> - The classification of the High Creek segment was changed from 7 miles (Wild) to 7 miles (Wild 4 mi. and Recreational 3 mi.), to reflect the level of development of roads within the stream corridor. High Creek was classified as Wild for the whole length. This classification did not reflect the existence of a road that runs parallel to the lower portion of the stream, therefore the classification was split at the Trailhead parking lot, where the portion upstream would remain classified as Wild and the portion of the segment below the Trailhead would be Scenic.

⁽⁴⁾ <u>White Pine Creek</u> - The White Pine segment length was shortened from 6 miles Scenic to 1 mile Scenic to reflect the perennial conditions of the stream that supports the Fish ORV. The stream is intermittent above this point and does not support the Fish ORV upstream to White Pine Lake. This change was made after the conditions were field verified by the Fisheries Biologist.

⁽⁵⁾ <u>Little Cottonwood Creek</u> - The Little Cottonwood Creek segment length was shortened from 10 miles to 8 miles to reflect the location where Little Cottonwood Creek begins at the confluence with Grizzly Gulch, the 10 miles segment extended to include an unnamed tributary that begins at Cecret Lake.

	Total River	Total Number of Segments by Classifications			
National Forest	Segment Miles	Wild	Scenic	Recreational	
Ashley NF	325	12	9	3	
Dixie NF	46	8	1	1	
Fishlake NF	32	4	1	1	
Manti-La Sal NF	157	3	4	5	
Uinta NF	13	2	1	3	
Wasatch-Cache NF	267	16	14	9	
Total for National Forests in Utah	840	45	30	22	

Table 3.2.2. Summary	of eligible rivers	total miles	and number o	of classifications	hy forest
Table J.2.2. Summary	of engible rivers.	, total mines,	, and number o	n classifications	Dy IULESL.

Readers should note that the study area boundaries displayed in Appendix A – Suitability Evaluation Reports, do not represent actual Wild and Scenic River boundaries, but the area of interest for eligible river segments. It should be noted that of the eligible rivers studied, 14 of the 86 river segments appear to include portions of private land, at the end of segments near the National Forest boundary. These typically short river stretches (¼ to 4 miles long) were included in the eligibility study as part of the river segment length because they brought the river segment to a logical terminus at a confluence with a larger stream, also contained the ORVs of the National Forest portion of the segment, or National Forest System land was located within ¼ mile of these segments. These lengths are also included in the tables found in this suitability study. The magnitude of this effect is small, representing approximately 22 miles total over 14 segments, or less than 3 percent of the total mileage in the study.

The final decision will apply only to river segments located on National Forest System lands. The dashed lines on the individual river maps represent the approximate ¹/₄ mile river corridor boundary of the river segment under study. If Congress chooses to add any of the suitable river segments to the National Wild and Scenic River System, Section 3(b) of the Wild and Scenic Rivers Act requires the establishment of detailed boundaries (an average of not more than 320 acres of land per river mile) within one year of designation or other date. At that time, the boundary would be adjusted to exclude private, State, or other Federal agency land located at the end or beginning of the river segment. Congress could include private lands (in holdings) within the boundaries of the designated river area; however, management restrictions would apply only to public lands.

3.3 Outstandingly Remarkable Values ____

For a river to be eligible for designation to the National System, the river, with its adjacent corridor, must have one or more outstandingly remarkable value (ORV). Appendix A – Suitability Evaluation Reports includes detailed information about the values determined to be outstandingly remarkable. Sections 3.3a to 3.3g describe how an ORV was arrayed in the alternatives and includes a general discussion of the effects of recommending a segment for designation or the effects on segments found not suitable.

During the determination of eligibility, National Forests in Utah used the eligibility criteria offered in the FSH 1909.12, Sec. 82.14a and the "Process and Criteria for Interagency Use" Interagency paper for Wild and Scenic River Review in The State of Utah (July 1996). The criteria are intended to set minimum thresholds to establish ORVs and are illustrative and not all-inclusive. The criteria include: Scenery, Recreation, Geology, Fish, Wildlife, Historic and Cultural, and Other Values. Section 3.3 is organized as follows: 3.3a Scenic Values, 3.3b Recreational Values, 3.3c Fish and Aquatic Habitat Values, 3.3d Wildlife Values, 3.3e Historic and Cultural Values, 3.3f Geologic and Hydrologic Values, and 3.3g Ecological Values.

3.3a Scenic Values _____

Introduction

The Scenic or Scenery ORVs are applied to river segments that contain the following: The landscape elements of landform, vegetation, water, color, and related factors result in notable or exemplary visual features and/or attractions. When analyzing scenic values, additional factors such as seasonal variations in vegetation, scale of cultural modifications, and the length of time negative intrusions are viewed, may be considered. Scenery and visual attractions may be highly diverse over the majority of the river or river segment. (FSH 1909.12, Sec. 82.14a) Scenic ORV descriptions have been reviewed and revised to ensure that the value occurs within the ¹/₄ mile corridor.

Detailed information for Section 3.3a came from Appendix A – Suitability Evaluation Reports, Summary of Outstandingly Remarkable Values.

Affected Environment

Forty-six of the wild and scenic study areas (458 miles) possess outstandingly remarkable scenic values. The outstandingly remarkable scenic values are varied and are described in Appendix A – Suitability Evaluation Reports.

Table 3.3a.1 lists the segments with scenic ORVs, their mileage, whether or not the area is already wholly or partially within an area that offers some protections by other designations, like Wilderness, Research Natural Area (RNA), National Recreation Area (NRA) or National Geologic Area (NGA), and in which alternatives the segments were found suitable.

Table 3.3a.1. Eligible segments with a description of Scenic ORVs. (This information was provided by the Forests and can also be found in Appendix A – Suitability Evaluation Reports).

			Other	Found Suitable in				
Eligible Segment	Miles	Classification	Designations	Alternatives				
Ashley National Forest 24 segments of which 16 have Scenic ORVs.								
Ashley Gorge Creek	10	Wild	NRA	3				
Ashley Gorge is located in an extremely rugged and steep canyon area, with the exception of short sections near the upper and lower ends of the segment, i.e., near the junction of the segment with the North and South Forks of Ashley Creek, and at the terminus near the "spring box" on land administered by the Bureau of Land Management. Steep slopes, rock outcrops, and a mosaic of conifers, aspen, cottonwoods and willows provide breathtaking scenery to those who venture on foot in the canyon.								
Black Canyon	10	Wild	No	3, 5				
Black Canyon is located in both meadow and canyon env Black Canyon is a highly scenic canyon, with access limit The canyon is very similar in scenic beauty to the lower p inaccessible. A combination of open meadows, forested s small stringers of riparian vegetation provide striking dive willow, etc., are located in the canyon bottom. Logging ro Valley exist from several locations within the canyon.	ted to seve oortion of A side slopes rsity in the	eral undeveloped roads shley Gorge. The cany s, colorful rock outcrops landscape. Numerous	near the upper end on area is relatively and steep gorge-lik deciduous trees (as	of the canyon. isolated and e canyons, and pen, maple,				
East Fork Whiterocks River	4	Scenic	No	5, 6				
East Fork of Whiterocks River runs through a lush riparia Small lakes and streams within scenic basins and meado The riparian areas, bogs, meadows and conifer stands pr summer and fall flowers are found in meadow locations a months.	w corridor	s dot the northwestern sonal variation in color	facing slopes adjace throughout the year.	nt to the river. Late spring,				
Fall Creek Wildflowers provide variation in color in the higher basins	6	Wild	Wilderness	5				
scenery. The glacial bottoms in the main portion of the w and seeps with some inner gorges cut deep in the underl glacial lakes in the Uinta Mountains, and the wet meadow the corridor for primitive trails to the panoramic and strikir and ridgelines in the headwaters. Backpackers and horse season of use from late June to October.	ying quart: vs resulted ngly beauti	zite bedrock. This unit t from the filling of forme ful lakes, meadows, cir	ype contains most of er lakes. The watero que basins, and surr	the larger ourse serves as ounding peaks				
Green River	13	Scenic	NRA	3, 5, 6, 7				
The Green River provides a unique up close and backgro various steepness and texture. The cliffs are either up clo gorge. These views are contrasted with the view of Flami foreground view of the river is one of differing riparian ver- as you move up the slopes along the river. The crystal cle walls and cliffs especially when the canyon straightens ar along the inner canyon rim seem to extend out over the ri appearance of a disappearing river as one floats closer to a special feature of the river. Cottonwoods and willows, a as the seasons change. The contrast between winter sno cottonwoods, willows, aspen higher up on the slopes, and fall. Steep, vertical sandstone spires, escarpments of 400 valley bottoms characterize this watercourse. Erosion has walls. Views are expansive and unobstructed within the co Recreation Trail (sections of natural trail with sections of of the Green River. The dam and its related power genera- occasions when jet tube water releases from Flaming Go	bese at the v ng Gorge getation at ear water of the rive iver. The v o a rapid a long with of ow, the clea d Ponderoa -800 feet s produce anyon. Th boardwalk ation struc	waters edge or off in the Dam from below at the the water's edge that of of the river provides a d r can be viewed for an of iews of calm sections of nd its drop in elevation. other riparian vegetation ar bluish water, and the sa pine along the river of (Organ Rock formation) d highly scenic rock out e Flaming Gorge Dam is s extending out into the tures provide a unique	e distance above the beginning of this rive contrasts with more x ramatic contrast to the extended distance. F of the river are intern Large boulders in the n, provide a change red cliffs is striking. contribute to dramati dep gorges, and the crops and alcoves al and the Little Hole N river) add to the dravision visual experience. O	immediate river er segment. The eric vegetation he red canyon Rock outcrops upted by the he river are also in the scenery Fall colors of c scenery in the lat, narrow ong the canyon ational imatic scenery				
Middle Main Sheep Creek	5	Recreational	NGA	3, 5				
Middle Main Sheep Creek is located within the Sheep Cre variations in geologic features and formations, deciduous of regional, national and international visitors to this segn	eek Canyo trees, ripa	n National Geological A arian vegetation, and fo	Area. Steep canyon v rested side slopes a	walls, color ttract thousands				

			Other	Found Suitable in
Eligible Segment attraction to many visitors.	Miles	Classification	Designations	Alternatives
	0	Wild	No	6
Middle Whiterocks River Middle Whiterocks River is considered pristine in characte	9 or Thoro o	Wild	No	6
for the entire length. Developed trails and roads are visibl river corridor. Sights and sound of human activity are ove scenic Cliff Lake falls is within the river corridor. The cany side slopes, side canyons, and many rock outcrops. Sma	le at variou ercome by l yon bottom	is points along the rive both distance and the s is extremely rugged, v	r, but are located at a sound of the cascadi with small falls, pools	outside of the ng river. The s, steep forested
Oweep Creek	20	Wild	Wilderness	5
Cirque basins, broad glacial valleys, lakes, numerous me the corridor of the watercourse. The "Scenic" value is wel heavily used trails leading to the High Uintas Wilderness. upper headwaters where numerous alpine lakes, glaciate color is limited to the lower portion of the watercourse wh Wildflowers provide some variation in color in the higher b other wilderness areas, the streams serve as the corridor meadows in the headwaters.	Il known, d The water ed cirques a ere large s basins and	ue to the popularity of course exhibits striking and basins, and meado stands of Aspen and stu meadows during mid-	the Moon Lake Rese g scenic views, espe ows are found. Seas reamside riparian ve and late summer mo	ervoir area, and cially in the onal variation ir getation exist. onths. Similar to
Reader Creek	6	Scenic	No	3, 5, 6
The river, lakes, and streams cross through a striking lan- and meadows provide seasonal variation in color during l the high ridges that parallel both sides of the river and trib the High Uintas backcountry, including cirques, lakes, and	ate fall mo outary. The	nths. There is exception orridor offers panora	onal contrast in veget	parian areas tative cover with
South Fork Ashley Creek	15	Scenic	No	*
adjacent to this beautiful stream. Spruce, fir, other conifer ridges, meadows, lakes and streams in the watercourse of watercourse corridor. Lush areas of riparian areas exist ir Hicks Parks. Vegetative color changes occur during sprin change color in small stands of aspen and riparian vegeta Upper Lake Fork River, including Ottoson and East	corridor. On the lower og and earl	utstanding views of Lei	dy and Marsh Peaks s it passes through H	s exist along the lorseshoe and
Cirque basins, broad glacial valleys, lakes, numerous me the corridor of the watercourse. The "Scenic" value is wel heavily used trails leading to the High Uintas Wilderness. upper headwaters where numerous alpine lakes, glaciate	ll known, d The water d cirques a	ue to the popularity of course exhibits striking	the Moon Lake Rese g scenic views, espe	ervoir area, and
color is limited to the lower portion of the watercourse wh Wildflowers provide some variation in color in the higher to other wilderness areas, the streams serve as the corridor	basins and	tands of Aspen and stands of Aspen and stands meadows during mid-	reamside riparian ve and late summer mo	onal variation ir getation exist. onths. Similar to
Color is limited to the lower portion of the watercourse wh Wildflowers provide some variation in color in the higher b other wilderness areas, the streams serve as the corridor meadows in the headwaters.	basins and	tands of Aspen and stands of Aspen and stands meadows during mid-	reamside riparian ve and late summer mo	onal variation ir getation exist. onths. Similar to
color is limited to the lower portion of the watercourse wh Wildflowers provide some variation in color in the higher to other wilderness areas, the streams serve as the corridor meadows in the headwaters. Upper Rock Creek The watercourse serves as the corridor for primitive trails basins, and surrounding peaks and ridgelines in the head meadows during mid- and late summer months. Seasona where small stands of aspen and streamside riparian veg highly variable, and contributes to the outstanding scener Upper Whiterocks River The surrounding ridges, basins and meadows provide a s	basins and rs for primit to the pan dwaters. W al variation jetation exi ry. 4 striking and	Atands of Aspen and stu meadows during mid- tive trails to the outstar Wild oramic and strikingly b ildflowers provide varia in color occurs in the lo st. Vegetation in the ca Scenic d beautiful background	reamside riparian ve and late summer mo adingly scenic lakes, Wilderness reautiful lakes, mead ation in color in the h ower portions of the anyon bottoms has g No to the segment. Alth	onal variation ir getation exist. onths. Similar to basins and 5 ows, cirque igher basins an watercourses reat diversity, is 5, 6 ough seasonal
color is limited to the lower portion of the watercourse wh Wildflowers provide some variation in color in the higher b other wilderness areas, the streams serve as the corridor meadows in the headwaters. Upper Rock Creek The watercourse serves as the corridor for primitive trails basins, and surrounding peaks and ridgelines in the head meadows during mid- and late summer months. Seasona where small stands of aspen and streamside riparian veg highly variable, and contributes to the outstanding scener Upper Whiterocks River The surrounding ridges, basins and meadows provide a s color changes are limited to the riparian areas along the r meadows, bogs), which provides outstanding diversity in ("bollies") of the Uinta Mountains and High Uinta Wilderne streams provide diversity of view and setting. Rose Peak the High Uintas backcountry. There is also a striking cont	basins and rs for primit to the pan dwaters. W al variation getation exi ry. 4 striking and river, there the landsc ess. Tree c is a signifi trast betwe	tands of Aspen and stu meadows during mid- tive trails to the outstar Wild oramic and strikingly b ildflowers provide varia in color occurs in the le st. Vegetation in the ca Scenic beautiful background is excellent diversity in ape. There are outstar covered slopes, rock ou cant feature in the bac en vegetative cover ar	reamside riparian ve and late summer mo adingly scenic lakes, Wilderness veautiful lakes, mead ation in color in the h ower portions of the anyon bottoms has g No to the segment. Alth n vegetation types (c ading views of the hig utcrops, meadows, la kground, along with	onal variation ir getation exist. onths. Similar to basins and <u>5</u> ows, cirque igher basins an watercourses reat diversity, is <u>5, 6</u> ough seasonal onifers, ripariar gher peaks akes, and small the ridgelines o
color is limited to the lower portion of the watercourse wh Wildflowers provide some variation in color in the higher b other wilderness areas, the streams serve as the corridor meadows in the headwaters. Upper Rock Creek The watercourse serves as the corridor for primitive trails basins, and surrounding peaks and ridgelines in the head meadows during mid- and late summer months. Seasona where small stands of aspen and streamside riparian veg highly variable, and contributes to the outstanding scener Upper Whiterocks River The surrounding ridges, basins and meadows provide a s color changes are limited to the riparian areas along the r meadows, bogs), which provides outstanding diversity in ("bollies") of the Uinta Mountains and High Uinta Wilderne streams provide diversity of view and setting. Rose Peak the High Uintas backcountry. There is also a striking cont Upper Yellowstone Creek, including Milk Creek	basins and rs for primit to the pan dwaters. W al variation yetation exi ry. 4 striking and river, there the landsc ess. Tree c is a signifi trast betwe 33	Atands of Aspen and strive trails to the outstar Wild Noramic and strikingly b ildflowers provide varia in color occurs in the le st. Vegetation in the ca Scenic I beautiful background is excellent diversity in ape. There are outstar covered slopes, rock ou cant feature in the bac en vegetative cover ar Wild	reamside riparian ve and late summer mo adingly scenic lakes, Wilderness reautiful lakes, mead ation in color in the h ower portions of the anyon bottoms has g No to the segment. Alth n vegetation types (c iding views of the hig utcrops, meadows, la kground, along with in rocky ridges.	onal variation ir getation exist. onths. Similar to basins and 5 ows, cirque igher basins an watercourses reat diversity, is 5, 6 ough seasonal onifers, ripariar gher peaks akes, and small the ridgelines o
color is limited to the lower portion of the watercourse wh Wildflowers provide some variation in color in the higher h other wilderness areas, the streams serve as the corridor meadows in the headwaters. Upper Rock Creek The watercourse serves as the corridor for primitive trails basins, and surrounding peaks and ridgelines in the head meadows during mid- and late summer months. Seasona where small stands of aspen and streamside riparian veg highly variable, and contributes to the outstanding scener Upper Whiterocks River The surrounding ridges, basins and meadows provide a s color changes are limited to the riparian areas along the r meadows, bogs), which provides outstanding diversity in ("bollies") of the Uinta Mountains and High Uinta Wilderne streams provide diversity of view and setting. Rose Peak the High Uintas backcountry. There is also a striking cont Upper Yellowstone Creek, including Milk Creek There are outstanding scenic views of waterfalls and fore glaciated cirques and basin, and meadows in the upper h cirques along the crest of the Uinta Mountains. The river i Uintas. Small waterfalls and cascades abound – often foll pools throughout the canyon. Wildflowers and lush riparia in Utah (Kings Peak) is located north of the headwaters of portion of the segment where large stands of aspen and s	asins and s for primit to the pan dwaters. W al variation etation exit y. 4 striking and river, there the landsc ess. Tree c is a signifi- irrast betwe 3 sted slope neadwaters then desce lowing one an areas st of Yellowsto streamside	A spen and striking mid- tive trails to the outstar Wild Noramic and strikingly b ildflowers provide varia in color occurs in the le st. Vegetation in the ca Scenic d beautiful background is excellent diversity in ape. There are outstar covered slopes, rock ou cant feature in the bac en vegetative cover ar Wild s along the stream cor s. The Yellowstone's he ends through one of the after another like a star retch along the length one Creek. Seasonal v e riparian vegetation ex	reamside riparian ve and late summer mo adingly scenic lakes, Wilderness reautiful lakes, mead ation in color in the h ower portions of the anyon bottoms has g No to the segment. Alth n vegetation types (c durcops, meadows, la kground, along with find or ocky ridges. Wilderness ridors, along with alp eadwaters collect from e most picturesque b aircase. Beaver dam of the waterways. Th ariation in color is lin	onal variation in getation exist. onths. Similar to basins and 5 ows, cirque igher basins an watercourses reat diversity, is 5, 6 ough seasonal onifers, ripariar gher peaks akes, and small the ridgelines o 5, 6 oine lakes, m the alpine asins in the s form deep he highest point nited to the low
color is limited to the lower portion of the watercourse wh Wildflowers provide some variation in color in the higher b other wilderness areas, the streams serve as the corridor meadows in the headwaters. Upper Rock Creek The watercourse serves as the corridor for primitive trails basins, and surrounding peaks and ridgelines in the head where small stands of aspen and streamside riparian veg highly variable, and contributes to the outstanding scener Upper Whiterocks River The surrounding ridges, basins and meadows provide a s color changes are limited to the riparian areas along the r meadows, bogs), which provides outstanding diversity in ("bollies") of the Uinta Mountains and High Uinta Wilderne streams provide diversity of view and setting. Rose Peak	asins and s for primit to the pan dwaters. W al variation etation exit y. 4 striking and river, there the landsc ess. Tree c is a signifi- irrast betwe 3 sted slope neadwaters then desce lowing one an areas st of Yellowsto streamside	A spen and striking mid- tive trails to the outstar Wild Noramic and strikingly b ildflowers provide varia in color occurs in the le st. Vegetation in the ca Scenic d beautiful background is excellent diversity in ape. There are outstar covered slopes, rock ou cant feature in the bac en vegetative cover ar Wild s along the stream cor s. The Yellowstone's he ends through one of the after another like a star retch along the length one Creek. Seasonal v e riparian vegetation ex	reamside riparian ve and late summer mo adingly scenic lakes, Wilderness reautiful lakes, mead ation in color in the h ower portions of the anyon bottoms has g No to the segment. Alth n vegetation types (c durcops, meadows, la kground, along with find or ocky ridges. Wilderness ridors, along with alp eadwaters collect from e most picturesque b aircase. Beaver dam of the waterways. Th ariation in color is lin	onal variation in getation exist. bonths. Similar to basins and <u>5</u> ows, cirque igher basins ar watercourses reat diversity, i <u>5, 6</u> ough seasonal onifers, ripariar gher peaks akes, and small the ridgelines co <u>5, 6</u> bine lakes, m the alpine asins in the s form deep he highest poinn nited to the low

basins, and surrounding peaks and ridgelines in the headwaters. Wildflowers provide variation in color in the higher basins ar meadows during mid- and late summer months. Seasonal variation in color occurs in the lower portions of the watercourses where small stands of aspen and streamside riparian vegetation exist. Vegetation in the caryon bottoms thas great diversity, highly variable, and contributes to the outstanding scenery. The glacial bottoms in the main portion of the watercourses are in glacial caryon bottoms with wet meadows, springs and seeps with some inner gorges cut deep in the underlying quarzite bedrock. This unit type contains most of the larger glacial lakes in the Ulnta Mountains, and the wet meadows resulted from the filling of former lakes. Backpackers and horse packers are attracted to this outstandingly beautiful scenery, with the seaso of use from late June to mid-October. West Fork Whiterocks River 11 Scenic No 5, 6 The river, crosses through a striking landscape of basins, meadows, ridgelines and peaks. Riparian areas and meadows provide seasonal variation in color during late fall months. There is exceptional contrast in vegetative cover with the high ridge that parallel both sides of the river and tributary. The corridor offers panoramic vistas of the peaks ("bollies") of the High Ulnta backcountry, including cirgues, lakes, and small streams along the corridor length. Dixie National Forest 10 segments of which 9 have Scenic ORVs Death Hollow Creek is a small creek that runs down a broad canyon in the Box-Death Hollow Wilderness know as "Death Hollow". The upper headwaters of Death Hollow Creek is a small creek that purse to the exay on harzonita understor that is surrounded by thousand foot cliffs. The upper reach of the river typically is ephemeral with flow stypically occurring December through May, and following localized late summer thunderstorms. The lower reaches of the river flow through the Scala the Monocline and into Navajo Sandstone where the canyon narrows into a	Eligible Segment	Mileo	Classification	Other	Found Suitable in
meadows during mid- and late summer months. Seasonal variation in color occurs in the lower portions of the waterocurses are in glacial acyno hotoms has great diversity, highly variable, and contributes to the outstanding scenery. The glacial bottoms in the anajor of the waterocurses are in the filling of former lakes. Backpackers and horse packers are attracted to this outstanding beautiful scenery, with the seaso of use from late June to mid-October. The underlying quartize bedrock. This unit type contains most of the larger glacial lakes in the Unita Mountains, and the wet meadows sensellaed from late June to mid-October. The form late June to mid-October. The view of the tracks Backpackers and horse packers are attracted to this outstandingly beautiful scenery, with the seaso of use from late June to mid-October. The order of the score to contrast in vegetative cover with the high ridge that parallel both sides of the river and tributary. The corridor offers panoramic vistas of the peaks ("bollies") of the High Units backcountry, including circues, takes, and small sterms along the score torts. The peaks ("bollies") of the High Units backcountry, including circues, takes, and small sterms along the sub score of the order spanoramic vistas of the peaks ("bollies") of the High Units backcountry, including circues, takes, and small sterms along the sub score of the order to be the High Units as uncluded by thousand for diffs. The upper reach of the river trybically is beparental with the sub-scalar theorem through May, and following localized late summer thunderstoms. The lower reaches of the river trybically score of the river typically score of the river trybically score of the order to aga down and the sub color of score and sub kore pooles. The segment is located at the base of the ledge dominated face of the Aquanus Pilateau known as the Boulder Top. The upper reaches of the creak are dominated by wet marshy meadows speckled with small backer pools, highlighted with a ban of appar reaches of the anadows s	Eligible Segment basins, and surrounding peaks and ridgelines in the hear	Miles	Classification	Designations	Alternatives
of use from late June to mid-October: 11 Scenic No 5,6 The river, crosses through a striking landscape of basins, meadows, ridgelines and peaks. Riparian areas and meadows provide seasonal variation in color during late fall months. There is exceptional contrast in vegetative cover with the high ridge that paralle boxies of the river and inbutary. The corridor offers panoramic vistas of the peaks ("bolles") of the High ridge backcountry, including circues, lakes, and small streams along the corridor length. Dide National Forest 10 segments of which 9 have Scenic ORVs Death Hollow Creek is a small creek that runs down a broad canyon in the Box-Death Hollow Wilderness to Death Hollow Creek are located in open ponderosa pine stand with a Manzania understoin that is surrounded by thousand foot cilfs. The upper reach of the river typically is ephemeral with flows typically occurring December through May, and folowing localized late summer thrunderstorms. The lower reacks of the river flow through the Escalante Monocline and into Navajo Sandstone where the canyon narrows into a slot canyon and slickrock pockets catch an upper reaches of the creek are located in a mixed confer forest that boase large Engelinams pruce and Douglas-fit trees. The lower reaches of the creek are located in an winked Confer forest that boase large Engelinams pruce and Douglas-fit trees. The presence of mule deer, black bear, and large herds of elk enhance the corridor's scenic qualities. Mamie Creek 2 Wild No 3. 5.7 Mamie Creek 1 Scenic No 3. 5.7 Mamie Creek 1 Scenic No	meadows during mid- and late summer months. Seasona where small stands of aspen and streamside riparian vec highly variable, and contributes to the outstanding scene glacial canyon bottoms with wet meadows, springs and s bedrock. This unit type contains most of the larger glacia	al variation getation exi ry. The gla seeps with I lakes in th	in color occurs in the list. Vegetation in the c cial bottoms in the mai some inner gorges cut ne Uinta Mountains, an	ower portions of the anyon bottoms has n portion of the wate deep in the underlyir d the wet meadows	watercourses great diversity, is rcourses are in ng quartzite resulted from
The river, crosses through a striking landscape of basins, meadows, ridgelines and peaks, Riparian areas and meadows provide seasonal variation in coird during late fail months. Three corridor offers panoramic vistas of the peaks ("bollies") of the High Uinta backcountry, including cirgues, lakes, and small streams along the corridor torist at generative cover with the high ridge that parallel both sides of the river and tributary. The corridor offers panoramic vistas of the peaks ("bollies") of the High Uinta backcountry, including cirgues, lakes, and small streams along the corridor torist and the corridor sequence and with a Manzanita underston the low Creek is a small creek that runs down a lorad canyon in the Box-Death Hollow Wilderness at 3, 5, 6, 7 Death Hollow Creek is a small creek that runs down a lorad canyon in the Box-Death Hollow Wilderness of Death Hollow Creek are located in open ponderosa pine stand with a Manzanita underston that is surrounded by thousand foot ciffs. The upper reach of the river typically is ephemeral with flows typically occurring December through May, and following localized late summer thrunderstorms. The lower reaches of the river flow through the Escalante Monocline and Into Navajo Sandstone where the canyon narrows into a slot canyon and slicknex pockets catch ar hold water year-tound. East Fork Boulder Creek are dominated by wet marshy meadows speckled with small beaver ponds, highlighted with a ban for agene trees. The lower reaches of the creek are located in and schere throset that boast large Engelmann spruce and Douglas-fit trees. The presence of mule deer, black bear, and large hereds of ek enhance the corridor's scenic qualities. Manie Creek provides unque scenic values and incesson file of the watershed a clocated in adust output with for staps scenic qualities. Manie Creek 1 Scenic No 3, 5, 6, 7 The North Fork of the Virgin River begins at Cascade Falls, a spring that is fed by Navajo Lake through nuderground lava thues and incesson freest are possing and	of use from late June to mid-October.	1		jiy bouunar coorrory,	
provide seasonal variation in color during late fall months. There is exceptional contrast in vegetative cover with the high ridge that parallel both sides of the river and tributary. The corridor offers panoramic vistas of the peaks ("bollies") of the High Ulrita backcountry, including cirgues, lakes, and small streams along the corridor length. Divise National Forest 10 segments of which 9 have Scenic ORVs Death Hollow Creek is a small creek that runs down a broad canyon in the Box-Death Hollow Wilderness know as "Death Hollow Creek is a small creek that runs down a broad canyon in the Box-Death Hollow Wilderness know as "Death Hollow Creek is a small of col tills. The upper reach of the river fycially is ephrematel with flows typically occurring that is surrounded by thousand foot cills. The upper reach of the river fixed ly is ephrematel with flows typically occurring Esclante Monocline and into Navajo Sandstone where the canyon narrows into a slot canyon and slickrock pockets catch are hold water year-round. East Fork Boulder Creek 3 Wild No 5 This segment is located at the base of the ledge dominated face of the Aquarius Pitateau known as the Boulde Top. The upper reaches of the creek are located in a mixed confer forest that boasts large Engelmann spruce and Douglas-fit trees. The presence of mule deer, black bear, and large herds of elk enhance the corridor's scenic qualities. Mamie Creek provides unique scenic views as it carves through the Navajo Sandstone. A geological mixture of shapes, textures, and colors that are complimented by waterfalls and sencie pools creates the unique scenic value. Not fork Virgin River 1 Scenic No 3, 5, 6, 7 The North Fork Virgin River begins at Cascade Falls, a spring that is fed by Navajo Lake through underground lava tubes and limestone solution channel. The river flow down the south face of the Markagunt Plateau through high elevation landscapes of Jurassic and Createcous sediment deposits; with extensive viewsheed and examples of stream erosion in Ulai Inducing yiews				-	
10 egments of which 9 have Scenic ORVs Death Hollow Creek is a small creek that runs down a broad canyon in the Box-Death Hollow Wilderness know as "Death Hollow Creek is a small creek that runs down a broad canyon in the Box-Death Hollow Wilderness know as "Death Hollow Creek is a small creek that runs down a broad canyon in the Box-Death Hollow Wilderness know as "Death Hollow Creek is a small creek that is surrounded by thousand foot cilfs. The upper reache of the river typically is ephemeral with flows typically occurring December through May, and following localized late summer thunderstorms. The lower reaches of the river flow through the Escalante Monocline and into Navajo Sandstone where the canyon narrows into a lot canyon and slickrock pockets catch an bled water year-round. East Fork Boulder Creek 3 Wild No 5 This segment is located at the base of the ledge dominated face of the Aquarius Plateau known as the Boulder Top. The upper reaches of the creek are dominated by wet marshy meadows speckled with small beaver ponds, highlighted with a ban despen trees. The lower reaches of ne creek are located in a mixed confire froset that boasts large Engelmann spruce and Douglas-fir trees. The presence of mule deer, black bear, and large herds of elk enhance the corridor's scenic qualities. Mamie Creek 2 Wild Wilderness 3, 5, 7 Mamie Creek provides unique scenic views as it carves through the Navajo Sandstone. A geological mixture of shapes, textures, and colors that are complimented by waterfalls and scenic pools creates the unique scenic value. North Fork Virgin River begins at Cascade Falls, a spring that is fed by Navajo Lake	provide seasonal variation in color during late fall months that parallel both sides of the river and tributary. The corr backcountry, including cirques, lakes, and small streams	s. There is ridor offers along the	exceptional contrast in panoramic vistas of the corridor length.	vegetative cover wit	h the high ridges
Death Hollow Creek is a small creek that runs down a broad caryon in the Box-Death Hollow Wilderness know as "Death Hollow Creek are located in open ponderosa pine stand with a Manzanita underston that is surrounded by thousand foot clifts. The upper reach of the river typically is ephemeral with flows typically occurring December through May, and following localized late summer thunderstorms. The lower reaches of the river flow through the Escalante Monocline and into Navajo Sandstone where the canyon narrows into a slot canyon and slickrock pockets catch ar hold water year-round. East Fork Boulder Creek are dominated by wet marshy meadows speckled with small beaver ponds. hiphlighted with a ban of aspen tries is located at the base of the ledge dominated face of the Aquarius Plateau known as the Bouler Top. The upper raches of the creek are dominated by wet marshy meadows speckled with small beaver ponds. hiphlighted with a ban of aspen trees. The presence of mule deer, black bear, and large herds of elk enhance the corridor's scenic qualities. Mamie Creek provides unique scenic views as it carves through the Navajo Sandstone. A geological mixture of shapes, textures, and colors that are complimented by waterfals and scenic pools creates the unique scenic value. North Fork Virgin River begins at Cascade Falls, a spring that is fed by Navajo Lake through underground lava tubes and lines of Zondor supports and diverse riparian plant community. Near Cascade Falls the watershed supports an abundance of bristlecone pine trees. The upper reaches of the water shape pool system that carves its way through the Escalante Moncelline and into Navajo Sandstone. The upper reaches of the creek are particularly scenic with segning from 800 to 1,200 fee that and scence pools and are compared to the creek's edge within the seq texture and singe point mough the sequing and scence pools and examper solution than a the sequence and ponderosa pine trees. The lower reaches of the creek are particularly scenic with seep clifts rangi					
Hollow ² . The upper headwaters of Death Hollow Creek are located in open ponderosa pine stand with a Marzanita understout it is surrounded by thousand foot clifts. The upper reach of the river typically is ephemeral with flows typically occurring December through May, and following localized late summer thunderstorms. The lower reaches of the river flow through the location on a slot canyon and slickrock pockets catch an hold water year-round. East Fork Boulder Creek 3 Wild No 5 This segment is located at the base of the ledge dominated face of the Aquarius Plateau known as the Boulder Top. The upper reaches of the creek are dominated by wet marshy meadows speckled with small beaver ponds, highlighted with a ban of aspen trees. The lower reaches of the creek are dominated a confer forest that boasts large Engelmann spruce and Douglas-fir trees. The presence of mule deer, black bear, and large herds of elk enhance the corridor's scenic qualities. Mamie Creek provides unique scenic views as it carves through the Navajo Sandstone. A geological mixture of shapes, textures, and colors that are complimented by waterfalls and scenic pools creates the unique scenic value. North Fork Virgin River 1 Scenic No 3, 5, 6, 7 The North Fork of the Virgin River begins at Cascade Falls, a spring that is fed by Navajo Lake through underground lava tubes and limestone solution channel. The river flows down the south face of the Markagunt Plateau through high elevation in Utal including views of Zion National Park. The upper portions of the watershed are located amixet of stream erosion in Utal including views of Zion National Park. The upper portions of the watershed are located am	Death Hollow Creek				
This segment is located at the base of the ledge dominated face of the Aquarius Plateau known as the Boulder Top. The upper reaches of the creek are dominated by wet marshy meadows speckled with small beaver ponds, highlighted with a ban of aspen trees. The presence of mule deer, black bear, and large herds of elk enhance the corridor's scenic qualities. Mamie Creek 2 Wild Wild Wilderness 3, 5, 7 Mamie Creek provides unique scenic views as it carves through the Navajo Sandstone. A geological mixture of shapes, textures, and colors that are complimented by waterfalls and scenic pools creates the unique scenic value. No 3, 5, 6, 7 North Fork Virgin River 1 Scenic No 3, 5, 6, 7 The North Fork Virgin River 1 Scenic No 3, 5, 6, 7 The North Fork of the Virgin River sediment deposits, with extensive viewsheds and examples of stream erosion in Utal inducting views of Zion National Park. The upper portions of the watershed are located amidst the pink cliffs of the Virgin River rim. The stream corridor supports a diverse riparian plant community. Near Cascade Falls the watershed supports an abundance of bristlecone pine trees. Pine Creek 8 Wild Wild mone Singing from 800 to 1,200 feet tall that descend to the creek's edge which is vegetated with large spruce and ponderosa pine trees. The lower reaches transition into sandy benches thick with willows and ponderosa pines, but maintain the spectacular cliff walls. Cottonwood Canzyon – (Located on Dixie NF, but 6 Wild No <td< td=""><td>Hollow". The upper headwaters of Death Hollow Creek a that is surrounded by thousand foot cliffs. The upper rea December through May, and following localized late sum</td><td>are located ich of the ri imer thunde</td><td>in open ponderosa pir ver typically is epheme erstorms. The lower re</td><td>ne stand with a Manz eral with flows typical eaches of the river flo</td><td>anita understory ly occurring w through the</td></td<>	Hollow". The upper headwaters of Death Hollow Creek a that is surrounded by thousand foot cliffs. The upper rea December through May, and following localized late sum	are located ich of the ri imer thunde	in open ponderosa pir ver typically is epheme erstorms. The lower re	ne stand with a Manz eral with flows typical eaches of the river flo	anita understory ly occurring w through the
upper reaches of the creek are dominated by wet marshy meadows speckled with small beaver ponds, highlighted with a ban of aspen trees. The lower reaches of the creek are located in a mixed conifer forest that boasts large Engelmann spruce and Douglas-fit trees. The presence of mule deer, black bear, and large herds of elk enhance the corridor's scenic qualities. Mamie Creek 2 Wild Wilderness 3, 5, 7 Mamie Creek 2 Wild Wilderness 3, 5, 6, 7 Marie Creek not colors that are complimented by waterfalls and scenic pools creates the unique scenic value. North Fork Virgin River 1 Scenic No 3, 5, 6, 7 The North Fork of the Virgin River 1 Scenic No 3, 5, 6, 7 The North Fork of the Virgin River begins at Cascade Falls, a spring that is fed by Navajo Lake through underground lava tubes and limestone solution channel. The river flows down the south face of the Markagunt Plateau through high elevation landscapes of Jurassic and Cretaceous sediment deposits, with extensive viewsheds and examples of stream erosion in Utal including views of Zion National Park. The upper protinos of the watershed are located amidst the pink cliffs of the Virgin Rivrim. The stream corridor supports a diverse riparian plant community. Near Cascade Falls the watershed supports an abundance of bristlecone pine trees. Pine Creek 8 Wild Wilderness 3, 5, 7 This small, fast running creek is predominantly a step-pool system that carves its way through the Escalante Monocline and tho Na vaig Sandstone. The upper r	East Fork Boulder Creek	3	Wild	No	5
Mamie Creek 2 Wild Wilderness 3, 5, 7 Mamie Creek provides unique scenic views as it carves through the Navajo Sandstone. A geological mixture of shapes, textures, and colors that are complimented by waterfalls and scenic pools creates the unique scenic value. North Fork Virgin River 1 Scenic No 3, 5, 6, 7 The North Fork of the Virgin River begins at Cascade Falls, a spring that is fed by Navajo Lake through underground lava tubes and limestone solution channel. The river flows down the south face of the Markagunt Plateau through high elevation landscapes of Jurassic and Cretaceous sediment deposits, with extensive viewsheds and examples of stream erosion in Utal including views of Zion National Park. The upper portions of the watershed are located amidst the pink cliffs of the Virgin Rivin. The stream corridor supports a diverse riparian plant community. Near Cascade Falls the watershed supports an abundance of bristlecone pine trees. Pine Creek 8 Wild Wilderness 3, 5, 7 This small, fast running creek is predominantly a step-pool system that carves its way through the Escalante Monocline and into Navajo Sandstone. The upper reaches of the creek are particularly scenic with step cliffs ranging from 800 to 1,200 feet tall that descend to the creek's edge which is vegetated with large spruce and ponderosa pines. Lut maintain the spectacular cliff walls. Cottonwood Canyon – (Located on Dixie NF, but 6 Wild No * In common with other segments in this landscape, the area offers dramatic contrasts of color, texture, an	upper reaches of the creek are dominated by wet marshy of aspen trees. The lower reaches of the creek are locate	y meadows ed in a mixe	s speckled with small b ed conifer forest that be	eaver ponds, highligh basts large Engelma	nted with a band nn spruce and
Mamie Creek provides unique scenic views as it carves through the Navajo Sandstone. A geological mixture of shapes, textures, and colors that are complimented by waterfalls and scenic pools creates the unique scenic value. North Fork Virgin River 1 Scenic No 3, 5, 6, 7 The North Fork of the Virgin River begins at Cascade Falls, a spring that is fed by Navajo Lake through underground lava tubes and limestone solution channel. The river flows down the south face of the Markagunt Plateau through high elevation landscapes of Jurassic and Cretaceous sediment deposits, with extensive viewsheds and examples of stream erosion in Utai including views of Zion National Park. The upper portions of the watershed are located amidist the pink cliffs of the Virgin River including views of Zion National Park. The upper portions of the watershed are located amidist the pink cliffs of the Virgin River including views of Zion National Park. The upper portions of the watershed are located amidist the pink cliffs or the virgin River including views of Zion National Park. The upper portions of the watershed supports an abundance of bristlecone pine trees. Pine Creek 8 Wild Wilderness 3, 5, 7 This small, fast running creek is predominantly a step-pool system that carves its way through the Escalante Monocline and into Navajo Sandstone. The upper reaches of the creek are particularly scenic with steep cliffs ranging from 800 to 1,200 fee tall that descend to the creek's edge which is vegetated with large spruce and ponderosa pine trees. The lower reaches transition into sandy benches thick with willows and ponderosa pines, but maintain the spectacular cliff walls. Cottonwood Canyon – (Located on Dixie NF, but		2			
textures, and colors that are complimented by waterfalls and scenic pools creates the unique scenic value. North Fork Virgin River 1 Scenic No 3, 5, 6, 7 The North Fork Virgin River begins at Cascade Falls, a spring that is fed by Navajo Lake through underground lava tubes and limestone solution channel. The river flows down the south face of the Markagunt Plateau through high elevation landscapes of Jurassic and Cretaceous sediment deposits, with extensive viewsheds and examples of stream erosion in Utar including views of Zion National Park. The upper portions of the watershed are located amidst the pink cliffs of the Virgin River including views of Zion National Park. The upper portions of the watershed are located amidst the pink cliffs of the Virgin River including views of Zion National Park. The upper portions of the watershed are located amidst the pink cliffs of the Virgin River including views of Zion National Park. The upper reaches of the creek are particularly scenic with steep cliffs ranging from 800 to 1,200 fee tall that descend to the creek's edge which is vegetated with large spruce and ponderosa pine trees. The lower reaches transition into sandy benches thick with willows and ponderosa pines, but maintain the spectacular cliff walls. Cottonwood Canyon – (Located on Dixie NF, but 6 Wild No * Administered by Fishlake NF) 2 Wild No 5 The area offers dramatic contrasts found on the lower stretches. Slickrock Canyon – (Located on Dixie NF, but 2 Wild No 5 StrepCreek 9 1 2 Wil	Mamie Creek provides unique scenic views as it carves t	through the	Navajo Sandstone. A	geological mixture o	, ,
The North Fork of the Virgin River begins at Cascade Falls, a spring that is fed by Navajo Lake through underground lava tubes and limestone solution channel. The river flows down the south face of the Markagunt Plateau through high elevation landscapes of Jurassic and Cretaceous sediment deposits, with extensive viewsheds and examples of stream erosion in Utal including views of Zion National Park. The upper portions of the watershed are located amidst the pink cliffs of the Virgin Riverim. The stream corridor supports a diverse riparian plant community. Near Cascade Falls the watershed supports an abundance of bristlecone pine trees. Pine Creek 8 Wild Wilderness 3, 5, 7 This small, fast running creek is predominantly a step-pool system that carves its way through the Escalante Monocline and into Navajo Sandstone. The upper reaches of the creek are particularly scenic with steep cliffs ranging from 800 to 1,200 feet tall that descend to the creek's edge which is vegletated with large spruce and ponderosa pine trees. The lower reaches transition into sandy benches thick with willows and ponderosa pines, but maintain the spectacular cliff walls. Cotonwood Canyon – (Located on Dixie NF, but defined by Fishlake NF) 6 Wild No * In common with other segments in this landscape, the area offers dramatic contrasts found on the lower stretches. Sickrock Canyon – (Located on Dixie NF, but 2 Wild No 5 Sickrock Canyon – (Located on Dixie NF, but 2 2 Wild No 5 The area offers dramatic contrasts of color, texture, and slope which are a significant visual feat					
tubes and limestone solution channel. The river flows down the south face of the Markagunt Plateau through high elevation landscapes of Jurassic and Cretaceous sediment deposits, with extensive viewsheds and examples of stream errosion in Utal including views of Zion National Park. The upper portions of the watershed are located amidst the pink cliffs of the Virgin River rim. The stream corridor supports a diverse riparian plant community. Near Cascade Falls the watershed supports an abundance of bristlecone pine trees. Pine Creek 8 Wild Wilderness 3, 5, 7 This small, fast running creek is predominantly a step-pool system that carves its way through the Escalante Monocline and into Navajo Sandstone. The upper reaches of the creek are particularly scenic with steep cliffs ranging from 800 to 1,200 fee tall that descend to the creek's edge which is vegetated with large spruce and ponderosa pine trees. The lower reaches transition into sandy benches thick with willows and ponderosa pines, but maintain the spectacular cliff walls. Cotonwood Canyon – (Located on Dixie NF, but 6 Wild No * In common with other segments in this landscape, the area offers dramatic contrasts of color, texture, and slope which are unique to southerm Utah redrock country. As the segment leaves the GSENM and extends into the Fishlake National Forest i become broader and loses some of the narrowness and dramatic contrasts of color, texture, and slope which are unique to southerm Utah redrock cont, texture, and slope common to other similar drainages in the surrounding landscape. This short segment (1.6 milles) of riparian corridor on the Fishlake National Fore	North Fork Virgin River	1	Scenic	No	3567
This small, fast running creek is predominantly a step-pool system that carves its way through the Escalante Monocline and into Navajo Sandstone. The upper reaches of the creek are particularly scenic with steep cliffs ranging from 800 to 1,200 feet tall that descend to the creek's edge which is vegetated with large spruce and ponderosa pine trees. The lower reaches transition into sandy benches thick with willows and ponderosa pines, but maintain the spectacular cliff walls. Cottonwood Canyon – (Located on Dixie NF, but administered by Fishlake NF) 6 Wild No * In common with other segments in this landscape, the area offers dramatic contrasts of color, texture, and slope which are unique to southern Utah redrock country. As the segment leaves the GSENM and extends into the Fishlake National Forest is become broader and loses some of the narrowness and dramatic contrasts found on the lower stretches. Slickrock Canyon – (Located on Dixie NF, but administered by Fishlake NF) 2 Wild No 5 The area offers dramatic contrasts of color, texture, and slope common to other similar drainages in the surrounding landscape. This short segment (1.6 miles) of riparian corridor on the Fishlake National Forest parallels Cottonwood Canyon, yet is broader and more intermittent. The east facing escarpment of the mesa to the west, which the Long Neck Trail (nonmotorized) traverses towards the north, is a significant visual feature as seen from this limited segment. The scenic value of the area is less than that found lower in the drainage on the GSENM. Steep Creek (4 miles in Alt. 3) – (Located on Dixie NF, but administered by Fishlake NF) 7 Wild No 3, 5	The North Fork of the Virgin River begins at Cascade Fa				round lava
into Navajo Sandstone. The upper reaches of the creek are particularly scenic with steep cliffs ranging from 800 to 1,200 feet tall that descend to the creek's edge which is vegetated with large spruce and ponderosa pine trees. The lower reaches transition into sandy benches thick with willows and ponderosa pines, but maintain the spectacular cliff walls. Cottonwood Canyon – (Located on Dixie NF, but 6 Wild No * In common with other segments in this landscape, the area offers dramatic contrasts of color, texture, and slope which are unique to southern Utah redrock country. As the segment leaves the GSENM and extends into the Fishlake National Forest is become broader and loses some of the narrowness and dramatic contrasts found on the lower stretches. Slickrock Canyon – (Located on Dixie NF, but dadiministered by Fishlake NF) 2 Wild No 5 The area offers dramatic contrasts of color, texture, and slope common to other similar drainages in the surrounding landscape. This short segment (1.6 miles) of riparian corridor on the Fishlake National Forest parallels Cottonwood Canyon, yet is broader and more intermittent. The east facing escarpment of the mesa to the west, which the Long Neck Trail (nonmotorized) traverses towards the north, is a significant visual feature as seen from this limited segment. The scenic value of the area is less than that found lower in the drainage on the GSENM. Steep Creek (4 miles in Alt. 3) – (Located on Dixie NF, but administered by Fishlake NF) 7 Wild No 3, 5 The area offers dramatic contrasts of color, texture, and slope as is common to other segments of this and other similar	The North Fork of the Virgin River begins at Cascade Fa tubes and limestone solution channel. The river flows do landscapes of Jurassic and Cretaceous sediment deposi including views of Zion National Park. The upper portion rim. The stream corridor supports a diverse riparian plar	own the sou its, with ext is of the wa	uth face of the Markagu ensive viewsheds and atershed are located ar	unt Plateau through h examples of stream nidst the pink cliffs of	round lava high elevation erosion in Utah f the Virgin Rive
administered by Fishlake NF) 0 Wild No In common with other segments in this landscape, the area offers dramatic contrasts of color, texture, and slope which are unique to southern Utah redrock country. As the segment leaves the GSENM and extends into the Fishlake National Forest is become broader and loses some of the narrowness and dramatic contrasts found on the lower stretches. Slickrock Canyon – (Located on Dixie NF, but administered by Fishlake NF) 2 Wild No 5 The area offers dramatic contrasts of color, texture, and slope common to other similar drainages in the surrounding landscape. This short segment (1.6 miles) of riparian corridor on the Fishlake National Forest parallels Cottonwood Canyon, yet is broader and more intermittent. The east facing escarpment of the mesa to the west, which the Long Neck Trail (non-motorized) traverses towards the north, is a significant visual feature as seen from this limited segment. The scenic value of the area is less than that found lower in the drainage on the GSENM. Steep Creek (4 miles in Alt. 3) – (Located on Dixie NF, but administered by Fishlake NF) 7 Wild No 3, 5 The area offers dramatic contrasts of color, texture, and slope as is common to other segments of this and other similar drainages which have carved the associated landscape. This segment of riparian corridor extends over 7 miles into the Fishlake NF) 3, 5 The area offers dramatic contrasts of color, texture, and slope as is common to other segments of this and other similar drainages which have carved the associated landscape. This segment of riparian corridor extends over 7 miles into the Fi	The North Fork of the Virgin River begins at Cascade Fa tubes and limestone solution channel. The river flows do landscapes of Jurassic and Cretaceous sediment deposi including views of Zion National Park. The upper portion rim. The stream corridor supports a diverse riparian plan abundance of bristlecone pine trees.	own the sou its, with ext is of the wa nt communi 8	uth face of the Markagu ensive viewsheds and tershed are located ar ty. Near Cascade Fall Wild	unt Plateau through h examples of stream nidst the pink cliffs of s the watershed sup Wilderness	round lava high elevation erosion in Utah f the Virgin Rive ports an 3, 5, 7
unique to southern Utah redrock country. As the segment leaves the GSENM and extends into the Fishlake National Forest is become broader and loses some of the narrowness and dramatic contrasts found on the lower stretches. Slickrock Canyon – (Located on Dixie NF, but administered by Fishlake NF) 2 Wild No 5 The area offers dramatic contrasts of color, texture, and slope common to other similar drainages in the surrounding landscape. This short segment (1.6 miles) of riparian corridor on the Fishlake National Forest parallels Cottonwood Canyon, yet is broader and more intermittent. The east facing escarpment of the mesa to the west, which the Long Neck Trail (non-motorized) traverses towards the north, is a significant visual feature as seen from this limited segment. The scenic value of the area is less than that found lower in the drainage on the GSENM. Steep Creek (4 miles in Alt. 3) – (Located on Dixie NF, but administered by Fishlake NF) 7 Wild No 3, 5 The area offers dramatic contrasts of color, texture, and slope as is common to other segments of this and other similar drainages which have carved the associated landscape. This segment of riparian corridor extends over 7 miles into the Fishlake National Forest. The area in general as associated with the Monument is regionally, nationally, and even internationally recognized as an important scenic attraction. 3, 5	The North Fork of the Virgin River begins at Cascade Fa tubes and limestone solution channel. The river flows do landscapes of Jurassic and Cretaceous sediment deposi including views of Zion National Park. The upper portion rim. The stream corridor supports a diverse riparian plan abundance of bristlecone pine trees. Pine Creek This small, fast running creek is predominantly a step-po into Navajo Sandstone. The upper reaches of the creek tall that descend to the creek's edge which is vegetated v transition into sandy benches thick with willows and ponc	wh the sources with extension of the ward of the system that are particule with large signal of the source of the	uth face of the Markagu ensive viewsheds and atershed are located ar ity. Near Cascade Fall Wild that carves its way thro larly scenic with steep spruce and ponderosa	unt Plateau through F examples of stream nidst the pink cliffs of s the watershed sup Wilderness ugh the Escalante M cliffs ranging from 80 pine trees. The lowe	round lava high elevation erosion in Utah f the Virgin Rive ports an 3, 5, 7 lonocline and 00 to 1,200 feet
administered by Fishlake NF) 2 Wild No 5 The area offers dramatic contrasts of color, texture, and slope common to other similar drainages in the surrounding landscape. This short segment (1.6 miles) of riparian corridor on the Fishlake National Forest parallels Cottonwood Canyon, yet is broader and more intermittent. The east facing escarpment of the mesa to the west, which the Long Neck Trail (non-motorized) traverses towards the north, is a significant visual feature as seen from this limited segment. The scenic value of the area is less than that found lower in the drainage on the GSENM. Steep Creek (4 miles in Alt. 3) – (Located on Dixie NF, but administered by Fishlake NF) 7 Wild No 3, 5 The area offers dramatic contrasts of color, texture, and slope as is common to other segments of this and other similar drainages which have carved the associated landscape. This segment of riparian corridor extends over 7 miles into the Fishlake National Forest. The area in general as associated with the Monument is regionally, nationally, and even internationally recognized as an important scenic attraction. 3, 5	The North Fork of the Virgin River begins at Cascade Fa tubes and limestone solution channel. The river flows do landscapes of Jurassic and Cretaceous sediment deposi including views of Zion National Park. The upper portion rim. The stream corridor supports a diverse riparian plar abundance of bristlecone pine trees. Pine Creek This small, fast running creek is predominantly a step-po into Navajo Sandstone. The upper reaches of the creek tall that descend to the creek's edge which is vegetated v transition into sandy benches thick with willows and ponc Cottonwood Canyon – (Located on Dixie NF, but	wh the sources with ext sof the ward of th	uth face of the Markagu ensive viewsheds and atershed are located ar ity. Near Cascade Fall Wild that carves its way thro larly scenic with steep spruce and ponderosa es, but maintain the spe	unt Plateau through h examples of stream nidst the pink cliffs of s the watershed sup Wilderness ugh the Escalante M cliffs ranging from 80 pine trees. The lowe ectacular cliff walls.	round lava high elevation erosion in Utah f the Virgin Rive ports an 3, 5, 7 lonocline and 00 to 1,200 feet
andscape. This short segment (1.6 miles) of riparian corridor on the Fishlake National Forest parallels Cottonwood Canyon, yet is broader and more intermittent. The east facing escarpment of the mesa to the west, which the Long Neck Trail (non-motorized) traverses towards the north, is a significant visual feature as seen from this limited segment. The scenic value of the area is less than that found lower in the drainage on the GSENM. Steep Creek (4 miles in Alt. 3) – (Located on Dixie NF, but administered by Fishlake NF) 7 Wild No 3, 5 The area offers dramatic contrasts of color, texture, and slope as is common to other segments of this and other similar drainages which have carved the associated landscape. This segment of riparian corridor extends over 7 miles into the Fishlake National Forest. The area in general as associated with the Monument is regionally, nationally, and even internationally recognized as an important scenic attraction. 3 5	The North Fork of the Virgin River begins at Cascade Fa tubes and limestone solution channel. The river flows do andscapes of Jurassic and Cretaceous sediment deposi including views of Zion National Park. The upper portion rim. The stream corridor supports a diverse riparian plan abundance of bristlecone pine trees. Pine Creek This small, fast running creek is predominantly a step-po into Navajo Sandstone. The upper reaches of the creek tall that descend to the creek's edge which is vegetated w transition into sandy benches thick with willows and ponc Cottonwood Canyon – (Located on Dixie NF, but administered by Fishlake NF) In common with other segments in this landscape, the ar unique to southern Utah redrock country. As the segment become broader and loses some of the narrowness and	wh the souths, with ext is of the ward community of system to are particular with large so derosa pine 6 rea offers dont leaves the south of the sou	uth face of the Markagu ensive viewsheds and atershed are located ar ity. Near Cascade Fall Wild that carves its way thro larly scenic with steep spruce and ponderosa es, but maintain the spe Wild ramatic contrasts of co ne GSENM and extend	Unt Plateau through Plateau through Plateau through Plateau through Plateau through Plateau the pink cliffs of s the watershed support wilderness ugh the Escalante M cliffs ranging from 80 pine trees. The lowe ectacular cliff walls. No solor, texture, and slop s into the Fishlake N	round lava nigh elevation erosion in Utah f the Virgin Rive ports an 3, 5, 7 lonocline and 00 to 1,200 feet er reaches * e which are
Steep Creek (4 miles in Alt. 3) – (Located on Dixie NF, but administered by Fishlake NF)7WildNo3, 5The area offers dramatic contrasts of color, texture, and slope as is common to other segments of this and other similar drainages which have carved the associated landscape. This segment of riparian corridor extends over 7 miles into the Fishlake National Forest. The area in general as associated with the Monument is regionally, nationally, and even internationally recognized as an important scenic attraction.No3, 5	The North Fork of the Virgin River begins at Cascade Fa tubes and limestone solution channel. The river flows do landscapes of Jurassic and Cretaceous sediment deposi including views of Zion National Park. The upper portion rim. The stream corridor supports a diverse riparian plan abundance of bristlecone pine trees. Pine Creek This small, fast running creek is predominantly a step-po into Navajo Sandstone. The upper reaches of the creek tall that descend to the creek's edge which is vegetated v transition into sandy benches thick with willows and ponce Cottonwood Canyon – (Located on Dixie NF, but administered by Fishlake NF) In common with other segments in this landscape, the ar unique to southern Utah redrock country. As the segment become broader and loses some of the narrowness and Slickrock Canyon – (Located on Dixie NF, but	wh the sources with ext sof the ward communities of the ward to communitie the ward of the ward to communities and the ward to community of the wa	uth face of the Markagu ensive viewsheds and atershed are located ar ity. Near Cascade Fall Wild that carves its way thro larly scenic with steep spruce and ponderosa es, but maintain the spe Wild ramatic contrasts of co ne GSENM and extend ontrasts found on the la	Int Plateau through F examples of stream nidst the pink cliffs of s the watershed supp Wilderness ugh the Escalante M cliffs ranging from 80 pine trees. The lowe ectacular cliff walls. No No Nor, texture, and slop s into the Fishlake N ower stretches.	round lava high elevation erosion in Utah f the Virgin Rive ports an 3, 5, 7 lonocline and 00 to 1,200 feet er reaches * we which are ational Forest it
The area offers dramatic contrasts of color, texture, and slope as is common to other segments of this and other similar drainages which have carved the associated landscape. This segment of riparian corridor extends over 7 miles into the Fishlake National Forest. The area in general as associated with the Monument is regionally, nationally, and even internationally recognized as an important scenic attraction. The Gulch – (Located on Dixie NF, but administered 2 Recreational No. 3.5	The North Fork of the Virgin River begins at Cascade Fa tubes and limestone solution channel. The river flows do landscapes of Jurassic and Cretaceous sediment deposi including views of Zion National Park. The upper portion rim. The stream corridor supports a diverse riparian plan abundance of bristlecone pine trees. Pine Creek This small, fast running creek is predominantly a step-po into Navajo Sandstone. The upper reaches of the creek tall that descend to the creek's edge which is vegetated v transition into sandy benches thick with willows and ponc Cottonwood Canyon – (Located on Dixie NF, but administered by Fishlake NF) In common with other segments in this landscape, the ar unique to southern Utah redrock country. As the segmer become broader and loses some of the narrowness and Slickrock Canyon – (Located on Dixie NF, but administered by Fishlake NF) The area offers dramatic contrasts of color, texture, and s landscape. This short segment (1.6 miles) of riparian con yet is broader and more intermittent. The east facing eso motorized) traverses towards the north, is a significant vi	win the solutis, with ext is of the way ol system to are particular with large solution is derosa pine 6 rea offers do not leaves the dramatic comparison 2 slope commercial on the carpment of sual feature	with face of the Markagurensive viewsheds and thershed are located and thershed are located are try. Near Cascade Fall Wild Wild what carves its way through the sequence and ponderosa ase, but maintain the spectrum of the GSENM and extend ontrasts found on the low Wild maintain contrasts of contrasts found on the low Wild mon to other similar dra e Fishlake National Foor for the mesa to the west e as seen from this lim	A Plateau through Plateau through Plateau through Plateau through Plateau through Plateau the pink cliffs of s the watershed supplements of stream and states with the Escalante M cliffs ranging from 80 pine trees. The lower ectacular cliff walls. No solor, texture, and slop s into the Fishlake N power stretches. No ainages in the surrou rest parallels Cottom, which the Long Ned	round lava high elevation erosion in Utah f the Virgin Rive ports an 3, 5, 7 lonocline and 00 to 1,200 feet er reaches * e which are ational Forest it 5 nding wood Canyon, ck Trail (non-
	The North Fork of the Virgin River begins at Cascade Fa tubes and limestone solution channel. The river flows do landscapes of Jurassic and Cretaceous sediment deposi including views of Zion National Park. The upper portion rim. The stream corridor supports a diverse riparian plan abundance of bristlecone pine trees. Pine Creek This small, fast running creek is predominantly a step-po into Navajo Sandstone. The upper reaches of the creek tall that descend to the creek's edge which is vegetated v transition into sandy benches thick with willows and pone Cottonwood Canyon – (Located on Dixie NF, but administered by Fishlake NF) In common with other segments in this landscape, the ar unique to southern Utah redrock country. As the segment become broader and loses some of the narrowness and Slickrock Canyon – (Located on Dixie NF, but administered by Fishlake NF) The area offers dramatic contrasts of color, texture, and si andscape. This short segment (1.6 miles) of riparian con- yet is broader and more intermittent. The east facing eso motorized) traverses towards the north, is a significant vi the area is less than that found lower in the drainage on the Steep Creek (4 miles in Alt. 3) – (Located on Dixie NF,	win the souths, with ext is of the way is of the way is of the way is of the way of system the are particular are particular is of system the are particular are particular is of system the are particular	uth face of the Markagu ensive viewsheds and atershed are located ar ity. Near Cascade Fall Wild that carves its way thro larly scenic with steep spruce and ponderosa es, but maintain the spe Wild ramatic contrasts of cc te GSENM and extend ontrasts found on the le Wild mon to other similar dra e Fishlake National Fo of the mesa to the west e as seen from this lim M.	Int Plateau through F examples of stream nidst the pink cliffs of s the watershed sup Wilderness ugh the Escalante M cliffs ranging from 80 pine trees. The lowe ectacular cliff walls. No lor, texture, and slop s into the Fishlake N ower stretches. No ainages in the surrou rest parallels Cottom, which the Long Nec ited segment. The sc	round lava high elevation erosion in Utah f the Virgin Rive ports an 3, 5, 7 lonocline and 00 to 1,200 feet er reaches * be which are ational Forest it 5 nding wood Canyon, ck Trail (non- cenic value of
	The North Fork of the Virgin River begins at Cascade Fa tubes and limestone solution channel. The river flows do landscapes of Jurassic and Cretaceous sediment deposi including views of Zion National Park. The upper portion rim. The stream corridor supports a diverse riparian plan abundance of bristlecone pine trees. Pine Creek This small, fast running creek is predominantly a step-po into Navajo Sandstone. The upper reaches of the creek tall that descend to the creek's edge which is vegetated v transition into sandy benches thick with willows and ponce Cottonwood Canyon – (Located on Dixie NF, but administered by Fishlake NF) In common with other segments in this landscape, the ar unique to southern Utah redrock country. As the segment become broader and loses some of the narrowness and Slickrock Canyon – (Located on Dixie NF, but administered by Fishlake NF) The area offers dramatic contrasts of color, texture, and s landscape. This short segment (1.6 miles) of riparian con- yet is broader and more intermittent. The east facing esc motorized) traverses towards the north, is a significant vi the area is less than that found lower in the drainage on the Steep Creek (4 miles in Alt. 3) – (Located on Dixie NF, but administered by Fishlake NF) The area offers dramatic contrasts of color, texture, and s landscape. This hort segment (1.6 miles) of riparian con- yet is broader and more intermittent. The east facing esc motorized) traverses towards the north, is a significant vi the area is less than that found lower in the drainage on the Steep Creek (4 miles in Alt. 3) – (Located on Dixie NF, but administered by Fishlake NF) The area offers dramatic contrasts of color, texture, and s drainages which have carved the associated landscape. Fishlake National Forest. The area in general as associated the area in general as associated landscape.	win the soutes, with ext is of the wart communities of system to are particular with large signatures and the system to are particular with large signatures and the system to are a similar to a sual feature the GSENN This segment of the system to a sual feature the system to a similar the system to a sual feature the system to a substant to a subs	with face of the Markagurensive viewsheds and atershed are located ar ity. Near Cascade Fall Wild wild wild wild wild wild wild wild ramatic contrasts of ccone GSENM and extend ontrasts found on the low wild mon to other similar drate as seen from this lim M. Wild wild common to other similar drate as seen from this lim M. Wild	unt Plateau through F examples of stream nidst the pink cliffs of s the watershed supple Wilderness ugh the Escalante M cliffs ranging from 80 pine trees. The lowe ectacular cliff walls. No shower stretches. No ainages in the surrou rest parallels Cottom which the Long Nec ited segment. The so No nents of this and other restends over 7 mile	round lava high elevation erosion in Utah f the Virgin Rive ports an 3, 5, 7 lonocline and 00 to 1,200 feet er reaches * ve which are ational Forest it 5 nding wood Canyon, ck Trail (non- cenic value of 3, 5 er similar s into the

			Other	Found Suitable in				
Eligible Segment	Miles	Classification	Designations	Alternatives				
contrasts of color, texture, and slope. This relatively short segment (2.1 miles) of riparian corridor from the confluence with Stair Canyon to the Forest boundary down stream is paralleled by Forest roads (#147 and #023) for its entire length. Associated human related activity is apparent. The gulch is nearly a mile wide at the Forest boundary with few features that compare with other segments down stream on the GSENM lands.								
Fishlake National Forest 5 segments of which 0 have Scenic ORVs								
		onal Forest nave Scenic ORVs						
Hammond Canyon	10	Scenic	No	3, 6				
Hammond Canyon possesses an excellent combination of vegetative and geologic contrasts. Ponderosa pine and Douglas-fir that are well developed in the upper reaches contrast with the white cliffs. This massive Wingate sandstone uniquely contrasts with ponderosa pine. Exposed brownish red Moenkopi Formation sits atop the white Cedar Mesa Sandstone providing an additional color contrast. Geologic features are abundant including cliffs with more than 1,000 feet of relief and many free standing pinnacles.								
Huntington Creek	19	Recreational	No	4, 6				
The canyon area is narrow, with a willow/riparian bottom diversity in vegetation and geology. The canyon areas an geology, aspen and mountain brush on south facing slop crystal clear streams, and rock outcrops and ledges all pr	d side car es, conifer	yons are capped with s cover on north facing s	andstone formations	s. The colorful				
Lower Left Fork of Huntington Creek	5	Scenic	No	4, 6				
The colorful geology and aspen, mountain brush, conifers environment. The north facing slopes are covered with a splashes of conifer and aspen, but mostly mountain brush	combinatio	on of conifer and aspen						
Mill Creek Gorge	3	Wild	RNA	5				
Riparian vegetation covers the stream banks. Rock outcr	ops and le	dges add variety and a	rugged beauty to thi	is canyon.				
Roc Creek	9	Wild	No	3, 5				
Sinbad Ridge forms the north wall of the 1,500-foot gorge frame the brilliant red walls of the canyon. A pinyon-junip have created ledges, benches and spire-like sandstone c	er forest co	overs the mesa above t	he canyon. Faulting	and erosion				
Uinta	National	Forest						
4 segments of	which 2 h	ave Scenic ORVs						
North Fork, Provo River	1	Wild (9 mi.); Recreational (4 mi.)	Wilderness	3, 6				
The stream and features in the entire viewshed contribute significantly to the overall scenic quality of the segment. The stream is steep, traversing from its alpine headwaters on Mt. Timpanogos through the forest below. There is a wide variety of vegetation in the corridor and along the stream including alpine grasses, forbs and wildflowers in the upper reaches; to riparian cottonwood, oak/maple, Douglas-fir, spruce-fir, and aspen forests with diverse grass, forb and wildflower understories at the lower reaches. Similar vegetation communities and diversity can be found both within the corridor and on other mountain slopes adjoining the corridor and in the vicinity. In the fall, this diversity of vegetation communities is especially attractive with its mosaic of yellow, orange, red, browns and greens. This fall color attracts thousands of viewers to the Aspen Grove (Mt. Timpanogos) National Recreation Trail and American Fork Scenic Byway which cross through the corridor. Mt. Timpanogos is also widely known for its wild flowers. Each summer thousands of visitors traverse the Mt. Timpanogos National Recreation Trail and American Fork Scenic plants such as cottonwood, willow, grasses, forbes and wildflowers which contribute to the scenic diversity. The upper half or so of the segment is perennial and is characterized by steep cascading runs and several short waterfalls. These are visible in several places from the stream and trail below. The Mt. Timpanogos National Recreation Trail passes under or next to some of these, which contributes greatly to the aesthetic and recreational appeal. The stream plunges from the heights of Mt. Timpanogos through a glacial cirque and into the glacial valley below. The exposed geologic strata and steep cliffs along the stream, in the corridor, and on nearby mountain slopes contribute to the scenic diversity of the scenery. The summit of Mt. Timpanogos, located outside the corridor, provides a not too distant majestic scenic focal point for viewers located along the stream and trai								
South Fork, American Fork River	1	Wild (1.1 mi.); Recreational (0.3)	Wilderness	5				
The stream course and features in the entire viewshed co stream course is steep, traversing from its alpine headway variety of vegetation in the corridor and along the stream to riparian cottonwood, oak/maple, Douglas-fir, spruce-fir the lower reaches. Similar vegetation communities and di slopes adjoining the corridor and in the vicinity. In the fal its mosaic of yellow, orange, red, browns and greens. Thi Backway which crosses the very lower end of the corrido summer thousands of visitors traverse the Giant Staircas the corridor to view wildflowers found on the alpine mead	ters on Mt including a , and aspe versity can I, this dive s fall color r. Mt. Timp e-Timpoor	. Timpanogos through a alpine grasses, forbs ar in forests with rich grass in be found both within t rsity of vegetation comr attracts thousands of banogos is also widely b neke Trail, a portion of a	the forest below. The ad wildflowers in the s, forb and wildflowe he corridor and on o nunities is especially viewers to the Americ known for its wild flow a National Recreation	ere is a wide upper reaches; r understories at ther mountain r attractive with can Fork Scenic vers. Each n Trail, through				

		0	Other	Found Suitable in
Eligible Segment though small, is characterized by steep cascading runs a	Miles	Classification	Designations	Alternatives
segment, is a well-know and relatively popular local attra- immediately adjacent to the stream, but does lie within ar corridor) views of the stream and falls contribute to the ad- stream descends from the heights of Mt. Timpanogos thr steep cliffs along the stream, in the corridor, and on near scenery. The summit of Mt. Timpanogos, located outside the scenery observed from the stream and trail. The Inve- value in diversity of view, special features and seasonal v	ction. The nd extends esthetic an rough a gla by mounta e the corrid entory rated	Giant Staircase-Timpo the length of the corric d recreational appeal of cial cirque and valley. in slopes contribute to or, provides a not to di I this segment as sceni	oneke Trail is genera lor. Distant (but still v of this very heavily us The exposed geologi the scenic diversity a stant majestic scenic c, regionally significa	ally not located within the sed trail. The ic strata and and quality of th c focal point for
Wasatch-	Cache Nat	tional Forest have Scenic ORVs	ngniy appropriate.	
East Fork Smiths Fork	12	Wild	Wilderness	3, 5
This segment originates from Red Castle Lake, a visually traverses from this alpine environment a rich diversity is of areas of extensive willow stands bordered by conifers. At bottoms providing a striking visual contrast to basin views spectacular in the Uintas. It is often photographed for ca	created by t lower elev s. The view	ar setting in the High U intermixing of vegetation vations the stream char v of the Red Castle Lak	lintas wilderness. As on types found in the nnel flows through na	s the stream broad riparian arrow valley
Hayden Fork: Source to Mouth	12	Recreational	No	3, 6
The diversity of views in the Hayden Fork corridor is of hi accessible to a large number of viewers. Fall colors offere provide high value seasonal variation.	igh value, v ed by decid	vith varied riparian and duous riparian vegetation	alpine scenes prese on and adjacent upla	ent which are and aspen
Henry's Fork	12	Wild	Wilderness	3, 5, 6
Henrys Fork Lake nestled in an alpine mountain basin in segment. The broad riparian areas mix with the spruce-fil and aspen and scattered alpine meadows found lower or descends. At times hikers on the nearby trail are afforded outside of the corridor, breathtaking views of Gilbert Peal	r parklands n the segm d an espec	to offer a striking alpir ent create an exception ially attractive view lool	ne view to visitors. Lo nal riparian environm king down on the rive	odgepole pine ent as the river er. Though
Left Fork South Fork Ogden River	5	Wild	No	5
The canyon through which Left Fork South Fork Ogden F throughout the segment. Its undisturbed character contrit Left Hand Fork Blacksmiths Fork The scenery provides a mosaic of colors and textures year	butes to the 15	e visual quality. Cascad Recreational	ting water creates pl No	easing views. *
and areas can be considered outstandingly remarkable.				
Left, Right, and East Forks Bear River	13	Wild	Wilderness	3, 6
This same glacial action combined with the anticlinal upli drainages that is remarkable. Views of the Cathedral, Mt Hand Forks are special when compared to others in the r butstanding.	t. Beulah, a	and the waterfalls near	the confluence of the	e Left and Right
Little Cottonwood Creek	8	Recreational	Wilderness	3
Topographic relief is great, and vegetation diversity is ver quality. This kind of valley scene is unique locally and is Several viewpoints within the corridor offer a spectacular faces are very striking. Logan River: Beaver Creek Guinavah-Malibu	considered diversity o	d one of the more spec f view. Scenic views fr	tacular viewsheds in om the stream to the	the area. rugged cliff
Campground Scenery along the segment has been recognized as outs	19	Recreational	No	3, 6
This scenery is diverse and variable, a scenic smorgasbo				
Main Fork Weber River	6	Scenic	No	*
Visitors to the river corridor enjoy varied scenery that ran- steep and rugged canyon walls to lower elevations riparia meadows. The variety of vegetation and steep cliffs captu outside the corridor, from the upper reaches of the stream complement the scenic values present in the stream corr	an commu uring a higl m, vistas o idor.	nities of cottonwoods a n energy mountain stre f Bald Mountain and R	nd alders dotted by o am offers memorabl	creek-side e views. While en that
Middle Fork Weber River	6	Wild	No	5
The river corridor offers a pristine visual appeal with a va the scenic quality in the corridor. Along the route lush me corridor. A hidden waterfall cascades 15 feet to a large p environment. Openings in the vegetation allow scenic vie country are offered from the upper reach of this stream n	eadows an ool contrib ws down v	d open woodlands enh uting to the overall sce alley. Outside of the co	ance the attractivene nic quality of the cree	ess of the ek-side
Provo River: Trial Lake to U35 Bridge	20	Recreational	No	3, 6
While resource damage is still evident from the Trial Lake enjoyable. Two outstanding scenic views are located with particularly memorable. Autumn views along the river are	nin the corr	idor. The Provo River I		

Eligible Segment	Miles	Classification	Other Designations	Found Suitable in Alternatives			
Stillwater Fork: Source to Mouth	14	Wild (6.1 Mi.); Scenic (8 Mi.)	Wilderness	3, 6, 7			
The segment originates in one of the many glacier-carved valleys at the base of the central spine of the Uinta Mountains. Spruce-fir krummholz and alpine meadows found at its headwaters in the upper cirque basin give way to lodgepole and aspen forests. The Stillwater is known for its extensive riparian and meadowland communities. Lower on the segment outside of wilderness the creek flows through Christmas Meadows, a pleasant, open grassland. The diversity of views along its entire length contributes to the scenic value. The picturesque view along the Stillwater Fork and its nearby surrounding landscape is regionally recognized as one of the best in Northern Utah. Outside of the corridor views of the high elevations of the Uintas complement the setting and are frequently painted and photographed.							
West Fork Blacks Fork	12	Wild (8 Mi.); Scenic (3.9 Mi.)	Wilderness	3, 5			
Wide meadows in a broad alpine valley mark the beginning of the segment. The segment offers a variety of scenes along its length with meadows, conifer forests and aspen communities. The pleasing setting is enjoyed by hikers of the West Fork Blacks Fork Trail. Outside of the corridor there are stunning views of the High Uintas enjoyed by photographers, hikers, and artists alike. The scenic values of the stream are outstandingly remarkable.							
Willard Creek	4	Scenic	No	3, 5			
The canyon through which Willard Creek flows has drama create a memorable focal point.	atic topogr	aphic relief. It is visually	/ striking. The two wa	aterfalls present			

Segment(s) only occur in Alternatives 1 and 2

Environmental Consequences

See Table 3.1.1 for restriction to activities within stream corridors based on classification. Refer to Table 3.1.2 for a list of basic assumptions.

Section 3.3a addresses one issue:

Issue 4 – Designation offers long-term protection of resource values. The measurement indicator for scenic values is miles of river by Wild, Scenic, and Recreational classification and analysis of the impacts to the ORVs by river.

Table 3.3a.2 summarizes the effects showing miles of river segments with scenic ORVs found suitable in each alternative by classification.

Segments wit	th Scenic	Alternatives						
ORVS		1	2	3	4	5	6	7
Total Segments	46	0	0	24	2	31	19	6
Total Miles	458	0	0	220	24	290	212	43
Recreational Miles	101	0	0	70	19	7	70	0
Scenic Miles	90	0	0	42	5	61	82	22
Wild Miles	267	0	0	108	0	222	60	21

Table 3.3a.2. Miles of segments with scenic ORVs found suitable by alternative and classification.

Alternative 1 – No action, maintain eligibility of all river segments.

All 86 river segments (840 miles) would continue to be managed as eligible for their potential inclusion into the National System, and the Forest Service would continue to use its existing authorities to protect free flow, water quality, recommended classification and scenic ORVs. Refer to Table 3.1.2 for specifics on interim management. Scenic resources will be managed by Forest Plans, including the Scenery

Management System / Visual Management System. Scenery may be adversely affected by the projects of others for which the Forest Service has no or limited authority (e.g., development of a federal dam, or licensing of a hydropower plant). If these projects were built they could dramatically change a segments landscape and free flowing character.

Alternative 2 – No rivers recommended.

Under this alternative, a determination would be made that all 86 segments (840 miles) are determined not suitable and released from Wild and Scenic River interim protection. Protection of river values would continue to be managed by the standards provided in the underlying Forest Plans for the area, which can be amended as needs emerge, changing visual/scenery standards/objectives for the segments. Choosing this alternative would not in itself initiate any changes to forest scenic quality nor would it provide any additional protection for scenic values on the forest.

Over time, depending on area management, large-scale projects like dams, water projects and other activities such as timber harvest and road building could be approved for some segments, affecting scenic quality. In the case of reservoirs, if developed on rivers such as Huntington Creek, and Left Hand Fork of Huntington Creek, the visual change would be dramatic. The change would be from a moving river and associated canyon and riparian areas, to a flat water reservoir. Aesthetically, both settings can be very attractive, but the landscape character is quite different. A reservoir also would introduce additional elements into the landscape such as the dam structure itself, powerhouse, power lines, roads, parking areas, boat ramps and lighting. Many of these elements can be planned to harmonize with the natural setting, but the built environment associated with reservoirs could be apparent.

Many segments are not affected by water development projects or other large-scale activities and here scenery will generally remain the same. Segments would be managed as per Forest Plan Scenic Integrity Objectives/Visual Quality Objectives. Segments without water resource potential, or in extremely rugged, inaccessible areas, may remain undeveloped. Additionally, the approximately 366 miles of segments which are located in Wilderness and Research Natural Areas will generally remain unaffected.

Alternative 3 – Recommend rivers that best represent Utah ORVs while having the least affect on existing or reasonably foreseeable future water resources projects and other developmental activities.

Under Alternative 3, 24 rivers segments with scenic ORVs (220 miles) would be recommended for designation. Those segments found suitable for wild and scenic designation would continue to receive interim protection (the effects of which are explained in Alternative 1 analysis and Table 3.1.2), and could be congressionally designated. Congressional action would protect segments from all federally assisted water development projects that would adversely affect a river's free flowing condition, water quality or ORVs, and require a comprehensive river management plan be developed within three years of designation to protect free flow and ORVs. Those segments with scenic ORVs would be managed to protect scenery. Segments designated in Wilderness or other special legislative management prescription would continue to carry those management guidelines, along with Wild and Scenic River Act and comprehensive river management plan prescriptions.

The 22 segments (238 miles) with scenic ORVs determined not suitable for wild and scenic designation would be released from Wild and Scenic River interim protection and effects on scenery as discussed in Alternative 2 would apply. Eight of the 22 segments are wholly or partially in designated Wilderness, Research Natural Area, National Recreation Area, or National Geologic Area and will generally remain unaffected (see Table 3.3a.1). Two of the 22 segments determined not suitable have proposed water projects on them which would change current scenic qualities, as outlined in Table 3.12.5. Under this

alternative, most planned water projects might be able to move forward, and a change in scenery is expected as these projects are developed.

Alternative 4 – Recommend rivers that best represent Utah ORVs that could be adversely affected by existing or reasonably foreseeable future water resources projects and other developmental activities.

Under this alternative, two segments with scenic ORVs (24 miles) would be recommended as suitable for designation. Those segments found suitable for wild and scenic designation would continue to receive interim protection (the effects of which are explained in Alternative 1 analysis), and could be congressionally designated. Congressional action would require a comprehensive river management plan be developed within three years of designation. Those segments with scenic ORVs would be managed to protect scenery.

The 44 segments (434 miles) determined not suitable for wild and scenic designation would be released from Wild and Scenic River interim protection and effects on scenery as discussed in Alternative 2 would apply. Twenty-one of the 44 segments are wholly or partially in designated Wilderness, Research Natural Area, National Recreation Area, or National Geologic Area and will generally remain unaffected. None of the 44 segments determined not suitable have reasonably foreseeable water projects on them which would change current scenic qualities as these projects are developed (see Table 3.12.7).

Alternative 5 – Recommend rivers with low cost for management that are consistent with other Federal wild and scenic studies and which have limited negative impact to community economic development.

Thirty-one segments with scenic ORVs (290 miles) would be found suitable. The effects on scenery are discussed in Alternative 3.

The 15 segments with scenic ORVs (168 miles) determined not suitable for wild and scenic designation would be released from Wild and Scenic River interim protection and the effects on scenery as discussed in Alternative 2 would apply. Five of the 15 segments are wholly or partially in designated Wilderness, Research Natural Area, National Recreation Area or National Geologic Area and will generally remain unaffected. Under this alternative, two reasonably foreseeable water projects would be able to move forward, and a change in scenery is expected as these projects are developed (See Table 3.12.8).

Alternative 6 – Recommend river segments recognized by public groups that represent a diversity of river systems in Utah and those that face future threats.

In Alternative 6, 19 segments with scenic ORVs (212 miles) would be found suitable and effects on scenery as discussed in Alternative 3 would apply.

The 27 segments with scenic ORVs (246 miles) determined not suitable for wild and scenic designation would be released from Wild and Scenic River interim protection and the effects on scenery as discussed in Alternative 2 would apply. Fourteen of these 27 segments are wholly or partially in designated Wilderness, Research Natural Area, National Recreation Area, or National Geologic Area and will generally remain unaffected. In this alternative, no reasonably foreseeable water projects would be able to move forward, and thus a change in scenery would not be expected (See Table 3.12.9).

Alternative 7 – Recommend river segments that reflect the broad range of public comments and emphasize specific suitability factors.

In Alternative 7, six segments with scenic ORVs (43 miles) would be found suitable and effects on scenery as discussed in Alternative 3 would apply.

The 40 segments with scenic ORVs (415 miles) determined not suitable for wild and scenic designation would be released from Wild and Scenic River interim protection and the effects on scenery as discussed in Alternative 2 would apply. Sixteen of these 40 segments are wholly or partially in designated Wilderness, Research Natural Area, National Recreation Area, or National Geologic Area and will generally remain unaffected. In this alternative, two reasonably foreseeable water projects would be able to move forward, and a change in scenery is expected if these projects are developed (See Table 3.12.9).

3.3b Recreational Values _____ Introduction

The Recreational ORV is applied to river segments that contain the following: River related opportunities include, but are not limited to, sightseeing, interpretation, wildlife observation, camping, photography, hiking, fishing, hunting, and boating. The river may provide settings for national or regional usage or competitive events. (FSH 1909.12, Sec. 82.14a).

Recreational ORVs represent opportunities that apply to river segments that are popular enough to attract visitors from throughout or beyond Utah's boundaries or are unique or rare in Utah or nationally.

This section discusses the affected environment and environmental impacts on outstandingly remarkable recreation values. Refer to Section 3.8 for a description of impacts on recreation in general.

Detailed information for Section 3.3b came from Appendix A – Suitability Evaluation Reports, Summary of Outstanding Remarkable Values.

Affected Environment

Twenty-three, or 180 miles, of the 86 eligible river segments under study possess outstandingly remarkable recreational values. These ORVs are significant or unique regionally, in Utah, and/or a national scale.

Table 3.3b.1 lists the segments with Recreation ORVs, their mileage, whether or not the area is already wholly or partially within an area that offers some protections by other designations like Wilderness, National Recreation Area (NRA), or National Geologic Area (NGA), Research Natural Area (RNA), and in which alternatives the segments were found suitable.

Table 3.3b.1. Eligible segments with a description of the Recreation ORVs. (This information was provided by the forests and can also be found in more detail in Appendix A – Suitability Evaluation Reports).

Eligible Segment	Miles	Classification	Other Designation	Found Suitable in Alternatives				
Ashley National Forest								
24 segments of v	which 5 ha	ve Recreational ORVs						
Green River*	13	Scenic	NRA	3, 5, 6, 7				
Year round world class fishing- blue ribbon fishery, fish density high, large sized fish and size continuous flow for a variety of boating such as rafting, kayaking, canoeing, etc, trails, access to Flaming Gorge/Uintas National Scenic Byway, photography, picnicking, scenic. Recreation facilities include: boat ramps, parking areas and restrooms, overlooks, trails.								

Eligible Segment	Miles	Classification	Other Designation	Found Suitable in Alternatives
Lower Main Sheep Creek	4	Recreational	NRA	3, 5
Flaming Gorge National Scenic Byway parallels portions	of the segr	nent, Kokanee salmon spawning	, easy access, f	ishing, hiking,
and camping. Recreation facilities include: developed ca				1
Reader Creek	6	Scenic	No	3, 5, 6
Outstanding backcountry scenery, solitude, fishing, back Recreation facilities: trails and stream trail crossings.	packing, re	creational stock use, deer and el	k hunting, snow	mobiling.
Upper Whiterocks River	4	Scenic	No	5,6
Scenic, fishing, hunting, horseback riding driving for plea parking, trails, road bridge.	isure, hiking			,
West Fork White Rocks River	11	Scenic	No	5, 6
Outstanding backcountry scenery, solitude and fishing. I snowmobiling. Access to High Uintas Wilderness. Recre	ation facilit	ies: Developed trailhead, trail, an		t
	xie Nationa			
Death Hollow Creek	10	we Recreational ORVs Wild	Wilderness	3, 5, 6, 7
Scenery, primitive recreation/hiking, solitude. Recreation			***********	0, 0, 0, 7
East Fork Boulder Creek	3	Wild	No	5
	-	vviiu	INU	5
Scenery, fishing, hunting, hiking. Recreation facilities: or		14/:1-1	\ \ /ilda.a	0 5 7
Mamie Creek	2	Wild	Wilderness	3, 5, 7
Scenery, primitive recreation, hiking, swimming, rock clin			1	1
North Fork Virgin River	1	Scenic	No	3, 5, 6, 7
Scenery, water fall, hiking, sightseeing, trail access. Rec		, 01		0.5.7
Pine Creek	8	Wild	Wilderness	3, 5, 7
Scenery, hiking through box canyon along creek. Recrea	ation facilitie	es: trail.		
Cottonwood Canyon – (Located on Dixie NF, but administered by Fishlake NF)	6	Wild	No	**
Scenery, hiking, back packing, steep winding canyon pro	ovides solitu	de and primitive experience. Re	creation facility:	trail near-by.
Slickrock Canyon– (Located on Dixie NF, but administered by Fishlake NF)	2	Wild	No	5
Scenery, steep winding canyon provides solitude and pri Facilities: trail near-by.	mitive recre	eation experience. Hiking and ba	ckpacking. Rec	creation
Steep Creek – (Located on Dixie NF, but administered by Fishlake NF)	7	Wild	No	3, 5
Scenery, steep winding canyon provides solitude and pri Facilities: trail near-by.	mitive recre	eation experience. Hiking and ba	ckpacking. Rec	creation
The Gulch– (Located on Dixie NF, but administered by Fishlake NF)	2	Recreational	No	3, 5
Scenery, steep winding canyon provides solitude and pri Facilities: non system trail near-by, forest roads.			ckpacking. Rec	creation
	Ilake Natio	nal Forest ve Recreational ORVs		
Corn Creek	2	Scenic	No	**
Fishing, hiking, horseback riding, vehicle access, campin	ng, springs.			1
Salina Creek	7	Wild	No	5
Remote, expert level fishing. Recreation facilities: trail ne				
Manti-	La Sal Nat	ional Forest as Recreational ORVs		
Huntington Creek*	19	Recreational	No	4, 6
Scenery, variety of recreation opportunities such as cam use, driving for pleasure, rock climbing, cross country ski National Scenic Byway. Recreation facilities: trail, visitor	iing, adjace	nt to The Energy Loop: Huntingto		
-	nta Nation			
		s Recreational ORVs	Nia	2
Fifth Water Creek Hot springs are major attraction. Hiking, biking, disperse trail.	8 ed camping,	Scenic hunting, fishing and motorcycle	No riding. Recreati	3 on facilities:
Wasatc		ational Forest		
		ve Recreational ORVs		-
Beaver Creek: Source to Forest Boundary	6	Recreational	No	6

Eligible Segment	Miles	Classification	Other Designation	Found Suitable in Alternatives			
Variety of activities all seasons, easy access, Mirror Lake Scenic Highway parallels, camping, hiking fishing, cross country skiing, ATV trail. Recreation facilities: developed campgrounds & picnic area, trails.							
East Fork Smiths Fork: Red Castle Lake to Trailhead	12	Wild	Wilderness	3, 5			
Scenery, primitive setting, easy access, hiking, horseback	k riding, fisl	ning. Recreation facilities: trail.					
Henry's Fork: Henry's Fork Lake to Trailhead	8	Wild	Wilderness	3, 5, 6			
Scenery, primitive setting, easy access, hiking, horsebac facilities: trail.	k riding, fisl	ning, shortest/easiest access to I	Kings Peak. Red	creation			
Logan River: confluence with Beaver Creek to bridge at Guinavah-Malibu Campground*	19	Recreational	No	3, 6			
Scenery, fishing-Blue Ribbon Fishery, tubing, kayaking, h access. Recreational facilities: developed campgrounds,			lational Scenic E	3yway, easy			
Provo River: Trial Lake to U35 Bridge	20	Recreational	No	3, 6			
Scenery, fishing, developed and dispersed camping, hikir Byway, trailheads and viewing areas. Recreation facilitie interpretive sites.							

* State of Utah Natural Resources Division of Wildlife Resources, Blue Ribbon Fishery.

**.Segment(s) only occur in Alternatives 1 and 2

Environmental Consequences

See Table 3.1.1 for restriction to activities within stream corridors based on classification. Refer to Table 3.1.2 for a list of basic assumptions.

Section 3.3b addresses one issue:

Issue 4 – Designation offers long-term protection of resource values. The measurement indicators are: miles of river by Wild, Scenic, and/or Recreational classification and the analysis of the impacts to Recreational ORVs by river.

Table 3.3b.2. Miles of segments with Recreation ORVs found suitable by alternative and classification.

		Alternatives						
Segments with Recreat	ional ORVS	1	2	3	4	5	6	7
Total Segments	23	0	0	14	1	17	11	5
Total Miles	180	0	0	120	19	104	117	34
Recreational Miles	70	0	0	45	19	6	64	0
Scenic Miles	45	0	0	28	0	38	34	14
Wild Miles	65	0	0	47	0	60	19	20

Alternative 1 – No action, maintain eligibility of all river segments.

All of the 86 river segments (840 miles) would continue to be managed as eligible for their potential inclusion into the National System, and the Forest Service would continue to use its existing authorities to protect free flow, water quality, Recreational ORVs, and recommended classification (interim management outlined in FSH 1909.12 Chapter 80-Wild and Scenic River Evaluation). Management would continue to be in accordance with existing laws and regulations and Forest Plans.

Alternative 2 – No rivers recommended.

Under this alternative, a determination would be made that all 86 river segments (840 miles) are not suitable and released from Wild and Scenic River interim protection. Therefore, no river segments with

Recreation ORVs would be recommended as suitable. Segments would continue to be managed under general guidance of Forest Plan direction and in accordance with existing laws and regulations. Without the development of a comprehensive river management plan, recreation and non-recreation ORVs may be affected by unmanaged activities and amounts of use.

Alternative 3 – Recommend rivers that best represent Utah ORVs while having the least affect on existing or reasonably foreseeable future water resources projects and other developmental activities.

Fourteen segments (120 miles) with Recreation as an ORV would be recommended as suitable for designation in to the Wild and Scenic River System. Those segments would continue to receive interim protection (the effects of which are explained in Alternative 1 analysis and Table 3.1.2), and could be congressionally designated. Congressional action would protect segments from all federally assisted water development projects that would adversely affect a river's free flowing condition, water quality, or Recreational ORVs, and require a comprehensive river management plan be developed within three years of designation to protect free flow and Recreational ORVs.

The nine segments (60 miles) with recreation ORVs determined not suitable for wild and scenic designation would be released from Wild and Scenic River interim protection and impacts on recreation ORVs may occur as discussed in Alternative 2. Those segments determined not suitable that have proposed water projects on them could change current recreational qualities (see Table 3.12.5). Under this alternative, most planned water projects might be able to move forward, and a change in recreation is expected as these projects are developed.

Eligible River Segment	Classification	Miles
Ashley National Forest		
Green River*	Scenic	13
Lower Main Sheep Creek	Recreational	4
Reader Creek	Scenic	6
Dixie National Forest		
Death Hollow Creek	Wild	10
Mamie Creek	Wild	2
North Fork Virgin River	Wild	1
Pine Creek	Wild	8
Steep Creek	Wild	7
The Gulch	Recreational	2
Uinta National Forest		
Fifth Water Creek	Scenic	8
Wasatch-Cache National Forest		
East Fork Smiths Fork: Red Castle Lake to Trailhead	Wild	12
Henry's Fork: Henry's Fork Lake to Trailhead	Wild	8
Logan River: confluence with Beaver Creek to Bridge at Guinavah-Malibu Campground *	Recreational	19
Provo River: Trail Lake to U35 Bridge	Recreational	20

Table 3.3b.3. Alternative 3, rivers with Recreation ORVs.

* State of Utah Natural Resources Division of Wildlife Resources, Blue Ribbon Fishery

Alternative 4 – Recommend rivers that best represent Utah ORVs that could be adversely affected by existing or reasonably foreseeable future water resources projects and other developmental activities.

One segment (19 miles) with Recreation as an ORV would be recommended as suitable for designation in to the Wild and Scenic River System. This alternative recommends one river with recreation as an ORV

on the Manti-La Sal National Forest. This segment would continue to receive interim protection (the effects of which are explained in Alternative 1 analysis and Table 3.1.2), and could be congressionally designated. Congressional action would protect the segment from all federally assisted water development projects that would adversely affect a river's free flowing condition, water quality, or Recreational ORVs, and require a comprehensive river management plan be developed within three years of designation to protect free flow and Recreational ORVs.

The 22 segments (161 miles) with recreation ORVs determined not suitable for wild and scenic designation would be released from Wild and Scenic River interim protection and impacts on recreation may occur as discussed in Alternative 2. Of those 22 segments, three are in designated Wilderness and two are in a National Recreation Area designation and will generally remain unaffected. Those segments determined not suitable that have proposed water projects on them could change current recreational qualities (see Table 3.12.5).

Table 3.3b.4. Alternative 4, rivers with Recreation ORVs.

Eligible River Segment	Classification	Miles
Manti-La Sal National Forest		
Huntington Creek*	Recreational	19
	E: 1	

* State of Utah Natural Resources Division of Wildlife Resources, Blue Ribbon Fishery

Alternative 5 – Recommend rivers with low cost for management that are consistent with other Federal wild and scenic studies and which have limited negative impact to community economic development.

Seventeen segments (104 miles) with Recreation as an ORV would be recommended for designation in to the Wild and Scenic River System. The Ashley, Dixie, and Wasatch-Cache National Forests would have river segments with Recreation as an ORV protected through designation. Those segments would continue to receive interim protection (the effects of which are explained in Alternative 1 analysis and Table 3.1.2), and could be congressionally designated. Congressional action would protect segments from all federally assisted water development projects that would adversely affect a river's free flowing condition, water quality, or Recreational ORVs, and require a comprehensive river management plan be developed within three years of designation to protect free flow and Recreational ORVs.

The six segments (76 miles) with recreation ORVs determined not suitable for wild and scenic designation would be released from Wild and Scenic River interim protection and impacts on recreation may occur as discussed in Alternative 2. Of those six, none are in designated Wilderness and would not have additional protections. Those segments determined not suitable that have proposed water projects on them could change current recreational qualities (see Table 3.12.5).

Table 3.3b.5. Alternative 5, rivers with Recreation ORVs.

Eligible River Segment	Classification	Miles
Ashley National Forest		
Green River*	Scenic	13
Lower Main Sheep Creek	Recreational	4
Reader Creek	Scenic	6
Upper Whiterocks River	Scenic	4
West Fork Whiterocks River	Scenic	11
Upper White Rocks	Scenic	4
Dixie National Forest		
Death Hollow	Wild	10
East Fork Boulder creek	Wild	3
Mamie Creek	Wild	2

Wild	1
Wild	8
Wild	7
Wild	2
Wild	7
Recreational	2
Wild	12
Wild	8
	Wild Wild Wild Recreational Wild

* State of Utah Natural Resources Division of Wildlife Resources, Blue Ribbon Fishery

Alternative 6 – Recommend river segments recognized by public groups that represent a diversity of river systems in Utah and those that face future threats.

Eleven segments (117 miles) with Recreation as an ORV would be recommended for designation in to the Wild and Scenic River System. This alternative includes recreation representative segments from the Ashley, Dixie, Manti-La Sal and Wasatch-Cache National Forests. Those segments would continue to receive interim protection (the effects of which are explained in Alternative 1 analysis and Table 3.1.2), and could be congressionally designated. Congressional action would protect segments from all federally assisted water development projects that would adversely affect a river's free flowing condition, water quality, or Recreational ORVs, and require a comprehensive river management plan be developed within three years of designation to protect free flow and Recreational ORVs.

The 12 segments (63 miles) with recreation ORVs determined not suitable for wild and scenic designation would be released from Wild and Scenic River interim protection and impacts on recreation may occur as discussed in Alternative 2. Of those 12, two are in designated Wilderness and one is in a National Recreation Area and will remain generally unaffected. None of the 12 segments have proposed water projects, that could change current recreational qualities (see Tables 3.12.5).

Eligible River Segment	Classification	Miles
Ashley National Forest		
Green River*	Scenic	13
Reader Creek	Scenic	6
West Fork Whiterocks River	Scenic	11
Upper White Rocks	Scenic	4
Dixie National Forest		
Death Hollow	Wild	10
North Fork Virgin River	Wild	1
Manti-La Sal National Forest		
Huntington Creek*	Recreational	19
Wasatch-Cache National Forest		
Beaver Creek: Source to Forest Boundary	Recreational	6
Henry's Fork: Henry's Fork Lake to Trailhead	Wild	8
Logan River: confluence with Beaver Creek to Bridge at Guinavah-Malibu	Recreational	19
Campground*		
Provo River: Trial Lake to U35 Bridge	Recreational	20

Table 3.3b.6. Alternative 6, rivers with Recreation ORVs.

* State of Utah Natural Resources Division of Wildlife Resources, Blue Ribbon Fishery

Alternative 7 - Recommend river segments that reflect the broad range of public comments and emphasize specific suitability factors.

Five segments (34 miles) with Recreation as an ORV would be recommended for designation in to the

Wild and Scenic River System. This alternative includes recreation representative segments from the Ashley and Dixie National Forests. Those segments would continue to receive interim protection (the effects of which are explained in Alternative 1 analysis and Table 3.1.2), and could be congressionally designated. Congressional action would protect segments from all federally assisted water development projects that would adversely affect a river's free flowing condition, water quality, or Recreational ORVs, and require a comprehensive river management plan be developed within three years of designation to protect free flow and Recreational ORVs.

The 18 segments (146 miles) with recreation ORVs determined not suitable for wild and scenic designation would be released from Wild and Scenic River interim protection and impacts on recreation may occur as discussed in Alternative 2. One of the 18 segments has a reasonably foreseeable water project, that could change current recreational qualities (see Tables 3.12.5).

Eligible River Segment	Classification	Miles
Ashley National Forest		
Green River*	Scenic	13
Dixie National Forest		
Death Hollow	Wild	10
Mamie Creek	Wild	2
North Fork Virgin River	Wild	1
Pine Creek	Wild	8

Table 3.3b.7. Alternative 7, rivers with Recreation ORVs.

* State of Utah Natural Resources Division of Wildlife Resources, Blue Ribbon Fishery

3.3c Fish and Aquatic Habitat Values Introduction

The Fish and Aquatic Habitat ORVs are applied to river segments that contain the following: Fish values may be judged on the relative merits of either fish populations or habitat, or a combination of these river-related conditions.

a. <u>Populations</u>. The river is nationally or regionally an important producer of resident and/or anadromous fish species. Of particular significance is the presence of wild stocks and/or federal or state listed or candidate threatened, endangered, or sensitive species. Diversity of species is an important consideration and could, in itself, lead to a determination of outstandingly remarkable. b. <u>Habitat</u>. The river provides exceptionally high quality habitat for fish species indigenous to the region of comparison. Of particular significance is habitat for wild stocks and/or federal or state listed or candidate threatened, endangered, or sensitive species. Diversity of habitats is an important consideration and could, in itself, lead to a determination of outstandingly remarkable. (FSH 1909.12, Sec. 82.14a)

This section discusses the affected environment and environmental impacts on outstandingly remarkable fish values. Refer to Section 3.5 – Fish and Aquatic Resources for a description of impacts on fish and aquatic resources in general, including threatened, endangered, candidate, sensitive, and management indicator species.

Detailed information for Section 3.3c came from Appendix A – Suitability Evaluation Reports, Summary of Outstanding Remarkable Values.

Affected Environment

Sixteen (100 miles) of the 86 eligible river segments possess outstandingly remarkable fish values.

Detailed information for Table 3.3c.1 came from Appendix A – Suitability Evaluation Reports, Summary of ORVs.

Table 3.3c.1. Description of Fish ORVs by forest. Information provided is from the individual forest's Suitability Evaluation Report. Segment Found Suitability

Eligible River Segment	Miles	Classification	Segment Found Suitable in Alternatives
	Ashley National For		
Green River	13	Scenic	3, 5, 6, 7
The Green River is a world famous recreational trout United States. Anglers travel from all over the world sized rainbow and brown trout. The Green River is e considered outstandingly remarkable.	to experience this ex	ceptional tail water fisher	y which can produce trophy
The tail water fishery provides excellent habitat for the releases can be manipulated throughout the summe provides favorable conditions for aquatic macro-inve- with recent fire damage to the watershed fine sedime both brown and rainbow trout to spawn and recruit n deep runs, pools and eddies are in high concentration	r to provide trout with rtebrate production, ent loads are relative aturally. Width to dep	n optimal water temperatu which constitutes almost ly low throughout the first	rres. The cool, clean water 100% of the trout diet. Even 16 miles of stream, allowing
The value of the species in the Green River is consid tourist dollars. Without these species of sport fish pre- fraction of the current income realized. Densities of t naturally reproducing population of brown trout exists the population with hatchery reared fish and brown tr small number of wild rainbow trout also show up the numbers. Brown trout over 21 inches are common a pounds are also present.	esent to attract recre rout in the Green Riv s in the Green River. rout are the dominan creel and annual ele	ational anglers the comm ver rival those found anyw The Utah Division of Wild It species downstream of ectro-fishing survey, but do	unities would not experience a here in the world. A robust, dlife Resources does augment the Little Hole boat ramp. A p not compare to brown trout
Lower Main Sheep Creek	4	Recreational	3, 5
This segment is the only significant Kokanee salmon reintroduction to other water bodies in the state. It is			
Reader Creek	6	Scenic	3, 5, 6
Several lakes are present along the stair-step series stocked brook trout and relict native Colorado River habitat since it is relatively unaltered by managemen population were planned for the years 2000-2004. C	cutthroat trout. The s it activity. Treatments	stream is a reference read s to eliminate the brook tr	h for evaluating stream out and enhance the cutthroat
10 segment	Dixie National Fore s of which 2 have F		
East Fork Boulder Creek	3	Wild	5
The segment supports a self-sustaining trout fishery mile reach of the creek is inhabited exclusively by na movement of non-native brook trout into this upper s remnant population and a genetically pure population	ative Colorado River tream segment. The	cutthroat trout. Natural ca	ascades prevent upstream
Moody Wash	5	Wild	3, 5, 6
Moody Wash is considered a very important refuge a sensitive species, in the Virgin River Basin. It is the o occupied. During annual periods of high flow spineda recede to upper areas of perennial flow as refugia ha population, and is considered an important populatio desert sucker (<i>Catostomus clarkia</i>), also a state sem. Arizona toad (<i>Bufo microscaphus</i>) (also called south	only tributary to the S ace are connected th abitat. The population on that could be used sitive species list, sp	Santa Clara River that has proughout the drainage; in n of Virgin spinedace is a I to restock other areas. M eckled dace (<i>Rhinichthys</i>	its historic range intact and periods of low flow spinedace self-sustaining, breeding loody Wash also contains osculus), and habitat for the
	ishlake National Fo s of which 3 have fi		

Eligible River Segment	Miles	Classification	Segment Found Suitable in Alternatives			
		(10.5 mi.)				
Historically, this stream course supported native Bor populations; however, remnant populations of native tributaries. Native cyprinids, suckers, sculpins, and o volume of water and high potential for future fisheries	Bonneville cutthroat dace exist in the lowe	trout may exist in the heat	adwaters and supporting			
Manning Creek	4	Wild	5, 6			
Manning Creek supports an important population of quality and diversity of habitat. The State of Utah ow that holds the middle segment is very rugged, remote	ns a water right for t	the stream, which support				
Pine Creek/Bullion Falls	4	Wild	5			
The area provides remote location for native fisherie upper segment. DWR is considering Bonneville cutt drains a rather large undeveloped watershed. The s impacts from sediment.	hroat trout recovery i	in the upper portions of th	e watershed. Pine Creek			
	nti-La Sal National s of which 0 have f					
4 segments	Uinta National Fore s of which 0 have fig					
	atch-Cache Nationa s of which 8 have f					
Beaver Creek: South Boundary of State Land to Mouth	3	Recreational	3, 6			
Basin. These several streams in addition to the upper (that is a genetically interactive larger population of t which is currently under some considerable pressure and habitat fragmentation, destruction, and/or degrae largest and most diverse subpopulation with habitat high, and the population is self-sustaining through na river system is of critical importance to Bonneville cu connected populations, and the overall strength and Bonneville cutthroat trout is an ORV.	he species) that, if pi to survive due to pr dation. The upper Lo connectivity that rem atural spawning in bo tthroat because of its	rotected, can insure the p essures of exotic species ogan River population of t ains. Fish abundance for oth the main Logan River s lack of migratory obstrue	reservation of the species, introduction, fishing pressure, these fish is probably the r the Bonneville cutthroat is and these tributaries. This ctions, the large number of			
Bunchgrass Creek: Source to Mouth	5	Scenic	3, 6			
Fish species include Bonneville cutthroat trout (a sensitive species). While all the fish species in these tributaries can add to visitor enjoyment or the overall wildlife diversity in the upper Logan River drainage, the Bonneville cutthroat trout population is of special interest and value. The range of Bonneville cutthroat includes most of the eastern Great Basin. These several streams in addition to the upper portions of the main Logan River are occupied with a meta-population (that is a genetically interactive larger population of the species) that, if protected, can insure the preservation of the species, which is currently under some considerable pressure to survive due to pressures of exotic species introduction, fishing pressure, and habitat fragmentation, destruction, and/or degradation. The upper Logan River population of these fish is probably the largest and most diverse subpopulation with habitat connectivity that remains. Fish abundance for the Bonneville cutthroat is high, and the population is self-sustaining through natural spawning in both the main Logan River and these tributaries. This river system is of critical importance to Bonneville cutthroat because of its lack of migratory obstructions, the large number of connected populations, and the overall strength and diversity of the population. The Bonneville cutthroat trout fishery within this tributary to the upper Logan River is a significant population, because of its size, diversity, distribution within several suitable habitats, self-sustaining natural reproduction and the size and vigor of the fish. The importance of this meta-population of Bonneville cutthroat trout is an ORV.						
Little Bear Creek: Little Bear Spring to Mouth	. 1	Scenic	3, 6			
Fish species include brown and brook trout, sculpin trout fishery within this tributary to the upper Logan within several suitable habitats, self-sustaining natu meta-population of Bonneville cutthroat trout is an O	River is a significar ral reproduction and	roat trout (a sensitive spe nt population, because of	cies). The Bonneville cutthroat f its size, diversity, distribution			
While all the fish species in these tributaries can add drainage, the Bonneville cutthroat trout population is most of the eastern Great Basin. These several strea	of special interest ar	nd value. The range of B	onneville cutthroat includes			

Eligible River Segment	Miles	Classification	Segment Found Suitable in Alternatives
with a meta-population (that is a genetically interactive preservation of the species, which is currently under introduction, fishing pressure, and habitat fragmenta these fish is probably the largest and most diverse su Bonneville cutthroat is high, and the population is se these tributaries. This river system is of critical import the large number of connected populations, and the	some considerable p tion, destruction, and ubpopulation with ha If-sustaining through rtance to Bonneville	bressure to survive due to l/or degradation. The upp bitat connectivity that rem natural spawning in both cutthroat because of its la	pressures of exotic species per Logan River population of nains. Fish abundance for the the main Logan River and ack of migratory obstructions,
Logan River: Confluence with Beaver Creek to Bridge at Guinavah-Malibu Campground	19	Recreational	3, 6
Logan River: Idaho State Line to Confluence with Beaver Creek	7	Scenic	3, 6
Confluence with Beaver Creek had the following des The Bonneville cutthroat trout fishery within this tribu diversity, distribution within several suitable habitats, importance of this meta-population of Bonneville cutt the eastern Great Basin. This portion of the main Log (that is a genetically interactive larger population of t which is currently under some considerable pressure and habitat fragmentation, destruction, and/or degrad most diverse subpopulation with habitat connectivity population is self-sustaining through natural spawnin critical importance to Bonneville cutthroat because o populations, and the overall strength and diversity of	tary to the upper Log self-sustaining nature hroat trout is an OR gan River along with he species) that, if pi to survive due to pr dation. The Logan R that remains. Fish a g in both the main Lo f its lack of migratory	al reproduction and the s /. The range of Bonneville several tributaries are oc rotected, can insure the p essures of exotic species tiver population of these fi bundance for the Bonney ogan River and these tribu	ize and vigor of the fish. The e cutthroat includes most of cupied with a meta-population reservation of the species, introduction, fishing pressure ish is probably the largest and ville cutthroat is high, and the utaries. This river system is o
Spawn Creek: Source to Mouth	4	Scenic	3, 6
The Bonneville cutthroat trout fishery within this tribudiversity, distribution within several suitable habitats importance of this meta-population of Bonneville cutthroat species in these tributaries can add to visitor enjoym Bonneville cutthroat trout population is of special intereastern Great Basin. These several streams, in addi meta-population (that is a genetically interactive larg of the species, which is currently under some consid fishing pressure, and habitat fragmentation, destruct probably the largest and most diverse subpopulation cutthroat is high, and the population is self-sustaining tributaries. This river system is of critical importance large number of connected populations, and the over	, self-sustaining natu hroat trout is an OR and Bonneville cutthe erest and value. The tion to the upper port er population of the s erable pressure to su ion, and/or degradati with habitat connect g through natural spa to Bonneville cutthro	ral reproduction and the solution of the main Logan R species) that, if protected, urvive due to pressures of on. The upper Logan River the tremains. Fish a awning in both the main Logat because of its lack of	size and vigor of the fish. The cies). While all the fish Logan River drainage, the iroat includes most of the iver, are occupied with a can insure the preservation f exotic species introduction, rer population of these fish is bundance for the Bonneville ogan River and these
Temple Fork: Source to Mouth	6	Scenic	3, 6
The Bonneville cutthroat trout fishery within this tribu diversity, distribution within several suitable habitats, importance of this meta-population of Bonneville cutt Fish species include brown trout, sculpin and Bonne tributaries can add to visitor enjoyment or the overall cutthroat trout population is of special interest and va Basin. These several streams in addition to the upper (that is, a genetically interactive larger population of which is currently under some considerable pressure and habitat fragmentation, destruction, and/or degrad largest and most diverse subpopulation with habitat high, and the population is self-sustaining through na river system is of critical importance to Bonneville cut connected populations, and the overall strength and	self-sustaining nature hroat trout is an ORV wild cutthroat trout (a wild life diversity in the alue. The range of B er portions of the mai the species) that, if p to survive due to pre dation. The upper Lo connectivity that rem atural spawning in bo tthroat because of its	ral reproduction and the s A sensitive species). While the upper Logan River dra onneville cutthroat include n Logan River are occupion rotected, can insure the p essures of exotic species ogan River population of the ains. Fish abundance for th the main Logan River as a lack of migratory obstrue	ize and vigor of the fish. The e all the fish species in these inage, the Bonneville es most of the eastern Great ed with a meta-population oreservation of the species, introduction, fishing pressure hese fish is probably the the Bonneville cutthroat is and these tributaries. This
White Pine Creek: Source to Mouth	1	Scenic	3, 6
The Bonneville cutthroat trout fishery within this tribu diversity, distribution within several suitable habitats, importance of this meta-population of Bonneville cutt	tary to the upper Log self-sustaining natu	an River is a significant p ral reproduction and the s	oopulation, because of its size

Eligible River Segment	Miles	Classification	Segment Found Suitable in Alternatives
Fish species include rainbow, brown and brook trout fish species in these tributaries can add to visitor enj the Bonneville cutthroat trout population is of special eastern Great Basin. This stream, in addition to the u (that is, a genetically interactive larger population of which is currently under some considerable pressure and habitat fragmentation, destruction, and/or degrad largest and most diverse subpopulation with habitat high, and the population is self-sustaining through na river system is of critical importance to Bonneville cu connected populations, and the overall strength and	oyment or the overal interest and value. upper portions of the the species) that, if p e to survive due to pr dation. The upper Lo connectivity that rem atural spawning in bo tthroat because of its	Il wildlife diversity in the u The range of Bonneville of main Logan River, is occ protected, can insure the p essures of exotic species ogan River population of t ains. Fish abundance for the main Logan River s lack of migratory obstrue	pper Logan River drainage, sutthroat includes most of the upied with a meta-population preservation of the species, introduction, fishing pressure, hese fish is probably the the Bonneville cutthroat is and these tributaries. This

A review of the existing habitat conditions can be found in the technical report for this resource area and varies in complexity from a few notes taken on a single visit to the stream to a full detailed analysis of an entire stream segment.

		Alternatives						
Segments with Fis	h ORVS	1	2	3	4	5	6	7
Total Segments	16	0	0	13	0	8	12	2
Total Miles	100	0	0	89	0	54	74	28
Recreational Miles	37	0	0	37	0	15	22	11
Scenic Miles	43	0	0	43	0	19	43	13
Wild Miles	20	0	0	9	0	20	9	4

Table 3.3c.2. Miles of segments with Fish ORVs found suitable by alternative and classification.

Environmental Consequences

See Table 3.1.1 for restriction to activities within stream corridors based on classification. Refer to Table 3.1.2 for a list of basic assumptions.

Section 3.3c addresses one issue:

Issue 4 – Designation offers long-term protection of resource values. The measurement indicators are: miles of river by Wild, Scenic, and/or Recreational classification and the analysis of the impacts to Fish ORVs by river.

Alternative 1 – No action, maintain eligibility of all river segments.

All 86 river segments (840 miles) would continue to be managed as eligible for their potential inclusion into the National System, and the Forest Service would continue to use its existing authorities to protect free flow, water quality, recommended classification and fish ORVs (see Table 3.1.2 for description of interim management). Of these 86 segments, Fish ORVs would be preserved in 16 river segments or 100 miles of stream. Fish may be adversely affected by the projects of others for which the Forest Service has no or limited authority (e.g., development of a federal dam, or licensing of a hydropower plant). If these projects were built they could change outstandingly remarkable fish values.

Alternative 2 – No rivers recommended.

In this alternative, a determination would be made that all 86 segments (840 miles) are found not suitable and released from Wild and Scenic River interim protection. Of these 86 segments, Fish ORVs occur in 16 river segments or 100 miles of stream. Protection of river values would continue to be managed by

existing laws and regulations and standards provided in Forest Plans. Choosing this alternative would not in itself initiate any changes to fish values nor would it provide any additional protection for outstandingly remarkable fish values on the National Forests in Utah.

Over time, depending on area management standards, large-scale projects like dams, water projects and other activities such as timber harvest and road building could be approved for some segments, affecting outstandingly remarkable fish values. The combined effect of reasonably foreseeable water projects if managed to change the free-flow would be three segments, a total of 45 miles of stream (see Table 3.12.5).

Many segments will not be affected by water development projects or other large-scale activities and here outstandingly remarkable fish values will generally remain the same. Existing laws and regulations and Forest Plan standards would continue to be followed. Segments without water resource potential, or in extremely rugged, inaccessible areas, may remain undeveloped. Additionally, the approximately 366 miles of segments which are located in Wilderness and Research Natural Areas will generally remain unaffected.

Alternative 3 – Recommend rivers that best represent Utah ORVs while having the least affect on existing or reasonably foreseeable future water resources projects and other developmental activities.

In this alternative, 13 river segments with fish ORVs (89 miles) would be determined suitable for designation. Those segments would continue to receive interim protection (the effects of which are explained in Alternative 1 analysis and Table 3.1.2), and could be congressionally designated. Congressional action would protect segments from all federally assisted water development projects that would adversely affect a river's free flowing condition, water quality, or Fish ORVs, and require a comprehensive river management plan be developed within three years of designation to protect free flow and Fish ORVs.

The three segments (11 miles) with fish ORVs determined not suitable for wild and scenic designation would be released from Wild and Scenic River interim protection (see Table 3.1.1) and effects on fish values as discussed in Alternative 2 would apply. There are no reasonably foreseeable water projects on segments that have outstandingly remarkable fish values (see Table 3.12.5).

This alternative protects 370 total miles of stream of which 89 miles have fish ORVs (Table 3.3c.2). The majority of the 370 miles will be identified as Wild while a majority of the Alternative 3 Fish ORV miles will be Scenic (Table 3.3c.2). Note the actual number of protected miles is 366 with four miles of Hayden Fork being on private land being reflected in the tables.

Alternative 4 – Recommend rivers that best represent Utah ORVs that could be adversely affected by existing or reasonably foreseeable future water resources projects and other developmental activities.

In this alternative, no segments with fish ORVs (0 miles) would be found suitable for designation. Those segments found suitable would continue to receive interim protection (see Table 3.1.1) the effects of which are explained in Alternative 1 analysis, and could be congressionally designated. Congressional action would require a comprehensive river management plan be developed within three years of designation.

The 16 segments with fish ORVs (100 miles) determined not suitable for wild and scenic designation would be released from Wild and Scenic River interim protection (see Table 3.1.1) and effects on

outstandingly remarkable fish values as discussed in Alternative 2 would apply. There are no reasonably foreseeable water projects on segments that have outstandingly remarkable fish values (see Table 3.12.5).

This alternative protects 45 total miles of stream of which none of the segments have fish ORVs (Table 3.3c.2). The majority of the 45 miles will be identified as Scenic and Recreational affording the least protection. Note the actual number of protected miles is 40 with five miles of Huntington Creek being on private land being reflected in the tables.

Alternative 5 – Recommend rivers with low cost for management that are consistent with other Federal wild and scenic studies and which have limited negative impact to community economic development.

Eight segments with fish ORVs (54 miles) would be found suitable, the effects on outstandingly remarkable fish values are discussed in Alternative 3.

The 8 segments with fish ORVs (46 miles) determined not suitable for wild and scenic designation would be released from Wild and Scenic River interim protection and the effects on outstandingly remarkable fish values as discussed in Alternative 2 would apply. There are no reasonably foreseeable water projects on segments that have outstandingly remarkable fish values (see Table 3.12.5).

This alternative protects 531 total miles of stream of which 54 miles have fish ORVs (Table 3.3c.2). The majority of the 531 miles will be identified as Wild affording the greatest protection. The majority of Alternative 5 Fish ORV miles will also be Wild (Table 3.3c.2) affording the greatest protection. It should be remembered that in many cases this will be a duplication of protection with many Wild segments being located in designated Wilderness or Research Natural Areas.

Alternative 6 – Recommend river segments recognized by public groups that represent a diversity of river systems in Utah and those that face future threats.

In Alternative 6, 12 segments with fish ORVs (74 miles) would be found suitable and effects on outstandingly remarkable fish values as discussed in Alternative 3 would apply.

The four segments with fish ORVs (26 miles) determined not suitable for wild and scenic designation would be released from Wild and Scenic River interim protection and the effects on outstandingly remarkable fish values as discussed in Alternative 2 would apply. There are no reasonably foreseeable water projects on segments that have outstandingly remarkable fish values (see Table 3.12.5).

This alternative protects 442 total miles of stream of which 74 miles have fish ORVs (Table 3.3c.2). The majority of the 442 miles will be identified as Wild affording the greatest protection. The majority of Alternative 6 Fish ORV miles will be Scenic (Table 3.3c.2) protecting segments that may not be currently protected because of other designations. All river segments with fish as an ORV and that are identified as Scenic are selected in this alternative. Alternative 6 protects just over half of the miles that have fish as an ORV and are classified as Recreational. The miles with Fish as an ORV and are classified as Wild miles drop from the total available of 20 to 9 being selected under this alternative. All of the non-selected sections currently have other protective designations like Research Natural Area, Wilderness, or are identified as being in inventoried Roadless areas.

Alternative 7 – Recommend river segments that reflect the broad range of public comments and emphasize specific suitability factors.

In Alternative 7, two segments with fish ORVs (28 miles) would be found suitable and effects on

outstandingly remarkable fish values as discussed in Alternative 3 would apply.

The 14 segments with fish ORVs (72 miles) determined not suitable for wild and scenic designation would be released from Wild and Scenic River interim protection and the effects on outstandingly remarkable fish values as discussed in Alternative 2 would apply. None of these 14 segments determined not suitable have reasonably foreseeable proposed water projects on them (See Alternative 4).

This alternative protects 108 total miles of stream of which 28 miles have fish ORVs (Table 3.3c.2). The majority of the 108 miles, 74, will be identified as Wild affording the greatest protection. The majority of Alternative 7 Fish ORV miles will be Scenic (Table 3.3c.2) protecting segments that may not be currently protected because of other designations. Alternative 7 protects just over one third of the miles that have fish as an ORV and are classified as Recreational. The miles with Fish as an ORV and are classified as Wild miles drop from the total available of 20 to 4 being selected under this alternative.

3.3d Wildlife Values

Introduction

The Wildlife ORVs are applied to river segments that contain the following: Wildlife values may be judged on the relative merits of either terrestrial or aquatic wildlife populations or habitat, or a combination of these conditions.

a. Populations. The river, or area within the river corridor, contains nationally or regionally important populations of indigenous wildlife species. Of particular significance are species considered to be unique, and/or populations of federal or state listed or candidate threatened, endangered, or sensitive species. Diversity of species is an important consideration and could, in itself, lead to a determination of outstandingly remarkable.

b. Habitat. The river, or area within the river corridor, provides exceptionally high quality habitat for wildlife of national or regional significance, and/or may provide unique habitat or a critical link in habitat conditions for federal or state listed or candidate threatened, endangered, or sensitive species. Contiguous habitat conditions are such that the biological needs of the species are met. Diversity of habitat is an important consideration and could, in itself, lead to a determination of outstandingly remarkable. (FSH 1909.12, Sec. 82.14a).

This section discusses the affected environment and environmental impacts on outstandingly remarkable Wildlife values. Refer to Wildlife (Terrestrial) Resources, Section 3.13 for a description of impacts on terrestrial wildlife resources in general, including threatened, endangered, candidate, sensitive, and management indicator species.

Detailed information for Section 3.3d came from Appendix A – Suitability Evaluation Reports, Summary of Outstanding Remarkable Values.

Affected Environment

There are 86 segments being considered statewide of which 19 have wildlife as an ORV (233 miles). The information in Table 3.3d.1 was derived from Appendix A – Suitability Evaluation Reports.

Table 3.3d.1. Description of Wildlife ORVs by forest.

Eligible River Segment	Miles	Classification	Segment Suitable in Alternatives			
24 segment	Ashley National F s of which 10 have					
Ashley Gorge Creek	10	Wild	3			
Good wildlife habitat exists due to the diversity of veg peregrine falcon. The corridor serves as an escape r raptors. It has potential for bats. The segment is valu bottom and within the corridor provide habitat for dee	oute for deer and elk able habitat for bobo	c. This segment also prov cat, cougar, and bear. The	ides important habitat for			
Black Canyon	10	Wild	3, 5			
This area provides extremely important habitat for ra lion and bear also inhabit the corridor. The upper por						
Green River	13	Scenic	3, 5, 6, 7			
sagebrush in the upland areas. These habitat-types provide excellent habitat for a high diversity of species including waterfowl, shorebirds, migratory birds, raptors, big game, small mammals (including bats), and water adapted mammals such as beaver and river otter. The Green River is the major source of water as well as riparian and wetland vegetation important for hiding, nesting, and foraging cover in this arid region. The steep cliffs provide nesting habitat for species such as raptors, swallow, small mammals, insects, and reptiles. Due to the topography and inaccessibility, these habitats have remained in an almost pristine condition. Diversity of species for the corridor is high since the diversity of habitats is also high, especially when compared to the surrounding xeric landscape. Several wildlife species that have been documented or are expected to occur in the corridor are considered briefly here. This is not intended to be an exhaustive list but to provide some insight into species diversity within the corridor or adjoining habitats include Canada geese, eared grebes, gadwalls, mallards, cinnamon teal, northern shovelers, pintails, Wilson's phalarope, long-billed curlews, sandhill cranes, and great blue herons. In addition to species like the bald eagle, golden eagle and peregrine falcon, several other species of raptors have been observed within the corridor including rough-legged hawks, red-tailed hawks, American kestrels, turkey vultures, prairie falcons, ospreys, and great horned owls. A number of passerines common to the intermountain west are expected to occur within the corridor at various times of the year. Including many migratory neo-tropical species. Known nesters in woodland or sagebrush types in the upland areas along the river include mourning doves, common nighthawks, kingbirds, wrens, mountain bluebirds, and western meadowlarks. Other birds include the Virginia's warbler, loggerhead shrike, black-throated gray warbler, burrowing owl, pinyon jay, and sage sparrow. Bighorn sheep, mule						
Lower Dry Fork Creek	7	Recreational	3			
This area is important summer range and travel corrithe steep rugged bedrock areas of the side tributaries the limestone caves and outcrops, and a wide variety owl habitat exists within the corridor, and bird popula National Forest boundary on to land administered by	s and bears can be f y of birds occur. The tion diversity is high.	found along this segment corridor has diverse ripa Note: The Wildlife Value	. There is potential for bats in rian vegetation. Flammulated			
Lower Main Sheep Creek	4	Recreational	3, 5			
This area has one of the highest diversity of Neotrop for Rocky Mountain bighorn sheep and deer. Bats fo for bat roosting.						
Middle Main Sheep Creek	5	Recreational	3, 5			
The Townsend's Big-Eared Bat is located in the Big canyon with a known variety of at least twelve specie also provides habitat for Neotropical birds.						
Reader Creek	6	Scenic	3, 5, 6			
Wildlife communities at this elevation are composed the willows along the banks of this segment at certai time ago and are stable or slowly increasing. The rip and song sparrows. The watercourses cross through mountain goats.	n times of the year. F arian vegetation also	Ptarmigan were released provides habitat for Neo	in the Uinta Mountains some tropical birds, i.e., Lincolns			

Eligible River Segment	Miles	Classification	Segment Suitable in Alternatives
South Fork Ashley Creek	15	Scenic	*
This segment provides high value summer range for through potential lynx habitat. There is a high potent within the watercourse corridor. In addition, Pine Ma corridor during summer months.	tial for amphibians in	the numerous potholes g	geologic/hydrologic features
Upper Uinta River, including Gilbert Creek, Center Fork, and Painter Draw	40	Wild	3, 5, 6, 7
The watercourses have a "high" rating for winter rang sheep, deer, elk, moose, beaver, raptors, grouse, an high elevation area. Bear are found in the lower port is potential goshawk habitat in the lower portion.	d pine martin. Picas	s, ground squirrels, and m	armots are also found in this
Upper Yellowstone Creek, including Milk Creek	33	Wild	5, 6
The watercourses have a "high" rating for winter and sheep. Valuable summer range exists for deer, elk, end of the watercourses. There is a large population the mid-section of each watercourse. Bear frequent to in the lower portions. There is potential goshawk ha	and moose, as well a n of beaver and a hig the lower portions of	as picas, ground squirrels h potential for amphibian the drainage. Lincoln sp tions.	and marmots in the upper s, ptarmigan, and moose in
•	of which 0 have Wi	Idlife as an ORV.	
	ishlake National Fo of which 2 have Wil		
Fish Creek	15	Wild (4.3 mi.); Recreational (10.5 mi.)	3, 5, 7
Dense riparian vegetation along with an intact waters upper watershed as the Fish Creek Research Natura human intervention but still retains the important con important habitat for neotropical and resident avifaur	al Area. The lower p aponents to sustain e	ortion of the watershed have been been been been been been been be	as been impacted more by entire watershed provides
Pine Creek/Bullion Falls	4	Wild	5
Pine Creek flows support a quality riparian habitat zo Falls) is designated as a Research Natural Area.	one along its course.	The upper portion of the	watershed (above Bullion
	nti-La Sal National of which 1 has Wil		
Fish Creek and Gooseberry Creek	21	Scenic (17.05 mi.); Recreational (3.6 mi.)	4, 6
Upper Fish Creek contains the largest breeding popul described as an "outstanding example of good riparia Forest Service Lands in Utah). Good riparian habitat Flycatchers can be found from the inlet into Scoffield especially "good riparian habitat" is one of the rarest land cover. However, 75% of Utah's bird species use of this, 54 species of birds have been observed in Fi of willow dominated habitat at least 100 meters wide unique and contributes to its outstanding value as wi including beavers, black bear, mule deer, and elk. Th provides excellent habitat for elk parturition and rear summer and fall habitat for mule deer and elk, includ for habitat, and bear frequent the corridors of the wa	an management" (19 , as found in the Upp Reservoir to the cor habitat types in Utaf e riparian habitat to n sh Creek during the and more than 500 Idlife habitat. Upper he variety of vegetati ing. The area also pr ling habitat for fawning	98 Southwestern Willow ber drainage, is important offluence with Gooseberry of and currently occupies I rest, forage, water, migrat breeding season. Fish Cr meters long. This is one of Fish Creek contains num on, remoteness and large ovides very high quality,	Flycatchers Surveys on U.S. for this species. Willow Creek. Riparian habitat, ess than 1% of the state's te and/or winter. As evidence eek contains extensive tracts of the attributes that make it erous mammalian species e size of the Fish Creek area relatively undisturbed,
4 segments o	Uinta National For of which 0 have Wil		
	atch-Cache Nationa of which 6 have Wi		
East Fork Smith's Fork: Red Castle Lake to Trailhead	12	Wild	3, 5

Eligible River Segment	Miles	Classification	Segment Suitable in Alternatives				
ptarmigan also inhabit the corridor. No threatened of habitat for the following sensitive species: wolverine large ungulates, and habitats are good. Unique spec people look for.	, Canada lynx, and b	oreal owl. Diversity of wi	Idlife species, including four				
Henry's Fork: Henry's Fork Lake to Trailhead	8	Wild	3, 5, 6				
Diversity of wildlife species, including four large ungulates and habitats are good. Unique species such as the ptarmigan and reintroduced big horn sheep are attractions people look for. No threatened, endangered, or sensitive species have been identified in the corridor, although habitat is available for wolverine, Canada lynx, boreal owl, goshawk, and great gray owl, all sensitive species. Deer, elk, moose and Rocky Mountain big horn sheep inhabit the area. Habitat for mountain goats is also present. Smaller species include pika and ptarmigan.							
Middle Fork Beaver Creek: Beaver Lake to Confluence with East Fork Beaver Creek11Wild (6.9 mi.); Scenic (4.2 mi.)3, 5, Scenic (4.2 mi.)							
Diversity of wildlife species, including four large ungureintroduced big horn sheep are attractions people to identified in the corridor, although habitat is available sensitive species. Deer, elk, moose and rocky moun present. Smaller species include pika and ptarmigar	ook for. No threatene for wolverine, Cana Itain big horn sheep	ed, endangered, or sensit da lynx, boreal owl, gosha	ive species have been awk, and great gray owl, all				
Thompson Creek: Source to Hoop Lake Diversion	5	Wild	5				
Diversity of wildlife species, including four large ungu reintroduced big horn sheep are attractions people lo		re good. Unique species	such as the ptarmigan and				
West Fork Beaver Creek: Source to Forest Boundary	10	Wild (4.6 mi.); Scenic (5.5 mi.)	3, 5, 6				
Diversity of wildlife species, including four large ungu reintroduced big horn sheep are attractions people lo identified in the corridor, although habitat is available sensitive species. Deer, elk, moose and rocky moun present. Smaller species include pika and ptarmigar	ook for. No threatene for wolverine, Cana Itain big horn sheep	ed, endangered, or sensit da lynx, boreal owl, gosha	ive species have been awk, and great gray owl, all				
Willard Creek	4	Scenic	3, 5				
The cottonwoods in the river corridor offer prime hab inaccessibility the habitat can be considered a refuge			species. Because of its				

*Segment(s) only occur in Alternatives 1 and 2

Table 3.3d.2. Miles of segments with Wildlife ORVs found suitable by alternative and classification.

		Alternatives						
Segments with Wildl	ife ORVS	1	2	3	4	5	6	7
Total Segments	19	0	0	14	1	15	8	3
Total Miles	233	0	0	156	21	180	142	68
Recreational Miles	31	0	0	27	4	20	4	11
Scenic Miles	65	0	0	33	17	33	46	13
Wild Miles	138	0	0	96	0	128	93	44

Environmental Consequences

See Table 3.1.1 for restriction to activities within stream corridors based on classification. Refer to Table 3.1.2 for a list of basic assumptions.

Section 3.3d addresses one issue:

Issue 4 – Designation offers long-term protection of resource values. The measurement indicators are: miles of river by Wild, Scenic, and/or Recreational classification and the analysis of the impacts to Wildlife ORVs by river.

Alternative 1 – No action, maintain eligibility of all river segments.

All 86 river segments (840 miles) would continue to be managed as eligible for their potential inclusion into the National System, and the Forest Service would continue to use its existing authorities to protect free flow, water quality, recommended classification, and wildlife ORVs (see Table 3.1.2 for description of interim management). Of these 86 segments, wildlife ORVs would be preserved in 19 river segments or 233 miles of stream. Wildlife may be adversely affected by the projects of others for which the Forest Service has no or limited authority (e.g., development of a federal dam, or licensing of a hydropower plant). If these projects were built they could change outstandingly remarkable wildlife values. Protection under eligibility on some segments will allow vegetation to progress towards climax. As it progresses, some habitat will be less suitable for wildlife species and more suitable for others.

Alternative 2 – No rivers recommended.

In this alternative a determination would be made that all 86 segments (840 miles) are found not suitable and released from Wild and Scenic River interim protection. Of these 86 segments, wildlife ORVs occur in 19 river segments or 233 miles of stream. Protection of river values would continue to be managed by existing laws and regulations and standards provided in Forest Plans. Choosing this alternative would not in itself initiate any changes to outstandingly remarkable wildlife values nor would it provide any additional protection for outstandingly remarkable wildlife values on the forest.

Over time, depending on area management standards, large-scale projects like dams, water projects and other activities such as timber harvest and road building could be approved for some segments, affecting outstandingly remarkable wildlife values. The combined effect of reasonably foreseeable water projects if managed to change the free-flow would be 3 segments, a total of 45 miles of stream (see Table 3.12.5).

Many segments will not be affected by water development projects or other large-scale activities and here outstandingly remarkable wildlife values will generally remain the same. Existing laws and regulations and Forest Plan standards would continue to be followed. Segments without water resource potential, or in extremely rugged, inaccessible areas, may remain undeveloped. Additionally, the approximately 366 miles of segments which are located in Wilderness and Research Natural Areas will generally remain unaffected. Again protection from activities will allow vegetation to progress towards climax. As it does some habitat will become less suitable for some wildlife species and more suitable for others.

Alternative 3 – Recommend rivers that best represent Utah ORVs while having the least affect on existing or reasonably foreseeable future water resources projects and other developmental activities.

Under Alternative 3, 14 rivers segments with wildlife ORVs (156 miles) would be determined suitable for designation. Those segments would continue to receive interim protection (the effects of which are explained in Alternative 1 analysis), and could be congressionally designated. Congressional action would protect segments from all federally assisted water development projects that would adversely affect a river's free flowing condition, water quality, or Wildlife ORVs, and require a comprehensive river management plan be developed within three years of designation to protect free flow and Wildlife ORVs.

The five segments (78 miles) with Wildlife ORVs determined not suitable for wild and scenic designation would be released from interim protection (see Table 3.1.1) and effects on outstandingly remarkable wildlife values as discussed in Alternative 2 would apply. Segments determined not suitable that have proposed water projects on them which could change current outstandingly remarkable wildlife values (see Table 3.12.5). Under this alternative, most planned water projects might be able to move forward, and the change in outstandingly remarkable wildlife values is expected.

Alternative 4 – Recommend rivers that best represent Utah ORVs that could be adversely affected by existing or reasonably foreseeable future water resources projects and other developmental activities.

In this alternative, one segment with a wildlife ORV (21 miles) would be found suitable for designation. The effects on outstandingly remarkable wildlife values are discussed in Alternative 3.

The 18 segments (212 miles) with Wildlife ORVs determined not suitable for wild and scenic designation would be released from interim protection (see Table 3.1.1) and effects on outstandingly remarkable wildlife values as discussed in Alternative 2 would apply. No segments determined not suitable have reasonably foreseeable water projects on them which could change current outstandingly remarkable wildlife values (see Table 3.12.5). Under this alternative, most planned water projects may not be able to move forward, and related changes in outstandingly remarkable wildlife values are not expected.

Alternative 5 – Recommend rivers with low cost for management that are consistent with other Federal wild and scenic studies and which have limited negative impact to community economic development.

Fifteen segments with wildlife ORVs (180 miles) would be found suitable. The effects on outstandingly remarkable wildlife values are discussed in Alternative 3.

The 4 segments with wildlife ORVs (53 miles) determined not suitable for wild and scenic designation would be released from interim protection and the effects on wildlife values as discussed in Alternative 2 would apply. Segments determined not suitable that have proposed water projects on them could change current outstandingly remarkable wildlife values (See Table 3.12.5).

Alternative 6 – Recommend river segments recognized by public groups that represent a diversity of river systems in Utah and those that face future threats.

In this alternative, 8 segments with wildlife ORVs (142 miles) would be found suitable and effects on outstandingly remarkable wildlife values as discussed in Alternative 3 would apply.

The 11 segments with wildlife ORVs (91 miles) determined not suitable for wild and scenic designation would be released and the effects on outstandingly remarkable wildlife values as discussed in Alternative 2 would apply. No segments determined not suitable have reasonably foreseeable water projects on them which could change current outstandingly remarkable wildlife values (see Table 3.12.5). Under this alternative, most planned water projects may not be able to move forward, and related changes in outstandingly remarkable wildlife values are not expected (Table 3.12.5).

Alternative 7 - Recommend river segments that reflect the broad range of public comments and emphasize specific suitability factors.

In this alternative, 3 segments with wildlife ORVs (68 miles) would be found suitable and effects on outstandingly remarkable wildlife values as discussed in Alternative 3 would apply.

The 16 segments with wildlife ORVs (165 miles) determined not suitable for wild and scenic designation would be released and the effects on outstandingly remarkable wildlife values as discussed in Alternative 2 would apply. Segments determined not suitable that have proposed water projects on them could change current outstandingly remarkable wildlife values (See Table 3.12.5).

3.3e Historic and Cultural Values Introduction

The Historic, Cultural, and/or Pre-history ORVs are applied to river segments that contain the following: The river, or area within the river corridor, contains important evidence of occupation or use by humans. Sites may have national or regional importance for interpreting history or prehistory.

a. History. Site(s) or feature(s) associated with a significant event, an important person, or a cultural activity of the past that was rare or one-of-a-kind in the region. A historic site or feature, in most cases, is 50 years old or older.

b. Pre-history. Sites may have unique or rare characteristics or exceptional human interest value; represent an area where a culture or cultural period was first identified and described; may have been used concurrently by two or more cultural groups; or may have been used by cultural groups for rare sacred purposes. (FSH 1909.12, Sec. 82.14a)

Detailed information for Section 3.3e came from Appendix A – Suitability Evaluation Reports, Summary of Outstandingly Remarkable Values.

Affected Environment

Twenty of the wild and scenic river study areas possess outstandingly remarkable cultural values and historic values totaling 244 miles. See Table 3.3e.1 for a list of those river segments with outstandingly remarkable Historic or Cultural values.

Table 3.3e.1. River segments with Historic and/or Cultural ORVs by forest. (This information came from Appendix A – Suitability Evaluation Reports).

Eligible River Segment	Miles	Classification	Segment Suitable in Alternatives					
	Ashley National For which 9 have Histo							
Ashley Gorge Creek	10	Wild	3					
Historic: Red Pine Trail is an historic transportation route. Evidence of an old trail along canyon bottom, with several historic mining sites and writings on boulders. The springs in the lower area were used as water sources during early settlement days.								
Cart Creek Proper	ek Proper 10 Scenic 5							
Cultural: Archaic, Fremont and late prehistoric sites (granary and rock shelters) have been located near the creek. The sites are eligible for listing to the National Register.								
Carter Creek	16	Scenic	5					
Historic: The historic Carter Military Pass Road cross evident. The upper portion of the drainage is also a s Conservation Corps. Cultural: Archaic, Fremont and late prehistoric sites of National Register. The Carter Creek granary at the n significant rock shelters and storage features within the	significant historic dis exist within the corrid nouth of the creek is	trict for work and facilities lor. Some of these sites a a significant archaeologic	accomplished by the Civilian re eligible for listing to the					
Garfield Creek	17	Wild	5, 6					
Cultural: There are prehistoric sites (archaic, Fremor	nt and late prehistorio	c) in the upper lakes regio	n of Garfield Creek.					
Green River	13	Scenic	3, 5, 6, 7					
Historic: John Wesley Powell's journeys down the Gu and description of the West. His campsites at Little H expedition. The large Ponderosa trees in Powell's ph and other accounts list the types of activities that tran information provide a wealth of interpretive and educ (John Wesley Powel camping sites) that are current	Hole and Red Creek of notos at Little Hole ar nspired while the par ational opportunities	can be identified from the e still living and help loca ty was camped in those lo . The watercourse corrido	photographs of the te his campsite. The diaries ocations. These events and or contains sites or features					

Eligible River Segment	Miles	Classification	Segment Suitable in Alternatives
been designated as a National Historic Landmark. T trapping, and homesteading. Cultural: An incredible number of prehistoric sites ex working on a cultural resource district for the Daven of Little Hole in this designation. Multiple time period many sites in excellent condition. The Hayes Site co Fremont people of 700 to 1500 years ago placed in prehistoric, and historic cultures. The watercourse co provides one of the best examples of a culture or riv features that are currently listed in, or are eligible for Historic Landmark.	kist along this section port Draw area and for ls are represented ar ontained storage pits them. The watercour orridor represents "te er-related event in th	of the river. The Bureau ormally asked the Forest ad a variety of site types h still filled with the maize a rse corridor has Paleo-Ino xtbook" examples of the e Region. The watercour	of Land Management is Service to include their portion have been recorded, with and other plant matter the dian, archaic, Fremont, late- above mentioned cultures and se corridor contains sites or
Lower Dry Fork Creek	7	Recreational	3
Historic: There are old irrigation canals and remnant activities and sheep use are evident throughout the Forest boundary on to land administered by the Burd Cultural: Cultural resources are significant, with use eligible for listing. Members of the Ute Tribe used the known. Note: The Cultural Value does not extend to	segment. Note: The eau of Land Manager s by archaic, Fremon e area during the 194	Historic Value does not e ment (BLM). t and prehistoric peoples l0s and 1950s. Current u	extend beyond the National . Several important sites are se by Native Americans is
Pipe Creek	6	Scenic	5
Cultural: Archaic, Fremont and late prehistoric sites on the National Register. Current Native American u		I inventoried. Some of the	ese sites are eligible for listing
Shale Creek and Tributaries	10	Wild	5, 6
Historic: Historic themes include water supply system and Crescent Reservoirs and Dams are located in the Cultural: There are large numbers of prehistoric sites	ne upper headwaters	•	J.
West Fork Rock Creek, including Fish Creek	13	Wild	5
Historic: The historic Rhodes Cabin and Mine exist	within the corridor. Th	e mine dump and mine a	adits remain in good condition.
10 segments of	Dixie National Fore f which 3 have Histo		
Cottonwood Canyon – (Located on Dixie NF, but administered by Fishlake NF)	6	Wild	*
Cultural: The area has been used intermittently by N	lative Americans and	pioneers.	·
Slickrock Canyon – (Located on Dixie NF, but administered by Fishlake NF)	2	Wild	5
Cultural: The area has been used intermittently by N is a cabin near the beginning of the Long Neck Trail			
The Gulch – (Located on Dixie NF, but administered by Fishlake NF)	2	Recreational	3, 5
Cultural: The area has been used intermittently by N	lative Americans and	pioneers.	
	Fishlake National Fo f which 1 has Histor		
Fish Creek	15	Wild (4.3 mi.); Recreational (10.5 mi.)	3, 5, 7
Prehistoric/Historic: Near the headwaters, Fish Cree discovered in Fish Creek, but the only sizeable mine site of two hydroelectric power plants that supplied t fluctuated, so the creek was supplemented with wat by Charles Skoogaurd who later built the Fish Lake and Clear Creek. Evidence exists that the area of F recently by the Utes.	e was the Trappers' F he Kimberly commur er from other creeks Lodge. There was a	Pride Lode was above Fis hity with electricity. The v via a steel and wood pen sizeable sawmill near the	h Creek. Fish Creek was the olume of water in Fish Creek stock. These plants were built e confluence of Fish Creek
	nti-La Sal National f which 5 have Histo		

Eligible River Segment	Miles	Classification	Segment Suitable in Alternatives
Chippean and Allen Canyons	21	Scenic: Chippean Canyon (2.6 miles); Recreational: Allen Canyon (19 miles)	*
Cultural: Evidence suggests these canyon areas were Ute, and European-American cultures, although the cliff dwellings, granaries, rock art, and open air pueb forest, particularly during the Pueblo I period (A.D. 7/ formative period of the Ancestral Puebloan culture. east and may provide important data on prehistoric so prehistory. Many of these sites are eligible for the Na prehistory. Ninety sites have been documented with to the Forest boundary are Ute allotment lands that to but are visited occasionally by land owners. Numero Current Native American uses are few in these cany	majority of sites date lo sites in these cany 00-900). Sites from Culturally, these sites ocial interaction, ecc ational Register of Hi in the ¼ mile buffer; were occupied during us additional sites ar	to the Ancestral Puebloa yons are indicative of high this period are important s exhibit ties toward the Monomy, and other aspects storic Places and may yie 70 sites are of Ancestral the early 1900s; these la e known to exist immedia	an era. Ancestral Puebloan a altitude occupation of the for understanding the early Mesa Verde core area to the of Ancestral Puebloan eld important information about Puebloan affiliation. Adjacent ands are no longer occupied,
Hammond Canyon	10	Scenic	3, 6
Cultural: Hammond Canyon has prehistoric archaeo Historic period use by European-Americans and Ute important village with two-story buildings, prehistoric are many more sites that remain undocumented with Pueblo III period and include cliff dwellings, isolated Ancestral Puebloan culture. None of the sites exhibit above the stream channel and are related to mesa to documented sites are generally considered eligible to in the South Cottonwood Watershed Archaeological Register is evidence of National significance, then th important to understanding prehistory in the area and Criterion D. These sites are important components of large village in Hammond Canyon with community in social integration commonly associated with the Cha positively identified to the west of Comb Ridge. This and the Red Knobs and Cottonwood Falls community processes developing in the area as early as the late. There is may be gathering of sumac, pine nuts, etc. The significance of these resources, therefore, is import interpretive potential, indicating a high cultural value	s. Recent work in the road segments, and in the canyon. Docu- granaries, rock art si evidence of hydraul op farming, not rivere o the National Regisi District nomination. ese sites exceed loc d are eligible for listir of the Mesa Verde re- tegrative features (rr ico Regional system. village provides an in ies along South Cott e A.D. 800s. There is in the lower elevation portant at both local a	e canyon has added eigh a great kiva indicative of umented prehistoric sites tes, open air habitation si ic agriculture. Most of the me adaptations. Site inte ter of Historic Places and If eligibility for listing or a al significance. These sin g on the National Registe gions archaeological her bads and great kiva) sugg Elements of the Chacoa mportant link between the onwood Wash and provice s White Mesa Ute Indian as of the segment by men	t prehistoric sites including an a community center. There largely date to the Pueblo I- ites, and other facets of the e documented sites are high egrity is generally good. The are currently being included ctual listing on the National tes may contribute information er of Historic Places under itage. The identification of the gests local and regional scale an Regional System are not e Milk Ranch Point community des evidence of complex social tribal land in the river corridor. nbers of the Navajo Nation.
Lower Dark Canyon, including Poison Canyon, Deadman Canyon, and Woodenshoe and Cherry Canyons	41	Wild	5, 6
Cultural: Evidence from Woodenshoe and Lower Da are numerous prehistoric sites ranging from artifact s art, and open air sites in Woodenshoe and Lower Da particularly during the late A.D. 1100s. Culturally, th prehistoric social interaction, economy, and other as to the National Register of Historic Places and may y within the ¼ mile buffer. These resources are not st environment (e.g., topography). Several resources h segment has high cultural values.	scatters to cliff dwellin ark Canyon are indica ese sites exhibit ties pects of late Ancestr vield important inform rongly associated wit	ngs. Ancestral Puebloan ative of high altitude occu toward the west and may al Puebloan prehistory. M nation about prehistory. M th the stream segments, I	cliff dwellings, granaries, rock pation of the forest, / provide important data on lany of these sites are eligible lany of the resources are out rather the general canyon
Miners Basin (Placer Creek)	2	Recreational	*
Historic: Historical mining operations (buildings, mine Miners Basin at one time supported a community of operations.			
Upper Dark, Horse Pasture, Peavine & Kigalia Canyons in Upper Dark Canyon	26	Recreational	5, 6
Cultural: Ample evidence from Upper Dark Canyon s numerous prehistoric sites ranging from artifact scatt Register of Historic Places and may yield important i period sites and Ancestral Puebloan sites. There is American use of the canyon for livestock and early o history and the settlement of San Juan County. Mos strongly associated with the stream segments, but ra	ters to cliff dwellings. nformation about pre a Historic period cult il extraction activities at of the resources ar	Many of these sites are chistory. Temporally, the ural landscape related to a. The Scorup cattle oper e within the ¼ mile buffer	eligible to the National re are well preserved Archaic early 20 th century European- ration is significant in local . These resources are not

Eligible River Segment	Miles	Classification	Segment Suitable in Alternatives					
Puebloan occupations in this area reach elevations exceeding 7,600 feet and represent prehistoric agricultural adaptations to high altitudes that are not found on surrounding BLM lands and few places in the region, such as Mesa Verde National Park. Early and Middle Archaic period sites found in this area contain cultural deposits that are of high research value for understanding this poorly understood period of prehistory. Several resources have significant research and interpretive potentia suggesting this river segment has high cultural values.								
Wasatch-Cache National Forest 33 segments of which 2 have Historic/Cultural ORVs.								
Blacks Fork: Confluence of West Fork and East Fork to Meeks Cabin Reservoir	3	Recreational	*					
Historic: The privately owned Old Blacks Fork Comm hacking operations in the Uintas were river related s ORV achieved by character, size, and condition of th Historic Places.	ince the rivers were t	the means of moving the	timbers downstream. The					
West Fork Smiths Fork: Source to Forest Boundary	14	Wild (4 mi.); Scenic (10 mi.)	3					
Historic: The Hewinta Guard Station is a historically Suicide Park Grave site is also in the corridor. The r There are some groups of up to five cabins. A relati- structures is a significant remnant of the tie hack era and number of tie hack cabins, the graves in Suicide for the National Register of Historic Places, makes the	emains of several tie vely well-preserved s and is eligible for the Park, the historic rate	e hack cabins are upstrea splash dam is related to th e National Register of His nger cabin, and the eligib	m from the guard station. te cabins. This complex of toric Places. The presence ility for at least some of these					

* Segment(s) only occur in Alternatives 1 and 2

Table 3.3e.2. Miles of segments with Historic / Cultural ORVs found suitable by alternative and classification.

Segments with Hi				Al	ternatives	;		
Cultural OR	/S	1	2	3	4	5	6	7
Total Segments	20	0	0	7	0	12	6	2
Total Miles	244	0	0	71	0	171	117	28
Recreational Miles	70	0	0	20	0	39	26	11
Scenic Miles	68	0	0	33	0	45	23	13
Wild Miles	107	0	0	18	0	87	68	4

Environmental Consequences

See Table 3.1.1 for restriction to activities within stream corridors based on classification. Refer to Table 3.1.2 for a list of basic assumptions.

Section 3.3d addresses one issue:

Issue 4 – Designation offers long-term protection of resource values. The measurement indicators are: miles of river by Wild, Scenic, and/or Recreational classification and the analysis of the impacts to Historic and Cultural ORVs by river.

Alternative 1 – No action, maintain eligibility of all river segments.

The nature of this proposed undertaking will not affect archaeological or historic sites. Archaeological and historic sites are protected from looting, vandalism, and development by The National Historic Preservation Act; The Historic Sites Act of 1935; The Antiquities Act of 1906; and The Archaeological Resources Protection Act (ARPA).

In this alternative, all 86 river segments (840 miles) would continue to be managed as eligible for their

potential inclusion into the National System, and the Forest Service would continue to use its existing authorities to protect free flow, water quality, recommended classification, and historic / cultural ORVs (see Table 3.1.2 for description of interim management). Of these 86 segments, outstandingly remarkable historic / cultural values would be protected in 20 river segments or 244 miles of stream.

Alternative 2 – No rivers recommended.

The nature of this proposed undertaking will not affect archaeological or historic sites. Archaeological and historic sites are protected from looting, vandalism, and development by The National Historic Preservation Act; The Historic Sites Act of 1935; The Antiquities Act of 1906; and The Archaeological Resources Protection Act (ARPA).

In this alternative, a determination would be made that all 86 segments (840 miles) are found not suitable and released from Wild and Scenic River interim protection. Of these 86 segments, historic / cultural ORVs occur in 20 river segments or 244 miles of stream. Protection of river values would continue to be managed by existing laws and regulations and standards provided in Forest Plans. Choosing this alternative would not in itself initiate any changes to outstandingly remarkable historic / cultural values nor would it provide any additional protection for outstandingly remarkable historic / cultural values on the National Forests in Utah.

Under Alternative 2, existing laws and regulations would still be in place, however, heritage sites would be threatened at current rates from potential development and an increasing threat over time from motorized access. Over time, depending on area management standards, large-scale projects like dams, water projects and other activities such as timber harvest and road building could be approved for some segments, affecting outstandingly remarkable historic / cultural values. No reasonably foreseeable water projects affect stream segments with outstandingly remarkable historic/cultural values (see Table 3.12.4).

Most segments will not be affected by water development projects or other large-scale activities and the related outstandingly remarkable historic / cultural values will generally remain the same. Existing laws and regulations and Forest Plan standards would continue to be followed. Segments without water resource potential, or in extremely rugged, inaccessible areas, may remain undeveloped. Additionally, the approximately 366 miles of segments which are located in Wilderness and Research Natural Areas will generally remain unaffected.

Impacts Common to Alternatives 3, 4, 5, 6, 7

There will be no ground disturbing activities associated with this project. Regardless of which alternative is selected, the nature of this proposed undertaking will not affect archaeological or historic sites. Archaeological and historic sites are protected from looting, vandalism, and development by The National Historic Preservation Act; The Historic Sites Act of 1935; The Antiquities Act of 1906; and The Archaeological Resources Protection Act (ARPA).

All alternatives protect historic, prehistoric, and cultural resources. However, designation and development of comprehensive river management plan will provide added protection through: likelihood of additional cultural surveys; development of an interpretive plan that would lead to improved cultural awareness and protection; and prohibition of dams and additional limitations on roads, stream crossings, motorized use, and mineral entry.

The following number of segments with historic / cultural ORVs would be found suitable:

- In Alternative 3, 7 river segments (71 miles).
- In Alternative 4, 0 river segments (0 miles).

- In Alternative 5, 12 river segments (171 miles).
- In Alternative 6, 6 river segments (117 miles).
- In Alternative 7, 2 river segments (28 miles).

Those segments found suitable would continue to receive interim protection (the effects of which are explained in Alternative 1 analysis), and could be congressionally designated. Congressional action would protect segments from all federally assisted water development projects that would adversely affect a river's free flowing condition, water quality, or historic / cultural ORVs, and require a comprehensive river management plan be developed within three years of designation to protect free flow and historic / cultural ORVs.

The following number of segments with historic / cultural ORVs would be determined not suitable for wild and scenic designation:

- In Alternative 3, the 13 river segments (173 miles).
- In Alternative 4, 20 river segments (244 miles).
- In Alternative 5, 8 river segments (73 miles).
- In Alternative 6, 14 river segments (127 miles).
- In Alternative 7, 18 river segments (216 miles).

The segments determined not suitable would be released from interim protection (see Table 3.1.1) and effects on outstandingly remarkable historic / cultural values as discussed in Alternative 2 would apply.

3.3f Geologic and Hydrologic Values _____

Introduction

This section will first define and describe the Geologic and Hydrologic Outstandingly Remarkable Values (ORVs) of the study river segments. Then this section will discuss which streams in this study may be recommended for suitability in each alternative and then relate the affects of those recommendations to these stream related values. The Geologic and Hydrologic ORVs have been combined in this discussion and will be referred to as Geologic/Hydrologic ORVs.

The Geologic/Hydrologic ORVs are applied to stream segment corridors that contain an example of a geologic and/or hydrologic feature, a process or phenomena that is rare or unique to the region, or an outstanding example of a commonly occurring feature. The feature may be in an unusually active stage of development, represent a "textbook" example and/or represent a rare or unique combination of geologic or hydrologic landforms or features (erosional, volcanic, glacial, drainage patterns, etc.). The outstandingly remarkable Hydrologic values include exceptional water quality, unique regimes, critical hydrological related values, etc. (FSH 1909.12 Chapter 80).

Detailed information for Section 3.3f came from Appendix A – Suitability Evaluation Reports, specifically information from the physical descriptions of the river segments and the Summary of Outstandingly Remarkable Values.

Affected Environment

Outstandingly remarkably Geologic/Hydrologic values are found within 19 of the 86 river segment corridors. There are 231 river miles with a Geologic/Hydrologic ORV out of the 840 miles of river miles being studied. The National Forests in Utah described the Geologic/Hydrologic ORV to include river corridors with exceptional examples of: waterfalls; faulting and uplift, erosional and depositional glacial features such as U-shaped valleys, lateral and end moraines, glacial lakes, hummocky terrain, and heavily incised outwash plains; erosional and depositional landforms related to previous flooding events; karst

systems that include sinkholes, caves, and underground drainage, and artesian groundwater springs complexes, there are also instances of a collapsed salt dome and lava tubes in these stream corridors. These streams flow through many geologic formations including Missippian Limestone, Weber Sandstone, Uinta Mountain Quartzite, the upper Jurassic Morrison Formation, through the Jurassic-Triassic Glen Canyon Group (Navajo, Kayenta, Wingate) to the Triassic Chinle Formation, the Mancos shale, Dakota sandstone, Morrison formation, Summerville formation, Entrada sandstone, Chinle and Moenkopi sandstone formations.

Table 3.3f.1 lists the river segments, classification, mileage, and describes the outstandingly remarkable Geologic/Hydrologic ORVs by Forest. Table 3.3f.2 lists the river segments by classification with total mileage for all the alternatives.

Table 3.3f.1. River segments with Geologic/Hydrologic ORVs (this information was provided by the Forests and can also be found in Appendix A – Suitability Evaluation Reports).

Eligible River Segment	Miles	Classification	Segment Suitable in Alternatives								
Ashley National Forest 24 segments of which 8 have Geologic/Hydrologic ORVs											
Ashley Gorge Creek	10	Wild	3								
The upper portion of this segment flows between steep colluvial slopes underlain by Mississippian limestone. There are numerous palisade cliffs with talus piles beneath. There is active down slope movement of the colluviums, probably by creep. The stream at the bottom constantly removes material, thus keeping the slope movement active. Much of the valley bottom is filled with alluvium and glacial outwash, with numerous benches and debris flows below the side slopes. As opposed to the outwash, which is composed of Uinta Mountain quartzite, the slope wash is composed of material derived from the Morgan and Weber formations. The slope wash has built terraces and side valley fans which stand well above the glacial outwash. Flash floods carry sediment into the stream channels, but the numerous boulders in the material inhibits deep cutting. The lower gorge has exceedingly steep canyon sides and vertical cliffs, underlain by the Weber Sandstones. The vertical nature of these slopes is caused by the "jointing" in the Weber formation. In the process of down cutting the valleys, the stream also undercut the bottoms of the canyon thus removing support from the overlying rock. The already existing "joint sets" create natural planes of weakness for rocks to fracture, break and fall. Thus, the process of canyon formation is accompanied by very impressive and spectacular rock falls. Whitewater and high flows occur in spring with snow and ice thaws. Duration of high flows is dependent on snow pack and summer storms. High flows and the rugged nature of the land provide the adventurous with unforgettable experiences. However, due to the isolation and rugged nature of the gorge, easy access is not possible The springs in the lower portion of the gorge are charged by water entering a large karst system connected to the Dry Fork, Brownie Canyon, and other drainage. This limestone karst system (sinkholes, caves, and underground drainage) provides a significant amount of water for the Vernal Municipal Watershed. Water discharged fro											
Black Canyon	10	Wild	3, 5								
Black Canyon10Wild3, 5Black Canyon begins on a nearly level plateau formed in the Bishop Conglomerate. It is an erosional surface that developed in a depositional environment prior to uplifting and down cutting of the Uinta Mountains. The colluviums of the Bishop Conglomerate overlay the lithology of other formations, including Mississippian limestones. The canyon bottoms are open and rounded at the weakly-dissected headwater area. There is little or no dissection of the side slopes, and few secondary tributaries exist. There are small meandering streams in the bottom, but they are not actively cutting or gulling at present. There are many sections that are intermittently dry, due to water entering or sinking in the underlying karst limestones system. The lower portion of this segment consists of exceedingly steep canyon sides and vertical cliffs underlain by Weber Sandstones. The vertical nature of these slopes is caused by "jointing" in the Weber 											
Lower Dry Fork Creek	7	Recreational	3								

Eligible River Segment	Miles	Classification	Segment Suitable in Alternatives							
Lower Dry Fork flows through a glacial outwash bottom with all bottom. The outwash is predominantly quartzite of the Uinta Mo wash has built terraces and side valley fans which stand well al channel, and gullies have resulted where vegetation has been are common in this segment. Over 200 feet of alluvium and out Canyon bottom. The eastern canyons lack this fill and are muct underground karst system is filled, and flows only through the m below Upper Dry Fork and reduces the duration of flows in Low recharged karst systems. Much of the water entering the karst Geologic/Hydrologic Value is the only value rated "High" that ex the Bureau of Land Management.	buntain group, but limes bove the glacial outwas removed by fire and he wash near the canyon in narrower than Dry Fo nonth of June in most y ver Dry Fork. Flows in th system flows undergrou	stone colluvial, and debris als h. Flash floods carry sedime avy summer storms. High int mouth has filled and broader rk. Lower Dry Fork only flows ears. Water is diverted into t his segment are dependent c und to the Ashley Creek Drai	so occur. The slope ant into the stream tensity summer storms ned the Dry Fork s after a large he Mosby Cannel on spring melt and nage. Note: The							
Middle Main Sheep Creek	5	Recreational	3, 5							
Middle Main Sheep Creek has high-altered stream morphology due to flooding and debris flows. Flash flooding occurred in the 1960's from an ice jam that dammed water and then failed. In the 1980's, a large debris flow came out of Mahogany Draw, scoured the stream, and washed out the road in numerous places. The stream itself is relatively confined in a very steep canyon comprised of steep bedrock cliffs. Faulting has created some of the most spectacular bedrock exposures, and the area is part of the Sheep Creek National Geological Area. Big Spring within this segment contributes flows to the drainage, as is part of an underground karst system.										
Reader Creek	6	Scenic	3, 5, 6							
This segment descends through a broad low relief upper glacia ground moraine and wet meadows. Wet meadows dominate thi meadow areas. These meadows are former lakes filled in by se wet meadow stream reaches. As the stream moves laterally ac corridor exhibits an excellent geomorphic example of glaciation surface, and lateral moraines along the watercourse corridor. T glaciation and hydrologic actions.	is segment, and numered adiments following glaci ross the meadow, large , both scour and depos	ous seeps and springs are lo ation. Organic soils are foun e chunks of bank are undercu ition. There are natural wate	ocated adjacent to the d along much of the ut. The watercourse rfalls, bedrock at the							
South Fork Ashley Creek	15	Scenic	*							
South Fork Ashley Creek15Scenic*South Fork Ashley Creek is located in a glaciated valley. Meadows occur along the drainage in the lower portion of the segment. These meadows have not been glaciated; rather they are filled in lakebeds from glacial melt. Shale outcrops of the Uinta Mountain Quartzite occur at the head of the drainage, and considerable cutting and erosion is taking place. Uinta Mountain Quartzite underlies the broad tree covered drainages. In addition to the mainstream channels through the canyon bottoms, there are numerous areas of underflow with short intermittent channels. The gross shape of the landform was probably formed during Browns Park time with minor modifications, such as the formation of the stone streams during the ice age. This area was not glaciated, but large ice sheets did cover much of the area. Meadows are dominant features in areas where they formed behind bedrock constrictions, and in areas where former lakes were filled in following melting of ice sheets. These meadows are extremely wet and boggy all or most of the year and have perched water tables. Runoff is high and disturbed soils are deposited in stream channels by overland flows during summer thunderstorms and late spring snowmelt periods. Headcuts and gullies are localized near stream channels where livestock grazing and watering have been excessive. The dominant process occurring in these meadows is a slow buildup of organic material, leaching of iron from the Uinta Mountain quartzite, and slow lateral migration of the stream channels with accompanying bank caving. These areas are snowbound by early November and sometimes earlier. Diverse glaciated features exist within the watercourse corridor, i.e., Lake Wilde, other alpine lakes, unaltered streams, lateral moraines, scour, hummocky frost boreal, landslides, and a fault at the head of Lakeshore Basin. The watercourse corridor is classified as a "refe										
Upper Yellowstone Creek, including Milk Creek	33	Wild	5, 6							
The main drainages are characterized by a relatively broad glad moraine and outwash, and a few wet meadows, seeps and spri inner gorges cut deep into the underlying quartzite bedrock. In	ings. Throughout are th	in hummocky ground morain	es and outwash, with							
Upper Uinta River, including Gilbert Creek, Center Fork and Painter Draw	40	Wild	3, 5, 6, 7							
The watercourses are located on the floor of the higher cirques polished bedrock. In most areas, the till is very thin, but it can b sediment in this segment, except where there are shale outcrop from the glaciations. The broad glaciated basins below tree line exhibit a well-developed drainage pattern. The streams flow thr dry meadows on the hummocks, and conifer-covered areas on and wet meadows in the Uinta Mountains, and consists predom many benches with bedrock outcrops of the Uinta Mountain qua cohesion and steep stream gradients have combined to form the deposited in the wider glacial bottom below. The wider canyon characterized by thin veneer of hummocky ground moraine and valley walls of lateral moraines. Wet meadows, seeps and sprir length, the streams have cut a gorge in the quartzite bedrock be	e quite thick where glad os. There are numerous occur in hummocky gr ough three landform fe- the larger hummocks. In iniantly of riparian featu artzite. Frost action is a te V-shaped valley. The bottom below the above d outwash, which is loca- ngs are located in the w	ciers have scoured out pocket s small lakes in the upper are ound moraine along the glac atures in this area: wet meac The unit contains most of the ures. The V-shaped canyons ctive along the stream cours e coarse material eroded fror e-described steep V-shaped ated below moderately steep ide canyon bottom. Through	ets. There is not much ea, with bedrock lips cial valley bottoms that dows in the swales, e larger glacial lakes a at mid elevation have es where the low n these slopes is canyon is to very steep glacial out much of the							

Eligible River Segment	Miles	Classification	Segment Suitable in Alternatives							
flowing through the till and others where they are flowing over the	bedrock.									
Dixie National Forest 10 segments of which 3 have Geologic/Hydrologic ORVs										
North Fork Virgin River	1	Scenic	3, 5, 6, 7							
The North Fork of the Virgin River begins at Cascade Falls, a spring that is fed by Navajo Lake through underground lava tubes and limestone solution channel. The river flows down the south face of the Markagunt Plateau through high elevation landscapes of Jurassic and Cretaceous sediment deposits, with extensive viewsheds and examples of stream erosion in Utah. The upper portions of the watershed are located amidst the pink cliffs of the Virgin River rim.										
Pine Creek	8	Wild	3, 5, 7							
Pine Creek is a small, fast running creek that flows down a narrow tree lined canyon in the Box-Death Hollow Wilderness know as "The box". The creek is predominantly a step-pool system that carves its way through the Escalante Monocline and into Navajo Sandstone. Pine Creek is part of the Escalante River System which is noted for colorful canyon walls composed of layers of limestone, siltstone and sandstone. The geologic record contained in these layers speaks volumes about past history of the area. Weathering and erosion have created a variety of unique features within the canyon.										
Moody Wash	5	Wild	3, 5, 6							
Moody Wash's close connectivity to a shallow alluvial groundwater table as well as its regular inundation by flood events play a primary role in the support of the riparian and aquatic ecosystem. The mainstem of Moody Wash from its beginning approximately 1 mile above the Racer Canyon confluence to near the Forest boundary is considered a mid-elevation, transitional reach characterized by regular upwelling and downwelling of surface flow. Because of these conditions, this kind of system is particularly sensitive to human disturbances such as dams, diversions, and groundwater pumping. Moody Wash is unique to other semi-arid streams in southwest Utah in that it is a rare system that has not been impaired by these common kinds of disturbances, and is still intact and functioning. In addition, Moody Wash is unique to the majority of other stream systems in southwest Utah draining into the Virgin River Basin in that it is dominated by volcanic geology versus the more typical sedimentary limestone and sandstone well known to the area.										
Fishlak 5 segments of which 0	e National Forest have Geologic/Hydro	logic ORVs								
Manti-La 10 segments of which 4	Sal National Forest have Geologic/Hydro	ologic ORVs								
Mill Creek Gorge	3	Wild	5							
The watercourse descends through five different formations in formation, Summerville formation, and Entrada sandstone). Th sandstone formations. This geology is dipping to the west, with middle canyon area has moderately steep valley bottoms, while At mid elevation, the channel crosses bench lands and drops a channel is rocky with steep gradients in the headwaters and the	e terminus of the water the western edges alc the lower canyon area gain along moderately	course ends in the Navajo, (ong a collapsed salt dome (S as are within narrow and stee steep gradients over sandsto	Chinle and Moenkopi panish Valley). The ep sandstone canyons.							
Roc Creek	9	Wild	3, 5							
Jurassic Morrison Formation. The sequence continues through the Triassic Chinle Formation at the Forest boundary at the low The canyon follows fault lines between two collapsed salt dome River Canyon area. The channel gradient is uniform for most of	Roc Creek descends through a geologic sequence beginning at the Forest boundary at the upper end of the canyon in the upper Jurassic Morrison Formation. The sequence continues through the Jurassic-Triassic Glen Canyon Group (Navajo, Kayenta, Wingate) to the Triassic Chinle Formation at the Forest boundary at the lower end. Massive sandstone cliffs vary from 1,500 to 1,800 feet in height. The canyon follows fault lines between two collapsed salt domes (Sinbad Valley and Paradox Valley), and terminates in the Dolores River Canyon area. The channel gradient is uniform for most of its length, with moderate gradients. Considerable alluvium has been deposited within the canyon due to uniformity of gradient. Faulting and erosion has created patterns of ledges, benches and slick rock									
Hammond Canyon	10	Scenic	3, 6							
Hammond Canyon incises the eastern side of the Elk Ridge An influenced by the dominant fracture patterns of the rocks in the Ridge trend NW-SE, as does the northern lobe of Hammond Ca canyon was probably heavily influenced by east-west trending is cut walls. In some places erosional remnants have produced s canyon goes from late Pennsylvanian through the Triassic. Lat dunes) with contrasting ponderosa pine are located in the easter portion of the canyon has extensive exposures of white Cedar I	area. Most of the cany anyon. The location of faults. The canyon is u pires and fins hundreds rge expanses of the aed ern (lower) portion of Ha	vons coming off the southeas the stream forming the south p to approximately 1,000 fee s of feet high. The stratigrap olian Wingate formation (larg ammond Canyon. The north	stern portion of Elk hern lobe of the et deep, with steeply hy exposed in the ge rounded fossil sand							
Upper Dark Canyon	26	Recreational	5, 6							

Eligible River Segment	Miles	Classification	Segment Suitable in Alternatives						
These canyons are located on the northwestern flank of the Elk Ridge Anticline. The stratigraphic section shown goes from the Upper Pennsylvanian through the Triassic, with several prominent unconformities. The canyons are generally oriented northwest-southeast, probably due to the dominant fracture pattern in the area. Abandoned uranium mines are present along the upper canyon rims where they meet Elk Ridge. The uranium deposits are in the Moss Back Member of the Chinle Formation, where an unconformity overlies the Moenkopi Formation. These canyons contain the most striking example of the white Cedar Mesa sandstone with dark green vegetation in the area, which produces one of the most characteristic features of Dark Canyon. The bottom of the canyon also contains green vegetation (grass, sagebrush, and mountain brush), contrasted with most of the canyon country in the area. In the area of the intersection of Peavine Canyon with Dark Canyon, the Cedar Mesa has weathered to form spires, fins, and arches.									
Uinta 4 segments of which 1	National Forest I has Geologic/Hydrol	ogic ORVs							
Little Provo Deer Creek	3	Recreational	3, 6, 7						
Cascade Springs is a big perennial spring complex that significantly augments water flows to the stream, and has interesting geological and hydrologic characteristics. The springs form an unusual environment for the area. Several levels of naturally developed cascading pools with clear spring waters and wetlands are inhabited by a wide variety of flora (cattails, watercress, and wildflowers) and fauna. This is a very unusual environment for the area. The springs' cool riparian setting makes them a popular attraction, and an interpretive site has been developed here because of this character. Cascade Springs was developed in the 1980's as an environmental education site and is a popular attraction for local users. Its boardwalks, bridges, paved paths, and interpretive signing make this unusual setting a very pleasant and popular destination. Educational groups use the springs as a teaching site, and it is a designated wildlife viewing area.									
Wasatch-C 33 segments of which	ache National Forest 3 have Geologic/Hydr								
Left, Right, and East Forks Bear River	13	Wild	3, 6						
The stream originates from intensively glaciated headlands and floodplains, braided reaches, forests, and meadows at its lower shaped valleys formed by the northward movement of Pleistoco in the upper basins of the Left and Right Hand Forks of the Bea glacial trough shaped valleys.	r elevations. These two ene glaciers from their o	forks of the Bear lie in textbo origins at higher elevations.	ook classic narrow U- The geological setting						
Little Cottonwood Creek	8	Recreational	3						
The geologic landscape in this segment is that of a heavily glad offer an excellent example of past glaciations. As background v									
Logan River	19	Recreational	3, 6						
In broad scale, the entire river corridor presents an unparalleled carbonate stratigraphy of the west flank of the Bear River Rang corridor which contains the geologically-interesting meanders of course of the river are some of the karst features, notably Ricks and undoubtedly many more remain to be discovered. Ordovic preserved fucoidal structures (fossilized casts of ancient worm west end of the corridor, lake terrace gravel deposits of prehists of a lake with enormous significance in the Great Basin. Well- several road cuts along the corridor, some of which also show g * Segment(s) only occur in Alternatives 1 and 2	ye. A myriad of smaller of the Logan River. The s Springs Cave, Logan cian quartzite strata nea borrows which appear oric Lake Bonneville pe defined faults and shear	geologic features fall within e geological features most ap Cave, and Wind Cave. Othe r Right Fork contain unusua like seaweed mats frozen in rch above the river bed and r zones cut and displace the	the confines of the oparent along the er caves also exist, lly well formed and the stone). At the mark the upper level sedimentary strata in						

 Table 3.3f.2. Stream Segment Miles with Geologic/Hydrologic ORVs by Wild, Scenic, or

 Recreational Classification by Alternative (Source: Appendix A – Suitability Evaluation Reports and List of Rivers)

RV	Classification	Miles in Alt. 1 & 2	Miles in Alt. 3	Miles in Alt. 4	Miles in Alt. 5	Miles in Alt. 6	Miles in Alt. 7
logic/ ogic O	Recreational	68	42	0	31	48	1
Geologic/ Hydrologic ORV	Scenic	32	17	0	7	17	1
I	Wild	131	95	0	108	91	48
	Totals	231	154	0	146	156	50

Environmental Consequences

Impacts to the 86 Wild and Scenic study segments will be discussed in terms of which stream segments will be recommended as suitable and not suitable by alternative, the implications of managing those stream segments free-flowing condition and ORVs, and the expected impacts to those segments found not suitable by alternative.

Classification of the stream segments describes the existing level of development within the stream corridor and also relates to how National Forest System lands within suitable stream corridors will be managed in the future. See Table 3.1.1 for restrictions to activities within stream corridors based on classification of suitable stream segments.

For Alternatives 1 through 7, each alternative selects a different set of stream segments and has different implications for the future management of activities within the 86 Wild and Scenic study segment corridors. Refer to Table 3.1.2 for a list of basic assumptions about how each alternative may influence Forest management and activities allowed within these stream corridors.

The effects analysis in Section 3.3f will address one issue:

Issue 4 – Designation offers long-term protection of resources values. The measurement indicator for the long-term protection of stream related Geologic/Hydrologic ORVs is miles of river by Wild, Scenic, and Recreational classification. Miles of river with Geologic/Hydrologic ORVs by alternative will also be used to analyze the possible impacts to the stream related ORVs that may result if streams are not recommended for suitability.

The information used in this analysis is from Appendix A – Suitability Evaluation Reports, Summary of ORV and physical description of the river segment sections.

General Environmental Impacts

Table 3.3f.3 lists the stream segments with Geological/Hydrological ORVs and mileages by alternative (source information from Appendix A – Suitability Evaluation Reports). The list of segments and mileages from this table and the list of streams by classification in Table 3.3f.2 will be used in combination to discuss the impacts of Alternatives 3 through 7 on the ORV. Stream segments selected in an alternative may be found suitable and managed to protect the Geologic/Hydrologic ORVs and free-flowing condition within the Wild and Scenic River system.

Stream segments determined not suitable would not be managed to protect the ORVs or the free-flowing condition within the wild and scenic river system. Geologic/Hydrologic ORVs may be impacted by this lack of protection due to large-scale projects that change the landscape such as mining, road building, or water resource development projects. The impacts of these landscape changing activities are related to development within the stream corridor and can be managed to limit the impacts to the free-flowing condition and the river related ORVs, except for instance of water development projects. If a stream segment is determined not suitable under the Wild and Scenic River Act, there is no other protection available to protect the free-flowing condition of a stream. The free-flowing condition is crucial to sustain a Geologic/Hydrologic ORV. Therefore, stream segments with Geologic/Hydrologic ORVs that are not suitable, which are also identified as having reasonable foreseeable water development projects related to them may be impacted by those water projects. Stream segments that fall into this category will be listed in the following alternative discussions, please see Table 3.12.4 for the complete list of all the ORVs that may be impacted by reasonably foreseeable water developments.

Alternative 1 – No action, maintain eligibility of all river segments.

In Alternative 1, Table 3.3f.2 shows that all of the 231 miles of river with Geologic/Hydrologic ORVs would be managed by the Forest Service to protect as eligible for inclusion into the Wild and Scenic River system to maintain the free-flowing condition, the ORVs, and classification criteria (see Tables 3.1.1 and 3.1.2). The stream segments would continue to be managed based on the classification criteria for 131 miles of Wild, 32 miles of Scenic, and 68 miles of Recreational river (see Table 3.3f.2); free-flowing condition and related ORVs may be adversely affected by projects of others for which the Forest Service has no or limited authority over (e.g., development of a Federal dam or hydroelectric power plant).

Eligible Segments with Geologic / Hydrologic ORVs	Miles	Class.	Segment Found Suitable in Alternatives	Miles by Alt. 3	Miles by Alt. 4	Miles by Alt. 5	Miles by Alt.6	Miles by Alt. 7
			Ashley National	Forest				
Ashley Gorge Creek	10	Wild	3	10	0	0	0	0
Black Canyon	10	Wild	3, 5	10	0	10	0	0
Lower Dry Fork Creek	7	Rec.	3	7	0	0	0	0
Middle Main Sheep Creek	5	Rec.	3, 5	5	0	5	0	0
Reader Creek	6	Scenic	3, 5, 6	6	0	6	6	0
South Fork Ashley Creek	15	Scenic	0	0	0	0	0	0
Upper Yellowstone Creek, including Milk Creek	33	Wild	5, 6	0	0	33	33	0
Upper Uinta River, including Gilbert Creek, Center Fork and Painter Draw	40	Wild	3, 5, 6, 7	40	0	40	40	40
Total Miles by Alternative for th	he Ashley I	National Fo	orest	78	0	94	79	40
			Dixie National	Forest			•	
North Fork Virgin River	1	Scenic	3, 5, 6, 7	1	0	1	1	1
Pine Creek	8	Wild	3, 5, 7	8	0	8	0	8
Moody Wash	5	Wild	3,5,6	5	0	5	5	0
Total Miles by Alternative for th	ne Dixie Na	ational For	est	14	0	14	6	9
			Manti-La Sal Natio	nal Forest		•	•	
Mill Creek Gorge	3	Wild	5	0	0	3	0	0
Roc Creek	9	Wild	3, 5	9	0	9	0	0
Hammond Canyon	10	Scenic	3, 6	10	0	0	10	0
Upper Dark Canyon	26	Rec.	5, 6	0	0	26	26	0
Total Miles by Alternative for th	ne Manti-La	a Sal Natio	onal Forest	19	0	38	36	0
			Uinta National	Forest				
Little Provo Deer Creek	3	Rec.	3, 6, 7	3	0	0	3	1
Total Miles by Alternative for the	ne Uinta Na	ational For	rest	3	0	0	3	1
		w	asatch-Cache Nati	onal Forest				
Left, Right, and East Forks Bear River	13	Wild	3, 6	13	0	0	13	0
Little Cottonwood Creek	8	Rec.	3	8	0	0	0	0
Logan River (Lower)	19	Rec.	3, 6	19	0	0	19	0
Total Miles by Alternative for th	ne Wasatcl	n-Cache N	ational Forest	40	0	0	32	0
Total Miles of Stream with Geologic/Hydrologic ORVs:	231	Total Mi Alternati	les of Stream by ve:	154	0	146	156	50

Table 3.3f.3. Stream segments with Geologic/Hydrologic ORVs by Alternative.

Rivers which are determined eligible or suitable for the National System through agency planning

processes (Section 5(d)(1) study rivers) are not protected from proposed hydroelectric facilities or other federally assisted water resources projects; because the protection afforded by Section 7(b) of the Act does not apply to Section 5(d)(1) study rivers. However, the managing agency should, within its authorities, protect the free-flowing values and ORVs which make the river eligible or suitable (http://www.rivers.gov/publications/q-a.pdf).

There may also be road construction associated with mining activities that may be restricted due to a no action decision. These streams with Geologic/Hydrologic ORVs have been identified as having the potential mining or oil and gas potential within the corridor: Lower Dry Fork, Pine Creek, Left, Right and East Forks Bear River, Hammond Canyon, Moody Wash and Roc Creek (for more detailed information about these projects see Section 3.6, Mineral Resources, and Appendix A – Suitability Evaluation Reports). Stream segments with Geologic/Hydrologic ORVs are not related to any reasonably foreseeable water projects. Please refer to Table 3.12.4 to see the entire list of all of the potential water development projects.

Stream segments with Geologic/Hydrologic ORVs are not related to any reasonably foreseeable water projects. Please refer to Table 3.12.4 to see the entire list of all of the potential water development projects.

Alternative 2 – No rivers recommended.

In Alternative 2, Table 3.3f.2 shows that all of the 231 miles of river with Geologic/Hydrologic ORVs would not be protected by the Forest Service to maintain the free-flowing condition, the ORVs, and the classification criteria (see Table 3.1.1 and 3.1.2). Therefore all of the reasonably foreseeable future large-scale or landscape changing projects would not be further restricted within these stream corridors (these types of projects include water development projects, mining activities, and road construction). These river segments would continue to be managed under Forest Plan direction, regulations and law, and any future projects would be analyzed in a separate, site-specific NEPA document.

There are no new transportation corridors identified within any of the streams segment corridors that have Geologic/Hydrologic ORVs. There may be localized road building associated with potential timber management projects on these segments with Geologic/Hydrologic ORVs: Reader Creek, Lower Dry Fork, South Fork Ashley Creek, Black Canyon, North Fork Virgin River, Upper Dark Canyon, and Roc Creek (for more detailed information about these projects see Section 3.11 – Timber Resources and Appendix A – Suitability Evaluation Reports).

There may also be road construction associated with mining activities. These streams with Geologic/Hydrologic ORVs have been identified as having the potential mining or oil and gas potential within the corridor: Lower Dry Fork, Pine Creek, Left, Right and East Forks Bear River, Hammond Canyon, Moody Wash and Roc Creek (for more detailed information about these projects see Section 3.6 – Mineral Resources, and Appendix A – Suitability Evaluation Reports). Stream segments with Geologic/Hydrologic ORVs are not related to any reasonably foreseeable water projects. Please refer to Table 3.12.4 to see the entire list of all of the potential water development projects.

Alternative 2 would allow for the most impacts to stream related ORVs to occur. This alternative would ensure access and the removal of restrictions related to Wild and Scenic River management for development of water projects, mining, oil and gas activities, and road building activities within the stream corridors with Geologic/Hydrologic ORVs.

Alternative 3 – Recommend rivers that best represent Utah ORVs while having the least affect on existing or reasonably foreseeable future water resources projects and other

developmental activities.

In Alternative 3, Table 3.3f.2 shows that 154 miles of river with Geologic/Hydrologic ORVs would be found suitable in the National System to maintain the free-flowing condition, the Geologic/Hydrologic ORVs, and classification criteria (see Table 3.1.1 and 3.1.2). Free-flowing condition and related ORVs may be adversely affected by projects of others for which the Forest Service has no or limited authority over (e.g., development of a Federal dam or hydroelectric power plant). The stream segments would continue to be managed based on the classification criteria for 95 miles of Wild, 17 miles of Scenic, and 42 miles of Recreational river (see Table 3.3f.2). Rivers which are determined eligible or suitable for the National System through agency planning processes (Section 5(d)(1) study rivers) are not protected from proposed hydroelectric facilities or other federally assisted water resources projects; because the protection afforded by Section 7(b) of the Act does not apply to Section 5(d)(1) study rivers. However, the managing agency should, within its authorities, protect the free-flowing values and ORVs which make the river eligible or suitable (http://www.rivers.gov/publications/q-a.pdf).

In Alternative 3, 77 miles of river with Geologic/Hydrologic ORVs would be determined not suitable. Therefore all of the reasonably foreseeable future large-scale or landscape changing projects would not be further restricted within these stream corridors (these types of projects include water development projects, mining activities, and road construction). These river segments would continue to be managed under Forest Plan direction, regulations and law, and any future projects would be analyzed in a separate, site-specific NEPA document.

Mill Creek Gorge is the only stream segment that has a road right of way or an easement related to it that has a Geologic/Hydrologic ORV. There may also be road construction associated with mining activities. There are streams with Geologic/Hydrologic ORVs that have been identified as having the potential mining or oil and gas potential within the corridor (Lower Dry Fork Creek, Pine Creek, Moody Wash, Roc Creek, Hammond Canyon, Left, Right, and East Forks Bear River and Little Cottonwood Canyon). There are no streams identified with any reasonably foreseeable water projects.

Alternative 4 – Recommend rivers that best represent Utah ORVs that could be adversely affected by existing or reasonably foreseeable future water resources projects and other developmental activities.

In Alternative 4, Table 3.3f.2 shows that there are no river segments with Geologic/Hydrologic ORVs. Therefore, no river segments with Geologic/Hydrologic ORVs would be found suitable to maintain the free-flowing condition, the ORVs, and classification criteria (see Table 3.1.1 and 3.1.2). Free-flowing condition and related ORVs may be adversely affected by projects of others for which the Forest Service has no or limited authority over (e.g., development of a Federal dam or hydroelectric power plant). Rivers which are determined eligible or suitable for the National System through agency planning processes (Section 5(d)(1) study rivers) are not protected from proposed hydroelectric facilities or other federally assisted water resources projects; because the protection afforded by Section 7(b) of the Act does not apply to Section 5(d)(1) study rivers. However, the managing agency should, within its authorities, protect the free-flowing values and ORVs which make the river eligible or suitable (http://www.rivers.gov/publications/q-a.pdf).

In Alternative 4, 231 miles of river segments with Geologic/Hydrologic ORVs would be determined not suitable. Therefore all of the reasonably foreseeable future large-scale or landscape changing projects would not be further restricted within these stream corridors (these types of projects include water development projects, mining activities, and road construction). These river segments would continue to be managed under Forest Plan direction, regulations and law, and any future projects would be analyzed in a separate, site-specific NEPA document.

Alternative 5 – Recommend rivers with low cost for management that are consistent with other Federal wild and scenic studies and which have limited negative impact to community economic development.

In Alternative 5, Table 3.3f.2 shows that 146 miles of river with Geologic/Hydrologic ORVs would be found suitable to maintain the free-flowing condition, the ORVs, and classification criteria (see Table 3.1.1 and 3.1.2). Free-flowing condition and related ORVs may be adversely affected by projects of others for which the Forest Service has no or limited authority over (e.g., development of a Federal dam or hydroelectric power plant). The stream segments would continue to be managed based on the classification criteria for 108 miles of Wild river, 7 miles of Scenic river, and 31 miles of Recreational river (see Table 3.3f.2). Rivers which are determined eligible or suitable for the National System through agency planning processes (Section 5(d)(1) study rivers) are not protected from proposed hydroelectric facilities or other federally assisted water resources projects; because the protection afforded by Section 7(b) of the Act does not apply to Section 5(d)(1) study rivers. However, the managing agency should, within its authorities, protect the free-flowing values and ORVs which make the river eligible or suitable (http://www.rivers.gov/publications/q-a.pdf).

In Alternative 5, 85 miles of river with Geologic/Hydrologic ORVs would be determined not suitable. Therefore all of the reasonably foreseeable future large-scale or landscape changing projects would not be further restricted within these stream corridors (these types of projects include water development projects, mining activities, and road construction). These river segments would continue to be managed under Forest Plan direction, regulations and law, and any future projects would be analyzed in a separate, site-specific NEPA document.

There are right of ways or easements that may be associated with new transportation corridors identified on the Mill Creek Gorge and Roc Creek stream segment corridors that have Geologic/Hydrologic ORVs in Alternative 5. There are no reasonably foreseeable timber projects planned within these stream corridors, so no timber harvest related road building is expected on these segments with Geologic/Hydrologic ORVs.

There may also be road construction associated with mining activities. These streams with Geologic/Hydrologic ORVs have been identified as having the potential mining or oil and gas potential within the corridor: Lower Dry Fork, Left, Right and East Fork Bear River, and Hammond Canyon (for more detailed information about these projects see Section 3.6 – Mineral Resources and Appendix A – Suitability Evaluation Reports). These are no stream segments with Geologic/Hydrologic ORVs that are related to reasonably foreseeable water projects.

Alternative 6 – Recommend river segments recognized by public groups that represent a diversity of river systems in Utah and those that face future threats.

In Alternative 6, Table 3.3f.2 shows that 156 miles of river with Geologic/Hydrologic ORVs would be found suitable in the National System to maintain the free-flowing condition, the ORVs, and classification criteria (see Table 3.1.1 and 3.1.2). Free-flowing condition and related ORVs may be adversely affected by projects of others for which the Forest Service has no or limited authority over (e.g., development of a Federal dam or hydroelectric power plant). The stream segments would continue to be managed based on the classification criteria for 91 miles of Wild river, 17 miles of Scenic river, and 48 miles of Recreational river (see Table 3.3f.2). Rivers which are determined eligible or suitable for the National System through agency planning processes (Section 5(d)(1) study rivers) are not protected from proposed hydroelectric facilities or other federally assisted water resources projects; because the protection afforded by Section 7(b) of the Act does not apply to Section 5(d)(1) study rivers. However,

the managing agency should, within its authorities, protect the free-flowing values and ORVs which make the river eligible or suitable (<u>http://www.rivers.gov/publications/q-a.pdf</u>).

In Alternative 6, 75 miles of river with Geologic/Hydrologic ORVs would be determined not suitable. Therefore all of the reasonably foreseeable future large-scale or landscape changing projects would not be further restricted within these stream corridors (these types of projects include water development projects, mining activities, and road construction). These river segments would continue to be managed under Forest Plan direction, regulations and law, and any future projects would be analyzed in a separate, site-specific NEPA document.

There are no new transportation corridors identified within any of the streams segment corridors that have Geologic/Hydrologic ORVs. There are right of way claims and easements associated with the Logan River and Little Provo Deer Creek segments. There are no reasonably foreseeable timber projects proposed for any segment with Geologic/Hydrologic ORVs. There may be road construction associated with mining activities. These streams with Geologic/Hydrologic ORVs have been identified as having the potential mining or oil and gas potential within the corridor: Moody Wash, Hammond Canyon, Left, Right and East Fork Bear River (for more detailed information about these projects see Section 3.6 – Mineral Resources and Appendix A – Suitability Evaluation Reports). There are no streams with Geologic/Hydrologic ORVs are related to reasonably foreseeable water projects.

Alternative 7 - Recommend river segments that reflect the broad range of public comments and emphasize specific suitability factors.

In Alternative 7, Table 3.3f.2 shows that 50 miles of river with Geologic/Hydrologic ORVs would be found suitable to maintain the free-flowing condition, the ORVs, and classification criteria (see Table 3.1.1 and 3.1.2). Free-flowing condition and related ORVs may be adversely affected by projects of others for which the Forest Service has no or limited authority over (e.g., development of a Federal dam or hydroelectric power plant). The stream segments would continue to be managed based on the classification criteria for 48 miles of Wild river, 1 mile of Scenic river, and 1 mile of Recreational river (see Table 3.3f.2). Rivers which are determined eligible or suitable for the National System through agency planning processes (Section 5(d)(1) study rivers) are not protected from proposed hydroelectric facilities or other federally assisted water resources projects; because the protection afforded by Section 7(b) of the Act does not apply to Section 5(d)(1) study rivers. However, the managing agency should, within its authorities, protect the free-flowing values and ORVs which make the river eligible or suitable (http://www.rivers.gov/publications/q-a.pdf).

In Alternative 7, 181 miles of river with Geologic/Hydrologic ORVs would be determined not suitable. Therefore all of the reasonably foreseeable future large-scale or landscape changing projects would not be further restricted within these stream corridors (these types of projects include water development projects, mining activities, and road construction). These river segments would continue to be managed under Forest Plan direction, regulations and law, and any future projects would be analyzed in a separate, site-specific NEPA document.

There is a right of way for a transportation corridor identified along the Little Provo Deer Creek segment which has Geologic/Hydrologic ORVs, but this segment is classified as Recreational there would be minimal restrictions associated with this existing road. There are no proposed timber projects on any of the segments found suitable in Alternative 7 so there will not be any conflicts with road building. There may also be road construction associated with mining activities. One segment, Pine Creek has the Geologic/Hydrologic ORV and has also been identified as having the potential mining or oil and gas potential within the corridor (for more detailed information about these projects see Section 3.6 – Mineral Resources and Appendix A – Suitability Evaluation Reports). There are no projects with Geologic/Hydrologic ORVs that are associated with reasonably foreseeable water developments.

3.3g Ecological Values ____

Introduction

While no specific national evaluation guidelines have been developed for the "other similar values" category, assessments of additional river-related values consistent with the foregoing guidance may be developed, including, but not limited to, hydrology, paleontology, and botany resources. (FSH 1909.12, Sec. 82.14a) Forests in Utah universally identified ecological values in their assessments, referring to them with different terminology including; Other Similar Values, Ecology, Ecological, and Wildlife/Ecology. For the purposes of this analysis they will all be referred to as Ecological values.

This section discusses the affected environment and environmental impacts on outstandingly remarkable ecological values. Ecological values include components of fish, wildlife, and plants. For a description of impacts on threatened, endangered, candidate, sensitive, and management indicator species refer to: Section 3.4 – Botanical Resources, Section 3.5 – Fish and Other Aquatic Species, and Section 3.13 – Wildlife (Terrestrial) Resources.

Detailed information for Section 3.3g came from Appendix A – Suitability Evaluation Reports, Summary of Outstandingly Remarkable Values.

Affected Environment

Twenty-seven river segments (223 miles) possess outstandingly remarkable ecological values.

Table 3.3g.1 summarizes the ecological values from Appendix A – Suitability Evaluation Reports. It also provides a list of segments with ecological ORVs as well as mileage, classification, whether or not they are in an area that offers some protections by an other type of designation (Wilderness, Research Natural Area (RNA)), and suitability by alternative.

Eligible Segment	Miles	Classification	Ecological Value Referred to in SER as:	Other Designations	Segment Found Suitable in Alternatives				
	mileo	Ashley National Fo		Designations	Alternatives				
	24 segme	nts of which 3 have I	Ecological ORVs						
Ashley Gorge Creek	10	Wild	Other Similar Value	RNA	3				
The Research Natural Area within the corridor is a good representation of local undisturbed community types: riparian, cottonwood, dogwood and blue spruce understory communities. Aspen/snowberry community occurs, with mixed conifer on numerous debris fans and on lower canyon sloes. Mountain brush occurs on the south facing slopes on the east side of the canyon and Douglas-fir on north facing slopes. Shrubs associated with bottomlands occupy the canyon bottoms. Dogwood, aspen, narrowleaf cottonwood, snowberry and mountain ash are also present. Engelmann spruce also intermingles in the canyon bottom. Everet Spring Parsley is found in riparian areas along the canyon bottom.									
Lower Main Sheep Creek	4	Recreational	Other Similar Values	NRA	3, 5				
Lower Main of Sheep Creek has mixed narrow leaf cottonwood, blue spruce with alder, birch, willow as a mid story with sedges and grasses and forbs as a ground layer. The unit provides high structural diversity which supports high numbers of species, including bird species. The watercourse is an important area for species migration and genetic interaction of both Kokanee salmon and Neotropical birds.									
Reader Creek	6	Scenic	Other Similar Values	No	3, 5, 6				
Reader Creek cuts through glacial mor vegetation consists of cinquefoil meado are common forbs in wet areas. The co genetic interaction. There are good ex Creek corridor is a textbook example o	ows with se orridor is th amples of p	dges, grasses and lov e epicenter for Colora permafrost and sphagr	v growth willows. Marsh do River cutthroat reintro	Marigold and elep oduction, and is es	ohant head ssential for				

Table 3 3σ 1	Segments with	Ecological O	utstandingly k	Remarkable Values.
1 abic 5.5g.1.	Segments with	Ecological O	utstanungly r	Cillar Kabic Values.

Elizible Cogmont	Mileo	Classification	Ecological Value Referred to in SER	Other	Segment Found Suitable in Alternatives				
Eligible Segment	Miles	Classification Dixie National For	as: rest	Designations	Alternatives				
10 segments of which 4 have Ecological ORVs									
Moody Wash Moody Wash is a semi-arid desert strea	5	Wild	Ecological	No	3, 5, 6				
groundwater table. Summer low flows b cottonwood and willow riparian plant co and desert sucker, and amphibians suc from winter-spring flows and summer th connecting populations of fish species of southwest U.S. that have been affected such as tamarisk, Moody Wash is still a sustaining populations of native wildlife,	become int mmunity. I th as the A hunderstorn during thes I by develo hundy funct	ermittent, with areas o Flows also support yea rizona toad and canyo n flows, which also pro- te high flows. Unlike th pment, groundwater p ioning semi-arid deser	f downwelling and upwe ar-round populations of N n treefrog. The shallow ovide periods of perenni te majority of similar sys umping, channel modifie t stream system. Moody	lling that support a /irgin spinedace, s groundwater table al flow throughout tems in southwest cations, and invasi v Wash supports h	and maintain a speckled dace, is recharged the drainage, Utah and the ve species ealthy, self-				
Pine Creek	8	Wild	Ecological	Wilderness	3, 5				
Pine Creek supports a self-sustaining tr	rout fishery	that is dominated by	9	Colorado River cui					
Slickrock Canyon – (On Dixie NF, but administered by Fishlake NF)	2	Wild	Ecological	No	5				
The stream (although intermittent) and	associated	riparian areas are vita	al to an otherwise deser	ecosystem.					
Steep Creek – (Located on the Dixie NF, but administered by Fishlake NF)	7	Wild	Ecological	No	3 (4 mi), 5				
The area provides vital riparian areas w	/ithin an ot	herwise desert ecosys	tem.						
	4 Segmer	Fishlake National F hts of which 2 have E							
Fish Creek	15	Wild (4.3 mi.); Recreational (10.5 mi.)	Wildlife/Ecology	RNA	3, 5, 7				
watershed provides important habitat for Pine Creek / Bullion Falls Pine Creek flows support a quality ripar Falls) is designated as a Research Natu	4 ian habitat ural Area.	Wild zone along its course	Wildlife/Ecology The upper portion of t	RNA	5				
	-	Manti-La Sal National ents of which 1 has E							
Mill Creek Gorge	3	Wild	Other Similar Values	RNA	5				
Mill Creek Gorge is part of the Mill Cree	•				-				
a wet environment. The narrow and de									
		Uinta National Fo							
Little Provo Deer Creek	4 segme	nts of which 1 has E Recreational	Ecological	No	3, 6, 7				
This stream corridor was determined to	-		5						
value for species diversity, and ecologic	cal-related	educational/scientific	use and value the area a						
		asatch-Cache Nation nts of which 16 has I							
Boundary Creek	4	Wild	Ecology	No	6				
Boundary Creek is a river and corridor v at a somewhat lower elevation than sor qualities that are distinct from the alpine heavy recreation pressure, timber harve	ne others o e river setti	compared in this inven ngs. Added to this dis	tory of rivers in the Uinta tinction, the Boundary C	a Mountains. As s Creek drainage has	uch it contains s escaped				
	10	Wild	Ecology	Wilderness					
					5				
Diversity of riparian communities, includud understory species in relatively stable c	condition co	onstitute an ORV. Wile			ciated				
East Fork Blacks Fork Diversity of riparian communities, includ understory species in relatively stable of Uintas. The sensitive Colorado cutthroo East Fork Smiths Fork	condition co	onstitute an ORV. Wile			ciated				
Diversity of riparian communities, includunderstory species in relatively stable of Uintas. The sensitive Colorado cutthroad	at trout is p 12 ding broad condition co e-fir forests s, and sca	onstitute an ORV. Wild wild meadows and narrow onstitute an ORV. Upl s at higher elevations. ttered low-growing upl	dlife is typical of that fou Ecology conifer communities wit ands vegetation consist The upper cirque basin and willows. Extensive	nd across the nort Wilderness h a variety of asso s of lodgepole pine is characterized b	ociated h slope of the 3, 5 ociated e and aspen in by Krummholz				

			Ecological Value Referred to in SER	Other	Segment Found Suitable in
Eligible Segment ecological system is functioning withour	Miles	Classification nt. Species diversity is	as:	Designations	Alternatives
Henry's Fork	8	Wild	Ecology	Wilderness	3, 5, 6
Diversity of riparian communities, inclue					
understory species in relatively stable of lower elevations, grading into spruce-fit					
vegetation grow near the upper cirque	basin. Dive	ersity of riparian comm	nunities including broad		
communities, with a variety of willows a	ind associa	ted understory specie Wild (4)	s are relatively stable.		
High Creek	7	Recreational (3)	Ecology	Wilderness	*
The ecological setting at High Creek is value, when compared to nearby adjac					nner. This
Left, Right, and East Forks Bear River	13	Wild	Ecology	Wilderness	3, 6
The interdependency of plant, vertebra				offers a wonderful	look at the
unique ecological systems that have ex Little Cottonwood Creek	olved here	over long periods of t Recreational		Wilderness	3
Uplands are characterized by aspen wi	-		Ecology ng slopes At lower elev		-
dominate the south facing slopes. The lower elevations, giving way to aspen, a within the corridor has significant tall fo wildflower displays. The rocky slopes p	riparian ec alder, willov rb commur	cosystems are charact ws and dogwood at hig ities of those remainir	erized by cottonwood, b gher portions of this seg ng along the Wasatch Fr	irch, box elder, an ment. The upper ont providing spec	d dogwood at watershed ctacular
Little East Fork: Source to Mouth	9	Wild	Ecology	Wilderness	3, 5
Upland vegetation consists of lodgepole Krummholz spruce-fir parklands and tru including broad meadows and narrow of relatively stable condition. Deer, elk, and include pika and ptarmigan. Fish speci	ue alpine ve conifer com nd moose i	egetation grow near th munities, with a variet nhabit the area. Habi	e upper cirque basin. D y of willows and associa tat for mountain goats is	Diversity of riparian ated understory sp also present. Sm	communities ecies are in aller species
Logan River: Beaver Creek Guinavah-Malibu Campground	19	Recreational	Ecology	No	3, 6
Ecologically, this segment contains a w healthy manner, especially when comp education for local schools and the univ the river to Utah State, more is known a	ared to the /ersity com	proximity to local urba munity has been appr	an populations. The use eciated for many decade	e of the corridor as es. Due to the clos	a setting for se proximity of
Middle Fork Beaver Creek	11	Wild (6.9 Mi.); Scenic (4.2)	Ecology	Wilderness	3, 5, 6
Diversity of riparian communities, include understory species in relatively stable of throughout the segment with willow bot aspen at lower elevations, grading into vegetation grow near the upper circue	condition co toms and r spruce-fir f	onstitute an ORV. Divenant of the bottoms	ersity of communities ar	nd species is, how consists of lodge	ever, high pole pine and
Ostler Fork	4	Wild	Ecology	Wilderness	3, 5, 6,7
This ecological setting is as near to "pri resulting in an ecosystem that is not aff lodgepole at lower elevations, grading i spruce-fir krummholz with alpine mead sedge openings. Deer, elk, moose, and	ected by n nto spruce ows at the	on-native species. Ve -fir forests at upper ele highest elevations. Ri	getation on the uplands evations. The upper circ parian communities con	is characterized b que basin is surrou	y aspen and inded by
Red Butte Creek	3	Scenic	Ecology	RNA	*
The stream through Red Butte Researce provides an important ecological contex					
significantly to the research value of the	e area. One	e species of interest, <u>C</u>	Cypripedium calceolus, c	occurs within the q	uarter mile
corridor. Only one population of this sp There is a naturally reproducing popula			the only known natural p	population in the S	tate of Utah.
Stillwater Fork: Source to Mouth	14	Wild (6.1 Mi); Scenic (8 Mi)	Ecology	Wilderness	3, 6,,7
This ecological system is fine example		ning system with a va			
the corridor. At high elevation there is a communities are present below. These they are relatively unimpaired by use b terrestrial, and aquatic, and the overall	e communit ut are still h	ies are tied together a highly accessible. Inta	long the river. For an a ct habitats exist for a wi	rea so close to de	velopment
West Fork Beaver Creek: Source to Forest Boundary	10	Wild (4.6 mi); Scenic (5.5 mi)	Ecology	Wilderness	3, 5, 6

Eligible Segment	Miles	Classification	Ecological Value Referred to in SER as:	Other Designations	Segment Found Suitable in Alternatives
understory species in relatively stable of			conner communities wit	in a variety of asso	
West Fork Blacks Fork: Source to Trailhead	12	Wild (8 Mi.); Scenic (3.9 Mi.)	Ecology	Wilderness	3, 5
Diversity of riparian communities, include understory species in relatively stable of and subalpine communities of the Uinta Engelmann spruce, subalpine fir, and lo communities and aspen/conifer commu- meadows dominated by tall and low group communities and spen/conifer commu-	ondition co Mountains odgepole pi nities also owing willo	onstitute an ORV. The s. Krummholz spruce ine dominate at mid to occur at lower elevation ws with herbaceous ur	upper portion of this se communities occur at hi lower elevations along ons. Riparian communit	gment is typical of gher elevations, w this segment. Asp	f the alpine /hile pen

*segment(s) only occur in Alternatives 1 and 2

Environmental Consequences

See Table 3.1.1 for restriction to activities within stream corridors based on classification. Refer to Table 3.1.2 for a list of basic assumptions.

Section 3.3g addresses one issue:

Issue 4 – Designation offers long-term protection of resource value. The measurement indicator for ecological ORVs is miles of miles of river by Wild, Scenic, and/or Recreational classification and analysis of the effects to ORVs by river.

Table 3.3g.1 summarizes the effects showing miles of river segments with Ecological ORVs recommended as suitable in each alternative by classification.

Table 3.3g.1. Miles of segments with Ecological ORVs found suitable, by classification and alternative.

		Alternatives						
Segments with Ecolog	jical ORVs	1	2	3	4	5	6	7
Total # of Segments	27	0	0	20	0	17	12	5
Total Miles	223	0	0	190	0	130	110	44
Recreation Miles	60	0	0	56	0	14	34	14
Scenic Miles	30	0	0	28	0	20	24	8
Wild Miles	145	0	0	104	0	86	51	22

Alternative 1 – No action, maintain eligibility of all river segments.

Under the No Action Alternative, all 86 river segments (840 miles) would continue to be managed as eligible for their potential inclusion into the National System, and the Forest Service would continue to use its existing authorities to protect free flow, water quality, ORVs and recommended classification. Refer to Table 3.1.2 for specifics on interim management. Ecological resources would continue to be managed by standards set forth in Forest Plans and existing laws and regulations. Ecological resources may be adversely affected by the projects of others for which the Forest Service has no or limited authority (e.g., development of a federal dam, or licensing of a hydropower plant.) If these projects were built they would dramatically change segment ecology, however none of the reasonably foreseeable water projects are planned on segments with outstandingly remarkable ecological values.

Alternative 2 – No rivers recommended.

Under this alternative, a determination is made that all 86 segments (840 miles) are not suitable and released from Wild and Scenic River interim protection. Protection of river values would continue to be

managed by the standards provided in the underlying Forest Plans for the area, which can be amended as needs emerge, possibly changing ecological protection for the segments. Choosing this alternative would not in itself initiate any changes to riparian ecology and it would not provide any additional protection for ecological values on the forest.

Over time dams, water projects and other activities such as timber harvest or road building could be approved for some segments, depending on area management standards. No reasonably foreseeable water projects are proposed for segments with ecological outstanding remarkable values.

Many segments will not be affected by water development projects or other activities. Segments would be managed as per Forest Plan ecological objectives. Segments without water resource potential, or in extremely rugged, inaccessible areas, may remain undeveloped. Additionally, the approximately 366 miles segments located in Wilderness and Research Natural Areas will generally remain unaffected.

Alternative 3 – Recommend rivers that best represent Utah ORVs while having the least affect on existing or reasonably foreseeable future water resources projects and other developmental activities.

Under this alternative, 20 segments (190 miles) with Ecological ORVs would be recommended for designation. These segments would continue to receive interim protection the effects of which are explained in Alternative 1 analysis and Table 3.1.2, and could be congressionally designated which would then require a comprehensive river management plan be developed within three years of designation. Those segments with ecological ORVs would be managed to protect their ecological values as well as other ORVs if applicable.

The seven segments (33 miles) determined not suitable for wild and scenic designation would be released from Wild and Scenic interim protection and effects on ecological values as discussed in Alternative 2 would apply. Of the seven remaining segments five are at least partially in Wilderness or a research natural area and ecological values would generally remain unaffected in areas with those designations. Under this alternative, planned water projects would be able to move forward on zero segments with ecological ORVs (see Table 3.12.5) and therefore no change to outstandingly remarkable ecological values is expected.

Alternative 4 – Recommend rivers that best represent Utah ORVs that could be adversely affected by existing or reasonably foreseeable future water resources projects and other developmental activities.

No segments (0 miles) with Ecological ORVs would be recommended as suitable in Alternative 4. In this alternative most segments with major water projects planned would be recommended as suitable, the water projects would not be built and no major ecological changes, as referenced above in Alternative 3, would occur on these segments, however these segments do not have outstandingly remarkable ecological values.

The 27 segments (223 miles) determined not suitable for wild and scenic designation would be released from Wild and Scenic interim protection and effects on ecological values as discussed in Alternative 2 would apply. Of the 27 segments, 20 are at least partially in Wilderness or a research natural area and ecological values would generally remain unaffected in areas with those designations. Reasonably foreseeable water projects do not affect segments with outstandingly remarkable Ecology ORVS.

Alternative 5 – Recommend rivers with low cost for management that are consistent with other Federal wild and scenic studies and which have limited negative impact to

community economic development.

Seventeen segments (130 miles) with ecological ORVs would be found suitable and would continue to receive interim protection the effects of which are explained in Alternative 1 and Table 3.1.2, and could be congressionally designated. Congressional action would then require a comprehensive river management plan be developed within three years of designation. Those segments with ecological ORVs would be managed to protect ecological values.

The ten segments (93 miles) with ecological values found not suitable for wild and scenic designation would be released from Wild and Scenic River interim protection and effects on ecological values as discussed in Alternative 2 would apply. Of these ten segments five are at least partially in Wilderness or a research natural area and ecological values would generally remain unaffected in areas with those designations. Under this alternative, none of the reasonably foreseeable planned water projects are on segments with outstandingly remarkable ecological values (See Table 3.12.8).

Alternative 6 – Recommend river segments recognized by public groups that represent a diversity of river systems in Utah and those that face future threats.

In Alternative 6, twelve segments (110 miles) with ecological ORVs would be found suitable and would continue to receive interim protection the effects of which are explained in Alternative 1 and Table 3.1.2, and could be congressionally designated.

Of the fifteen segments (113 miles) with ecological ORVs remaining, eleven are at least partially in Wilderness or a research natural area and ecological values would generally remain unaffected in areas with those designations.

Alternative 7 – Recommend river segments that reflect the broad range of public comments and emphasize specific suitability factors.

In Alternative 7, five segments (44 miles) with ecological ORVs would be found suitable and would continue to receive interim protection the effects of which are explained in Alternative 1 and Table 3.1.2, and could be congressionally designated.

Of the 22 segments (179 miles) with ecological ORVs remaining, fourteen are at least partially in Wilderness or a research natural area and ecological values would generally remain unaffected in areas with those designations.

3.4 Botanical Resources

Introduction

The botanical resources section describes the rare plants (threatened, endangered, sensitive, and watchlist), noxious weeds, and plants used as management indicator species. This section discusses the affected environment and environmental impacts of designation on botanical resources. Section 3.3g, Ecological Values describes impacts on outstandingly remarkable ecological values some of which include general descriptions of vegetation.

Affected Environment

Rare Plants (Threatened, Endangered, and Proposed Plant Species)

Federal land-managing agencies are responsible for implementing the Endangered Species Act (ESA) within their authorities. These responsibilities include, but are not limited to, efforts to promote the conservation and recovery of listed species and provisions to conserve the ecosystems upon which listed species depend. The U.S. Fish and Wildlife Service (USFWS) monitors and prescribes management for federally listed threatened and endangered plant species. The National Forest Management Act (1976) and Forest Service policy (FSH 2609.25 and FSM 2670 and FSM 2609) require that National Forest System land be managed to maintain populations of all existing native animal and plant species at or above minimum viable populations levels. A viable population is the maintenance of enough individuals throughout their range to perpetuate the existence of the species in natural, self-sustaining populations.

The USDA Forest Service, in implementing the ESA, must ensure efforts to promote the conservation and recovery of listed species and provisions to conserve the ecosystems upon which listed species depend. Table 3.4.1 provides a list of those species that have state or federal status as endangered, threatened or candidate.

				Manti-		Wasatch-				
Plant Species	Ashley NF	Dixie NF	Fishlake NF	La Sal NF	Uinta NF	Cache NF				
ENDANGERED										
San Rafael cactus			Х							
Pediocactus despainii										
Clay phacelia				?	х					
Phacelia argillacea										
		THREA	TENED							
Deseret milkvetch				?						
Astragalus desereticus										
Heliotrope milkvetch										
Astrgalus montii				х						
Winkler cactus				?						
Pediocactus winkleri										
Maguire's primrose						Х				
Primula maguirei										
Last chance townsendia		Х	Х							
Townsendia aprica										
Ute ladie's tresses	?	?	?	?	х	?				
Spiranthes diluvialis										
		CAND	IDATE							
N/A.										

Table 3.4.1. Endangered, threatened, and candidate plant species on the five National Forests in Utah (from regional list (12/03) (technical edits 7/04). Known/suspected distribution by forest.

x = known distribution species and/or habitat

? = suspected or potential habitat

Sensitive Species and Species at Risk

The current or proposed sensitive or plant species at risk inhabit a diverse array of habitat and vary in their distribution across the landscape. These species are faced with a variable range of threats and differ in the degree to which Forest Service management and other management may affect their status. The amount of current scientific information and distribution data available also varies greatly among species, thus often limiting the assessment of the cumulative effects of all management activities and environmental consequences on the long-term viability of such species. Table 3.4.2 is a list of sensitive

plant species and known/suspected distribution on the five National Forests in Utah.

	Ashley	Dixie	Fishlake	Manti-	Uinta	Wasatch- Cache
Sensitive Plant Species	NF	NF	NF	La Sal NF	NF	NF
Chatterley onion Allium geyeri chatterleyi				х		
						-
Sweet-flowered rock jasmine				x		
Andorsace chamaejasme carinata						
Link Trail columbine				x		
Aquilegia flavescens rubicunda Graham columbine						
Aquilegia grahamii	х					
Petiolate wormwood	х					
Artemisia campestris petiolata	^					
Bameby woody aster			x		х	
Aster kingii var. bamebyana			^		~	
Bicknell milkvetch			x	?		
Astragalus consobrinus			^	:		
Dana milkvetch		Х				
Astragalus henrimontanensis		~				
Starvling milkvetch			1		<u> </u>	x
Astragalus jejunus jejunus						^
Navajo Lake milkvetch		Х				
Astragalus limnocharis var.		~				
limnocharis						
Table Cliff milkvetch		x				
Astragalus limnocharis var. tabulaeus		~				
Guard milkvetch		x				
Astragalus zionis vigulus						
Dainty moonwort	х				х	
Botrychium crenulatum						
Paradox moonwort		х				
Botrychium paradoxum						
Slender moonwort	х	?	?	?	?	x
Botrychium lineare						
Aquarius paintbrush		х				
Ċastilleja aquariensis						
Tushar paintbrush		х	х			
Castilleja parvula var. parvula						
Reveal paintbrush		х				
Castilleja parvula var. revealii						
Creutzfeldt-flower cryptanth				х		
Cryptantha cruetzfeldtii						
Yellow-white catseye		х				
Cryptantha ochroleuca						
Pinnate spring-parsley		х		х		
Cymopterus beckii						
Cedar Breaks biscuitroot		х				
Cymopterus minimus						
Brownie ladyslipper	х					х
Cypripeduim fasciculatum						
Rockcress draba					х	х
Draba densifolia apiculata						
Maguire draba						х
Draba maguirei						
Creeping draba		х	х			
Draba sobolifera						

Table 3.4.2. Forest Service sensitive plant species on the five National Forests in Utah (from regional list (12/03) (technical edits 7/04). Known/suspected distribution by forest.

	Ashley	Dixie	Fishlake	Manti-	Uinta	Wasatch- Cache
Sensitive Plant Species	NF	NF	NF	La Sal NF	NF	NF
Abajo daisy				X	•••	
Erigeron abajoensis						
Carrington daisy				х		
Erigeron carringtonae						
Cronquist daisy						х
Erigeron cronquistii						
Kachina daisy				х		
Erigeron kachinensis						
Maguire daisy			х			
Erigeron maguirei						
LaSal daisy				х		
Erigeron mancus						
Untermann daisy	х					
Erieron untermannii						-
Widtsoe buckwheat		Х				
Eriogonum aretioides						
Elsinore buckwheat			х			
Eriogonum batemanii var. ostlundii			+			
Logan buckwheat						x
Eriogonum brevicaule var. loganum						
Wonderland Alice flower		Х	x			
Gilia caespitosa						
Pine Valley goldenweed		Х				
Haplopappus crispus						
Canyon sweetvetch				x		
Hedysarum occidentate var. canone						
Jones goldenaster		Х				
Heterotheca jonesii Wasatch jamesia						
Jamesia Americana macrocalyx					х	Х
Zion jamesia		×				-
Jamesia Americana zionis		Х				
Neeses' peppergrass		х				
Lepedium montanum var. neeseae		^				
Garrett bladderpod					х	x
Lesquerella garrettii					~	^
Canyonlands Iomatium				х		
Lomatium latilobum				~		
Goodrich stickleaf	Х					
Mentzelia goodrichii						
Fish Lake naiad			х			
Najas caespitosa						
Arctic poppy	х					x
Papaver radicatum var. pygmaeum						
Paria breadroot		Х				
Pediomelum pariense						
Stemless beardtongue	Х					
Penstemon acaulis var. acaulis						
Red Canyon beardtongue		Х				
Penstemon bracteatus						
Cache beardtongue						х
Penstemon conpactus						
Little penstemon		Х	х			
Penstemon parvus						
Pinyon penstemon		Х				
Penstemon pinorum						
Ward beardtongue			х	I T		
Penstemon wardii						

Sensitive Plant Species	Ashley NF	Dixie NF	Fishlake NF	Manti- La Sal NF	Uinta NF	Wasatch- Cache NF
Angell cinquefoil Potenitilla angelliae		х				
Cottam cinquefoil Potenitilla cottamii						х
Arizona willow Salix arizonica		х	x	x		
Beaver Mountain groundsel Senecio castoreus			x			
Podunk groundsel Senecio malmstenii		x				
Musinea groundsel Senecio musiniensis				x		
Maguire campion Silene petersonii		х	?	x		
Rock-tansy Sphaeromeria caplata		х				
Caespitose greenthread Thelesperma caespitosa	x					
Uinta greenthread Thelesperma pubescens						x
Bicknell thelesperma Thelesperma subnuda var. alpina		х	x			
Sevier townsendia Townsendia jonesii var. lutea			x			
Smith violet Viola franksmithii						х

x = known distribution species and/or habitat

? = suspected or potential habitat

Noxious Weeds

Noxious weed establishment is dependent on two main factors, weed seed dispersal and potential habitat. The literature lists numerous vectors for weed seed dispersal. Humans, animals both wild and domestic, wind and water have all been identified as having the ability to transport weeds seed. Potential habitat is dependent on the type of weed and its life history. The majority of the weeds that are documented on National Forest System lands are considered "rangeland weeds" that can establish and thrive in several vegetation types. Once established, rangeland weeds can displace native vegetation altering habitat for native plants and animals. Problems created from noxious weed infestations range from reduced or eliminated recreational potential to increased erosion potential. Known to a lesser degree are aquatic weeds, which are plants that grow wholly or partially in water. They can grow in ponds, lakes streams or rivers and once established can create problems ranging from unsightly growth and nuisance odors to clogging waterways, damaging equipment, impairment of water quality and displacement of natural aquatic plants and animals.

The rate of spread and magnitude of the impacts is also variable and depends on several-site specific conditions. The characteristics of the establishing weed, health of the ecosystem, micro-climate all combine to effect the outcome.

Management Indicator Species

Management Indicator Species (MIS) are select species that are monitored and results of which would indicate the health of the ecosystem. The only MIS plant identified and included in the Riparian guild of

Management indicator species of the Fishlake National Forest is Rydberg's milkvetch *Astragalus perianus*. As outlined in the summary of the Life History and Analysis of Endangered, Threatened, Candidate, Sensitive and Management Indicator Species of the Fishlake National Forest. (Version 2.0 December 12, 2002 [http://www.fs.fed.us/r4/fishlake/publications/Life_History/v2/index.shtml]) The objective was to select species that through monitoring populations and habitat relationships the effects of Forest Service management activities could be measured. Trend studies annotated in the same document indicate a stable trend for Rydberg's milkvetch.

Table 3.4.3. Plant management	t indicator species	of the five	National Fore	sts of Utah.
Table 5.4.5. Flant management	i mulcator species	of the net	1 automai 1 or c	sts of Otan.

Species	Ashley NF	Dixie NF	Fishlake NF	Manti-La Sal NF	Uinta NF	Wasatch- Cache NF
Rydberg's milkvetch Astragalus perianus			х			

Environmental Consequences

General Environmental Impacts

Following designation, development of a comprehensive river management plan provides additional emphasis on inventory and protection of diverse plant communities.

Rare Plants

The viability of rare plant species and their respective habitats will be promoted with implementation of standards and guidelines, inventory and monitoring, and adherence to Forest Service directives for threatened, endangered, proposed, and sensitive plant species and the Endangered Species Act (ESA). Consistent implementation of standards and guidelines and adherence to Forest Service Management Policy across all National Forest System lands for all alternatives is mandatory for threatened, endangered, or sensitive (TES) plant species conservation.

Evaluation of Risk and Uncertainty

Causes of rarity can vary greatly for individual species. Species may be intrinsically rare or rare as a result of anthropogenic interference (Kruckeberg and Rabinowitz 1985). Other plant species may be rare due to their population ecology, evolutionary history, or basic reproductive biology. Historical or current anthropogenic activities may also contribute to the current distribution of these rare species.

This environmental impact study (EIS) does not directly authorize ground disturbing or habitat altering projects, the effects would be the same across all alternatives. Implementation of the preferred alternative in this EIS would not directly impact any rare plant or rare plant habitat. Designations as a wild and scenic river would provide another layer of protection should any rare plant occur, or have potential habitat, within ¹/₄ of a mile of any one of the 86 proposed river segments.

If rivers or segments are not selected for designation, the above mentioned laws, policy and directives would still exist to protect rare plants or rare plant habitat. Should potentially ground disturbing, or habitat altering projects be proposed within the river corridor, they would have to undergo further analysis under the National Environmental Protection Act.

Sensitive species will be managed to ensure their population viability and preservation. The Forest Service management policy (FSH 2609.25, 1.25, 1988 and FSM 2670) ensures that for all TEPS plant

species, the following measures will be taken: (1) biological evaluations will be written for all activities that may impact sensitive species and their habitat; (2) "effects" of activities will be determined as similar to those for threatened, endangered, or proposed species; and (3) sensitive species must receive special management emphasis to ensure their viability and to preclude trends toward endangerment that would result in the need for federal listing. This Forest Service management policy will be employed at a species level in all alternatives to ensure its mandates are achieved and that sensitive species are conserved.

Noxious Weeds

Invasive species have been identified as a significant threat to forest and rangeland ecosystems. A national strategy has been developed to guide the Forest Service as it takes on this threat. (USDA 2004). The national strategy outlines four areas of concentration when it comes to noxious weeds; Prevention, Early Detection Rapid Response, Control and Management, and Rehabilitation and Restoration. Manual direction (FSM 2080) – dictates that all units stop the spread of existing noxious weeds and prevent invasion of new sites or new noxious weeds by applying prevention and control mitigation measures where applicable and appropriate.

The risk for weed introduction and establishment exists for all alternatives. Alternatives that would favor recreation and potential ground disturbing projects would be at a higher risk due to increased vectors for weed seed distribution and increased habitat that favors weed establishment. Noxious weeds can get established in remote areas with little or no disturbance and few vectors and areas of high use and numerous ground disturbing activities can remain weed free. Management actions for noxious weeds would be similar across all alternatives with an emphasis on education and early detection and rapid response (treatment).

Management Indicator Species

The only MIS plant identified and included in the Riparian guild of Management indicator species of the Fishlake National Forest is Rydberg's milkvetch (*Astragalus perianus*). Rydberg's milkvetch habitat as listed in <u>A Utah Flora</u> is described as "...often on barrens in alpine or montane sites in tundra and spruce-fir communities, but also in sagebrush stands at 2135 to 3480 m." Trend studies completed by the Fishlake National Forest indicate a stable trend. There would be no effect to the trend of this species under any proposed alternative. Designation would provide an added layer of protection for the species should it, or its habitat, occur within the corridor of the proposed river segment. Should potentially ground disturbing, or habitat altering projects be proposed within the corridor, they would have to undergo further analysis under the National Environmental Protection Act.

3.5 Fish and Other Aquatic Species _____

Introduction

Section 3.5 will provide a brief description of the aquatic species (including threatened, endangered, candidate, sensitive, and management indicator species) found in eligible stream segments being reviewed for inclusion into the Wild and Scenic River System. The eligibility of these rivers was conducted on a forest-by-forest basis previously.

For a description of the impacts on outstandingly remarkable fish and aquatic values, refer to Section 3.3c.

This section will review the key assumptions and methodologies used in the analysis; identify existing inventories, monitoring, and research literature review used in the analysis; describe the site-specific resource conditions; discuss effects of the alternatives; and document conclusions regarding direct and indirect effects for each alternative.

Existing Inventories, Monitoring, and Research Literature Review

Material listed in this section came from Appendix A – Suitability Evaluation Report (cited as "SER"), information provided by the fish biologists on the individual forests (cited as personal communication), or other reports. If information was missing to conduct the analysis the forest biologist was contacted, the material requested, and inserted into the document.

Affected Environment

The existing condition for species found in the segments being considered for inclusion into the Wild and Scenic River System has been reviewed (Table 3.5.1). Cutthroat trout are found in most of the river segments (Table 3.5.1). Fine spotted or Snake River (Raft River Drainage), Bonneville (Bonneville Basin) and Colorado River cutthroat trout were the native trout found in the state. Yellowstone cutthroat trout have been brought into the state and used in many drainages to enhance sport fishing opportunities. Other species that have been brought into the state that compete directly with the native fish includes rainbow trout (originally from the West Coast), brook trout (originally from the eastern United States), and German brown trout (originally from Germany). These non-native species have spread through a number of the segments being reviewed (Table 3.5.1).

The native cutthroat trout is the primary species impacted by these introduction species. The Yellowstone cutthroat trout along with rainbow trout have in some cases interbred with the native trout. The primary way to distinguish between the genetically mixed stock and the pure fish is through genetic analysis. For many populations this work has not been done or done on just a very limited number of fish. Therefore streams containing cutthroat trout will just be listed as cutthroat trout and no separation of subspecies will be made (Table 3.5.1). Once tested and when the testing has been verified, one should be able to determine to which subspecies is in each individual segment be they Bonneville or Colorado River cutthroat trout.

Some of the key streams with unique fish assemblages or characteristics are listed in Table 3.5.1.

Table 3.5.1. Stream segments identified as eligible for inclusion in the Wild and Scenic River
System in the State of Utah, 2007. (Note: Only species verified as being present are listed in the
table. Other species may be present but have not been found during surveys.)

Eligible River Segment	Miles	TES Aquatic Species	Other Fish Species	Other Amphibian Species	Notes
Ashley NF					
Middle Main Sheep Creek	5	СТ	RBT, BKT	BCF, LF	
Lower Main Sheep Creek	4		KS, RBT, BNT	BCF, LF	Major fish viewing area for Kokanee
Carter Creek	16	СТ	RBT, BKT, SMB	BCF, LF	
Cart Creek Proper	10		RBT, SMB	BCF, LF	
Green River	13		RBT, MWF, BNT	BCF, LF	National Fishing Draw

Eligible River Segment	Miles	TES Aquatic Species	Other Fish Species	Other Amphibian Species	Notes
Pipe Creek	6		RBT, BKT	BCF, LF	
Upper Whiterocks River	4		RBT, BKT	BCF, LF	
East Fork Whiterocks River	4		RBT, BKT	BCF, LF	
West Fork Whiterocks River	11	СТ	ВКТ	BCF, LF	Possible restoration site for CRCT
Reader Creek	6	СТ	ВКТ	BCF, LF	Currently being treated to remove brook trout
Middle Whiterocks River	8	СТ	RBT	BCF, LF	Possible restoration site for CRCT
Lower Dry Fork Creek	7			BCF, LF	
South Fork Ashley Creek	15	СТ	RBT, BKT	BCF	
Black Canyon	10	СТ	RBT, BKT	BCF	
Ashley Gorge Creek	10	СТ	RBT, BKT	BCF	
Upper Rock Creek	21	СТ	BKT, MS	BCF	
Fall Creek	6	СТ	MS	BCF	
West Fork Rock Creek, including Fish Creek	13	СТ	BKT, MS	BCF	
Oweep Creek	20	СТ	RBT, BKT, MS	BCF	
Upper Lake Fork River, including Ottoson and East Basin Creeks	35	СТ	RBT, BKT, MS	BCF	
Upper Yellowstone Creek, including Mill Creek	33	СТ	RBT, BKT, MS	BCF	
Garfield Creek	17	СТ	BKT	BCF	
Upper Uinta River, including Gilbert Creek, Center Fork and Painter Draw	40	СТ	RBT, BKT, MS	BCF	
Shale Creek and Tributaries	10	СТ	RBT, BKT, MS	BCF	
Dixie NF					
North Fork Virgin River	2			TS, GBS	Upstream of Virgin Spindace a FWS Species of Concern
East Fork Boulder Creek	3	СТ	BKT	BT	
Slickrock Canyon – (Located on Dixie NF, but administered by Fishlake NF)	2			GBS, WHT, BCF	
Cottonwood Canyon – (Located on Dixie NF, but administered by Fishlake NF)	6			GBS, WHT, BCF, RST	
The Gulch – (Located on Dixie NF, but administered by Fishlake NF)	2			GBS, WHT, BCF, RST	
Steep Creek – (Located on Dixie NF, but administered by Fishlake NF)	7			GBS, WHT, BCF	
Pine Creek	8	СТ	BNT	GBS, WHT, BCF	
Mamie Creek	2			GBS, WHT, BCF, RST	
Death Hollow Creek	10			GBS, WHT, BCF, RST	

Eligible River Segment	Miles	TES Aquatic Species	Other Fish Species	Other Amphibian Species	Notes
Moody Wash	5	VS	SPD, DS	AT, RST, CTF, WHT	Virgin Spindace a FWS Species of Concern
Fishlake NF					
Salina Creek	7	СТ	BNT, RBT, BKT	TS, BCF	
Fish Creek	15		RBT, BNT, MS, SPD, SU	LF	Planned for treatments beginning in 2008 to restore native CT.
Corn Creek	2		BNT, RBT	GBS	
Pine Creek / Bullion Falls	4	СТ	RBT		Treated in 2007 to remove non-native CT, will be planted with Bonneville in fall 2008.
Manning Creek	4	СТ			
Manti-La Sal NF					
Miners Basin (Placer Creek)	2			TS, BCF	
Mill Creek Gorge	3		BNT	ND	
Roc Creek	9	СТ		ND	
Huntington Creek	19	СТ	BKT, RBT, BNTxBKT, SC, MWT, SU	ND	(Note 5 miles of the 19 are private/BLM).
Fish Creek and Gooseberry Creek	21	СТ	RBT	ND	
Lower Left Fork of Huntington Creek	5	СТ	BKT, RBT, SC, SU	ND	
Hammond Canyon	10			WHT, RST, CTF, RST, GPT	
Chippean and Allen Canyons	21			ND	
Upper Dark, Horse Pasture, Peavine & Kigalia Canyons in Upper Dark Canyon	26		MIN	LF	
Lower Dark Canyon, including Poison Canyon, Deadman Canyon, and Woodenshoe and Cherry Canyons	41		MIN, Trout	LF	
Uinta NF					
North Fork, Provo River	1	SPF		BCF, BT,GBS, TS, WHT	
South Fork, American Fork River	1			LF, TS, BGS, BT, BCF, WHT, GPT	CT downstream
Little Provo Deer Creek	3		MS, SPD, BNT, RBT	LF, TS, GBS, BT, BCF, WHT, GPT	
Fifth Water Creek	8	CT,	MS, SPD, BNT, RBT	LF, TS, GBS, BT, BCF, WHT, GPT, SPF	
Wasatch-Cache NF					

Eligible River Segment	Miles	TES Aquatic Species	Other Fish Species	Other Amphibian Species	Notes
Henry's Fork: Henry's Fork Lake to Trailhead	8	CT	SC	ND	10003
West Fork Beaver Creek: Source to Forest Boundary	9	СТ	ВКТ	ND	
Middle Fork Beaver Creek: Beaver Lake to confluence with East Fork Beaver Creek	10	СТ	BKT, SC	ND	
Thompson Creek: Source to Hoop Lake Diversion	5	СТ	SC	ND	
West Fork Blacks Fork: Source to Trailhead	11	СТ	BKT, MWF, SC	ND	
East Fork Blacks Fork: Headwaters to confluence with Little East Fork	10	СТ	BK, WF	ND	
Little East Fork: Source to Mouth	9	СТ	MWF	ND	
Blacks Fork: Confluence of West Fork and East Fork to Meeks Cabin Reservoir	3	СТ	MWF, MS, MTS	ND	
West Fork Smiths Fork: Source to Forest Boundary	14	СТ	MTS, SC	ND	Brood source for native Colorado River production.
East Fork Smiths Fork: Red Castle Lake to Trailhead	12	СТ	RBT, BKT, MWF, SC	ND	
Hayden Fork: Source to Mouth	12	СТ	RBT, BKT, MWF, MS, MTS	BT	(Note 4 miles are private).
Stillwater Fork: Source to Mouth	14	СТ	BKT, MWF	ND	Currently stocked with sterile rainbow trout.
Ostler Fork: Source to Mouth	4	СТ	вкт	ND	
Left, Right, and East Forks Bear River: Alsop Lake and Norice Lake to near Trailhead	13	СТ	SC	ВТ	A large water slide separate/prevent upstream migration into the Left Hand Fork of the East Fork.
Boundary Creek: Source to Confluence with East Fork Bear River	4	СТ	ВКТ	BT	
High Creek: High Creek Lake to Forest Boundary	7		RBT, BNT	ND	
Left Hand Fork Blacksmiths Fork: Source to Mouth	15	СТ	BNT, BKT, SC	ND	
Logan River: Idaho State line to confluence with Beaver Creek	7	СТ	SC, BNT, BKT	TS, BCF	Logan River Metapopulation cutthroat trout.
Logan River: Confluence with Beaver Creek to Bridge at Guinavah-Malibu Campground	19	СТ	SC, BNT, BKT, MWF, RBT	ND	Logan River Metapopulation cutthroat trout.
Beaver Creek: South Boundary of State Land to Mouth	3	СТ	BKT, MSC	TS, BCF	Logan River Metapopulation cutthroat trout.
White Pine Creek: Source to Mouth	1	СТ		TS, BCF	Logan River Metapopulation cutthroat trout.
Temple Fork: Source to Mouth	6	СТ	BNT, SC	BT, TS	Logan River Metapopulation cutthroat trout.
Spawn Creek: Source to mouth.	4	СТ	BKT, BNT, SC	BT, TS	Logan River Metapopulation cutthroat

Eligible River Segment	Miles	TES Aquatic Species	Other Fish Species	Other Amphibian Species	Notes
					trout.
Bunchgrass Creek: Source to Mouth	5	СТ		TS, BCF	Logan River Metapopulation cutthroat trout.
Little Bear Creek: Little Bear Spring to Mouth	1	СТ	BNT	TS	Logan River Metapopulation cutthroat trout.
Main Fork Weber River: Source to Forest Boundary	6	ND	ND	ND	
Middle Fork Weber River: Source to Forest Boundary	6	СТ	CTxRBT, BKT	ND	
Beaver Creek: Source to Forest Boundary	6	СТ	MWF, MTS, SC, LND	ND	
Provo River: Trial Lake to U35 Bridge	20	CT, SPF	RBT, BKT, BNT, SC	SF	
Left Fork South Fork Ogden River: Frost Canyon/Bear Canyon Confluence to Causey	5	СТ	SC	ND	
Willard Creek: Source to Forest Boundary	4			ND	
Red Butte Creek: Source to Red Butte Reservoir	3	CT, JS		ND	June Sucker (Endangered) in Red Butte Reservoir.
Little Cottonwood Creek: Source to Murray City Diversion	8	СТ	BKT, RBT	вт	

TES: CT=cutthroat trout identified in the table may or may not have been genetically tested to determine purity. Once tested it may be determined that these are Bonneville cutthroat trout, Colorado River cutthroat trout, Yellowstone cutthroat trout or a combination of two or three of these subspecies or have rainbow trout influence. SF=Spotted Frog, VS=Virgin Spinedace, ND=No Survey Data, -- = No TES Fish or Amphibians found during surveys

Other Fish: BNT=brown trout, BKT=brook trout, CTxRBT=cutthroat, BNTxBKT=tiger trout, SPD=speckled dace, DS=desert sucker, MS=mottled sculpin, SC=sculpin, SU=sucker, MIN=minnows, ND=No Survey Data, -- = No Fish found during surveys

Other Amphibians: SPF=spotted frog, GBS=Great Basin spadefoot toad, WHT=woodhouse toad, BCF=boreal chorus frog, TS=tiger salamander, LF=leopard frog, RST=red spotted toad, AT=Arizona toad, CTF=Canyon tree frog, TS=tiger salamander, SPF=spotted frog, GPT=Great Plains toad, ND=No Survey Data, -- = No Amphibians found during surveys

Aquatic Management Indicator Species

Aquatic Management Indicator Species (MIS) vary by forest and are listed in Table 3.5.2.

Table 3.5.2. Management indicator s	pecies of the five National Forests of Utah.
rubie bieler management marcator s	peeres of the five functional for ests of e tant

Species	Ashley NF	Dixie NF	Fishlake NF	Manti- La Sal NF	Uinta NF	Wasatch -Cache NF
Macro Invertebrates	Х		Х	Х		
Bonneville cutthroat trout Orcorhynchus clarki utah		x	x		x	х
Colorado cutthroat trout Orcorhynchus clarki pleuriticus	x		x		x	х
Rainbow trout Orcorhynchus mykiss		x	x			

Species	Ashley NF	Dixie NF	Fishlake NF	Manti- La Sal NF	Uinta NF	Wasatch -Cache NF
Cutthroat trout Orcorhynchus clarki		x	x			
Brown trout Salmo trutta		x	x			
Brook trout Salvelinus namaycush		x	x			
Lake trout Salvelinus namaycush			x			

*The species listed in Table 3.5.2 are all found within river corridors of at least one of the 86 eligible river segments. They are all dependent on the river for survival.

Endangered, Threatened, Proposed, Candidate, and Sensitive Species

Aquatic endangered, threatened, and Forest Service sensitive species (TES) varied by forest see Table 3.5.3. No water withdrawals or alteration of habitat is proposed with this project.

Table 3.5.3. Five National Forests in Utah proposed, endangered, threatened and sensitive species (from regional list (12/03) (technical edits 7/04). Known/suspected distribution by forest.

	Ashley NF	Dixie NF	Fishlake NF	Manti- La Sal NF	Uinta NF	Wasatch- Cache NF		
				<u> </u>		Cache NF		
Fish	Fish							
June sucker Chasmistes liorus					0	0		
Bonytail chub <i>Gila elegans</i>	0	0	0	0	0	0		
Humpback chub <i>Gila cypha</i>	0	0	0	0	0	0		
Colorado squawfish Ptychochelius luciys	0	0	0	0	0	0		
Razorback sucker Xyrauchen texanus	0	0	0	0	0	0		
	FOREST SER	VICE SEI	NSITIVE					
Reptiles/Amphibians								
Columbia spotted frog Rana luteiuentris	?			х	х	x		
Fish								
Colorado River cutthroat trout Onocorhynchus clarki pleuriticus	x	х		x	х	x		
Bonneville cutthroat trout Onocorhynchus clarki utah		х	х	?	x	x		

x = known distribution species and/or habitat ? = suspected or potential habitat

o = offsite impacts (e.g., downstream)

*The species listed in Table 3.5.3 are all found within river corridors of at least one of the 86 eligible river segments. They are all dependent on the river for survival.

Environmental Consequences

See Table 3.1.1 for restriction to activities within stream corridors based on classification. Refer to Table 3.1.2 for a list of basic assumptions.

Section 3.5 addresses one issue:

Issue 4 – Designation offers long-term protection of resource values. The measurement indicator for Fish and Other Aquatic values is miles of river by Wild, Scenic, and Recreational classification.

To conduct this analysis segments that were given two different designations were split and treated as

independent segments in the analysis. Two segments with two designations that were only 1 mile long were split and each given 1 mile of length. This increase causes the miles of streams to be increased by two miles which overall is insignificant in view of the overall range of miles of stream protected.

Each alternative was analyzed to determine the miles of stream in each category that would be protected for those identified as having ORVs of Fish and the total miles of stream protected. Its important to realize that just because a stream segment did not list fish as an ORV its selection for protection as Wild, Scenic and/or Recreational could protect the fish in that segment. For streams like the West Fork Smiths Fork where a brood sources for Colorado River cutthroat trout this protection could provide some long-term benefits for cutthroat trout conservation by protecting the brood fish that is planned to be used for creating/restoring populations across the north slope of the Uinta Mountains.

Twelve stream segments are known to be fishless (Table 3.5.4). These may still be very important to protect because they may provide habitat for other species including aquatic insects, amphibians, etc. They also provide water to downstream fish populations. One such segment is the North Fork Virgin River. The North Fork Virgin River was treated as having fish because it has the Virgin spinedace (*Lepidomeda mollispinis mollispinis*), a Federal Species of Concern (Fish and Wildlife Service 1996), downstream. These segments are spread throughout the alternatives with most being protected in Alternative 1 and 5 (Table 3.5.5).

Table 3.5.4. Segments of stream that contain no fish species in the State of Utah that are eligible for
designation as Wild, Scenic or Recreational under the Wild and Scenic River Act.

Forest	No fish segments	Miles
Dixie	Slickrock Canyon – (Located on Dixie NF, but administered by Fishlake NF)	2
Dixie	Cottonwood Canyon – (Located on Dixie NF, but administered by Fishlake NF)	6
Dixie	The Gulch – (Located on Dixie NF, but administered by Fishlake NF)	2
Dixie	Steep Creek – (Located on Dixie NF, but administered by Fishlake NF)	7
Dixie	Mamie Creek	2
Dixie	Death Hollow Creek	10
Manti-La Sal	Miners Basin (Placer Creek)	2
Manti-La Sal	Chippean and Allen Canyons	21
Uinta	North Fork, Provo River	1
Uinta	South Fork, American Fork River	1
W-C	Willard Creek: Source to Forest Boundary	4
	Total	58

Table 3.5.5. Stream segment a	nd their i	mileages in	the indiv	idual altei	rnatives th	at are fish	less
segments in the State of Utah.							

		Alt. 1	Alt. 2	Alt. 3	Alt. 4	Alt. 5	Alt. 6	Alt. 7
Fishless St	Stream Segments	11	0	6	0	7	2	3
Protected	Miles of Stream	58	0	26	0	28	11	14

Effects Common to All Alternatives

A large variety of species probably live in all of 86 eligible river segments (840 miles) as identified in Chapter 3, Table 3.2.1. Threats to the species that inhabit these segments include not only habitat alteration from water development, grazing, timber harvest, fire, recreation, but also from competition and predation from non-native fish and other native and exotic species. Natural and human created impacts

will continue to shape species composition and habitats in many of these segments with or without designation as Wild, Scenic, or Recreational. Even if a stream segment is protected this does not mean that other natural forces will not be occurring.

This environmental impact study (EIS) does not directly authorize ground disturbing or habitat altering projects so there will be no change in existing conditions unless additional analysis is completed and the effects disclosed. It does however identify miles of stream that will be protected from ground disturbing activities in the future. This protection provides long-term habitat stability for aquatic species. Designation of any of the proposed rivers would give additional protection to aquatic habitat that is now or may be in the future occupied "Endangered," "Threatened," or Forest Service Sensitive species. If rivers or segments are not selected for designation, laws, policy and directives would still exist to protect currently designated species or their habitat but will do nothing for those species that may need such habitat in the future. Mere protection of the habitat may not be sufficient for long-term conservation of aquatic and semi-aquatic species. Active removal of non-endemic species may be necessary to conserve native fish in these segments.

Management indicator species (MIS) are listed by Forest are found in Section 3.5 in Table 3.5.2 (aquatic species only). With no ground disturbing activities there is no change expected in population trends for any aquatic species as a result of this project. Terrestrial species are discussed in the terrestrial section and the plant species is discussed in the botany section of this document.

Federally listed species and Forest Service sensitive species are listed in Chapter 3.5 in Table 3.5.3 (aquatic species only). It has been determined that there will be no effect/no impact on aquatic TES species because there are no ground disturbing activities proposed in this action. Determinations for terrestrial and botanical species will be discussed in their appropriate sections of this document.

Alternative 1 – No action, maintain eligibility of all river segments.

Alternative 1 would require the Forest Service to manage all 86 river segments (840 miles) to continue to be "eligible" for their potential inclusion into the National Wild and Scenic River System, and the Forest Service would continue to use it existing authorities to protect free flow, water quality, ORVs, and recommended classification (interim management outlined in FSH 1909.12, Chapter 80 – Wild and Scenic River Evaluation). There would be a total of 840 miles of stream protected.

Table 3	.5.6. Miles of streams that are identified as Recreational, Scenic and Wild by alternative
that are	e identified as having fish ORVs and for all segments.

Segments with FISH ORV ⁽¹⁾							
Alternatives	Recreational (miles)	Scenic (miles)	Wild (miles)	Total (miles)			
1	37	43	20	100			
2	0	0	0	0			
3	37	43	9	89			
4	0	0	0	46			
5	15	19	20	54			
6	22	43	9	74			
7	11	13	4	28			

	All Segments ⁽¹⁾							
Alternatives	Recreational (miles)	Scenic (miles)	Wild (miles)	Total (miles)				
1	196	201	457	854				
2	0	0	0	0				
3	94 ⁽²⁾	97	179	370				
4	23 ⁽³⁾	22	0	45				
5	49	88	394	531				
6	113	112	217	442				
7	12	22	74	108				

⁽¹⁾ Segments that were given two different designations were split and treated as independent segment in the analysis. Two segments with two designations that were only 1 mile long were split and each given 1 mile of length. ⁽²⁾ Alternative 3 includes 4 miles of stream identified here are recreational that are private and will not be

⁽²⁾ Alternative 3 includes 4 miles of stream identified here are recreational that are private and will not be designated (Hayden Fork).

⁽³⁾ Alternative 4 includes 5 miles of stream identified here are recreational that are private and will not be designated (Huntington Creek).

Alternative 2 – No rivers recommended.

Under Alternative 2 no segments would be selected as suitable. In this case all 86 segments or 840 miles of stream would be managed under the existing direction as identified in the Forest's Forest Plans. Segments in wilderness, proposed wilderness and in designated "Roadless" areas would continue to get the greatest protection while stream segments in roaded areas may or may not be impacted based on existing standards and guidelines and the management direction in the individual forest plans.

Effects Common to Alternatives 3 through 7

Aquatic Management Indicator Species (MIS) vary by forest (Table 3.5.2). With no ground disturbing activities this proposal would not affect population trends of these species or their habitat.

Aquatic endangered, threatened, and Forest Service sensitive species (TES) varied by forest (Table 3.5.3). No water withdrawals or alteration of habitat is proposed. With no ground disturbing activities occurring, this project should have no effect and no impact on federally listed or Forest Service Sensitive species, respectively.

Aquatic endangered, threatened, and Forest Service sensitive species (TES) varied by forest (Table 3.5.3). No water withdrawals or alteration of habitat is proposed. With no ground disturbing activities occurring, this project should have no effect and no impact on federally listed or Forest Service Sensitive species, respectively.

The Forest Service would continue to use its existing authorities and interim protection of free flow, water quality, ORVs, and recommended tentative classifications as provided by direction in Forest Plans, and existing laws and regulations.

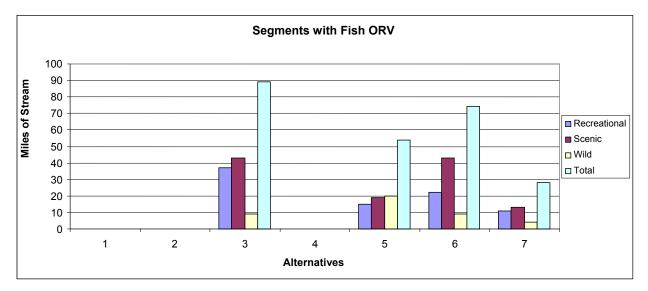
Site-specific activities may be authorized as long as they are consistent with activities listed in Table 3.1.1, existing laws, regulations, and Forest Plans. Proposed site-specific activities will be analyzed in a separate NEPA document.

Summary Comparison of the Alternatives

As all alternatives are compared, the No Action Alternative (1) provides the greatest protection for aquatic resources. All sections would have to remain free flowing and the outstanding fish and other ORVs would have to be protected (Figure 3.5.1). Alternative 3 provides the next greatest level of absolute protection when you consider that because a great number of the "Wild" designated streams are currently and would continue to be protected by some other designation like Wilderness. Alternative 3 would also protect the greatest number of streams with fish ORVs (Figure 3.5.1). Alternative 6 next provides more protection to more miles of stream than Alternatives 5 or 7 but Alternative 5 provide more protection to those streams which have fish identified as an ORV than Alternative 7 (Figure 3.5.1). Alternative 3 protecting more Recreational segments. Alternative 2 provides no protection above what currently exists as outlined in individual forest plans, and existing laws and regulations. Of those alternatives selecting streams segments for designation, with fish ORVs, Alternative 7 provides the least protection.

Should potentially ground disturbing, or habitat altering projects be proposed within the corridor, they would have to undergo further analysis under the National Environmental Policy Act.

Sensitive species will be managed to ensure their population viability and preservation. The Forest Service management policy (FSH 2609.25, 1.25, 1988 and FSM 2670) ensures that for all TEPS aquatic and semi-aquatic species, the following measures will be taken: (1) biological evaluations will be written for all activities that may impact sensitive species and their habitat, (2) effects of activities will be determined as similar to those for threatened, endangered, or proposed species, and (3) sensitive species must receive special management emphasis to ensure their viability and to preclude trends toward endangerment that would result in the need for federal listing. This Forest Service management policy will be employed at a species level in all alternatives to ensure its mandates are achieved and that sensitive species are conserved.



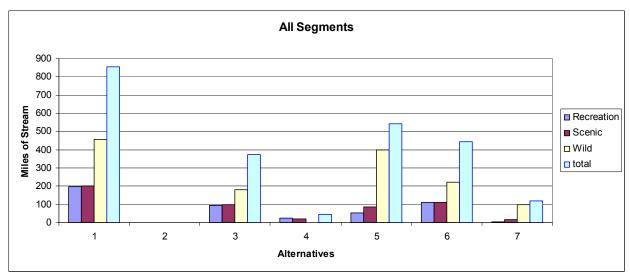


Figure 3.5.1. Stream segments identified as having fish ORVs and all segments being analyzed by alternative to be identified as Recreational, Scenic, or Wild.

3.6 Mineral Resources

Introduction

Detailed information for Section 3.6 came from Appendix A – Suitability Evaluation Reports, Mineral and Energy Resource Activities as well as from geocommunicator.gov, the Bureau of Land Management's database of mining and oil and gas claims.

Affected Environment

The BLM manages the federal mineral estate on both public lands and National Forest System lands with the exception of mineral materials (common varieties of sand, gravel, topsoil, fill dirt, stone, etc.) that the Forest Service has sole authority to manage on National Forest System lands (NFS). Authority to dispose of federal minerals, whether on BLM administered lands or on NFS lands is derived from three principal laws which have been amended many times since first passed but which maintain their essential character:

1. 1872 Mining Law (30 U.S.C. 22, et seq) – Provides for a system whereby lands containing socalled 'hard rock' or 'locatable' minerals such as gold, silver, lead, zinc, copper, and others can be purchased once claim is asserted by staking a lode or placer mining claims and the claim is determined to be valid within the context of the statute. The statute provides for the guaranteed right of access on land open to mining under the statute.

2. Mineral Leasing Act (30 U.S.C. 181, et seq) – Removes from disposal authority under the 1872 Mining Law several minerals commodities and adds several others under a leasing system managed by the BLM through the Department of the Interior. Leasing is discretionary and the lessee cannot gain title to the lands but can obtain mining rights through a system that may involve payment of rentals and royalties. Commodities such as oil and gas, coal, phosphate, sodium, and several other minerals are so-called 'leasable minerals'.

3. Materials Act of 1947 (30 U.S.C. 601, et seq) - Provides for a system of discretionary disposals by

free use or sale for common varieties of sand, gravel, stone, pumice, pumicite and clay as well as many other common mineral commodities generally used in construction, building, and landscaping.

On NFS lands open to operation under the 1872 Mining Law, the Forest Service is required to provide reasonable access and manage effects to surface resources through Forest Service mining regulations. On lands subject to leasing by the BLM, the Forest Service must provide advice regarding mitigation of effects to surface resources associated with leasing. Forest Service input is derived from environmental analysis and is included in leases as lease stipulations. On NFS lands where disposal of mineral materials may be appropriate, the Forest Service has sole authority to decide whether to dispose of commodities determined to be common variety minerals and how to manage the effects associated with such disposals.

On so-called 'split estate' lands, the mineral estate and the surface may be split between the Government and another party, usually a private interest. In cases where the mineral estate is owned by the Government, the three Acts noted above usually apply but there may be exceptions. Where the mineral estate is owned by a party other than the Government and the surface is NFS lands, none of the Acts cited apply and access and mining rights are usually controlled by language in the mineral deed and Forest Service Special Use regulations.

Table 3.6.1 displays the level of known locatable mineral and oil and gas activity of the 86 segments. Forty-six (46) of the eligible segment corridors have produced, or have the potential to yield, locatable minerals, salable minerals or oil and gas. Forty-four (44) river segments are considered to have either no mineral potential or a low mineral potential. Active oil and gas operations (generally undeveloped leases only) currently exist within the corridors of 13 of the river segments. Active coal mining leases (generally undeveloped) currently exist on the Huntington Creek, and Fish Creek and Gooseberry Creek segments.

Table 3.6.1 also displays the status of mineral development for segments grouped by special designations (e.g., Wilderness) which are currently withdrawn from locatable mineral entry. Claims may not be staked in areas closed to mineral entry by a special act of Congress, regulations implementing withdrawals, or public land orders. These areas are withdrawn from the operation of the mining laws. Areas withdrawn from location of mining claims include lands designated by Congress as part of the National Wilderness Preservation System. Research Natural Areas are withdrawn from mineral entry only upon request of the regional forester. Only the Red Butte Canyon Research Natural Area has been withdrawn. Lands withdrawn for power development may be subject to mining location and entry only under certain conditions. The data shows that parts of 29 segments, approximately 355 segment miles and the ½ mile river corridor have been withdrawn from mineral entry. This represents about 42% of the total miles.

Eligible Segment	Miles	Classification	Other Designation	Level of Past or Present Mineral Development (1)	Found Suitable in Alts
Ashley National Forest					
Ashley Gorge Creek	10	Wild	RNA (2.3 mi)	No past or present activity	3
Black Canyon	10	Wild	No	No past or present activity	3, 5
Cart Creek Proper	10	Scenic	No	No past or present activity	5
Carter Creek	16	Scenic	No	No past or present activity	5
East Fork Whiterocks River	4	Scenic	No	No past or present activity	5, 6
Fall Creek	6	Wild	Wilderness	No past or present activity	5
Garfield Creek	17	Wild	Wilderness	No past or present activity	5, 6
Green River	13	Scenic	No	No past or present activity	3, 5, 6,7
Lower Dry Fork Creek	7	Recreational	No	Existing undeveloped mining claims in corridor	3

Table3.6.1. Mineral development status.

Eligible Segment	Miles	Classification	Other Designation	Level of Past or Present Mineral Development (1)	Found Suitable in Alts
Lower Main Sheep Creek	4	Recreational	No	2 Phosphate leases inactive	3, 5
Middle Main Sheep Creek	5	Recreational	No	No past or present activity	3, 5
Middle Whiterocks River	9	Wild	No	No past or present activity	6
Oweep Creek	20	Wild	Wilderness	No past or present activity	5
Pipe Creek	6	Scenic	No	No past or present activity	5
Reader Creek	6	Scenic	No	No past or present activity	3, 5, 6
Shale Creek and Tributaries	10.3	Wild	Wilderness	No past or present activity	5, 6
South Fork Ashley Creek	14.5	Scenic	No	No past or present activity	*
Upper Lake Fork River, including Ottoson and East Basin Creeks	35	Wild	Wilderness	No past or present activity	5
Upper Rock Creek	21	Wild	Wilderness	No past or present activity	5
Upper Uinta River, including Gilbert Creek, Center Fork and Painter Draw	40	Wild	Wilderness	No past or present activity	3, 5, 6,7
Upper Whiterocks River	4	Scenic	No	No past or present activity	5, 6
Upper Yellowstone Creek, including Milk Creek	33	Wild	Wilderness	No past or present activity	5, 6
West Fork Rock Creek, including Fish Creek	13	Wild	Wilderness	No past or present activity	5
West Fork Whiterocks River	11	Scenic	No	No past or present activity	5, 6
Dixie National Forest					
Death Hollow Creek	10	Wild	Wilderness	2 O&G leases suspended, PSJ-UT oil basin within 1/4 mile corridor	3, 5, 6,7
East Fork Boulder Creek	3	Wild	No	1 active lease	5
Mamie Creek	2	Wild	Wilderness	2 O&G leases suspended, Oil basin PSJ-UT not within corridor	3, 5,7
Moody Wash	5	Wild	No	1 lease active (below segment)	3, 5, 6
North Fork Virgin River	1	Scenic	No	No past or present activity, coal reserves	3, 5, 6,7
Pine Creek	8	Wild	Wilderness	O&G active	3, 5,7
Fishlake National Forest					
Corn Creek	2	Scenic	No	Past mining exploration	*
Cottonwood Canyon – (Located on Dixie NF, but administered by Fishlake NF)	6	Wild	No	No past or present activity	*
Fish Creek	15	Wild (4.3 mi.); Rec (10 mi.)	RNA (4.3)	Past mining exploration	3, 5,7
Manning Creek	4	Wild	No	1 inactive mining claim	5, 6
Pine Creek / Bullion Falls	4	Wild	RNA (2)	Past, active mining claims outside of corridor	5
Salina Creek	7	Wild	No	No past or present activity, coal reserves	5
Slickrock Canyon – (Located on Dixie NF, but administered by Fishlake NF)	2	Wild	No	No past or present activity	5
Steep Creek 4miles in Alt 3 – (Located on Dixie NF, but administered by Fishlake NF)	7	Wild	No	No past or present activity	3, 5
The Gulch – (Located on Dixie NF, but administered by Fishlake NF)	2	Recreational	No	No past or present activity	3, 5
Manti-La Sal National Forest					
Chippean and Allen Canyons	21	Scenic: Recreational:	No	Old mining claims no current, 1 O&G lease on BLM	*
Fish Creek and Gooseberry Creek	21	Scenic (17 mi.); Rec (3.6 mi.)	No	Potential Coal, 1 O&G lease	4, 6

Eligible Segment	Miles	Classification	Other Designation	Level of Past or Present Mineral Development (1)	Found Suitable in Alts
Hammond Canyon	10	Scenic	No	Old mining claims no current, 1 O&G lease on BLM	3, 6
Huntington Creek	19	Recreational	No	Active, Potential, Hunter #4, 2 Coal leases, 1 O&G lease, 1 exploratory	4, 6
Lower Dark Canyon	41	Wild	Wilderness	Past mining claims, uranium	5, 6
Lower Left Fork of Huntington Creek	5	Scenic	No	Coal reserves	4, 6
Mill Creek Gorge	3	Wild	RNA	No past or present activity	5
Miners Basin (Placer Creek)	2	Recreational	No	Subsurface ownership of minerals 2 active lode claims 2 active placer claims	*
Roc Creek	9	Wild	No	1 active mining claim, O&G development contract	3, 5
Upper Dark Canyon	26	Recreational	Wilderness	Old Uranium mines. No current mining claims or leases exist in corridor.	5, 6
Uinta National Forest					
Fifth Water Creek	8	Scenic	No	O&G Active,	3
Little Provo Deer Creek	3	Recreational	No	No past or present activity	3, 6
North Fork, Provo River	1	Wild (0 .9 mi); Rec (0.4 mi.)	Wilderness (.9 mi)	No past or present activity	3, 6, 7
South Fork, American Fork River	1	Wild (1.1 mi.); Rec (0.3 mi)	Wilderness (1.1 mi)	No past or present activity	5
Wasatch-Cache National Forest					
Beaver Creek (Kamas)	6	Recreational	No	O&G Potential	6
Beaver Creek (Logan)	3	Recreational	No	No past or present activity	3, 6
Blacks Fork	3	Recreational	No	O&G Potential	*
Boundary Creek	4	Wild	No	O&G Active -3 leases, Potential,	6
Bunchgrass Creek	5	Scenic	No	No past or present activity	3, 6
East Fork Blacks Fork	10	Wild	Wilderness (8.4 mi)	O&G Potential	5
East Fork Smiths Fork	12	Wild	Wilderness (11.2 mi)	O&G Potential	3, 5
Hayden Fork: Source to Mouth	12	Recreational	No	O&G Active, Potential, 2 active lode claims	3, 6
Henry's Fork	8	Wild	Wilderness	O&G Potential	3, 5, 6
High Creek	7	Wild (4 mi.); Rec (3 mi.)	Wilderness	No past or present activity	*
Left Fork South Fork Ogden	5	Wild	No	Past mining claims	5
Left Hand Fork Blacksmiths	15	Recreational	No	Past, active lode claim	*
Left, Right, and East Forks Bear River	13	Wild	Wilderness (9.4)	O&G Active, 4 active leases	3, 6
Little Bear Creek: Little Bear Spring to Mouth	1	Scenic	No	No past or present activity	3, 6
Little Cottonwood Creek	8	Recreational	No	Past, active lode claim	3
Little East Fork: Source to Mouth	9	Wild	Wilderness (7.2 mi)	O&G Potential	3, 5
Logan River: Beaver Creek to Guinavah-Malibu CG	19	Recreational	No	No past or present activity	3, 6
Logan River: Idaho State line to Beaver Creek	7	Scenic	No	No past or present activity	3, 6
Main Fork Weber River	6	Scenic	No	O&G Potential, active lode claim	*

Eligible Segment	Miles	Classification	Other Designation	Level of Past or Present Mineral Development (1)	Found Suitable in Alts
Middle Fork Beaver Creek	11	Wild (6.9 mi.); Scenic (4.2 mi.)	Wilderness (6.9 mi)	O&G Potential	3, 5, 6
Middle Fork Weber River	6	Wild	No	O&G Potential	5
Ostler Fork	4	Wild	Wilderness	No past or present activity	3, 5, 6,7
Provo River: Trial Lake to U35	20	Recreational	No	O&G Potential	3, 6
Red Butte Creek	3	Scenic	RNA	No past or present activity	*
Spawn Creek	4	Scenic	No	No past or present activity	3, 6
Stillwater Fork	14	Wild (6.1 mi.); Scenic (8 mi.)	Wilderness (6.1)	4 O&G leases Active	3, 6,7
Temple Fork	6	Scenic	No	No past or present activity	3, 6
Thompson Creek	5	Wild	Wilderness (4 mi)	O&G Potential	5
West Fork Beaver Creek: Source to Forest Boundary	10	Wild (4.6 mi.); Scenic (5.5 mi.)	Wilderness (4.6 mi)	O&G Potential	3, 5, 6
West Fork Blacks Fork: Source to Trailhead	12	Wild (8 mi.); Scenic (3.9 mi.)	Wilderness (8mi)	2 O&G leases, 1 pending	3, 5
West Fork Smiths Fork: Source to Forest Boundary	14	Wild (4 mi.); Scenic (10 mi.)	Wilderness (4 mi)	4 O&G leases Active	3
White Pine Creek	1	Scenic	No	No past or present activity	3, 6
Willard Creek	4	Scenic	No	Past	3, 5

(1) "Active" means the presence of recorded mining claims or mineral leases but does not imply actual on-going extractive mineral operations.

*Segment(s) only occur in Alternatives 1 and 2

Environmental Consequences

See Table 3.1.1 for restriction to activities within stream corridors based on classification. Refer to Table 3.1.2 for a list of basic assumptions.

Section 3.6 addresses one issue:

Issue 2- Activities could be enhanced, foreclosed, or limited if the river segment and its corridor were included in a National System. The measurement indicator for mineral development is miles of river by Wild, Scenic, and/or Recreational classification and a list of reasonably foreseeable multiple use activities affected by designation.

Table 3.6.2 lists by alternative, the total miles of segments recommended as suitable, the miles of Wild segments recommended as suitable, the miles and acreage that would be required to be newly withdrawn from all forms of mineral entry, and the miles and percent of the total recommended as suitable where existing mining claims and oil and gas leases ("active mineral development") would be affected per classification. All miles and acreages are approximate.

Table 3.6.2. Summary of miles and acreage classified Wild, and miles in all classifications with active mineral development.

	Miles fo		ble per clas ternative.	sification	acre	iles and s not ady awn (1)		ictive mineral tal determine	development d suitable(2)
	Total Miles	Rec. Miles	Scenic Miles	Wild Miles	Miles	Acres	Wild Miles (%)	Scenic Miles (%)	Rec. Miles (%)

	Miles fo		ble per clas ternative.	sification	acre alre	iles and s not eady awn (1)	Miles with active mineral development as % of total determined suitable(2)		
	Total Miles	Total Rec. Scenic Wild				Acres	Wild Miles (%)	Scenic Miles (%)	Rec. Miles (%)
Alt. 1	0	0	0	0	0	0	0	0	0
Alt. 2	0	0	0	0	0	0	0	0	0
Alt. 3	370	93.9	97.6	178.7	51.5	16480	64.9(18%)	51.5(14%)	43(12%)
Alt. 4	45	22.6	22.05	0	0	0	0	22 (49%)	22.6 (50%)
Alt. 5	530	48	89	394	77.5	24800	28 (5%)	4 (0.08%)	0
Alt. 6	441	112	113	216	25.6	8190	23 (5%)	25 (6%)	35 (8%)
Alt.7	108	11.5	22	74	4.3	1376	8 (7%)	8 (7%)	0

(1) Not already withdrawn means not withdrawn from mineral entry, for example, a segment classified as Wild located outside of a designated Wilderness.

(2) "Active" means the presence of recorded mining claims or minerals leases but does not imply on-going extractive mineral development.

General Environmental Impacts

The withdrawal of lands from all forms of mineral entry (subject to valid existing rights) for Wild rivers is an irretrievable commitment if a given river is recommended, classified and designated as Wild. Alternatives 1 and 2 would have no irretrievable commitment of resources because no rivers would be recommended as Wild. Alternative 5 would have the largest irretrievable commitment because it includes the highest number of miles and largest acreage of Wild rivers that would be recommended.

Alternative 1 – No action, maintain eligibility of all river segments.

Under the No Action Alternative, no suitability decisions would be made and current management practices would continue. All 86 river segments (840 miles) would continue to be managed as eligible for their potential inclusion into the National System, and the Forest Service would continue to use its existing authorities to protect free flow, water quality, ORVs and recommended classification. Lands would continue to be available for mineral development and mining claims and leases would continue to be handled under current policy and regulations in areas outside of Wilderness. Rivers being studied under Section 5(d)(1) of the Act are not withdrawn from the mining or mineral leasing laws. Protective management requirements for eligible river areas determined suitable are subject to existing laws and agency guidance until Congress acts. For those segments in areas where there are projects of others for which the Forest Service has no or limited authority (e.g., development of a federal dam, or licensing of a hydropower plant) the potential for these projects continues to exist. These projects could prevent the extraction of mineral resources.

Alternative 2 – No rivers recommended.

Under this alternative, a determination would be made that all 86 segments (840 miles) are not suitable and released from Wild and Scenic River interim protection. Protection of river values would continue to be managed by the standards provided in the underlying Forest Plans for the area, which can be amended as needs emerge. Existing mining and mineral leasing would continue and future development of mining claims and mineral leases could occur in areas outside of Wilderness. Choosing this alternative would not in itself initiate any changes to mineral development

Over time dams and other water projects could be approved for some segments, depending on area management standards, resulting in the creation of reservoirs and associated facilities. If reservoirs are developed on some of the rivers such as the Left Hand Fork of Huntington Creek the ability to develop

mining claims may be limited by the water projects.

Not all segments will be affected by water development projects or other activities. Segments would be managed as per land management and subsurface management plans. Segments without water resource potential may remain undeveloped. Mining generally occurs in rugged, inaccessible areas.

Alternative 3 – Recommend rivers that best represent Utah ORVs while having the least affect on existing or reasonably foreseeable future water resources projects and other developmental activities.

The 43 segments (370 miles) recommended as suitable for wild and scenic designation in Alternative 3 would continue to receive interim protection, as protective management requirements for eligible river areas determined suitable are subject to existing laws and agency guidance until Congress acts. Lands would continue to be available for mineral development and mining claims and leases would continue to be handled under current policy and regulations in areas outside of Wilderness. Rivers being studied under Section 5(d)(1) of the Act are not withdrawn from the mining or mineral leasing laws. Protective management requirements for eligible river areas determined suitable are subject to existing laws and agency guidance until Congress acts.

If the segments are congressionally designated a comprehensive river management plan would be developed within three years and the 51.5 miles (16,480 acres) of segments classified as Wild and not already withdrawn from all forms of mineral entry due to Wilderness or other, would be withdrawn effectively preventing future mineral resource development but subject to valid existing rights. With regard to the mining laws, "valid existing rights" would have to be proved prior to approval of any mining plan that would conflict with the purposes of the withdrawal. Holders of mining claims with valid existing rights are allowed to conduct operations necessary for the development, production, and processing of the mineral resource. Mechanical transport, motorized equipment, and access to utility corridors may be used after a determination that they are the minimum necessary. However, these activities and the reclamation of all disturbed lands must minimize the effect on the surrounding character of the Wild river. Any mining claim with valid existing rights to the use of the surface and surface resources as are reasonably required for mining. Holders of valid mineral leases retain the rights granted by the terms and conditions of the specific leases. Mineral leases are subject to regulations issued by the Secretary of the Interior to protect water quality and scenic values (43 CFR 3809).

If designated, on miles classified as Scenic (97.6 miles) or Recreational (93.9 miles), mineral development would be managed according to language in the Wild and Scenic Rivers Act. New mining claims can be located and new mineral leases can be issued but both are subject to reasonable access and regulations that minimize effects to surface resources. The 23 segments (470 miles) determined not suitable for wild and scenic designation would be released from Wild and Scenic River interim protection and effects on mining as discussed in Alternative 2 would apply.

Alternative 4 – Recommend rivers that best represent Utah ORVs that could be adversely affected by existing or reasonably foreseeable future water resources projects and other developmental activities.

The 3 segments (45 miles) recommended as suitable for wild and scenic designation in Alternative 4 would continue to receive interim protection the effects of which are explained in Alternative 1 analysis. Lands would continue to be available for mineral development and mining claims and leases would continue to be handled under current policy and regulations in areas outside of Wilderness. Rivers being studied under Section 5(d)(1) of the Act are not withdrawn from the mining or mineral leasing laws.

Protective management requirements for eligible river areas determined suitable are subject to existing laws and agency guidance until Congress acts. If the segments are congressionally designated a comprehensive river management plan would be developed within three years of designation and 0 miles (0 acres) of segments with Wild classifications not already withdrawn from mineral entry would be withdrawn. Segments would be managed to protect their ORVs possibly limiting operations of existing mineral claims and oil and gas leases, subject to valid existing rights.

Affects of withdrawal on mineral development is the same as described in Alternative 3. With regard to the mining laws, "valid existing rights" would have to be proved prior to approval of any mining plan that would conflict with the purposes of the withdrawal. Holders of mining claims with valid existing rights are allowed to conduct operations necessary for the development, production, and processing of the mineral resource. Mechanical transport, motorized equipment, and access to utility corridors may be used after a determination that they are the minimum necessary. However, these activities and the reclamation of all disturbed lands must minimize the effect on the surrounding character of the wild river. Any mining claim with valid existing rights that might eventually be perfected would result in patent only to the mineral deposit along with such rights to the use of the surface and surface resources as are reasonably required for mining. Holders of valid mineral leases retain the rights granted by the terms and conditions of the specific leases. Mineral leases are subject to regulations issued by the Secretary of the Interior to protect water quality and scenic values (43 CFR 3809).

If designated, on segments with miles classified as Scenic (22 miles) or Recreational (22.6 miles), mineral development would be managed according to language in the Wild and Scenic Rivers Act. New mining claims can be located and new mineral leases can be issued but both are subject to reasonable access and regulations that minimize effects to surface resources.

The 83 segments (795 miles) determined not suitable for wild and scenic designation would be released from Wild and Scenic River interim protection and effects to mineral development as discussed in Alternative 2 would apply.

Alternative 5 – Recommend rivers with low cost for management that are consistent with other Federal wild and scenic studies and which have limited negative impact to community economic development.

The 50 segments (530 miles) recommended as suitable for wild and scenic designation would continue to receive interim protection the effects of which are explained in Alternative 1 analysis. Lands would continue to be available for mineral development and mining claims and leases would continue to be handled under current policy and regulations in areas outside of Wilderness. Rivers being studied under Section 5(d)(1) of the Wild and Scenic Rivers Act are not withdrawn from the mining or mineral leasing laws. Protective management requirements for eligible river areas recommended as suitable for designation are subject to existing laws and agency guidance until Congress acts. If congressionally designated a comprehensive river management plan would be developed within three years of designation and those segments would be managed to protect their ORVs possibly limiting mineral development, subject to valid existing rights.

In this alternative, 77.5 miles classified as Wild (24,800 acres) would be withdrawn from mineral entry the effects of which are the same as described under Alternative 3. With regard to the mining laws, "valid existing rights" would have to be proved prior to approval of any mining plan that would conflict with the purposes of the withdrawal. Holders of mining claims with valid existing rights are allowed to conduct operations necessary for the development, production, and processing of the mineral resource. Mechanical transport, motorized equipment, and access to utility corridors may be used after a determination that they are the minimum necessary. However, these activities and the reclamation of all

disturbed lands must minimize the effect on the surrounding character of the Wild river. Any mining claim with valid existing rights that might eventually be perfected would result in patent only to the mineral deposit along with such rights to the use of the surface and surface resources as are reasonably required for mining. Holders of valid mineral leases retain the rights granted by the terms and conditions of the specific leases. Mineral leases are subject to regulations issued by the Secretary of the Interior to protect water quality and scenic values (43 CFR 3809).

If designated, on segments with miles classified as Scenic (89 miles) or Recreational (48 miles), mineral development would be managed according to language in the Wild and Scenic Rivers Act. New mining claims can be located and new mineral leases can be issued but both are subject to reasonable access and regulations that minimize effects to surface resources.

The 36 segments (310 miles) determined not suitable for wild and scenic designation would be released from Wild and Scenic River interim protection and effects to minerals as discussed in Alternative 2 would apply.

Alternative 6 – Recommend river segments recognized by public groups that represent a diversity of river systems in Utah and those that face future threats.

The 40 segments (441 miles) found suitable for wild and scenic designation would continue to receive interim protection the effects of which are explained in Alternative 1 analysis. Lands would continue to be available for mineral development and mining claims and leases would continue to be handled under current policy and regulations in areas outside of Wilderness. Rivers being studied under Section 5(d)(1) of the Wild and Scenic Rivers Act are not withdrawn from the mining or mineral leasing laws. Protective management requirements for eligible river areas determined suitable are subject to existing laws and agency guidance until Congress acts. If congressionally designated a comprehensive river management plan would be developed within three years of designation and lands would be withdrawn as required to limit mineral entry on segments designated as Wild. Those segments would be managed to protect their ORVs possibly limiting mineral development, subject to valid existing rights.

In this alternative, if designated, 25.6 miles classified as Wild (8,190 acres) would be withdrawn from mineral entry the effects of which are the same as described under Alternative 3. With regard to the mining laws, "valid existing rights" would have to be proved prior to approval of any mining plan that would conflict with the purposes of the withdrawal. Holders of mining claims with valid existing rights are allowed to conduct operations necessary for the development, production, and processing of the mineral resource. Mechanical transport, motorized equipment, and access to utility corridors may be used after a determination that they are the minimum necessary. However, these activities and the reclamation of all disturbed lands must minimize the effect on the surrounding character of the wild river. Any mining claim with valid existing rights to the use of the surface and surface resources as are reasonably required for mining. Holders of valid mineral leases retain the rights granted by the terms and conditions of the specific leases. Mineral leases are subject to regulations issued by the Secretary of the Interior to protect water quality and scenic values (43 CFR 3809).

If designated on segments with miles classified as Scenic (113 miles) or Recreational (112 miles), mineral development would be managed according to language in the Wild and Scenic Rivers Act. New mining claims can be located and new mineral leases can be issued but both are subject to reasonable access and regulations that minimize effects to surface resources. The 46 segments (399 miles) not suitable for wild and scenic designation would be released from Wild and Scenic River interim protection and effects to roads and rights of way as discussed in Alternative 2 would apply.

Alternative 7 – Recommend river segments that reflect the broad range of public comments and emphasize specific suitability factors.

The 10 segments (108 miles) found suitable for wild and scenic designation would continue to receive interim protection the effects of which are explained in Alternative 1 analysis. Lands would continue to be available for mineral development and mining claims and leases would continue to be handled under current policy and regulations in areas outside of Wilderness. Rivers being studied under Section 5(d)(1) of the Wild and Scenic Rivers Act are not withdrawn from the mining or mineral leasing laws. Protective management requirements for eligible river areas determined suitable are subject to existing laws and agency guidance until Congress acts. If congressionally designated a comprehensive river management plan would be developed within three years of designation and lands would be withdrawn as required to limit mineral entry on segments designated as wild. Those segments would be managed to protect their ORVs possibly limiting mineral development, subject to valid existing rights.

In this alternative, if designated, 4.3 miles classified as Wild (1,376 acres) would be withdrawn from mineral entry the effects of which are the same as described under Alternative 3. With regard to the mining laws, "valid existing rights" would have to be proved prior to approval of any mining plan that would conflict with the purposes of the withdrawal. Holders of mining claims with valid existing rights are allowed to conduct operations necessary for the development, production, and processing of the mineral resource. Mechanical transport, motorized equipment, and access to utility corridors may be used after a determination that they are the minimum necessary. However, these activities and the reclamation of all disturbed lands must minimize the effect on the surrounding character of the wild river. Any mining claim with valid existing rights to the use of the surface and surface resources as are reasonably required for mining. Holders of valid mineral leases retain the rights granted by the terms and conditions of the specific leases. Mineral leases are subject to regulations issued by the Secretary of the Interior to protect water quality and scenic values (43 CFR 3809).

If designated on segments with miles classified as Scenic (22 miles) or Recreational (11.5 miles), mineral development would be managed according to language in the Wild and Scenic Rivers Act. New mining claims can be located and new mineral leases can be issued but both are subject to reasonable access and regulations that minimize effects to surface resources. The 76 segments (732 miles) not suitable for wild and scenic designation would be released from Wild and Scenic River interim protection and effects to roads and rights of way as discussed in Alternative 2 would apply.

3.7 Range _____

Introduction

During the eligibility determination, the National Forests in Utah used classification criteria to determine classification as Wild, Scenic, or Recreational rivers. One attribute, among many, was to look at shoreline development and past or ongoing grazing and agricultural production. In general, for a Wild classification a limited amount of domestic livestock grazing or hay production is acceptable. For a Scenic classification, the presence of grazing, hay production, or row crops is acceptable. For a Recreational classification, lands may have been developed for the full range of agricultural and forestry uses. (FSH 1909.12, Sec. 82.3 – Exhibit 01). There are 45 Wild, 30 Scenic, and 22 Recreational total classifications for the 86 river segments totaling 840 miles.

Detailed information for Section 3.7 came from Appendix A – Suitability Evaluation Reports, under "Grazing Activities."

Affected Environment

A moderate number of domestic livestock, primarily cattle and sheep, graze range allotments within and adjacent to the river segment corridors. Past, present, and/or reasonably foreseeable livestock grazing occurs in 65 segments (727 miles) in all classification types (i.e., Wild, Scenic, or Recreational) of the 86 eligible river segment corridors. Of those 65 segments, only 59 segments (683 miles) have reasonably foreseeable grazing. Livestock grazing is managed in accordance with existing laws and regulations, each forest's land and resource management plan's standards and guidelines, individual allotment management plans, and annual operating instructions or plans.

The river segments listed in Table 3.7.1 have past, present, or reasonably foreseeable domestic livestock grazing in or adjacent to the river corridor. All 86 eligible river segments were reviewed. If a river segment did not have past, present, or reasonably foreseeable grazing, it was not listed in the table. The information was obtained from Appendix A – Suitability Evaluation Reports.

Table 3.7.1. River segments with domestic livestock grazing in or adjacent to the river corridor. (Source: Appendix A – SERs).

River Segment with Grazing	Miles	Classification	Summary of Past, Present, and Reasonably Foreseeable Grazing Activities	Segment Suitable in Alternatives
Ashley NF				-
Ashley Gorge Creek	10	Wild	Segment creates a boundary between two allotments, but due to the rugged and inaccessible nature of the canyon, no grazing occurs along the river corridor.	3
Black Canyon	10	Wild	The majority of grazing occurs on an allotment in the upper two miles of the segment, downstream the canyon becomes too rugged and remote.	3, 5
Cart Creek Proper	10	Scenic	Segment creates a boundary between grazing allotments, but due to the rugged topography and limited access, no grazing use occurs in the river corridor. There is an allotment in the headwaters of Cart Creek, but it has been vacant for four years, and use is not expected in the future.	5
Carter Creek	16	Scenic	Allotments located upstream and downstream, but due to the rugged nature of the canyon, there is no grazing along the corridor.	5
Garfield Creek	17	Wild	The upper half of Garfield basin is within an allotment which is rotated on two year intervals with another allotment.	5, 6
Green River	13	Scenic	No grazing permitted on National Forest System lands along river corridor. On lands administered by the Utah Division of Wildlife Resources grazing is allowed on a limited basis. On lands administered by the BLM, the river corridor is fenced, and livestock are kept ¼ mile away from the river. Limited grazing within the river corridor may be allowed at times.	3, 5, 6, 7
Lower Dry Fork	7	Recreational	A portion of an allotment is within segment.	3
Pipe Creek	6	Scenic	One allotment on the Flaming Gorge District portion of segment, with grazing use upstream and in the vicinity of the Pipe Creek road. One allotment on the Vernal District side of segment with use mainly in the headwaters and not in confined canyon sections.	5
South Fork Ashley Creek	15	Scenic	Creek borders an allotment and includes portions of another allotment.	*
Upper Lake Fork and Oweep	55	Wild	Upper Lake Fork River from Moon Lake to the confluence with Oweep Creek is within an	5

River Segment with Grazing	Miles	Classification	Summary of Past, Present, and Reasonably Foreseeable Grazing Activities	Segment Suitable in Alternatives
River beginent with brazing	Miles	olassification	allotment that has been vacant around 15	Alternatives
			years. Ottoson Creek and the headwaters of Upper Lake Fork River and Oweep Creek are within two allotments. No allotments in East	
			Basin Creek.	
Upper Rock Creek and Fall Creek	27	Wild	One allotment along Upper Rock Creek from Stillwater Reservoir to the confluence with Fall Creek. Above the confluence with Fall Creek, there is no permitted livestock use. In the Fall Creek drainage, there is a free use permit with the Ute Indian Tribe for Sheep grazing, but it has been vacant around 30 years.	5
Upper Uinta River including Gilbert Creek, Center Fork and Painter Draw	40	Wild	Allotment in the headwaters of the Uinta River, in the Painter Basin.	3, 5, 6, 7
Upper Yellowstone Creek, including Milk Creek	33	Wild	Segment located within two allotments. One within Upper Yellowstone Creek, from the wilderness boundary to the Swasey Hole Creek Confluence and the other within the headwaters of Upper Yellowstone Creek, upstream of the confluence with Milk Creek.	5, 6
West Fork Rock Creek, including Fish Creek	13	Wild	A minor amount of grazing occurs at the confluence of West Fork Rock Creek and Upper Rock Creek, from one allotment.	5
Dixie NF				
Cottonwood Canyon – (Located on Dixie NF, but administered by Fishlake NF)	6	Wild	Segment located within an allotment.	*
East Fork Boulder Creek	3	Wild	Segment located within an allotment.	5
Moody Wash	5	Wild	Segment located within two allotments.	3, 5, 6
North Fork Virgin River	1	Scenic	Entire segment located on a currently vacant allotment.	3, 5, 6, 7
Pine Creek	8	Wild	Segment located within an allotment. Although the river corridor is within the allotment, there is no grazing within the Box-Death Hollow Wilderness and therefore no grazing on the riverbanks.	3, 5, 7
Slickrock Canyon – (Located on Dixie NF, but administered by Fishlake NF)	2	Wild	Segment located within an allotment.	5
Steep Creek – (Located on Dixie NF, but administered by Fishlake NF)	7	Wild	Segment located within an allotment.	3, 5
The Gulch – (Located on Dixie NF, but administered by Fishlake NF) Fishlake NF	2	Recreational	Segment located within an allotment.	3, 5
Corn Creek	2	Scenic	Segment located within an allotment. Receives a moderate level of livestock activity.	*
Fish Creek	15	Wild (4.3 mi.); Recreational (10.5 mi.)	Segment passes through two allotments. Receives a moderate level of livestock use.	3, 5, 7
Manning Creek	4	Wild	Segment passes through one allotment. Actual livestock use along segment is very low.	5, 6
Pine Creek / Bullion Falls	4	Wild	Segment passes through one inactive allotment.	5
Salina Creek	7	Wild	This segment passes through one allotment. Receives moderate level of livestock.	5
Manti-La Sal NF	a :			· · ·
Chippean and Allen Canyons	21	Scenic (2.6 mi.); Recreational (19 mi.)	Allen Canyon located within an allotment. Chippean Canyon is not within an allotment and is not currently grazed.	*
Fish Creak and Casaabarry Creak	21	Scenic	Cattle graze outside of the area under study,	4, 6
Fish Creek and Gooseberry Creek		(17.05 mi.); Recreational (3.6 mi.)	upstream of the Lower Gooseberry segment. Sheep graze throughout the area under study.	

River Segment with Grazing	Miles	Classification	Summary of Past, Present, and Reasonably Foreseeable Grazing Activities	Segment Suitable in Alternatives
Huntington Creek	19	Recreational	allotment. Grazing occurs within ten allotments in Huntington Canyon.	4, 6
Lower Dark Canyon including Poison Canyon, Deadman Canyon, Woodenshoe and Cherry Canyons	41 Wild Segments within an allotment. Wooden Shoe Canyon and Lower Dark Canyon closed to grazing.		5, 6	
Lower Left Fork Huntington Creek	5	Scenic	Segment within two different allotments.	4, 6
Mill Creek Gorge	3	Wild	Entire segment within allotment, however due to the ruggedness of the terrain, very little actual grazing occurs within the corridor.	5
Miners Basin (Placer Creek)	2	Recreational	Segment located within an allotment.	*
Roc Creek	9	Wild	Roc Creek is a boundary between two allotments. Due to the rugged terrain only incidental grazing occurs along the creek.	3, 5
Upper Dark Canyon Including Horse Pasture Canyon, Peavine & Kigalia Canyon Uinta NF	26	Recreational	Segment located within two allotments. The permittee is also authorized to graze Horse Pasture Canyon.	5, 6
Fifth Water Creek	8	Scenic	Located within an allotment.	3
Little Provo Deer Creek	3	Recreational	Northern portion of the segment and corridor are within a vacant allotment, which is shared with Wasatch Mountain State Park. No known proposals or plans to reopen this allotment to grazing exist.	3, 6, 7
Wasatch-Cache NF				
Beaver Creek: Source to Forest Boundary	6	Recreational	Entire corridor in an allotment. Corridor used by permitted livestock for short periods while trailing or herding and occasionally by recreation stock.	6
Beaver Creek: South Boundary of State Land to Mouth	3	Recreational	Segment within two allotments. Corridor used by permitted livestock for short periods while trailing or herding and occasionally by recreation stock.	3, 6
Blacks Fork: Confluence of West Fork and East Fork to Meeks Cabin Reservoir	3	Recreational	Segment within three allotments. Corridor used by permitted livestock for short periods while trailing or herding and occasionally by recreation stock.	*
Boundary Creek: Source to Confluence with East Fork Bear River	4	Wild	A small portion of this stream corridor is grazed by cattle on an allotment near the confluence of Boundary Creek and the East Fork Bear River, with the majority of the grazing occurring near the boundary of the private land; this allotment does not extend upstream into the headwaters of Boundary Creek. Corridor used by permitted livestock for short periods while trailing or herding and occasionally by recreation stock.	6
Bunchgrass Creek: Source to Mouth	5	Scenic	A portion of the segment flows through one allotment. While a majority of the segment flows through two allotments. Corridor used by permitted livestock for short periods while trailing or herding and occasionally by recreation stock.	3, 6
East Fork Blacks Fork: Headwaters to confluence with Little East Fork	10	Wild	Segment within one allotment in the upper part of the drainage. Corridor used by permitted livestock for short periods while trailing or herding and occasionally by recreation stock.	5
East Fork Smiths Fork: Red Castle Lake to Trailhead	12	Wild	Grazing occurs in the upper part of the stream corridor and along the lower section within an allotment. River corridor is used by permitted livestock for short periods while trailing or herding and occasionally by recreation stock.	3, 5
Hayden Fork: Source to Mouth	12	Recreational	The area is in an allotment.	3, 6
Henry's Fork: Henry's Fork Lake to Trailhead	8	Wild	Grazing occurs in the upper part of the drainage on two allotments and in the lower part of the valley on one allotment. River	3, 5, 6

River Segment with Grazing	Miles	Classification	Summary of Past, Present, and Reasonably Foreseeable Grazing Activities	Segment Suitable in Alternatives
·····			corridor used by permitted livestock for short periods while trailing or herding and occasionally by recreation stock.	
High Creek: High Creek Lake to Forest Boundary	7	Wild (4 mi.); Recreational (3 mi.)	Entire segment runs through an allotment. Corridor used by permitted livestock for short periods while trailing or herding and occasionally by recreation stock.	*
Little Bear Creek: Little Bear Spring to Mouth	1	Scenic	Grazing occurs within corridor. Upper 2/3 of stream in one allotment, and the lower portion in another allotment. Corridor used by permitted livestock for short periods while trailing or herding and occasionally by recreation stock.	3, 6
Little East Fork: Source to Mouth	9	Wild	Entire segment within an allotment. Corridor used by permitted livestock for short periods while trailing or herding and occasionally by recreation stock.	3, 5
Left Hand Fork Blacksmiths Fork: Source to Mouth	15	Recreational	Segment within valley bottom portions of three allotments. Corridor used by permitted livestock for short periods while trailing or herding and occasionally by recreation stock.	*
Left, Right, and East Forks Bear River: Alsop Lake and Norice Lake to near Trailhead	13	Wild	The area is in an allotment.	3, 6
Logan River: Confluence with Beaver Creek to Bridge at Guinavah-Malibu Campground	19	Recreational	Segment is within the valley bottom portion of two allotments. River corridor used by permitted livestock for short periods while trailing or herding.	3, 6
Logan River: Idaho State line to confluence with Beaver Creek	7	Scenic	Segment is within the valley bottom portion one allotment. Corridor is used by permitted livestock for short periods while trailing or herding and occasionally by recreation stock.	3, 6
Middle Fork Beaver Creek: Beaver Lake to Confluence with East Fork Beaver Creek	11	Wild (6.9 mi.); Scenic (4.2 mi.)	The Scenic section is within an allotment. Corridor used by permitted livestock for short periods while trailing or herding and occasionally by recreation stock.	3, 5, 6
Ostler Fork: Source to Mouth	4	Wild	There is no grazing except for recreational stock use (horses, llamas) along the majority of this segment. The lower portion of this corridor is within an allotment, where the river corridor is used by permitted livestock for short periods while trailing or herding.	3, 5, 6, 7
Provo River: Trial Lake to U35 Bridge	20	Recreational	The area is in an allotment. Corridor used by permitted livestock for short periods while trailing or herding and occasionally by recreation stock.	3, 6
Spawn Creek: Source to Mouth	4	Scenic	The upper and lower parts of the segment are within two allotments. Corridor used by permitted livestock for short periods while trailing or herding and occasionally by recreation stock.	3, 6
Stillwater Fork: Source to Mouth	14	Wild (6 mi.); Scenic (8 mi.)	The area is in an allotment.	3, 6, 7
Temple Fork: Source to Mouth			3, 6	
Thompson Creek: Source to Hoop Lake Diversion	5	Wild	One allotment overlaps the end of the stream corridor. Corridor used by permitted livestock for short periods while trailing or herding and occasionally by recreation stock.	5
West Fork Beaver Creek: Source to Forest Boundary	10	Wild (4.6 mi); Scenic (5.5 mi.)	Two allotments on the Scenic portion of segment. There is a closed sheep allotment in the Wild section. Corridor used by permitted livestock for short periods while trailing or	3, 5, 6

River Segment with Grazing	Miles	Classification	Summary of Past, Present, and Reasonably Foreseeable Grazing Activities	Segment Suitable in Alternatives
			herding and occasionally by recreation stock.	
West Fork Blacks Fork: Source to Trailhead	12	Wild (8 mi.); Scenic (3.9 mi.)	Segment within two allotments. Corridor used by permitted livestock for short periods while trailing or herding and occasionally by recreation stock.	3, 5
White Pine Creek: Source to Mouth	1	Scenic	Majority of segment within the valley bottom portion of an allotment; a small section near the bottom of segment is within an allotment. Corridor used by permitted livestock for short periods while trailing or herding and occasionally by recreation stock.	3, 6
65 Total Number of Segments	727 Total Miles			

*All river segments listed in Table 3.7.1 also occur under Alternatives 1 and 2. Those with an asterisk only occur in Alternatives 1 and 2.

Table 3.7.2. Miles of segments found suitable with past present, and reasonably foreseeable grazing
activities, by classification and alternative.

		Alternatives							
Segments with Grazing		1	2	3	4	5	6	7	
Total # of Segments	65	0	0	35	3	38	36	8	
Total Miles	727	0	0	320	45	458	386	96	
Recreational Miles	173	0	0	77	23	39	112	12	
Scenic Miles	151	0	0	78	22	60	88	22	
Wild Miles	403	0	0	165	0	360	187	62	

Environmental Consequences

See Table 3.1.1 for restrictions to activities within stream corridors based on classification. Refer to Table 3.1.2 for a list of basic assumptions.

Section 3.7 addresses one issue:

Issue 2 - Uses and activities may be precluded, limited or enhanced if the river segment and its corridor were included in the National System. The measurement indicator for Range is miles of river and existing and reasonably foreseeable multiple use activities affected by designation.

General Environmental Impacts

Guidelines issued by the Secretary of Agriculture and the Secretary of the Interior indicate that livestock grazing and agricultural practices should be similar in nature and intensity to those present in the area at the time of designation. Grazing is permitted under Wild, Scenic, or Recreational classification, but will be managed to maintain the values for which the river was designated. (Marsh 2006).

Grazing activities and practices on Federal lands located within Wild and Scenic River corridors are dependent on the type of classification (Wild, Scenic, and/or Recreational), the values for which the river was designated, and land use management objectives. The level of protection should be commensurate with the identified river values. (Marsh 2006).

Livestock grazing is managed in accordance with each Forest Plan's standards and guidelines, individual allotment management plans, and annual operating instructions or plans. Current levels of livestock grazing are generally considered compatible with Wild and Scenic River designation. Generally, existing

agricultural practices (e.g., livestock grazing activities) and related structures would not be affected by designation. However, if a river segment is designated, grazing is subject to evaluation (in addition to other resource uses) during the development of the Comprehensive River Management Plan.

Evaluation of livestock grazing on Federal lands prior to WSR designation is subject to evaluation during development of the comprehensive river management plan. River-administering agencies have an "affirmative" duty to evaluate pre-existing uses and determine whether such uses are diminishing the values for which the WSR was designated. Livestock grazing and agricultural activities (except those grandfathered specifically by statute) do not necessarily continue at levels practiced at the time of river designation. Grazing and other uses can continue if and when consistent with protecting and enhancing river values. River-administering agencies must evaluate activities under the comprehensive river management plan and NEPA in order to determine whether such uses and activities are consistent with protecting and enhancing the ORVs. If these activities or uses are determined inconsistent, then changes in livestock and/or grazing practices may be required. (Marsh 2006).

If a river is recommended for designation, grazing is not grandfathered in. Grazing must protect river values. Grazing does not have to be eliminated if current grazing is consistent with the protection and enhancement standard, under which ORVs are to be managed. This standard requires the assessment of uses, activities and actions which may degrade river values. Grazing will be assessed to determine if there is any need for change in grazing to protect river values. The Act gives river-administering agencies authority to adjust or eliminate livestock grazing, if doing so is necessary to meet the protection and enhancement standard.

Grazing Practices on Private Land

Since the Act does not give federal agencies authority to regulate private land, any affect to agricultural practices would be through technical assistance or compensation by purchase of easements, unless otherwise regulated by local zoning ordinances. (Marsh 2006).

Alternative 1 – No action, maintain eligibility of all river segments.

Under the No Action Alternative, All 86 river segments (840 miles) would continue to be managed as eligible for their potential inclusion into the National System, and the Forest Service would continue to use its existing authorities to protect free flow water quality, recommended classification, and ORVs. Refer to Table 3.1.2 for a description of interim management. There would be no impact to grazing practices or activities on 65 river segments (727 miles). Grazing would continue to be permitted under river segments with a Wild, Scenic, or Recreational classification, but it would be managed to maintain the values for which the river was designated. Livestock grazing would continue to be managed in accordance with existing laws and regulations, each Forest Plan's standards and guidelines, individual allotment management plans, and annual operating instructions or plans.

Alternative 2 – No rivers recommended.

Under Alternative 2, a determination would be made that all 86 river segments (840 miles) are not suitable and released from Wild and Scenic River interim protection. There would be no impact to grazing practices or activities on 65 river segments (727 miles). Livestock grazing would continue to be managed in accordance with each Forest Plan's standards and guidelines, individual allotment management plans, and annual operating instructions or plans.

Impacts Common to Alternatives 3, 4, 5, 6, and 7

The following number of miles and river segments with past, present, or reasonably foreseeable grazing would be found suitable (see Chapter 3, Table 3.7.2):

- 35 river segments (320 miles) under Alternative 3;
- 3 river segments (45 miles) under Alternative 4;
- 38 river segments (458 miles) under Alternative 5;
- 36 river segments (386 miles) under Alternative 6;
- 8 river segments (96 miles) under Alternative 7.

Following selection of any of the action alternatives, and designation of a river segment, grazing would be evaluated during comprehensive river management plan by the river administering agency to determine whether such uses and activities are consistent with protecting and enhancing the ORVs. Grazing and other uses would continue if and when consistent with protecting and enhancing river values. If these activities or uses are determined inconsistent, then changes in livestock and/or grazing practices may be required.

3.8 Recreation

Introduction

Section 3.8 describes recreation and the impacts of designation on recreational activities in general. For a description of impacts related to the Recreation ORV, see Section 3.3b.

Detailed information for Section 3.8 came from Appendix A – Suitability Evaluation Reports, Summary of Outstanding Remarkable Values.

Affected Environment

Recreation visits to the five National Forests in Utah exceed 11 million and is growing. The settings along the segments range from primitive to a rural development scale. The activities on each segment vary from primitive hiking experiences with no established trails to campgrounds and boat ramps specifically designed to accommodate large volumes of recreation participation. The major activities that occur along the study segments with the outstanding remarkable value of recreation are: hiking, fishing, backpacking, horseback riding, all terrain vehicle use, developed and dispersed camping, scenic driving, hunting, rock climbing; and wildlife, cultural, geologic or hydrologic feature viewing. In the northern and mountainous portions of the state the segments support activities such as rafting, canoeing, and kayaking. None of the segments under study support motorized water craft. Viewing scenery, which is a major contribution to the recreation experience, varies from the more arid segments containing red rock geologic formations and desert riparian vegetation in the southern portion of the state to the high alpine river segments with spruce/fir forests in the northern portion of Utah.

Statewide the recreation activity most common to the segments rated high for the recreation outstanding remarkable value, is fishing. Five of the river segments in this study; the Green River, Huntington Creek, Left Fork Huntington Creek, the Logan River: Confluence with Beaver Creek to bridge at Guinavah – Malibu Campground and the Logan River: Idaho State Line to confluence with Beaver Creek support Blue Ribbon fisheries identified by the State of Utah Natural Resources Division of Wildlife Resources (although of those five, only Huntington Creek, the Green River and the Logan River: Confluence with Beaver Creek to bridge at Guinavah – Malibu Campground are recognized in eligibility for the recreation ORV). Forty-three percent of visitors to the Ashley National Forest participate in fishing activities on

streams or lakes. Fishing is rated as the primary activity that people participate in on the Ashley National Forest. The Wasatch-Cache and Uinta National Forests are located in close proximity to the state's population center of Salt Lake where day use activities are the predominant use and fishing is within the top four primary activities for which people visit each of those forests. One river segment in particular, the Green River, supports a number of recreational fishing and boating outfitter guide businesses. Recreation activities throughout the arid state center around water for the activities and scenery it supports.

Environmental Consequences

See Table 3.1.1 for restriction to activities within stream corridors based on classification. Refer to Table 3.1.2 for a list of basic assumptions.

Section 3.8 addresses one issue:

Issue 2 – Activities could be enhanced, foreclosed, or limited if the river segment and its corridor were included in a National System. The measurement indicators for recreation are: miles of river by Wild, Scenic or Recreational classification and a list of reasonably foreseeable recreational activities affected by designation.

General Environmental Impacts

National designation would increase publicity of the river segments and may create more public interest, there by initially increasing use. Recreation trends on nationally recognized areas indicate that recreation use generally increases for a few years, then tapers down and gradually levels off to pre-designation conditions. Rivers designated near the major population areas or other national attractions would receive more exposure and subsequent use.

Comprehensive River Management Plans developed for designated rivers address user capacity, and balance the quantity and quality of recreation activities and facilities to protect the desired recreation experience and non-recreation ORVs. Recreation activities and level of use are likely to continue post designation to the extent they protect recreation as an ORV and do not adversely affect non-recreation ORVs. If recreation is not an ORV, recreation activities and level of use are likely to continue post designation to the extent they do not adversely affect non-recreation ORVs. Designated segments that already have National Forest permitted recreation activities such as fish guiding, etc. could continue and would be further addressed in the comprehensive river management plan developed for that segment. Eligible river segments were assigned a classification of wild, scenic or recreational based on the existing level of access (trails/roads) and facility development along the segment. See Table 3.1.1 for activity/ facility restrictions based on segment classification.

Segments that are found suitable would continue to receive interim protection and could be designated as part of the National Wild and Scenic River system by congress. Segments that are designated would be protected in the future from water development projects that would adversely affect a river's free-flowing condition, water quality or ORVs. Designation would preserve those recreation activities currently available for future generations through the development of a comprehensive river management plan that includes direction and mitigation measures to protect natural resources from increasing recreation use and to protect the desired recreation experience. River segments not designated would be subject to dams or other developments which could substantially change the current recreation opportunities and activities. Segments designated in Wilderness or other special legislative management prescription would continue to carry those management guidelines, along with Wild and Scenic River Act and comprehensive river management plan prescriptions. See Table 3.12.6 – River segments with reasonably foreseeable water developments.

Alternative 1 – No action, maintain eligibility of all river segments.

All of the 86 river segments (840 miles) would continue to be managed as eligible for their potential inclusion into the National System, and the Forest Service would continue to use its existing authorities to protect free flow, water quality, ORVs, and recommended classification (interim management outlined in FSH 1909.12 Chapter 80-Wild and Scenic River Evaluation). Management would continue to be in accordance with existing laws and regulations and Forest Plans.

Alternative 2 – No rivers recommended.

In this alternative, a determination would be made that all 86 segments (840 miles) are not suitable and released from Wild and Scenic interim protection. Segments would not have the interim protection of "eligibility" (protection of free flow, ORVs, and water quality) or protection by designation and would continue to be managed under general guidance of Forest Plan direction and in accordance with existing laws and regulations. Without the development of a comprehensive river management plan recreation may be affected by unmanaged activities and amounts of use.

Over time, depending on area management standards, large-scale projects like dams, water projects, and other activities could be approved for some segments, affecting the current recreation opportunities and experience.

Segments without water resource potential, in extremely rugged or inaccessible areas, or located in a Wilderness or Research Natural Area may remain undeveloped and recreation opportunities would remain relatively unaffected.

Alternative 3 – Recommend rivers that best represent Utah ORVs while having the least affect on existing or reasonably foreseeable future water resources projects and other developmental activities.

This alternative recommends rivers that support a full range of recreation activities to be available on segments that are located across the state and on each National Forest in Utah except the Manti-La Sal. The settings range from primitive with no facilities to recreational with facilities such as boat ramps and roads. This alternative includes two Blue Ribbon Fisheries (32 miles), the Green River, and the Logan River: Confluence with Beaver Creek to bridge at Guinavah-Malibu Campground.

The segments determined not suitable for wild and scenic designation would be released from Wild and Scenic River interim protection and impacts on recreation may occur as discussed in the General Environmental Impacts section. Huntington Creek has reasonably foreseeable water projects on it which if developed would change the current recreation opportunities/experience, see Table 3.12.5.

Alternative 4 – Recommend rivers that best represent Utah ORVs that could be adversely affected by existing or reasonably foreseeable future water resources projects and other developmental activities.

This alternative has a reduced representation of the range of recreation activities from Alternatives 3, 5, 6, and 7. Whitewater rafting on a designated segment would not be an available activity in this alternative. Two Blue Ribbon Fisheries would be recommended as suitable in this alternative: they include Huntington Creek and the Lower Left Fork of Huntington. Of those two, only Huntington Creek is noted for the Outstanding Remarkable Value of Recreation.

The segments determined not suitable for wild and scenic designation would be released from Wild and Scenic River interim protection and impacts on recreation may occur as discussed in the General Environmental Impacts section. No segments determined not suitable in this alternative has reasonably foreseeable water projects on it which if developed would change the current recreation opportunities/experience, see Table 3.12.5.

Alternative 5 – Recommend rivers with low cost for management that are consistent with other Federal wild and scenic studies and which have limited negative impact to community economic development.

A range of landscapes (arid desert to mountain landscapes) would be available for river related recreation. The settings range from primitive with no facilities to rural with facilities such as boat ramps and roads. Rivers classified as Wild, Scenic, and Recreational would all be represented in this alternative. One Blue Ribbon Fishery (13 miles) with the outstanding remarkable recreation value would be recommended as suitable for designation, the Green River.

The segments determined not suitable for wild and scenic designation would be released from Wild and Scenic River interim protection and impacts on recreation may occur as discussed in the above General Environmental Impacts section. Huntington Creek has reasonably foreseeable water projects on it which if developed would change the current recreation opportunities/experience, see Tables 3.12.5.

Alternative 6 – Recommend river segments recognized by public groups that represent a diversity of river systems in Utah and those that face future threats.

This alternative includes recreation representative segments from the Ashley, Dixie, Manti-La Sal and Wasatch-Cache National Forests. The settings range from primitive with no facilities to rural with facilities such as boat ramps and roads. A range of landscapes (arid desert to mountain landscapes) would be available for river related recreation. Rivers classified as Wild, Scenic, and Recreational would all be represented in the designation of rivers in this alternative. Four Blue Ribbon Fisheries (63 miles) would receive WSR designation in this alternative, including: Huntington Creek, Green River, Lower Left Fork of Huntington, the Logan River: Idaho State line to confluence with Beaver Creek, and the Logan River: Confluence with Beaver Creek to bridge at Guinavah-Malibu Campground. Of these five segments, Huntington Creek, the Green River, and the Logan River: Confluence with Beaver Creek to bridge at Guinavah-Malibu Campground. Of Recreation.

The segments determined not suitable for wild and scenic designation would be released from Wild and Scenic River interim protection and impacts on recreation may occur as discussed in the General Environmental Impacts section.

Alternative 7 - Recommend river segments that reflect the broad range of public comments and emphasize specific suitability factors.

This alternative recommends rivers that support a full range of recreation activities to be available on segments that are located across the state and on each National Forest in Utah except the Manti-La Sal. In this alternative, a suitable determination would be made for 10 river segments including 74 miles classified as Wild, 22 miles classified as Scenic, and 12 miles classified as Recreational. Of the 10 segments, five have outstandingly remarkable values of recreation including the Green River, a Blue Ribbon Fishery.

The segments determined not suitable for wild and scenic designation would be released from Wild and Scenic River interim protection and impacts on recreation may occur as discussed in the above General Environmental Impacts section.

3.9 Roads/Rights of Way

Introduction

Detailed information for Section 3.9 came from Appendix A – Suitability Evaluation Reports, Transportation/Facilities/Other Developments as well as from Geocommunicator.gov, the Bureau of Land Managements Lands Record Database.

Affected Environment

Three national scenic byways, several state scenic byways, several county roads and numerous Forest Service roads parallel, cross and or are within the corridor of many of the eligible waterways being considered. The existing bridges, abutments, culverts, rip-rap, and guard rails did not preclude finding adjacent waterways eligible for Wild and Scenic River consideration. These road systems provide access points to the river wherever they cross and multiple access points when they parallel a river like Highway 89 along the Logan River or Highway 31 along Huntington Creek. Over time, these roads will continue to receive maintenance, and bridges will be replaced and or upgraded as necessary.

At eligibility Forests determined a temporary classification for each segment, with the existence of roads as one of the determination factors. Thirty-seven full segments and eight partial segments were classified as Wild being generally inaccessible except by trail (no roads), among other requirements. Twenty-three full segments and six partial segments were classified as Scenic having shorelines largely undeveloped, but accessible in places by roads (i.e., roads may cross but generally not parallel the river). Fifteen full and six partial segments were classified as Recreational being readily accessible by road or railroad. Most roads on the forest are maintained by the Forest Service. Other routes are county or state roads and have an established right of way. Sixteen of the segments have roads with rights of way within the ¹/₄ mile river corridor. Eight of these segments are classified as Recreational, five are classified as Scenic, and three are classified as Wild.

Many rights of way exist in the segment corridors as well, not only for roads, but utility corridors, irrigation ditches, oil and gas pipelines. Other types of rights of way are granted based on need and filed with the Bureau of Land Management. Table 3.9.1 shows current rights of way, including road rights of way, by segment. Segments not appearing in the table do not have existing rights of way. It is important to note that it is possible for a road right of way to exist in Bureau of Land Management records, without actual physical evidence of a road on the ground. It is also possible for a road to exist on the ground without a right of way filed with the Bureau of Land Management. Thus the following table does not show all existing roads.

Eligible Segment	Miles	Classification	Road Rights Of Way	Other Rights Of Way	Found Suitable in Alternatives			
		Ashley I	NF	· · · ·				
	24 se	gments of which 3 have	existing rigl	nts of ways				
Ashley Gorge Creek	10	Wild	none	1 phone, 2 water facilities	3			
Green River	13	Scenic	1	2 phone, 2 pipelines, 1power, 1 reservoir	3, 5, 6,7			
Lower Main Sheep Creek	4	Recreational	2	none	3, 5			
Dixie NF 10 segments of which 0 have existing rights of way								
	4 se	Fishlake gments of which 0 have		nts of way				

Table 3.9.1. Segments with existing Rights of Way.

			Road		Found		
Eligible Segment	Miles	Classification	Rights Of Way	Other Rights Of Way	Suitable in Alternatives		
	Manti-La Sal NF						
	10 s	egments of which 6 have		hts of way			
Chippean and Allen Canyons	21	Scenic: (2.6 mi); Recreational: (19 mi.)	1	none	*		
Fish Creek and Gooseberry Creek	21	Scenic (17.05 mi); Recreational (3.6 mi.)	none	1 irrigation facility, 1pipeline, 1 reservoir	4, 6		
Huntington Creek	19	Recreational	1	3 power, 1 phone, 1 water facility	4, 6		
Mill Creek Gorge	3	Wild	1	none	5		
Miners Basin (Placer Creek)	2	Recreational	1	1 mineral surface right	*		
Roc Creek	9	Wild	1	none	3, 5		
	4 s	Uinta National egments of which 1 has e		its of way			
Little Provo Deer Creek	3	Recreational	1	none	3, 6,7		
		Wasatch-Cac					
	33 se	egments of which 13 have	e existing rig	ghts of way			
Beaver Creek: boundary of SITLA land to mouth	3	Recreational	1	none	3, 6		
Blacks Fork	3	Recreational	1	none	*		
Boundary Creek	4	Wild	2	1 utility	6		
Little Cottonwood Creek	8	Recreational	3	1 utility	3		
Lower Logan River	19	Recreational	2	1 utility	3, 6		
Upper Logan River: State line to Beaver	7	Scenic	1	none	3, 6		
Main Fork Weber River	6	Scenic	none	1 irrigation facility	*		
Middle Fork Beaver Cr	11	Wild (6.9 Mi.); Scenic(4.2mi)	1	none	3, 5, 6		
Middle Fork Weber	6	Wild	none	1 irrigation facility	*		
Provo River: Trial Lake to U35 Bridge	20	Recreational	none	1 ditch	6		
Temple Fork	6	Scenic	none	1 utility	3, 6		
West Fork Blacks Fork	12	Wild (8 Mi); Scenic (3.9 Mi)	2	none	3, 5		
West Fork Smiths Fork	14	Wild (4 mi); Scenic (10 mi)	3	none	3		

* Segments only occur in Alternatives 1 and 2

Environmental Consequences

See Table 3.1.1 for restriction to activities within stream corridors based on classification. Refer to Table 3.1.2 for a list of basic assumptions.

Section 3.9 addresses one issue:

Issue 2 – Activities could be enhanced, foreclosed, or limited if the river segment and its corridor were included in a National System. The measurement indicator for roads/rights of way resources is miles of river by Wild, Scenic, and/or Recreational classification and a list of reasonably foreseeable roads/rights of way activities affected by designation.

Table 3.9.2 summarizes miles of segments found eligible per classification per alternative.

	Recreational	Scenic	Wild	Approx. Wild miles not already in Wilderness or RNA
Alternative 1	0	0	0	0
Alternative 2	0	0	0	0
Alternative 3	94 miles	98 miles	179 miles	45 miles
Alternative 4	23 miles	22 miles	0 miles	0
Alternative 5	48 miles	89 miles	394 miles	68 miles
Alternative 6	112	113 miles	216 miles	26 miles
Alternative 7	12	22	74	0

Table 3.9.2. Miles of segments found suitable per classification per alternative.

General Environmental Impacts

Overall there is not expected to be any significant consequences on the existing roads, bridges, highways or rights of way with any of the alternatives recommending river designations. Alternative 2 may affect existing roads depending on what water projects are developed. Regardless of designation, there is the possibility that bridges or highway design could be modified to avoid effects to the free-flowing character of recommended rivers or to address fish passage issues. Wild rivers preclude future road building within their corridors, including logging roads. Alternatives with more Wild river recommendations (outside areas previously designated as Wilderness or Research Natural Area) would preclude more future road building proposals in those corridors.

Alternative 1 – No action, maintain eligibility of all river segments.

All 86 river segments (840 miles) would continue to be managed as eligible for their potential inclusion into the National System, and the Forest Service would continue to use its existing authorities to protect free flow, water quality, ORVs, and recommended classification including road development (see Table 3.9.1). The identified ORVs are afforded adequate protection, subject to valid existing rights (when eligible). Table 3.1.1 shows what activities are compatible with each classification specifically; in corridors around segments classified as Wild no new roadways would be built. In corridors around segments classified as Wild no new roadways would be built. In corridors around segments classified as Recreational new roads could be built. No withdrawal or comprehensive river management plans would be created allowing rights of way, and easements to occur in accordance with current Forest Plans and existing laws and regulations. Existing roads, rights of way or future rights of way may be adversely affected by the projects of others for which the Forest Service has no or limited authority (e.g., development of a federal dam, or licensing of a hydropower plant.) If these projects were built they may or may not affect the current roads and rights of way in the area.

Alternative 2 – No rivers recommended.

Under this alternative, a determination would be made that all 86 segments (840 miles) are not suitable and released from Wild and Scenic River interim protection. Protection of river values would continue to be managed by the standards provided in the underlying Forest Plans for the area, which can be amended as needs emerge, with roads and existing rights of way allowed in all areas, and future development of rights of way or roads allowed in areas outside of Wilderness or RNAs and consistent with Forest travel management plans. Choosing this alternative would not in itself initiate any changes to roads or rights of way.

Over time dams and water projects could be approved for some segments, depending on area management

standards, resulting in the creation of reservoirs and associated facilities. If reservoirs are developed on some of the rivers such as Huntington Creek the ability to use some roads may be limited by the water projects, and other roads may be built to supplement the projects.

Most segments will not be affected by water development projects or other activities and here roads and rights of way management will generally remain the same. Segments would be managed as per Forest Plan standards and existing laws and regulations. Segments without water resource potential, or in extremely rugged, inaccessible areas, may remain undeveloped. Additionally, segments located in Wilderness and Research Natural Areas will continue to exclude the possibility of new roads, and limited rights of way.

Alternative 3 – Recommend rivers that best represent Utah ORVs while having the least affect on existing or reasonably foreseeable future water resources projects and other developmental activities.

The 43 segments (370 miles) that would be found suitable for wild and scenic designation in Alternative 3 would continue to receive interim protection, the effects of which are explained in Alternative 1 analysis including maintenance of the classification, specifically concerning the construction of roads, and could be congressionally designated.

Congressional action would require a comprehensive river management plan be developed within three years of designation. Of the 179 miles of segments classified as Wild, approximately 45 miles are in areas not already designated a Wilderness or Research Natural Area and would also not have future roads; however trails and vehicles could be used or built contingent on congressional intent and river management objectives defined in legislation and through the river planning process. Generally, access routes within the river corridors would continue to be available for public use. However, if that type of use adversely affected the ORVs identified for the river area, the route could be closed or regulated. Acceptability may be determined by historical or valid rights involved, or subject to, specific legislative language, if provided, for motorized use (vehicles or watercraft powered by motors). Motorized use on land or water is best determined by the comprehensive river management planning process and considers factors such as effects (positive or negative) on river values, user demand for such motorized recreation, health and safety to users, and acceptability with desired experiences and other values for which the river was designated. The 192 miles of segments with Scenic and Recreational classifications would be managed to protect their ORVs, possibly which may limit or encourage the development of new roads, if required.

Existing rights of way would remain as before designation. In Alternative 3, six segments have rights of way on them. Specifically in the Wild and Scenic Rivers Act it notes, "Nothing in this section shall be construed to abrogate any existing rights, privileges, or contracts affecting Federal lands held by any private party without the consent of said party. Nothing in this Act shall preclude the improvement of any existing and or right of way within the boundaries of the segment designated" (Sec. 12 [16 usu 1283] (b) Management Policies). In addition, future rights of way are possible in the designated segment. "The Secretary of the Interior or the Secretary of Agriculture, as the case may be, may grant easements and rights-of-way upon, over, under, or through any component of the national wild and scenic rivers system in accordance with the laws applicable to the national park system and the national forest system, respectively. Provided that any conditions precedent to granting such easements and rights-of-way shall be related to the policy and purpose of this Act", (Sec. 13 [16 USC 1284] g). "In the absence of reasonable alternative routes, new public utility rights-of-way on Federal lands affecting a Wild and Scenic River area or study area will be permitted. Where new rights-of-way are unavoidable locations and construction techniques will be selected to minimize adverse effects on scenic, recreational, fish and wildlife and other values of the river area." Other legislation applicable to the various managing agencies

may also apply to wild and scenic river areas. Where conflict exists between the provisions of the Wild and Scenic Rivers Act and other acts applicable to lands within the system, the more restrictive provisions providing for protection of the river values shall apply." (Wild and Scenic River Guide, Federal Register /Vol 47, No 173/ Tuesday, September 7, 1982).

The segments determined not suitable for wild and scenic designation in Alternative 3 would be released from Wild and Scenic River interim protection and effects on the development of roads or rights of way as discussed in Alternative 2 would apply.

Alternative 4 – Recommend rivers that best represent Utah ORVs that could be adversely affected by existing or reasonably foreseeable future water resources projects and other developmental activities.

The 3 segments (45 miles) that would be found suitable for wild and scenic designation would continue to receive interim protection the effects of which are explained in Alternative 1 analysis, and could be congressionally designated. Congressional action would require a comprehensive river management plan be developed within three years of designation. Those segments would be managed to protect their ORVs possibly limiting the creation of new roads or rights of way, if required. Of the 3 segments found suitable in Alternative 4, 2 segments have rights of way on them. There are no miles in this alternative classified as Wild. The 45 miles of segments with Scenic and Recreational classifications would be managed to protect their ORVs, which may limit or encourage the development of new roads, if required.

The 83 segments determined not suitable for wild and scenic designation in Alternative 4 would be released from Wild and Scenic River interim protection and effects on the development of roads or rights of way as discussed in Alternative 2 would apply.

Alternative 5 – Recommend rivers with low cost for management that are consistent with other Federal wild and scenic studies and which have limited negative impact to community economic development.

The 50 segments (530 miles) that would be found suitable for wild and scenic designation in Alternative 5 would continue to receive interim protection the effects of which are explained in Alternative 1 analysis, and could be congressionally designated which would then require a comprehensive river management plan be developed within three years of designation. Those segments would be managed to protect their ORVs possibly limiting the creation of new roads or rights of way, if required. In this alternative, of the 394 river miles that would be managed as Wild, approximately 68 miles are in areas not already designated as Wilderness or a Research Natural Area, where roads are already excluded. Of the 50 segments found suitable in Alternative 5, 6 segments have rights of way on them. The 137 miles of segments with scenic and recreational classifications would be managed to protect their ORVs, possibly which may limit or encourage the development of new roads, if required.

The 36 segments determined not suitable for wild and scenic designation in Alternative 5 would be released from Wild and Scenic River interim protection and effects to roads and rights of way as discussed in Alternative 2 would apply.

Alternative 6 – Recommend river segments recognized by public groups that represent a diversity of river systems in Utah and those that face future threats.

The 40 segments (441 miles) that would be found suitable for wild and scenic designation in Alternative 6 would continue to receive interim protection the effects of which are explained in Alternative 1 analysis, and could be congressionally designated which would then require a comprehensive river management

plan be developed within three years of designation. Those segments would be managed to protect their ORVs possibly limiting the creation of new roads or rights of way, if required. Of the 40 segments found suitable in Alternative 6, 11 segments have Rights of Way on them. In this alternative, of the 216 river miles that would be managed as Wild, approximately 26 miles are in areas not already designated as Wilderness or Research Natural Area. The 225 miles of segments with Scenic and Recreational classifications would be managed to protect their ORVs, possibly which may limit or encourage the development of new roads, if required.

The 46 segments determined not suitable for wild and scenic designation would be released from Wild and Scenic River interim protection and effects to roads and rights of way as discussed in Alternative 2 would apply.

Alternative 7 – Recommend river segments that reflect the broad range of public comments and emphasize specific suitability factors.

The ten segments (108 miles) that would be found suitable for wild and scenic designation in Alternative 7 would continue to receive interim protection the effects of which are explained in Alternative 1 analysis, and could be congressionally designated which would then require a comprehensive river management plan be developed within three years of designation. Those segments would be managed to protect their ORVs possibly limiting the creation of new roads or rights of way, if required. Of the 10 segments found suitable in Alternative 7, two segments have Rights of Way on them. In this alternative, of the 74 river miles that would be managed as Wild, zero miles are in areas not already designated as Wilderness or Research Natural Area. The 34 miles of segments with Scenic and Recreational classifications would be managed to protect their ORVs, possibly which may limit or encourage the development of new roads, if required.

The 76 segments determined not suitable for wild and scenic designation would be released from Wild and Scenic River interim protection and effects to roads and rights of way as discussed in Alternative 2 would apply.

3.10 Social and Economic Resources_

Introduction - Current Social and Economic Trends in Utah

Utah's 2006 population of approximately 2.6 million reflects steady growth of 2 to 3% per year over the past decade, with an overall increase of 14.2% since 2000. Eighty percent of Utah's population lives in the six county area surrounding Salt Lake City (Utah, Salt Lake, Davis, Weber, Box Elder, and Tooele Counties) known as the "Wasatch Front." However, past and projected population growth varies by county (Table 3.10.1)¹.

¹ Variation in population estimates occurs. Data used in preparing this document was drawn from US Census data, the Utah Governor's Office of Planning and Budget, the Economic Development Corporation of Utah (EDCUTAH), and the Utah Department of Workforce Services.

County	2000	2005	% growth (2000- 2005)	2010 Forecast	% growth forecast (2005-2010)	2020 Forecast	% growth forecast (2010-2020)
Box Elder	42,860	45,142	5.3%	49,254	9.1%	61,675	25.2%
Cache	91,897	102,477	11.5%	114,304	11.5%	147,776	29.3%
Carbon	20,396	19,205	-5.8%	19,023	-0.9%	20,982	10.3%
Daggett	933	967	3.6%	1,024	5.9%	1,141	11.4%
Duchesne	14,397	15,043	4.5%	15,897	5.7%	19,021	19.7%
Emery	10,782	10,492	-2.7%	10,346	-1.4%	11,359	9.8%
Garfield	4,763	4,645	-2.5%	4,955	6.7%	5,973	20.5%
Grand	8,537	8,691	1.8%	9,039	4.0%	9,751	7.9%
Kane	6,037	6,093	0.9%	6,618	8.6%	8,359	26.3%
Millard	12,461	13,305	6.8%	14,199	6.7%	18,386	29.5%
Piute	1,436	1,356	-5.6%	1,503	10.8%	1,790	19.1%
Salt Lake	902,777	970,748	7.5%	1,053,258	8.5%	1,230,817	16.9%
Sanpete	22,846	25,447	11.4%	27,904	9.7%	32,902	17.9%
San Juan	14,360	14,444	0.6%	14,481	0.3%	15,419	6.5%
Sevier	18,938	19,494	2.9%	21,038	7.9%	24,855	18.1%
Summit	30,048	36,417	21.2%	44,511	22.2%	65,001	46.0%
Uintah	25,297	26,317	4.0%	27,071	2.9%	29,289	8.2%
Utah	371,894	453,977	22.1%	527,502	16.2%	661,319	25.4%
Wasatch	15,433	20,138	30.5%	25,516	26.7%	37,082	45.3%
Washington	91,104	125,010	37.2%	162,544	30.0%	251,896	55.0%
Weber	197,541	212,707	7.7%	230,145	8.2%	271,339	17.9%

Table 3.10.1. Utah population by county 2000-2020 (projected).

Source: Utah Governor's Office of Planning and Budget

Economic growth across Utah was strong in 2006. Growth is projected to continue in 2007, although it is expected to moderate somewhat. Specific industry highlights include: 1) travel and tourism, with all five major industry sectors showing growth in 2006 (including a third consecutive year of record skiing visits); 2) increases in metal, coal, and industrial mineral production and prices led to a record \$7.6 billion dollars (estimated) in energy and mineral production across Utah; and 3) changes in the structure of agriculture, with cattle prices declining in 2006 and new demand for grain (corn) as a source of energy. Technology industries continue to grow and provide jobs with higher than average salaries. Growth is also evident in manufacturing and construction sectors.

Data from Utah and across the USA suggest a downward employment trend in traditional rural economics, such as agriculture and mining, in conjunction with increasing service and professional employment (Table 3.10.2).

Table 3.10.2.	. Utah employment	projections by ma	jor industry.

Industry	2001	2010	% growth (2001-2010)	2020	% growth (2010-2020)
Natural Resources & Mining	32,282	29,895	-7.4%	28,228	-5.6%
Construction	95,869	114,959	19.9%	141,999	23.5%

Industry	2001	2010	% growth (2001-2010)	2020	% growth (2010-2020)
Manufacturing	127,828	131,677	3.0%	150,920	14.6%
Trade, Transportation, Utilities	259,741	305,185	17.5%	342,687	12.3%
Information	36,535	38,134	4.4%	41,166	8.0%
Financial Activity	130,519	163,555	25.3%	194,359	18.8%
Professional & Business Services	181,034	236,776	30.8%	301,647	27.4%
Education & Health Services	134,218	191,684	42.8%	294,044	53.4%
Leisure & Hospitality	115,490	146,355	26.7%	175,690	20.0%
Other Services	72,467	93,441	28.9%	113,366	21.3%
Government	206,594	246,064	19.1%	299,991	21.9%
Total	1,392,577	1,697,725	21.9%	2,084,097	22.8%

Source: Governor's Office of Planning and Budget, 2005 Baseline Projections.

Affected Environment

County Profiles

The unique cultural and natural heritage of each of Utah's counties results in diverse opportunities for economic development across the state. However, all counties face similar challenges for some broad trends. For example, the availability, current use of, and future plans for water resources is of concern across Utah. Changing demographics and growth patterns further affect county growth, influencing a broad spectrum of industries and related resources. Information provided in this section was drawn from Appendix A – Suitability Evaluation Reports, individual county websites and associated economic development reports, the Utah Department of Workforce Services (DWS), the Utah Governor's Office of Planning and Budget, and the Economic Development Corporation of Utah (EDCUTAH).

Box Elder County

Agriculture and manufacturing are major elements of Box Elder's economy. Agricultural production (crops and livestock) accounts for 43 percent of land use. Manufacturing industries include space technology, motor vehicle parts, iron and steel products, and furniture; these account for 40 percent of total nonagricultural employment. As state growth continues into northern areas, pressure to shift land use from traditional agricultural use to residential and commercial use is expected to rise. In 2006, the population of Box Elder County was 44,832. Brigham City, the county seat, had a 2006 population of 17,585. The economy of the local community of Willard (population ~2000) has centered on agriculture; major area employers are the nearby Hill Air Force Base (AFB), Internal Revenue Service (IRS), Thiokol Corporation, and Morton International.

Cache County

Historically, the processing and distribution of agricultural products has been a mainstay of Cache County. Utah State University (USU) employs approximately 6,000 individuals; USU's research activities and operations have stimulated further job growth. Losses in the manufacturing sector are being replaced by service sector jobs, including a growing tourism sector. An expanding population and high rate of growth is resulting in the conversion of agricultural landscapes to urban, commercial, and industrial development. Growth is expected to continue. Logan City, with a 2006 population of 44,295 is the largest city and the county seat.

Carbon County

Historically, coal has dominated the Carbon County economy. During the 1990s, diversification into transportation, trade, government, and services broadened the economic base; the county's position as a regional hub has helped in local diversification. The College of Eastern Utah also provides employment opportunities. Potential growth is limited by available water; the county is dependent on the Wasatch plateau for agricultural, culinary, and industrial water. In 2006, the population of Carbon County was 18,220, with 7,329 people living in the county seat of Price.

Daggett County

Government services and the operation of Flaming Gorge Dam dominate the economy of Daggett County. Traditional land uses of agriculture, timber harvest, and livestock grazing have been important over time. Tourism and outdoor recreation have grown significantly, and are now a major component of the county's economy; economic development while maintaining the county's rural character, culture, and lifestyle is one goal of the county's Economic Development Action Plan. The 2006 population of Daggett County was estimated at 896; the county seat of Manila has approximately 685 residents.

Duchesne County

While oil and gas are integral to the Duchesne County economy, government services, as well as trade, transportation and utilities are growing economic components. In addition, the growth of Ute Tribal enterprises is an important element of the economy in this area. Agriculture, traditional land uses, and tourism are important across the Uintah Basin, particularly in rural environments. Downstream communities are dependent upon water from the watersheds located on public lands. In 2006, the population of Duchesne County was 14,472; Roosevelt is the largest city (2006 population 4,377), and the county seat of Duchesne had 1,413 residents in 2006.

Emery County

Mining, transportation, communications, utilities, and government are mainstays of the Emery County economy. Electricity generation and auxiliary businesses (i.e., fuel provision for power plants) are an important base for the area's economy. Livestock ranching remains an important agricultural use; agricultural specialty products are also part of the economy. Recreation and tourism are emerging and growing as aspects of the county economy. Water in this area is over-appropriated and in relatively short supply. In 2006, the population of Emery County was 10,115, with 1,539 people living in Castle Dale, the largest city and county seat.

Garfield County

The economy of Garfield County has traditionally been based on natural resources. However, industries such as farming, ranching, and timber are under pressure from rising land values. With over one million acres of federal land including portions of the Grand Staircase-Escalante National Monument (GSENM), Bryce Canyon and Capitol Reef National Parks, and Glen Canyon National Recreation Area, over 90% of the county is federal land; recreation and tourism jobs form a large sector of the Garfield County economy. A recent Utah State Visitor Study of the GSENM reported that approximately 600,000 visitors spent approximately \$20.6 million dollars in Garfield and Kane counties. This study reflects the economic contribution of front-country visitors, estimated at \$500 per three-member group. However, unemployment rates in Garfield County are high and personal income levels are low relative to the rest of the state. In 2006, the population of Garfield County was 4,082; the 2006 population of the county seat, Panguitch, was 1,414. Population growth is expected to be low.

Kane County

A gateway to several large, heavily visited national parks (Bryce Canyon, Zion, and Grand Canyon), as well as Lake Powell and the Grand Staircase-Escalante National Monument, Kane County has seen strong growth in the recreation, tourism, and service sectors of the economy. Federal land is prominent in Kane County, largely managed by the Bureau of Land Management (BLM). Traditional natural resource-based

activities have historically dominated; recent diversification includes local manufacturing and an animal rescue firm. Second home ownership has increased on private lands. In 2006, the population of Kane County was 5,803; the 2006 population of the county seat, Kanab, was 3,372.

Montrose County, Colorado

Home of Black Canyon of the Gunnison National Park and the Gunnison Gorge National Recreation and Wilderness Areas, Montrose County has 37,500 residents in 2,200 square miles. Public lands (including Forest Service, BLM, and National Park Service lands) make up a large portion of the county; retail trade, manufacturing, and service industries form the county's economic base. In addition, Montrose County is considered the 'agricultural hub' of the western slope area.

Piute County

One of the smallest counties in Utah (763 square miles), Piute County has recently experienced employment growth in the non-agricultural sector (its traditional base.) Tourism and recreation offer some job opportunities; attractions include nearby parks and reservoirs, the Utah Heritage Highway 89 and ATV trail use. Agriculture (including dairy and beef cattle), and trucking are also important to the local economy. In 2006, the county population was 1,288; the largest city in 2006 was Circleville (population 455); Junction is the county seat (2006 population 156).

Salt Lake County

With a 2006 population of 996,374, and approximately 48% of the state's jobs, Salt Lake County is the heart of state government and financial services. The county's economic base is broad, and includes government, professional services, trade/transportation/utilities, leisure/hospitality, education and health services, and manufacturing. Growth is strong and expected to continue, supported by a well-developed infrastructure as well as proximity and access to other regional centers. Some large employers include the State of Utah, the University of Utah, Delta Airlines, and UPS, among others.

San Juan County

Government, trade, and services related to tourism and recreation form the major bases of San Juan County's economy. A significant portion of the county is State, Federal, or Navajo Reservation Land; access to recreational opportunities including several state parks and National Parks and Monuments supports tourism and recreation-related employment. However, unemployment figures are high; overall San Juan County is economically depressed. The Navajo Nation is home to the state's largest tribe, and occupies much of the southern area of the county. In 2006, the population of San Juan County was 13,099; the 2006 population of the county seat, Monticello, was 1,675. Blanding, the largest city, had a 2006 population of 2,847.

Sanpete County

Much of Sanpete County's employment and economic base is based in agriculture; the value of agricultural production in 2006 was \$111.5 million dollars. Sanpete County is home to the largest breeding sheep and lamb production in Utah (51,000), as well as substantial turkey production and processing through the Moroni Feed Cooperative with Norbest, Inc. However, the public sector also accounts for a large part of the employment base, including Snow College, the regional prison in Gunnison, and two regional school districts. Trade, transportation, and utilities, as well as manufacturing, education, health and social services, and leisure and hospitality also contribute to the economy. Similar to Carbon County, potential growth is limited by available water; the county is dependent on the Wasatch plateau for agricultural, culinary, and industrial water. In 2006, the county population was 23,049. Although Manti is the county seat, the largest city is Ephraim, with a 2006 population of 4,745.

Sevier County

Sevier County's largest employment sectors are trade, government, and services. Large employers

include the Sevier County school district, Canyon Fuels Company, Barney Trucking, and Wal-Mart, among others. Economic activity has varied in the past few years, including periods of overall job losses. However, the recent growth trend (including approximately 400 net new jobs in 2006, primarily as a result of expansion in wholesale trade, retail trade, and transportation) is expected to continue. Richfield is the largest city and county seat (2006 population 6,353); 2006 county population was 18,589.

Summit County

Summit County, once reliant on natural resource extraction, has transformed into a growing service economy; the development of tourism, skiing, and real estate industries reflect the area's scenic appeal and recreational opportunities. Rural areas support cattle ranching and tourism, while the residential/resort growth of Park City has supported a substantial construction industry, and the 2002 Winter Olympics underlined the role of skiing tourism in the local economy. National Forest System land is quickly becoming a four-season destination. Leisure and hospitality is the largest employment base, with trade, transportation and utilities, and government also providing significant employment opportunities. In 2006, the population of Summit County was 33,874, with 8,147 people living in Park City; the county seat is Coalville (population 1,338 in 2006).

Uinta County, Wyoming

At 2,088 square miles, Uinta County is one of the smallest counties in Wyoming. Government services, education, health care, and service-related businesses play a fundamental role in the local economy, along with mining and agriculture. Natural-resource based activities are a four-season attraction, and provide some job opportunities. Evanston, the county seat, had approximately 12,000 residents in 2005; the county population in 2003 was 20,729.

Uintah County

Oil and gas development, along with industries such as government, trade, recreation services, and Ute Indian Tribal enterprises shape the Uintah County economy. The Uintah and Ouray Indian Reservation is within and adjacent to county boundaries. In 2006, Uintah County's population was 25,960. Vernal (population 7,497 in 2006) is the largest city and the county seat, followed by Maeser (population 2,855 in 2000) and Naples (population 1,300 in 2000). Oil and gas development have led to boom and bust cycles, but the population, economy, and employment are expected to grow. Outdoor recreation/tourist attractions include Dinosaur National Monument, rafting on the Green and Yampa rivers, and winter sports. The Red Cloud Loop Scenic Backway is heavily traveled.

Utah County

Utah County is the second most populated county, with 466,469 residents in 2006. Provo City, the county seat, and the largest city (2006 population: 130,144) is combined with Orem (2006 population: 102,912) to form one of Utah's second largest Metropolitan Statistical Areas (MSA). Brigham Young University (BYU), Utah Valley University (formerly Utah Valley State College), and computer/technology industries are part of a strong economic base. Utah County is an urban county; approximately 25% (343,000 acres) of the county is farmed.

Wasatch County

Close to, yet insulated from the major urban centers of the Wasatch Front, recreation is a major industry for Wasatch County. Mt. Timpanogos and the Wasatch Mountains attract recreation users; the Strawberry and Jordanelle Reservoirs offer fishing opportunities. Sundance ski area and Brigham Young University's Aspen Grove Facility are nearby; both facilities are major attractions that contribute to the economy of the area. Approximately 9% of Wasatch County is farmed. In 2006, Wasatch County's population was 18,384. Heber (population 8,624 in 2006) is the largest city and the county seat, located just 44 miles from Salt Lake City.

Washington County

One of the fastest growing counties in Utah, Washington County has experienced an increase in conflicts over the availability of private land, water, and open space. A booming economy has caused a tight labor market as well as spikes in home prices. Trade, transportation, and utilities form the largest sector of the county's economy; traditional industries, such as farming and ranching have decreased, but are still mainstays of local communities. Overall the economic base is relatively diverse, and job growth is expected to continue. The county's 2006 population was 113,394; the county seat of St. George had a 2006 population of 61,173.

Weber County

The Weber County economy is diverse, with government, trade/transportation/utilities, education, health services, professional and business services, manufacturing, and leisure/hospitality all contributing to steady growth. Proximity to both the urban Wasatch Front and the Wasatch Range ensures access to a variety of employment and recreational opportunities. Snowbasin Ski Resort, in the Ogden Valley, hosted the 2002 Winter Olympics; year-round tourism and recreational opportunities are available. The county's 2006 population was 201,808; the county seat of Ogden had a 2006 population of 76,248.

Environmental Consequences

Measurement Indicators and Outline of the Chapter

Section 3.10 addresses two issues:

Issue 3 – Designation of a Wild and Scenic River could change the economy of a community. Measurement indicators used in this analysis are based on river segments by county and include the current population and expected growth of counties, as well as potential economic and/or social impacts (e.g., as related to water uses and reasonably foreseeable development, employment, visitor/recreation use, and resource uses). This information was drawn from Forest Suitability Evaluation Reports (Appendix A – Suitability Evaluation Reports), Utah Department of Workforce Services (DWS), Utah Governor's Office of Planning and Budget (GOPB), the Economic Development Corporation of Utah (EDCUTAH), US Census resources, individual county websites, and the Utah State University (USU) Draft Final Report: Wild and Scenic River Study (Burr 2007), the USU Final Report: Wild and Scenic River Study (Keith 2007) and the Compendium of Questions and Answers Relating to Wild and Scenic Rivers developed by the Interagency Wild and Scenic Rivers Coordinating Council².

Issue 6 – Consistency with state, county, and local government laws and plans. It addresses the measurement indicator: consistency with county plans.

In this section, general economic and social impacts of Alternatives 1 through 7 are discussed. Tables 3.10.3 through 3.10.7 display the counties potentially affected by selected WSR segments for each alternative. Next, applicable alternatives are discussed by county; Tables 3.10.8 through 3.10.43 display the estimated costs and potential impacts of designation for each alternative in each county.

Finally, Table 3.10.44 presents counties' support or opposition to designation in relation to economic and/or social impacts. This information was drawn from applicable suitability factors from the Forest

² This document does not provide conclusive effects on local economies (i.e., economic models or statistical analysis). Here, as in each alternative, discussion of potential impacts is based on currently available information, including Forest Suitability Evaluation Reports (Appendix A – SERs), Utah Department of Workforce Services (DWS), Utah Governor's Office of Planning and Budget (GOPB), the Economic Development Corporation of Utah (EDCUTAH), US Census resources, individual county websites, the *Compendium of Questions and Answers Relating to Wild and Scenic Rivers* developed by the Interagency Wild and Scenic Rivers Coordinating Council, the Utah State University (USU) *Draft Final Report: Wild and Scenic River Study*, and the USU *Final Report: Wild and Scenic River Study*².

Suitability Evaluation Reports (Appendix A – Suitability Evaluation Reports) and comments received by counties as part of the suitability assessment process, including comments on the DEIS. Many, but not all, counties indicated support of or concern with social and economic aspects of designation.

Potential Economic and Social Impacts of Proposed WSR Designation

National Forests in general make important contributions to local and regional economies, providing water, recreation opportunities that support service enterprises, as well as in the production of forest products. Public concerns about WSR designation include the social and economic aspects of water uses and development, access, employment, visitor/recreation use, and resource uses such as grazing, agriculture, mineral and energy resource extraction, and timber harvest.

Each of the seven alternatives presented in this document may result in a range of social and economic effects on local communities, counties, and the State of Utah. Effects range from no discernible social or economic impact to potentially large effects on individuals and specific industries (most commonly with respect to the development of reasonably foreseeable water projects and associated activities.)

Social and economic conditions such as population growth rates, employment rates by sector, established travel and tourism industries, and diversity of the economic base vary across Utah counties. Thus, counties with segments under consideration are likely to experience unique social and economic impacts as a result of WSR designation. Effects on economies dominated by rural industries may be different than effects on economies with an urban industry base. In some instances, impacts may be highly localized (i.e., experienced primarily by a city or town). For example, water is a scarce resource in Utah; decisions such as WSR designation have the potential to impact some counties/areas more than others.

Economic benefits, costs, and impacts of designation include the *use benefits* of recreation, tourism, and increased property values; the *non-use benefits* of existence values, vicarious use values, option values, and quasi-option (i.e., preservation or bequest) values; *out-of-pocket costs*, such as increased costs to firms or individuals for a variety of goods and services or reduced property values, and *opportunity* costs, including foregone agricultural, timber, mineral, industrial, or residential development (Keith et al. 2007).

While most of the lands adjacent to the segments under consideration are federally owned, in some cases, private lands adjoin proposed segments. In this situation, it has been suggested that lands adjacent to Wild and Scenic Rivers increase in value post-designation. However, land values are also influenced by long-term trends as well as the current and proposed land use. Definitive research on the effects of designation on land values is lacking (Keith et al. 2007).

Recreation-based economic benefits of designation can be substantial. As described in the Utah State University *Final Report: Wild and Scenic River* Study (Keith et al. 2007), while a 'designation effect' has yet to be clearly and scientifically demonstrated, a review of the available literature suggests that designation may be a factor that positively influences recreation demand and associated economic benefits. However, no statistically significant recreational effects of designation currently exist; while some studies indicate the presence of a 'designation effect', others may reflect general long-term trends or the effects of designation in conjunction with other regulations (e.g., the Endangered Species Act, National Environmental Policy Act) and area factors such as access and publicity. Media exposure is expected to increase use, at least in the short term, particularly when promotion and use are already in place (e.g., on a river with commercial rafting use); there is also potential for costs associated with this increased use (e.g., enforcement).

Quantifying the positive and negative impacts to local communities requires consideration of the direct, indirect, and induced (or indirect) effects of potential expenditures in different sections of the economy.

However, measuring the benefits, costs and economic impacts of Wild and Scenic River designation is not straightforward. Keith et al. (2007) concluded that river recreation appears to generate significant economic impact (benefits) in most cases. One study of the economic value of designating 11 Wild and Scenic rivers in Colorado concluded that the economic benefits were greater than the projected costs (including estimated losses to timber production, grazing, mining, and water development). Previous studies have shown positive economic impact (e.g., direct recreation expenditures associated with the designation of the Farmington River were estimated to have an economic impact of \$4.2 million (2007 dollars) and 63 jobs (in Keith et al. 2007).

Multiple economic benefits stem from the environmental benefits of protecting Wild and Scenic Rivers. Examples of benefits to natural environments include, but are not limited to: 1) clean water as a result of natural filtration, leading to lower water treatment costs borne by municipalities; and 2) preservation of wildlife habitat and biological diversity, leading to increased recreation opportunities such as hunting and birding. Natural systems may also capture runoff more effectively, holding and releasing water more slowly than more controlled systems. Finally, scenic and amenity values are important in drawing both visitors and new residents to an area.

While recreational impacts (primarily related to both the positive and negative elements of travel and tourism) are commonly considered as a result of wild and scenic river designation, additional impacts may include effects on the development of water projects, withdrawal of public lands from disposition, requirements for agency management, and energy/mineral development restrictions. Impacts on other resource activities such as timber harvesting and grazing will vary, based on the existing direction of land management and the type of classification (Wild, Scenic, or Recreational). Further, it is difficult to measure the intangible benefits of designation such as "existence values" (knowing that a river is protected) and "bequest values" (the value of preservation for future generations). Perspectives on designation may vary within and across groups at local, regional, and national levels.

Alternative 1 - No action, maintain eligibility of all river segments.

General Economic and Social Impacts

Under this alternative, current management practices for all 86 river segments (840 miles) identified for potential inclusion into the National System would continue. No overall changes in social or economic effects from the current management situation are projected. The county economic profiles presented in Section 3.10 would largely be unaffected by any designation effects; other factors unrelated to wild and scenic river designation would continue to direct the economic environments of the affected counties. There may be specific local effects where projects are modified to comply with Chapter 82.5 (Interim Management of Eligible or Suitable Rivers) of the Forest Service Land Management Planning Handbook (FSH 1909.12). For example, activities that would affect the bed/banks of river stretches or development that would change the setting and classification of river segments may be restricted. As no comprehensive river management plans would be produced, no planning costs would be incurred. Further, as segments would continue to be managed as eligible, no annual administration costs would be incurred.

Alternative 2 - No rivers recommended.

General Economic and Social Impacts

Under this alternative, a determination would be made that all 86 river segments (840 miles) are not suitable and released from Wild and Scenic interim protection. Management of forest resources, including these river segments, would continue as directed by Forest Plans and existing laws and

regulations. No overall change in social or economic effects from the current management direction is projected. Local zoning by county government regulates land uses on private lands, and would continue to do so. As no comprehensive river management plans would be produced, no planning costs would be incurred. Further, as no designations would occur, no annual administration costs would be incurred.

Effects for Alternatives 1 and 2 are similar; however, with no WSR protections in place, the river segments in Alternative 2 may be more conducive to economic development pressures. While administrative barriers to proposals may be less apparent, net effects are likely to be minimal, due to current protections in place, including compliance with existing laws and Forest Plan directions.

Alternative 3 - Recommend rivers that best represent Utah ORVs while having the least affect on existing or reasonably foreseeable future water resources projects and other developmental activities.

General Economic and Social Impacts

Overall, the economic and social impacts of Alternative 3 are expected to be minimal. None of the segments in Alternative 3 contain reasonably foreseeable water resources or other development projects that are incompatible with maintaining high quality ORVs. Thus, it is unlikely that existing commodity outputs or other developments that contribute to local economies would be hindered. Conversely, a measurable positive economic impact would not necessarily occur. In some areas, river designation has been shown to contribute to increased tourism and higher property values; in other areas this has not been shown to be the case. Current use levels, access, and established activities may influence the effects of designation. For example, publicized designation of an accessible area, close to an urban population, with established access and activities, may result in increased use and associated impacts (both positive and negative). Conversely, more remote areas with minimal current use and difficult access are less likely to experience social or economic impacts. Overall, designation should not change existing social or economic conditions.

Estimated costs² for development of Comprehensive River Management Plans (CRMPs) for each of the 43 river segments included in this alternative range from \$29,500 to \$88,212 per year for the 2- to 3-year process. Developing CRMPs for designated river segments may include, but is not limited to evaluation from specialists in biology, botany, hydrology, watershed, soils, and range. In addition, resource, ownership, water quality, use, and goals and desired conditions should be evaluated as part of a collaborative process.

Annual administration costs range from \$29,500 to \$88,212. Annual administration costs include ongoing development/management of lands and facilities, use capacity study and monitoring, collection and monitoring of management data, resource protection, enhancement projects, and reporting requirements.

Total estimated costs presented here are based on economies of scale resulting from combined planning and administration processes (i.e., for grouped segments or by forest). Savings of 20 to 40% off the stand-alone costs are projected. Thus, total estimated costs to develop Comprehensive River management Plans for all 43 river segments in this alternative is \$1,147,994 to \$1,530,659 per year for the 2- to 3-year process; estimated total annual administration cost is \$1,147,994 to \$1,530,659.

² These estimated costs were developed based on the documents "Estimated Costs of Wild and Scenic Rivers Program V.091104" and "Developing Costs for Administration of Forest Service Administered Wild and Scenic Rivers, July 10, 2001," and on information contained in Appendix A – Suitability Evaluation Reports for each segment. Estimated costs reflect adjustments for inflation (<u>http://www.bls.gov/cpi</u>).

The range of projected costs reflects the variance in complexity of ownership, recreation/visitor use, and resource management issues. Land acquisition is not included in these estimated costs. There are no plans at this time to purchase land in conjunction with the designation process. After designation there may be opportunities to purchase land from willing sellers within designated corridors.

See Tables 3.10.8 through 3.10.43 for a description of impacts by county and river segment.

Alternative 4 - Recommend rivers that best represent Utah ORVs that could be adversely affected by existing or reasonably foreseeable future water resources projects and other developmental activities.

General Economic and Social Impacts

Alternative 4 has some potential for social and economic impacts, primarily due to reasonably foreseeable water development projects associated with the segments under consideration. Counties with limited water resources, and whose planned growth necessitates the development of water projects, would experience the most impact. Effects on agriculture and industrial activities are primarily related to the availability of water. For example, operations at the Huntington Power Plant may be affected by designation.

There is potential for designation to affect mineral and energy resource development in some areas. However, designation does not necessarily preclude development. Some limitations may be imposed where leasable minerals are subject to conditions necessary to protect the values of the river corridor. Local zoning (by county government) regulates private land and would continue to do so regardless of designation. This alternative may have some social impact related to economic expectations for development and desire for growth.

Increases in visitor use and tourism are expected to vary by area, depending on level of publicity, access, and existing uses. Areas with established tourism and attractions may see an initial increase in visitation as a result of designation. Although visitor use may increase on some designated sections, significant and measurable positive economic impact may or may not occur; costs to address increased use (e.g., law enforcement, waste management, etc.) may also occur. In some areas, river designation has been shown to contribute to increased tourism and higher property values; in other areas this has not been shown to be the case. Current use levels, access, and established activities may influence the effects of designation. For example, publicized designation of an accessible area, close to an urban population, with established access and activities, may result in increased use and associated impacts (both positive and negative). Conversely, more remote areas with minimal current use and difficult access are less likely to experience social or economic impacts.

Estimated costs³ for development of Comprehensive River Management Plans (CRMPs) for each of the three river segments included in this alternative range from \$28,000 to \$90,000 per year for the 2- to 3-year process.⁴ Developing CRMPs for designated river segments may include, but is not limited to evaluation from specialists in biology, botany, hydrology, watershed, soils, and range. In addition, resource, ownership, water quality, use, and goals and desired conditions should be evaluated as part of a collaborative process.

³ These estimated costs were developed based on the documents "Estimated Costs of Wild and Scenic Rivers Program V.091104" and "Developing Costs for Administration of Forest Service Administered Wild and Scenic Rivers, July 10, 2001," and on information contained in Appendix A - Suitability Evaluation Reports for each segment. Estimated costs reflect adjustments for inflation (<u>http://www.bls.gov/cpi</u>).

Annual administration costs range from \$26,900 to \$57,500. Annual administration costs include development/management of lands and facilities, use capacity study and monitoring, collection and monitoring of management data, resource protection, enhancement projects, and reporting requirements.

Total estimated costs presented here are based on economies of scale resulting from combined planning and administration processes (i.e., for grouped segments or by forest). Savings of 20 to 40% off the stand-alone costs are projected. Thus, total estimated costs to develop CRMPs for the three rivers in this alternative is \$121,800 to \$162,400 per year for the 2- to 3-year process; estimated total annual administration cost is \$121,800 to \$162,400.

The range of projected costs reflects the variance in complexity of ownership, recreation/visitor use, and resource management issues. Land acquisition is not included in these estimated costs. There are no plans at this time to purchase land in conjunction with the designation process. After designation there may be opportunities to purchase land from willing sellers within designated corridors.

See Tables 3.10.8 through 3.10.43 for a description of impacts by county and river segment.

Alternative 5 – Recommend rivers with low cost for management that are consistent with other Federal wild and scenic studies and which have limited negative impact to community economic development.

General Economic and Social Impacts

Overall, the economic and social impacts of Alternative 5 are expected to be negligible. Development of water resources or other projects is unlikely for the segments in this alternative. Thus, it is unlikely that existing commodity outputs or activities that contribute to local economies would be hindered. Conversely, a measurable positive economic impact would not necessarily occur. In some areas, river designation has been shown to contribute to higher property values; in other areas this has not been shown to be the case. Designation should not change existing social or economic conditions.

Increases in visitor use and tourism are expected to vary by area, depending on level of publicity, access, and existing uses. Areas with established tourism and attractions may see an initial increase in visitation as a result of designation. Overall, social and economic benefits related to tourism are expected to be modest. Although visitor use may increase on some designated sections, significant and measurable positive economic impact may or may not occur. In some areas, river designation has been shown to contribute to increased tourism and higher property values; in other areas this has not been shown to be the case.

Estimated costs⁵ for development of 47 Comprehensive River Management Plans (CRMPs) for the 50 rivers segments included in this alternative range from \$29,500 to \$88,212 per year for the 2- to 3-year process (East Fork Whiterocks would be managed with Upper Whiterocks river, Oweep Creek would be managed with Upper Lake Fork and Fall Creek would be managed with upper Rock Creek). Developing CRMPs for designated river segments may include, but is not limited to evaluation from specialists in biology, botany, hydrology, watershed, soils, and range. In addition, resource, ownership, water quality, use, and goals and desired conditions should be evaluated as part of a collaborative process.

Annual administration costs range from \$29,500 to \$88,212. Annual administration costs include

⁵ These estimated costs were developed based on the documents "Estimated Costs of Wild and Scenic Rivers Program V.091104" and "Developing Costs for Administration of Forest Service Administered Wild and Scenic Rivers, July 10, 2001," and on information contained in Appendix A - Suitability Evaluation Reports for each segment. Estimated costs reflect adjustments for inflation (http://www.bls.gov/cpi).

development/management of lands and facilities, use capacity study and monitoring, collection and monitoring of management data, resource protection, enhancement projects, and reporting requirements.

Total estimated costs presented here are based on economies of scale resulting from combined planning and administration processes (i.e., for grouped segments or by forest). Savings of 20 to 40% off the stand-alone costs are projected. Thus, total estimated costs to develop CRMPs for all 50 rivers in this Alternative is \$1,025,347 to \$1,367,130 per year for the 2- to 3-year process; estimated total annual administration cost is \$1,025,347 to \$1,367,130.

The range of projected costs reflects the variance in complexity of ownership, recreation/visitor use, and resource management issues. Land acquisition is not included in these estimated costs. There are no plans at this time to purchase land in conjunction with the designation process. After designation there may be opportunities to purchase land from willing sellers within designated corridors.

See Tables 3.10.8 through 3.10.43 for a description of impacts by county and river segment.

Alternative 6 – Recommend river segments recognized by public groups that represent a diversity of river systems in Utah and those that face future threats.

General Economic and Social Impacts

For some counties, this alternative has potential for impact similar to Alternative 4. Counties with limited water resources, and whose planned growth necessitates the development of water projects, would experience the most impact. Effects on agriculture and industrial activities are primarily related to the availability of water.

However, designation of some segments is not expected to have a measurable impact (i.e., those segments also appearing in Alternatives 3 and 5). In these cases, designation should not change existing social or economic conditions.

Several segments proposed in this alternative include private lands. Local zoning (by county government) regulates private land and would continue to do so regardless of designation.

Increases in visitor use and tourism are expected to vary by area, depending on level of publicity, access, and existing uses. Areas with established tourism and attractions may see an initial increase in visitation as a result of designation. Overall, social and economic benefits related to tourism are expected to be modest. Although visitor use may increase on some designated sections, significant and measurable positive economic impact may or may not occur. In some areas, river designation has been shown to contribute to increased tourism and higher property values; in other areas this has not been shown to be the case.

Estimated costs⁶ for development of Comprehensive River Management Plans (CRMPs) for each of the 40 rivers included in this alternative range from \$29,500 to \$88,212. Developing CRMPs for designated river segments may include, but is not limited to evaluation from specialists in biology, botany, hydrology, watershed, soils, and range. In addition, resource, ownership, water quality, use, and goals and desired conditions should be evaluated as part of a collaborative process.

⁶ These estimated costs were developed based on the documents "Estimated Costs of Wild and Scenic Rivers Program V.091104" and "Developing Costs for Administration of Forest Service Administered Wild and Scenic Rivers, July 10, 2001," and on information contained in Appendix A - Suitability Evaluation Reports for each segment. Estimated costs reflect adjustments for inflation (<u>http://www.bls.gov/cpi</u>).

Annual administration costs range from \$29,500 to \$88,212. Annual administration costs include development/management of lands and facilities, use capacity study and monitoring, collection and monitoring of management data, resource protection, enhancement projects, and reporting requirements.

Total estimated costs presented here are based on economies of scale resulting from combined planning and administration processes (i.e., for grouped segments or by forest). Savings of 20 to 40% off the stand-alone costs are projected. Thus, total estimated costs to develop CRMPs for all 40 rivers in this Alternative is \$1,482,291 to \$1,111,718 per year for the 2- to 3-year process; estimated total annual administration cost is \$\$1,434,652 to \$1,075,989.

The range of projected costs reflects the variance in complexity of ownership, recreation/visitor use, and resource management issues. Land acquisition is not included in these estimated costs. There are no plans at this time to purchase land in conjunction with the designation process. After designation there may be opportunities to purchase land from willing sellers within designated corridors.

See Tables 3.10.8 through 3.10.43 for a description of impacts by county and river segment.

Alternative 7 - Recommend river segments that reflect the broad range of public comments and emphasize specific suitability factors.

General Economic and Social Impacts

Overall, the economic and social impacts of Alternative 7 are expected to be minimal. Designation of the river segments would be compatible with, or will enhance other federal agency wild and scenic river recommendations, will complement other national forest management activities and has potential to stimulate tourism and economic growth.

None of the segments in Alternative 7 contain reasonably foreseeable water resource or other development projects that are incompatible with maintaining high quality ORVs. Thus, it is unlikely that existing commodity outputs or other developments that contribute to local economies would be hindered. Conversely, a measurable positive economic impact would not necessarily occur. In some areas, river designation has been shown to contribute to increased tourism and higher property values; in other areas this has not been shown to be the case. Current use levels, access, and established activities may influence the effects of designation. For example, publicized designation of an accessible area, close to an urban population, with established access and activities, may result in increased use and associated impacts (both positive and negative). Conversely, more remote areas with minimal current use and difficult access are less likely to experience social or economic impacts. Overall, designation should not change existing social or economic conditions.

Estimated costs⁷ for development of Comprehensive River Management Plans (CRMPs) for each of the 10 river segments included in this alternative range from \$29,500 to \$88,212 per year for the 2- to 3-year process. Developing CRMPs for designated river segments may include, but is not limited to evaluation from specialists in biology, botany, hydrology, watershed, soils, and range. In addition, resource, ownership, water quality, use, and goals and desired conditions should be evaluated as part of a collaborative process.

⁷ These estimated costs were developed based on the documents "Estimated Costs of Wild and Scenic Rivers Program V.091104" and "Developing Costs for Administration of Forest Service Administered Wild and Scenic Rivers, July 10, 2001," and on information contained in Appendix A - Suitability Evaluation Reports for each segment. Estimated costs reflect adjustments for inflation (http://www.bls.gov/cpi).

Annual administration costs range from \$29,500 to \$88,212. Annual administration costs include ongoing development/management of lands and facilities, use capacity study and monitoring, collection and monitoring of management data, resource protection, enhancement projects, and reporting requirements.

Total estimated costs presented here are based on economies of scale resulting from combined planning and administration processes (i.e., for grouped segments or by forest). Savings of 20 to 40% off the stand-alone costs are projected. Thus, total estimated costs to develop CRMPs for all 10 river segments in this alternative is \$282,547 to \$376,730 per year for the 2- to 3-year process; estimated total annual administration cost is \$282,547 to \$376,730.

The range of projected costs reflects the variance in complexity of ownership, recreation/visitor use, and resource management issues. Land acquisition is not included in these estimated costs. There are no plans at this time to purchase land in conjunction with the designation process. After designation there may be opportunities to purchase land from willing sellers within designated corridors.

See Tables 3.10.8 through 3.10.43 for a description of impacts by county and river segment.

Social and Economic Impacts Common to Alternatives 3, 4, 5, 6 and 7 by County

This Section describes the social and economic impacts common to Alternatives 3 through 7. The analysis begins with Tables 3.10.3 through 3.10.6 displaying the counties potentially affected by selected WSR segments in each Alternative. Social and economic impacts are then described by county, alternative, and river segment. Where impacts to alternatives are identical, sections have been combined.

County	Alternative 3 River Segments
Box Elder	Willard Creek: Source to Forest Boundary
Cache	Beaver Creek: South Boundary of State Land to Mouth
	Bunchgrass Creek: Source to Mouth
	Little Bear Creek: Little Bear Spring to Mouth
	Logan River: Confluence with Beaver Creek to Bridge at Guinavah-
	Malibu Campground
	Logan River: Idaho State line to confluence with Beaver Creek
	Spawn Creek: Source to Mouth
	Temple Fork: Source to Mouth
	White Pine Creek Source to Mouth
Daggett	Green River
	Lower Main Sheep Creek
	Middle Main Sheep Creek
Duchesne	Reader Creek
	Upper Uinta River, including Gilbert Creek, Center Fork, and Painter
	Draw
Garfield	Death Hollow Creek
	Mamie Creek
	Pine Creek
	Steep Creek – Only 4 miles is recommended as suitable under this alternative.
	(This segment is located on the Dixie NF, but is administered by the Fishlake NF.)
	The Gulch (This segment is located on the Dixie NF, but is administered by the
	Fishlake NF.)
Kane	North Fork Virgin River
San Juan	Hammond Canyon
San Juan & Montrose, CO	Roc Creek
Sevier & Piute	Fish Creek
Summit	East Fork Smiths Fork: Red Castle Lake to Trailhead

Table 3.10.3. Alternative 3 river segments by county.

County	Alternative 3 River Segments
	Hayden Fork: Source to Mouth
	Henry's Fork: Henry's Fork Lake to Trailhead
	Left, Right, and East Fork Bear River: Alsop Lake and Norice Lake to near Trailhead
	Little Cottonwood Creek: Source to Murray City Diversion
	Little East Fork: Source to Mouth
	Middle Fork Beaver Creek: Beaver Lake to Confluence with East Fork Beaver Creek
	Ostler Fork: Source to Mouth
	Provo River: Trial Lake to U35 Bridge
	Stillwater Fork: Source to Mouth
	West Fork Beaver Creek: Source to Forest Boundary
	West Fork Blacks Fork: Source to Trailhead
	West Fork Smiths Fork: Source to Forest Boundary
Uintah	Ashley Gorge Creek
	Black Canyon
	Lower Dry Fork Creek
Utah	Fifth Water Creek
	North Fork Provo River
Wasatch	Little Provo Deer Creek
Washington	Moody Wash

Table 3.10.4. Alternative 4 river segments by county.

County	Alternative 4 River Segments
Carbon, Sanpete,	Fish Creek and Gooseberry Creek
& Utah	
Emery	Huntington Creek Lower Left Fork of Huntington Creek

Table 3.10.5. Alternative 5 river segments by county.

County	Alternative 5 River Segments
Box Elder	Willard Creek: Source to Forest Boundary
Daggett	Carter Creek
	Cart Creek Proper
	Green River
	Lower Main Sheep Creek
	Middle Main Sheep Creek
	Pipe Creek
Duchesne	Garfield Creek
	Reader Creek
	Shale Creek and Tributaries
	Upper Whiterocks River (4 miles) and East Fork Whiterocks River (4 miles)
	Upper Lake Fork River, including Ottoson and East Basin Creeks (35 miles) and
	Oweep Creek (20 miles)
	Upper Rock Creek (21 miles) and Fall Creek (6 miles)
	Upper Uinta River, including Gilbert Creek, Center Fork, and Painter Draw
	Upper Yellowstone Creek, including Milk Creek
	West Fork Rock Creek, including Fish Creek
0 1 1	West Fork Whiterocks River
Garfield	Death Hollow Creek
	East Fork Boulder Creek
	Mamie Creek
	Pine Creek
	Slickrock – (Located on Dixie NF, but administered by Fishlake NF)
	Steep Creek – (Located on Dixie NF, but administered by Fishlake NF)
	The Gulch – (Located on Dixie NF, but administered by Fishlake NF)
Kane	North Fork Virgin River

County	Alternative 5 River Segments
Piute	Manning Creek
	Pine Creek / Bullion Falls
San Juan	Lower Dark Canyon, including Poison Canyon, Deadman Canyon, and
	Woodenshoe and Cherry Canyons
	Mill Creek Gorge
	Roc Creek (San Juan & Montrose, CO)
	Upper Dark Canyon, including Horse Pasture, Peavine and Kigalia Canyons
Sevier	Salina Creek
Sevier & Piute	Fish Creek
Summit	East Fork Blacks Fork: Headwaters to confluence with Little East Fork
	East Fork Smiths Fork: Red Castle Lake to Trailhead
	Henry's Fork: Henry's Fork Lake to Trailhead
	Little East Fork: Source to Mouth
	Middle Fork Beaver Creek: Beaver Lake to Confluence with East Fork Beaver Creek
	Middle Fork Weber River: Source to Forest Boundary
	Ostler Fork: Source to Mouth
	Thompson Creek: Source to Hoop Lake Diversion
	West Fork Beaver Creek: Source to Forest Boundary
	West Fork Blacks Fork: Source to Trailhead
Uintah	Black Canyon
Utah	South Fork American Fork
Washington	Moody Wash
Weber	Left Fork South Fork Ogden River: Frost Canyon/Bear Canyon Confluence to Causey

Table 3.10.6. Alternative 6 river segments by county.

County	Alternative 6 River Segments
Cache	Beaver Creek: South Boundary of State Land to Mouth
	Bunchgrass Creek: Source to Mouth
	Little Bear Creek: Little Bear Spring to Mouth
	Logan River: Confluence with Beaver Creek to Bridge at Guinavah-Malibu Campground
	Logan River: Idaho State Line to Confluence with Beaver Creek
	Spawn Creek: Source to Mouth
	Temple Fork: Source to Mouth
	White Pine Creek: Source to Mouth
Carbon,	Fish and Gooseberry Creek
Sanpete, &	
Utah	
Daggett	Green River
Duchesne	Garfield Creek
	Reader Creek
	Shale Creek and Tributaries
	Upper Uinta River, including Gilbert Creek, Center Fork and Painter Draw
	Upper Whiterocks River
	Upper Yellowstone Creek, including Milk Creek
	West Fork Whiterocks River
Emery	Lower Left Fork of Huntington Creek
	Huntington Creek
Garfield	Death Hollow Creek
Kane	North Fork of the Virgin River
Piute	Manning Creek
San Juan	Upper Dark, Horse Pasture, Peavine & Kigalia Canyons in Upper Dark Canyon
	Lower Dark Canyon, including Poison Canyon, Deadman Canyon, and Woodenshoe and Cherry
	Canyons
	Hammond Canyon
Summit	Beaver Creek: Source to Forest Boundary
	Boundary Creek: Source to Confluence with East Fork Bear River
	Hayden Fork

County	Alternative 6 River Segments				
	Henrys Fork: Henry's Fork Lake to Trailhead				
	Left, Right, and Forks of Bear River: Alsop Lake and Norice Lake to near Trailhead				
	Middle Fork Beaver Creek: Beaver Lake to Confluence with East Fork Beaver Creek				
	Ostler Fork: Source to Mouth				
	Provo River: Trial Lake to UT-35 bridge				
	Stillwater Fork				
	West Fork Beaver Creek: Source to Forest Boundary				
Uintah &	East Fork Whiterocks River				
Duchesne	Middle Whiterocks River				
Utah	North Fork Provo River				
Wasatch	Little Provo Deer Creek				
Washington	Moody Wash				

Table 3.10.7. Alternative 7 river segments by county.

County	Alternative 7 River Segments
Daggett	Green River
Duchesne	Upper Uinta River, including Gilbert Creek, Center Fork and Painter Draw
Garfield	Death Hollow Creek
	Mamie Creek
	Pine Creek
Kane	North Fork of the Virgin River
Sevier & Piute	Fish Creek
Summit	Ostler Fork: Source to Mouth
	Stillwater Fork: Source to mouth
Wasatch	Little Provo Deer Creek – Only 1 mile is recommended as suitable under this alternative

Unless otherwise noted, the sources for Tables 3.10.8 through 3.10.43 are: EDCUTAH; Forest Suitability Evaluation Reports; Utah Department of Workforce Services, Utah Governor's Department of Planning and Budget.

In the following sections, tables of potential impacts are presented for each segment in the affected counties. Classification of potential impacts is based on the following descriptions:

Low = Unlikely to adversely effect social or economic environment because the river segment has few, if any, designation conflicts with water rights, land withdrawals, private land, or land uses that are incompatible with maintaining free flow or preserving ORVs.

Moderate = Some likely potential adverse effects to the social or economic environment because the river segment has a number of potential designation conflicts with water rights, land withdrawals, private land, or land uses that are incompatible with maintaining free flow or preserving ORVs.

High = Highly likely potential adverse effects to the social or economic environment because the river segment has known or a high number of potential designation conflicts with water rights, land withdrawals, private land, or land uses that are incompatible with maintaining free flow or preserving ORVs.

Box Elder County

Alternatives 3 and 5 (The impacts to Alternatives 3 and 5 are identical).

Recreation use on the Willard Creek segment is very light; panning for gold and diamond mining has occurred in the past. Some dispersed recreation use occurs. Access to the segment is limited; Forest Road 20084 runs within the corridor in the upper half mile, a rough private road provides access to privately owned land, and there is no access by road or trail within the National Forest.

Lands around this segment of the creek are a mix of Wasatch-Cache National Forest and private land (zoned Multiple Use MU-160). No water development potential, grazing, mining/oil/gas, road/transportation, or vegetation management activities were identified.

Table 3.10.8. Estimated costs.

			Complexity	-		
Alternative	Segment	Recreation Use	Ownership	Resource Issues	Estimated cost to develop CRMP (per year for 2-3 years)	Estimated annual administration costs
3, 5	Willard Creek: Source	Low	Moderate	Low	\$29,500	\$29,500
	to Forest Boundary					

Table 3.10.9. Potential impacts.

Segment	Competing Uses	Compatibility with current uses	Foreseeable alternative uses	Overall Projected Impact	Alternative
Willard Creek: Source to Forest Boundary	No	Yes -Groundwater Drinking Source Protection Zone -Special Interest Area -Roadless Area (section of segment)	-Private land development	Low	3, 5

Cache County

Alternatives 3 and 6 (The impacts to Alternatives 3 and 6 are identical).

A wide variety of visitor use takes place on these segments and in the surrounding areas. This area contains a State Blue Ribbon Fishery including both segments of the Logan River; fishing, hiking, biking, rock climbing, whitewater boating, OHV use, skiing, snowmobiling, skiing and scenic driving on the Logan Canyon National Scenic Byway are popular activities for locals and visitors.

Multiple dams exist below eligible segments. Grazing and livestock use occurs, and would not be affected by designation. Some segments include areas of private and State and Institutional Trust Lands Administration (SITLA) land; recreation residence areas are present.

Designation would complement the State Blue Ribbon Fishery Designation, the National Scenic Byway, and nearby drinking water sources. In addition, designation of Spawn Creek would be helpful to Utah State University's Whirling Disease Study. Local groups have expressed interest in continuing habitat restoration/protection/trash clean-up projects.

		Complexity				
Alternative	Segment	Recreation Use	Ownership	Resource Issues	Estimated cost to develop CRMP (per year for 2-3 years)	Estimated annual administration costs
3, 6	Beaver Creek: South Boundary of State Land to Mouth	Low	Moderate to High	Low to Moderate	\$58,800	\$58,800
3, 6	Bunchgrass Creek: Source to Mouth	Low	Low	Low to Moderate	\$29,500	\$29,500
3, 6	Little Bear Creek: Little Bear Spring to Mouth	Low	Low	Low to Moderate	\$29,500	\$29,500
3, 6	Logan River: Confluence with Beaver Creek to Bridge at Guinavah-	Moderate to High	Moderate	Moderate	\$58,800	\$58,800

Table 3.10.10. Estimated costs.

	Malibu Campground					
3, 6	Logan River: Idaho State line to confluence with Beaver Creek	Moderate	Moderate	Low to Moderate	\$58,800	\$58,800
3, 6	Spawn Creek: Source to Mouth	Moderate	Low	Low to Moderate	\$58,800	\$58,800
3, 6	Temple Fork: Source to Mouth	Moderate	Low*	Low to Moderate	\$58,800	\$58,800
3, 6	White Pine Creek: Source to Mouth	Moderate	Low to Moderate	Low to Moderate	\$58,800	\$58,800

*10 acres of Utah State land within 1/4 mile buffer

Table 3.10.11. Potential impacts.

Competing Segment Uses		Compatibility with current uses	Foreseeable alternative uses	Overall Projected Impact	Alternative
Beaver Creek: South Boundary of State Land to Mouth	No	Yes -Category 1 Fish-bearing Stream Riparian Habitat Conservation Area (RHCA) -Transient Drinking Water Source Protection Zone -Portion of segment within Roadless Area	Yes -Potential private (SITLA) land development	Moderate	3, 6
Bunchgrass Creek: Source to Mouth	No	Yes -Category 1 Fish-bearing Stream RHCA -Transient Drinking Water Source Protection Zone -Roadless Area	No	Low	3, 6
Little Bear Creek: Little Bear Spring to Mouth	No	Yes -Category 1 Fish-bearing Stream RHCA -Portion of segment within Roadless Area	No	Low	3, 6
Logan River: Confluence with Beaver Creek to Bridge at Guinavah- Malibu Campground	No	Yes -Category 1 Fish-bearing Stream RHCA -Transient Drinking Water Source Protection Zone -Portion of segment within Roadless Area -Blue Ribbon Fishery	Yes -Potential private (SITLA) land development	Low to Moderate	3, 6
Logan River: Idaho State line to confluence with Beaver Creek	No	Yes -Category 1 Fish-bearing Stream RHCA -Portion of segment within Roadless Area -Blue Ribbon Fishery	Yes -Potential private and SITLA land development	Low	3, 6
Spawn Creek: Source to Mouth	No	Yes -Category 1 Fish-bearing Stream RHCA -Portion of segment within Roadless Area	No	Low	3, 6
Temple Fork: Source to Mouth	No	Yes -Category 1 Fish-bearing Stream RHCA	Yes -Potential private and SITLA land development	Low	3, 6
White Pine Creek: Source to Mouth	No	Yes -Category 1 Fish-bearing Stream RHCA -Transient Drinking Water Source Protection Zones (2)	Yes -Potential private and SITLA land development	Low	3, 6

Carbon, Sanpete, and Utah Counties (Fish Creek and Gooseberry Creek)

Alternatives 4 and 6 (The impacts to Alternatives 4 and 6 are identical).

Visitor use in the area includes the Fish Creek National Recreation trail (10 miles); area attractions include fishing, hiking, hunting, birdwatching, and wildflowers. No formal study on use or capacity has been done.

Development of the Bureau of Reclamation (BOR) Narrows project is seen as reasonably foreseeable and critical to securing adequate water for the counties in this area; this program could potentially be affected by a WSR designation. Opportunities to develop potential coal, oil, and gas would continue; some limitations may be imposed where Semi-Primitive Regulation (SPR) stipulations apply. No impacts on current range allotments or timber management are expected. Recreation would be managed according to the current Forest Plan. Lands are a mix of federal and private along Gooseberry Creek.

Table 3.10.12. Estimated costs*.

		Complexity				
Alternative	Segment	Recreation Use	Ownership	Resource Issues	Estimated cost to develop CRMP	Estimated annual administration costs
4, 6	Fish Creek and Gooseberry Creek	Moderate	High	High	\$90,000	\$31,079

*Costs provided by the Manti-La Sal NF based on current projects, timelines, and requirements. Forest Suitability Report estimates first-year startup costs at approximately \$258,862.

Table 3.10.13. Potential impacts.

Segment	Competing Uses	Compatibility with current uses	Foreseeable alternative uses	Overall Projected Impact	Alternative
Fish Creek and Gooseberry Creek	Water is over- allocated	Yes -Semi-primitive recreation use	Yes -Limited potential for mineral and energy resource activities -Private land development	Low to moderate for mineral and energy resource activities. High for water development (Narrows Project)	4, 6

Daggett County

Alternative 3 (Segments are also included in other alternatives).

Recreation use in this area is moderate to heavy; opportunities include camping, hiking, fishing, hunting, and visiting interpretive sites. Some winter recreational use occurs. Area attractions include the Sheep Creek Geologic Area and Spirit Lake. In addition, the Green River (a Blue Ribbon fly fishing river) and Flaming Gorge National Recreation Area are national and international destinations, and play an integral role in the local economy. Approximately 1.7 million dollars per year are brought into the area from customers of Green River outfitting guides. Access to the area includes Sheep Creek/Spirit Lake Scenic Backway Loop (Forest Development Road 218) and Flaming Gorge/Uintas National Scenic Byway (Utah State Highway 44).

No reasonably foreseeable water development projects were identified, no permitted grazing allotments exist on National Forest System land, and no future timber harvest is expected.

Alternative 5 (Three of these six segments are included in other alternatives).

Little, if any, other mineral/energy resource development activities are expected. No reasonably foreseeable water development projects were identified, and no future timber harvest is expected, with the possible exception of the Cart Creek Proper and Pipe Creek areas. There are two grazing allotments in the Carter Creek area, as well as in the Pipe Creek area.

Alternatives 6 and 7 (Segment also occurs in Alternatives 3, and 5).

No past or present mineral or energy development activity occurs along the Green River; little if any are expected in the future. Bureau of Reclamation (BOR) withdrawals occur along the segment, although future water development is not expected and designation into the WSR system does not affect existing, valid water rights and agreements. Limited grazing may occur.

			Complexity			
Alternative	Segment	Recreation Use	Ownership	Resource Issues	Estimated cost to develop CRMP (per year for 2-3 years)	Estimated annual administration costs
3, 5	Middle Main Sheep Creek	Low	Low to Moderate	Low	\$29,500	\$29,500
3, 5	Lower Main Sheep Creek	Low	Low	Moderate	\$29,500	\$29,500
3, 5, 6, 7	Green River	Moderate to High	Moderate	Moderate to High	\$88,212+	\$88,212+
5	Carter Creek	Low to Moderate	Low	Low	\$29,500	\$29,500
5	Cart Creek Proper	Low to Moderate	Low	Low	\$29,500	\$29,500
5	Pipe Creek	Low	Low	Low	\$29,500	\$29,500

Table 3.10.14. Estimated costs.

Table 3.10.15.	Potential	impacts.
----------------	-----------	----------

Segment	Competing Uses	Compatibility with current uses	Foreseeable alternative uses	Overall Projected Impact	Alternative
Middle Main Sheep Creek	No	Yes -Sheep Creek National Geologic Area -Dutch John Drinking Water Source Protection Zone	No	Low	3, 5
Lower Main Sheep Creek	No	Yes -Flaming Gorge National Recreation Area -Dutch John Drinking Water Source Protection Zone	-Potential phosphate mining	Low	3, 5
Green River	No	Yes -Flaming Gorge National Recreation Area -Roadless Area (section of segment)	No	Low	3, 5, 6, 7
Carter Creek	No	Yes -Portion of segment within Flaming Gorge National Recreation Area -Dutch John Drinking Water Source Protection Zone -Portions of segment within Roadless Areas	No	Low	5
Cart Creek Proper	No	Yes	No	Low	5

Segment	Competing Uses	Compatibility with current uses	Foreseeable alternative uses	Overall Projected Impact	Alternative
		-Portion of segment within Flaming Gorge National Recreation Area -Dutch John Drinking Water Source Protection Zone -Most of segment within Roadless Areas			
Pipe Creek	No	Yes -Portion of segment within Flaming Gorge National Recreation Area -Segment within Roadless Area	No	Low	5

Duchesne County

Alternative 3 (These segments also appear in Alternatives 5, 6, and 7).

Visitor use is moderate to heavy in these areas, and includes day use, backpacking, recreation stock use, and hunting. The wilderness portion of the watershed receives concentrated use around the headwater lakes, with moderate to heavy camping and fishing use in season.

Limited, if any mineral or energy extraction activities are expected and no timber harvest would be expected along the river corridor. No permitted livestock use occurs along the Reader Creek segment; there are two grazing allotments associated with the Upper Uinta River, including Gilbert Creek, Center Fork, and Painter Draw segment. No reasonably foreseeable water developments affecting these segments are known or expected. All known proposed water developments occur downstream and are not expected to alter or be altered by designation.

Alternative 5 (Two of these segments are included in Alternative 3).

Limited, if any mineral or energy extraction activities are expected and no timber harvest would be expected along these river corridors. No mineral or energy resource activities would be expected in areas where river segments are in designated wilderness areas. No permitted livestock use occurs along the Reader Creek segment; there are two grazing allotments associated with the Upper Uinta River (including Gilbert Creek, Center Fork, and Painter Draw) segment, two allotments associated with Garfield Creek, two allotments associated with the Upper Lake Fork River (including Ottoson and East Basin Creeks and Oweep Creek), one allotment and Ute Indian Tribe use associated with Upper Rock Creek and Fall Creek, three allotments are associated with Upper Yellowstone Creek, including Milk Creek. High Lakes stabilization is planned. No reasonably foreseeable other water developments affecting these segments are known or expected. All known proposed water developments occur downstream and are not expected to alter or be altered by designation.

Alternative 6 (All segments appear within Alternative 5).

In addition to the analysis presented under Alternative 5, numerous trails provide access to the segments under consideration in this area.

Alternative 7 (Segment is included in Alternatives 3, 5, and 6).)

In addition to the analysis presented under the Alternatives above, this segment is entirely within a designated Wilderness area.

Table 3.10.16. Estimated costs.

			Complexity	/		
Alternative	Segment	Recreation Use	Ownership	Resource Issues	Estimated cost to develop CRMP (per year for 2-3 years)	Estimated annual administration costs
3, 5, 6	Reader Creek	Moderate	Low	Moderate	\$58,800	\$58,800
3, 5, 6, 7	Upper Uinta River, including Gilbert Creek, Center Fork, and Painter Draw	Moderate	Low	Low	\$29,500	\$29,500
5, 6	Garfield Creek	Moderate	Low	Low	\$29,500	\$29,500
5, 6	Shale Creek and Tributaries	Moderate	Low	Low	\$29,500	\$29,500
5, 6	Upper Whiterocks River and East Fork Whiterocks River	Moderate	Low	Low	\$29,500	\$29,500
5	Upper Lake Fork River, including Ottoson and East Basin Creeks and Oweep Creek	Low	Low	Low	\$29,500	\$29,500
5	Upper Rock Creek and Fall Creek	Low	Low	Low	\$29,500	\$29,500
5, 6	Upper Yellowstone Creek, including Milk Creek	Moderate	Low	Low	\$29,500	\$29,500
5	West Fork Rock Creek, including Fish Creek	Moderate	Low	Low	\$29,500	\$29,500
5, 6	West Fork Whiterocks River	Moderate	Low	Low	\$29,500	\$29,500

Table 3.10.17. Potential impacts.

	Competing	Compatibility with current	Foreseeable alternative	Overall Projected	
Segment	Uses	uses	uses	Impact	Alternative
Reader Creek	No	Yes -Tridell/LaPoint Drinking Water Source Protection Zone -Restoration of native Colorado Cutthroat trout habitat -Roadless Area	No	Low	3, 5, 6
Upper Uinta River, including Gilbert Creek, Center Fork, and Painter Draw	No	Yes -High Uintas Wilderness Area	No	Low	3, 5, 6, 7
Garfield Creek	No	Yes -High Uintas Wilderness Area	High Lakes Stabilization Projects	Low	5, 6
Shale Creek and Tributaries	No	Yes -High Uintas Wilderness Area	No	Low	5, 6
Upper Whiterocks River and East Fork Whiterocks River	No	Yes -Drinking Water Source Protection Zone -Roadless Area	No	Low	5, 6
Upper Lake Fork River, including Ottoson and East Basin Creeks and Oweep Creek	No	Yes -High Uintas Wilderness Area	No	Low	5
Upper Rock Creek	No	Yes	No	Low	5

Segment	Competing Uses	Compatibility with current uses	Foreseeable alternative uses	Overall Projected Impact	Alternative
and Fall Creek		-High Uintas Wilderness Area			
Upper Yellowstone Creek, including Milk Creek	No	Yes -High Uintas Wilderness Area	No	Low	5, 6
West Fork Rock Creek, including Fish Creek	No	Yes -High Uintas Wilderness Area	No	Low	5
West Fork Whiterocks River	No	Yes -Tridell/LaPoint Drinking Water Source Protection Zone -Portion of segment in Roadless Area	No	Low	5, 6

Emery County

Alternatives 4 and 6 (The impacts to Alternatives 4 and 6 are identical).

Many recreation opportunities are available in this area, including camping, hiking, horseback riding, OHV use, and rock climbing. Fishing is also popular; currently, water flows are regulated to maintain a Blue Ribbon Fishery. The Left Fork of the Huntington Creek National Recreation Trail runs parallel to the Lower Left Fork of the Huntington. State Route 31 is a National Scenic Byway, promoted as part of the "Energy Loop."

Lands in the proposed areas are a mix of Forest Service, private (multiple owners), BLM, and Stateowned. In the event of non-designation, state protection of non-federal land is unlikely. Multiple diversions and plans for future impoundments (intended for municipal and agricultural use) would be affected by WSR designation. The development of federally assisted water resource developments (e.g., salinity projects), as well as industrial use (e.g., Huntington Power Plant) may also be affected by designation. There may be potential for the county unemployment rate to increase if water development projects are curtailed.

Table 3.10.18. Estimated costs*.

			Complexit	у		
Alternative	Segment	Recreation Use	Ownership	Resource Issues	Estimated cost to develop CRMP (per year for 2-3 years)	Estimated annual administration costs
4, 6	Huntington Creek*	Moderate to High	High	High	\$85,000	\$57,500
4, 6	Lower Left Fork of Huntington Creek**	Moderate	Low	Moderate to High	\$28,000	\$26,900

*Costs provided by the Manti-La Sal NF based on current projects, timelines, and requirements. Forest Suitability Reports estimate first year funding needs for Huntington Creek are projected to be approximately \$239,000 (including development of management plan), and first year funding needs for the Lower Left Fork of the Huntington of \$65,500.

Table 3.10.19	Potential	Impacts.
---------------	-----------	----------

Segment	Competing Uses	Compatibility with current uses	Foreseeable alternative uses	Overall Projected Impact	Alternative
Huntington Creek	Water is over- appropriated	Yes -Blue Ribbon Fishery -Drinking Water Source Protection Zone	Yes -Mineral and energy resource activities -Water development	High for mineral and energy resource activities. High for	4, 6

Segment	Competing Uses	Compatibility with current uses	Foreseeable alternative uses	Overall Projected Impact	Alternative
			projects	reasonably foreseeable water development projects.	
Lower Left Fork of Huntington Creek	Water is over- appropriated	Yes -Blue Ribbon Fishery -National Recreation Trail	Yes -Water development projects	High	4, 6

Garfield County

Alternative 3

Recreational visitor use of the river segments in this county varies, and includes hiking, backpacking, stock use, and ATV/OHV use. Access to the segments under consideration varies, and includes trails, Forest Service Roads, and motorized trail.

No existing or reasonably foreseeable water developments exist on these segments. No mineral or energy resource development is expected within the Steep Creek, The Gulch, or Death Hollow Creek segments, although development in the greater area is possible. Two oil and gas claims in the Mamie Creek river corridor have been suspended. There is potential for some mining/oil and gas activity in the Pine Creek area.

One grazing allotment is active in The Gulch, with three permittees. In the Death Hollow Creek and Mamie Creek segments, there is no grazing; timber and farming are not reasonably foreseeable in these areas, or in Pine Creek. One active allotment exists in the Pine Creek area, although there is no grazing within the wilderness.

Alternative 5 (*Five of these seven segments appear in Alternative 3; one in Alternatives 6 and 7*). Access to these areas varies, and includes trails, Forest Service Roads, and motorized trail. Recreational visitor use of the river segments in this county varies, and includes hiking, backpacking, stock use, and ATV/OHV use.

No mineral or energy resource development is expected within the Steep Creek, The Gulch, Death Hollow Creek, or East Fork Boulder Creek segments, although development in the greater area is possible. Two oil and gas claims in the Mamie Creek river corridor have been suspended. There is potential for mineral and energy resource activities in the areas near the Pine Creek and Slickrock segments.

One grazing allotment is active in each of The Gulch and Slickrock segments. There is no grazing in the Death Hollow Creek and Mamie Creek segments; timber and farming are not foreseeable in these areas, or in Pine Creek. One active allotment exists in the Pine Creek area, although there is no grazing within the wilderness.

Alternative 6 (Segment occurs in Alternatives 3, 5, and 7).

No existing or proposed water developments occur in Death Hollow Creek. No grazing occurs, and no timber harvest or farming is foreseeable. Limited development of two shut-in oil and gas wells could occur.

Alternative 7 (Segment occurs in Alternatives 3, 5, and 6).

In addition to the analyses presented above, the Pine Creek, Mamie Creek, and Death Hollow Creek segments are entirely within the Box-Death Hollow Wilderness.

Table 3.10.20	Estimated	costs.

			Complexity			
Alternative	Segment	Recreation Use	Ownership	Resource Issues	Estimated cost to develop CRMP (per year for 2-3 years)	Estimated annual administration costs
3, 5, 7	Pine Creek	Low	Low	Low to moderate	\$29,500	\$29,500
3, 5, 7	Mamie Creek	Low	Low	Low to moderate	\$29,500	\$29,500
3, 5, 6, 7	Death Hollow Creek	Low	Low	Low to moderate	\$29,500	\$29,500
3, 5	Steep Creek	Low	Moderate	Low	\$29,500	\$29,500
3, 5	The Gulch	Low	Low	Low	\$29,500	\$29,500
5	East Fork Boulder Creek	Low to moderate	Low	Moderate to High	\$58,800	\$58,800
5	Slickrock	Low	Low	Low	\$29,500	\$29,500

Table 3.10.21. Potential impacts.

Segment	Competing Uses	Compatibility with current uses	Foreseeable alternative uses	Overall Projected Impact	Alternative
Pine Creek			-One authorized oil & gas lease in corridor -Shut-in wells with prior existing rights (in wilderness) could be developed	Low	3, 5, 7
Mamie Creek	No	Yes -Box-Death Hollow Wilderness Area -Roadless Area	-Two suspended oil & gas leases	Low	3, 5, 7
Death Hollow Creek	No	Yes -Box-Death Hollow Wilderness Area -Roadless Area	-Two suspended oil & gas leases	Low	3, 5, 6, 7
Steep Creek	No	Yes	No	Moderate	3, 5
The Gulch	No	Yes	No	Low	3, 5
East Fork Boulder Creek	No	Yes -Entire segment in Roadless Area	No	Moderate	5
Slickrock	No	Yes	No	Moderate	5

Kane County

Alternatives 3, 5, 6, and 7 (Impacts to alternatives 3, 5, 6, and 7 are identical)

Hiking and sightseeing are popular, leading to heavy use on some trails, particularly those with access to viewpoints (e.g., Cascade Falls National Recreation Trail). Opportunities to study the ecology of Southern Utah are present.

No mineral/energy resource activities are expected; there is one vacant grazing allotment. Some vegetation management may occur.

Table 3.10.22. Estimated costs.

		Complexity				
Alternative	Segment	Recreation Use	Ownership	Resource Issues	Estimated cost to develop CRMP (per year for 2-3 years)	Estimated annual administration costs
3, 5, 6, 7	North Fork of the Virgin River	Moderate	Low	Low to Moderate	\$29,500	\$29,500

Table 3.10.23. Potential impacts.

Segment	Competing Uses	Compatibility with current uses	Foreseeable alternative uses	Overall Projected Impact	Alternative
North Fork of the	No	Yes	No	Low	3, 5, 6, 7
Virgin River		-National Recreation Trail			
-		-Drinking Water Source			
		Protection Zone			

Piute County

Alternatives 5 and 6

Both segments discussed here are in a remote area of the county. Visitor use includes hiking and camping. A non-motorized trail follows Manning Creek; some ATV use has occurred on the upper portion of the trail. Access to this area includes road, ATV, and horse/foot trails. The entire Pine Creek/Bullion Falls segment is in an inventoried roadless area. A foot trail exists along the upper portions of the creek, and there is a semi-developed recreation area near Bullion Falls.

No present or future water developments exist on the Manning Creek segment; an inactive mine is located below the eligible segment. One active cattle grazing allotment is present, although actual use is very low. On the Pine Creek/Bullion Falls segment, historic mining exploration has occurred. While interest in development is periodically expressed, there are currently no known proposals for development.

Table 3.10.24. Estimated costs.

		Complexity				
Alternative	Segment	Recreation Use	Ownership	Resource Issues	Estimated cost to develop CRMP (per year for 2-3 years)	Estimated annual administration costs
5, 6	Manning Creek	Low	Low	Moderate to High	\$58,800	\$58,800
5	Pine Creek / Bullion Falls	Low	Low	Moderate to High	\$58,800	\$58,800

Table 3.10.25. Potential impacts.

Segment	Competing Uses	Compatibility with current uses	Foreseeable alternative uses	Overall Projected Impact	Alternative
Manning Creek	No	Yes	No	Low to moderate	5, 6
Pine Creek / Bullion Falls	No	Yes-Roadless Area -Research Natural Area	Potential mineral development	Low to moderate	5

San Juan County (and Montrose County, CO)

Alternative 3 (*Alternative 3 includes Montrose County, Colorado*). No roads exist within the eligible stream corridor. Trailheads outside the corridor offer excellent opportunities for hiking, backpacking, and horseback riding. Guided trips are available, and the trails receive a fair amount of use.

No current mining or energy leases occur within the corridor, old mining claims exist, and three oil and gas leases are nearby. The entire corridor is within a cattle allotment and is used for grazing. Tribal lands have been used in the past for agriculture, and may be used again.

Alternative 5 (Alternative 5 includes Montrose County, Colorado).

The Roc Creek segment is entirely on National Forest System lands, although the majority of the segment is in Montrose County, Colorado. No water developments exist on this segment; several developments/diversions exist above the segment. In the Upper Dark Canyon and Lower Dark Canyon areas, there are no known water resource projects that could be limited by WSR designation. Diversions/developments exist above and below the Mill Creek segment.

Abandoned mines are present in the Roc Creek and Mill Creek areas; future uranium mining is possible. On the Roc Creek segment, only incidental grazing occurs due to the rugged terrain. Two allotments are used in the Upper Dark Canyon area, one allotment exists in each of the Mill Creek Gorge and Lower Dark Canyon areas.

Visitor use in these areas includes hiking, backpacking, fishing, horseback riding, rock climbing, and some OHV use; access is primarily by trail.

Alternative 6 (Segments occur in Alternatives 3 and 5).

In Hammond Canyon, no roads exist within the eligible stream corridor. Trailheads outside the corridor offer excellent opportunities for hiking, backpacking, and horseback riding. Guided trips are available, and the trails receive a fair amount of use. Visitor use in the Lower and Upper Dark canyon areas includes hiking, backpacking, fishing, horseback riding, rock climbing, and some OHV use; access is primarily by trail.

No current mining or energy leases occur within the Hammond Canyon corridor, old mining claims exist, and three oil and gas leases are nearby. The entire corridor is within a cattle allotment and is used for grazing. Tribal lands have been used in the past for agriculture, and may be used again. Two allotments are used in the Upper Dark Canyon area, one allotment exists in the Lower Dark Canyon area. In the Upper Dark Canyon and Lower Dark Canyon areas there are no known water resource projects that could be limited by WSR designation.

			Complexity			
Alternative	Segment	Recreation Use	Ownership	Resource Issues	Estimated cost to develop CRMP (per year for 2-3 years)	Estimated annual administration costs
3, 6	Hammond Canyon	Low to Moderate	Moderate	High	\$88,212	\$88,212
5, 6	Lower Dark Canyon, including Poison Canyon, Deadman Canyon, and Woodenshoe and Cherry Canyons	Moderate	Low	Low	\$29,500	\$29,500
5	Mill Creek Gorge	Moderate	Low	Moderate	\$58,800	\$58,800
3, 5	Roc Creek	Low	Low to Moderate	Moderate to High	\$58,800	\$58,800
5, 6	Upper Dark Canyon, including Horse Pasture, Peavine & Kigalia Canyons	Moderate	Low	Low	\$29,500	\$29,500

Table 3.10.26. Estimated Costs

Segment	Competing Uses	Compatibility with current uses	Foreseeable alternative uses	Overall Projected Impact	Alternative	
Hammond Canyon No		Yes -Approximately 70% of segment within Roadless Area	-Mining claims and oil & gas leases possible outside of corridor -Tribal land (Designation in conflict with San Juan County Master Plan)	Low	3, 6	
Lower Dark Canyon, including Poison Canyon, Deadman Canyon, and Woodenshoe and Cherry Canyons	No	Yes -Majority of corridor is in Dark Canyon Wilderness -Roadless Area	No (Designation in conflict with San Juan County Master Plan)	Low	5, 6	
Mill Creek Gorge	No	Yes -Research Natural Area	No (Designation in conflict with San Juan County Master Plan)	Low to moderate	5	
Roc Creek	No	Yes -Roadless Area	One oil & gas lease within upper portion of segment	Low to moderate	3, 5	
Upper Dark Canyon, including Horse Pasture, Peavine & Kigalia Canyons	No	Yes -Majority of corridor is in Dark Canyon Wilderness -Roadless Area	No (Designation in conflict with San Juan County Master Plan)	Low	5, 6	

Table 3.10.27 Potential impacts.

Sevier and Piute Counties

Alternatives 3 and 5 and 7

Access to Fish Creek is limited to several historic mining routes and a hiking trail; approximately 3 miles of Fish Creek is paralleled by an old road and ATV trail that receives moderate use. No existing or reasonably foreseeable water developments have been identified. There are no known plans for future mineral/energy resource development. Two grazing allotments are active.

Salina Creek offers hiking, horseback riding, camping and hunting; access within the segment is by foot/horse trail, with Forest Roads above and below the segment. The segment passes through one active cattle grazing allotment, and no existing or reasonably foreseeable water developments have been identified; however, there are plans for subsurface development of coal deposits in the area.

Table	3.10.28.	Estimated	costs.

		Complexity				
Alternative	Segment	Recreation Use	Ownership	Resource Issues	Estimated cost to develop CRMP (per year for 2-3 years)	Estimated annual administration costs
3, 5, 7	Fish Creek*	Low	Low to Moderate	Moderate to high	\$58,800	\$58,800
5	Salina Creek**	Low	Low	Moderate to high	\$29,500	\$29,500

*Sevier & Piute Counties

**Sevier County only

Segment	Competing Uses	Compatibility with current uses	Foreseeable alternative uses	Overall Projected Impact	Alternative
Fish Creek*	No	Yes -Headwaters are Research Natural Area	No	Low to moderate	3, 5, 7
Salina Creek**	No	Yes -Entire segment within Roadless Area	No	Low to moderate	5

Table 3.10.29. Potential impacts.

*Sevier & Piute Counties

**Sevier County only

Summit County (with Uinta County, Wyoming and Salt Lake County)

Alternative 3

Recreation opportunities for these segments are diverse. A variety of Forest Roads and trails offer access to the area. Hiking, horseback, fishing (including a Class II and III fisheries), hunting and other wilderness activities are popular. Heavy use occurs in popular areas. Moderate to heavy use occurs overall, with lower rates of use in the area of West Fork Blacks Fork.

Portions of the segments that lie below the wilderness boundary are within a high oil and gas potential area. Wild and scenic river designation would not affect downstream uses. There are multiple grazing allotments for sheep and cattle; river corridors are used while trailing or herding, and occasionally for recreation stock use.

Alternative 5 (Seven of these segments occur in Alternative 3)

Recreation opportunities for these segments are diverse. A variety of Forest Roads and trails offer access to the area. Hiking, horseback, fishing (including a Class II and III fisheries), hunting and other wilderness activities are popular. Heavy use occurs in popular areas. Moderate to heavy use occurs overall, with lower rates of use in the area of West Fork Blacks Fork.

Residents of the Wasatch Front form a significant percentage of users, in addition to national and international visitors. Historical resources, hiking, skiing, biking, horseback use, fishing, hunting, and motorized recreation use occur across the area, and some private recreation dwellings are present. Access is primarily by trail, Forest Road, and State Scenic Byways.

Alternative 6 (Segments occur in Alternatives 3, and 5).

Residents of the Wasatch Front form a significant percentage of users, in addition to national and international visitors. Historical resources, hiking, skiing, biking, horseback use, fishing, hunting, and motorized recreation use occur across the area, and some private recreation dwellings are present. Access is primarily by trail, Forest Road, and State Scenic Byways.

A mix of energy/mineral resource use and development (including some areas with high oil and gas potential) and grazing allotments occur on these segments. Some water developments exist on segments. Active vegetation management occurs.

Alternative 7 (Segments occur in Alternatives 3, 5, and 6).

In addition to the analyses presented above, Ostler Fork and part of Stillwater Fork (Wild) segments are within the High Uintas Wilderness.

Table 3.10.30. Estimated costs.

		Recreation Use	Ownership	Resource Issues*	cost to develop CRMP (per year for 2-3 years)	administration costs
6	Beaver Creek: Source to Forest Boundary	High	Moderate	Moderate	\$88,212	\$88,212
6	Boundary Creek: Source to Confluence with East Fork Bear River Hayden Fork	Low	Moderate	Moderate to High	\$58,800	\$58,800
5	East Fork Blacks Fork: Headwaters to confluence with Little East Fork	Low	Low	Low	\$29,500	\$29,500
3, 5	East Fork Smiths Fork: Red Castle Lake to Trailhead	Moderate	Low	Low to Moderate	\$29,500	\$29,500
3, 6	Hayden Fork: Source to Mouth	Low to Moderate	Low to Moderate	Low to Moderate	\$29,500	\$29,500
3, 5, 6	Henry's Fork: Henry's Fork Lake to Trailhead	Moderate	Low	Low to Moderate	\$29,500	\$29,500
3, 6	Left, Right, and East Fork Bear River: Alsop Lake and Norice Lake to near Trailhead	Low	Low	Low to Moderate	\$29,500	\$29,500
3	Little Cottonwood Creek: Source to Murray City Diversion	Moderate	Moderate	Moderate	\$58,800	58,800
3, 5	Little East Fork: Source to Mouth	Moderate	Low	Low to Moderate	\$29,500	\$29,500
3, 5, 6	Middle Fork Beaver Creek: Beaver Lake to Confluence with East Fork Beaver Creek	Low to Moderate	Low to Moderate	Low to Moderate	\$29,500	\$29,500
5	Middle Fork Weber River: Source to Forest Boundary	Low to Moderate	Low	Low to moderate	\$29,500	\$29,500
3, 5, 6, 7	Ostler Fork: Source to Mouth	Moderate to High	Low	Low to Moderate	\$58,800	\$58,800
3, 6	Provo River: Trial Lake to U35 Bridge	Moderate	Moderate	Moderate	\$58,800	\$58,800
3, 6, 7	Stillwater Fork: Source to Mouth	Moderate to High	Low	Low to Moderate	\$58,800	\$58,800
5	Thompson Creek: Source to Hoop Lake Diversion	Low	Low	Low to Moderate	\$29,500	\$29,500
3, 5, 6	West Fork Beaver Creek: Source to Forest Boundary	Moderate	Low	Low to Moderate	\$29,500	\$29,500
3, 5	West Fork Blacks Fork: Source to Trailhead	Low	Low to Moderate**	Low to Moderate	\$29,500	\$29,500
3	West Fork Smiths Fork:	Low	Moderate to High	Low to Moderate	\$58,800	\$58,800

Source to Forest			
Boundary***			

27 acres of private land within corridor. *Summit County, UT and Uinta County, WY

Table 3.10.31. Potential impacts.

Segment	Competing Uses	Compatibility with current uses	Foreseeable alternative uses	Overall Projected Impact	Alternative
Beaver Creek: Source to Forest Boundary	No	Yes -Category 1 Fish- Bearing Stream RHCA -Drinking Water Source Protection Zone	Yes -Segment within high oil and gas potential area -Potential effects on ability to control beaver; potential effects on irrigators	Low to moderate	6
Boundary Creek: Source to Confluence with East Fork Bear River Hayden Fork	Yes -Portion of segment within high oil and gas potential areas; active lease area in corridor	Yes -Category 1 Fish- Bearing Stream RHCA -Drinking Water Source Protection Zone -Roadless Area	Yes -Potential oil and gas development	Low to moderate	6
East Fork Blacks Fork: Headwaters to confluence with Little East Fork	No	Yes -High Uintas Wilderness -Category 1 Fish- Bearing Stream RHCA -Portion of segment within Roadless	-Small portion of segment below wilderness is within high oil & gas potential area	Low	5
East Fork Smiths Fork: Red Castle Lake to Trailhead	No	Yes -High Uintas Wilderness -Category 1 Fish- Bearing Stream Riparian Habitat Conservation Area (RHCA) -Portion of segment within Roadless	-Small portion of segment below wilderness is within high oil & gas potential area	Low	3, 5
Hayden Fork: Source to Mouth	Yes -Active oil and gas leases within corridor.	Yes -Category 1 Fish- bearing Stream RHCA -Portion of segment is Roadless Area -Drinking Water Source Protection Zone	Yes -Future private land development	Moderate	3, 6
Henry's Fork: Henry's Fork Lake to Trailhead	No	Yes -High Uintas Wilderness	-Small portion of segment below wilderness is within high oil & gas potential area	Low	3, 5, 6
Left, Right, and East Fork Bear River: Alsop Lake and Norice Lake to near Trailhead	Yes -Portion of segment within high oil and gas potential areas; active lease in corridor	Yes -Portion of segment in High Uintas Wilderness Area -Category 1 Fish- bearing Stream RHCA -Portion of segment is Roadless Area	Yes -Potential oil and gas development	Moderate	3, 6
Little Cottonwood Creek: Source to Murray City Diversion	Historically, locatable minerals have been mined. Stream flows altered by off-	Yes -Category 1 Fish- bearing Stream RHCA -Drinking Water Source Protection Zone -Portion of segment	Yes -Future private land development -Potential impact to water development projects	Moderate	3

Segment	Competing Uses	Compatibility with current uses	Foreseeable alternative uses	Overall Projected Impact	Alternative
	site operations.	within Lone Peak Wilderness			
Little East Fork: Source to Mouth	No	Yes -Portion of segment within High Uintas Wilderness -Class III fishery -Category 1 Fish- bearing Stream RHCA	Yes -Portion of segment below wilderness boundary within high oil and gas potential area	Low	3, 5
Middle Fork Beaver Creek: Beaver Lake to Confluence with East Fork Beaver Creek	No	Yes -Wasatch-Cache National Forest Wilderness -Category 1 Fish- Bearing Stream Riparian Habitat Conservation Area (RHCA) -Portion of segment within Roadless	-Portion of segment below wilderness is within high oil & gas potential area -Potential private land development	Low	3, 5, 6
Middle Fork Weber River: Source to Forest Boundary	No	Yes -Category 1 Fish- Bearing Stream RHCA -Portion of segment within Roadless	-Segment is within high oil and gas potential area	Low to moderate	5
Ostler Fork: Source to Mouth	No	Yes -All of segment within High Uintas Wilderness -Category 1 Fish- bearing Stream RHCA	No	Low	3, 5, 6, 7
Provo River: Trial Lake to U35 Bridge	No	Yes -Category 1 Fish- bearing Stream RHCA -Portions of segment within Roadless Area	Yes -Future private land development -Area is in high oil and gas potential area (no current leases) -Provo River Project	Moderate	3, 6
Stillwater Fork: Source to Mouth	No	Yes -Portion of segment within High Uintas Wilderness -Category 1 Fish- bearing Stream RHCA -Drinking Water Source Protection Zone	Yes -Area within scenic segment is in high oil and gas potential area	Moderate	3, 6, 7
Thompson Creek: Source to Hoop Lake Diversion	No	Yes -High Uintas Wilderness -Category 1 Fish- Bearing Stream RHCA -Portion of segment within Roadless Area	- Portion of segment below wilderness is within high oil & gas potential area	Low	5, 6
West Fork Beaver Creek: Source to Forest Boundary	No	Yes -High Uintas Wilderness -Category 1 Fish- Bearing Stream Riparian Habitat Conservation Area (RHCA) -Portion of segment within Roadless Area	-Portion of segment below wilderness is within high oil & gas potential area	Low to moderate	3, 5, 6
West Fork Blacks Fork: Source to Trailhead	No	Yes -High Uintas Wilderness -Category 1 Fish-	-Portion of segment below wilderness is within high oil & gas potential area	Low to moderate	3, 5

Segment	Competing Uses	Compatibility with current uses	Foreseeable alternative uses	Overall Projected Impact	Alternative
		Bearing Stream Riparian Habitat Conservation Area (RHCA)	-Potential private land development		
West Fork Smiths Fork: Source to Forest Boundary*	Yes -Active lease sharing approximately 1.2 miles of stream corridor	Yes -Portion of segment within High Uintas Wilderness -Category 1 Fish- bearing Stream RHCA -Portion of segment within Roadless area	Yes -Future private land development -Area within Scenic segment is in high oil and gas potential area	Low to moderate	3

Uintah County

Alternatives 3 and 5 (Impacts to Alternatives 3 and 5 are identical)

In the proposed Black Canyon River Segment, no water development projects are proposed on this segment. Designation into the National Wild and Scenic Rivers System would not affect downstream projects, nor are existing, valid water rights affected. No large current, nor any future mineral or energy extraction activities are anticipated. One grazing allotment primarily uses the upper two miles of the segment; any future timber harvesting would also occur in the upper watershed. This segment receives light recreation use, including hiking, horseback riding, fishing, and hunting.

Table 3.10.32. Estimated costs.

			Complexity			
Alternative	Segment	Recreation Use	Ownership	Resource Issues	Estimated cost to develop CRMP (per year for 2-3 years)	Estimated annual administration costs
3, 5	Black Canyon	Low	Low	Low to Moderate	\$29,500	\$29,500
3	Ashley Gorge Creek	Low to Moderate	Moderate	Low	\$29,500	\$29,500
3	Lower Dry Fork Creek	Moderate	Moderate	Low to moderate	\$58,800	\$58,800

Table 3.10.33. Potential impacts.

Segment	Competing Uses	Compatibility with current uses	Foreseeable alternative uses	Overall Projected Impact	Alternative
Black Canyon	No	Yes -Ashley Spring (Vernal City) Drinking Water Source Protection Zone Portion of segment within Roadless Area	No	Low	3, 5
Ashley Gorge Creek	No	Yes -Research Natural Area -Drinking Water Source Protection Zone	Yes -BOR CUP	Low	3
Lower Dry Fork Creek	Yes -Several existing mining claims (unlikely future development)	Yes -Drinking Water Source Protection Zone -Surface Water Protection Zone for Ashley Spring (Vernal	Yes -Potential private land development -Potential reservoir development (2 scoping comments)	Low to moderate	3

municipal watershed)

Uintah and Duchesne Counties

Alternative 6

Recreation/visitor use is light to moderate. Access is primarily by trail, but varies by area. Activities include hunting and fishing.

No past or present mineral or energy resource activity exists. No grazing occurs on either segment. Timber harvest has occurred in some areas; no harvest along the river corridors is expected in the future.

Table 3.10.34 Estimated costs.

		Complexity				
Alternative	Segment	Recreation Use	Ownership	Resource Issues	Estimated cost to develop CRMP (per year for 2-3 years)	Estimated annual administration costs
6	East Fork Whiterocks River	Low	Low	Low	\$29,500	\$29,500
6	Middle Whiterocks River	Low	Low	Low	\$29,500	\$29,500

Table 3.10.35. Potential impacts.

Segment	Competing Uses	Compatibility with current uses	Foreseeable alternative uses	Overall Projected Impact	Alternative
East Fork Whiterocks River	Dam/outlet structure at upper end of segment	Yes -Roadless Area -Drinking Water Source Protection Zone	No	Low	6
Middle Whiterocks River	No	Yes -Roadless Area -Drinking Water Source Protection Zone -Efforts to restore native Colorado Cutthroat trout	No	Low	6

Utah County

Alternative 3

The hot springs area within this segment is a major recreation attraction, with an estimated 15,000 to 20,000 visitors annually. One developed trail (#015) is available; other activities include dispersed camping, hiking, biking, fishing, hunting, and motorcycle riding. Area access includes paved roads, hiking, biking, ATV, and motorcycle trails. Several guides and outfitters hold permits overlapping the corridor.

The Department of Interior (DOI), Central Utah Project (CUP) has withdrawn or proposed to withdraw lands surrounding Fifth Water Creek. The area is considered high potential for oil and gas, with no salable or locatable developments in the vicinity. One grazing allotment exists.

Alternative 5

Visitor use in the corridor is estimated at 9,000 per year, primarily as access to the Mt. Timpanogos Wilderness. The Timpooneke National Scenic Trail is partly within the corridor; most recreation use is focused on hiking and horseback riding, with some dispersed camping. In addition, two developed

campgrounds with facilities adjoin and/or lie within the corridor.

No grazing, timber harvest, or farming occurs within the corridor; water rights maintained by the USFS are for recreation, wildlife, and stock do not substantially affect streamflows within the segment. No existing or reasonably foreseeable water developments have been identified.

Alternative 6

Substantial visitor use occurs in the North Fork Provo River area, including approximately 13,000 visitors annually that access Mt. Timpanogos through the river corridor. Wilderness-based activities, such as scenic hiking experiences, are the primary draw, although Sundance Ski Area and BYU's Aspen Grove facility also attract users (approximately 30% of the use in this area is linked to these to sources). In addition, the Alpine Loop Scenic Backway (SR 92) is heavily used.

No mineral/energy resource or grazing activities would be affected by designation. Although 1997 comments from the State of Utah Division of Water Resources expressed no concerns with designation, the North Fork Special Service District, who use water diverted from the corridor, are concerned that designation would result in changes in use. BYU plans exist for building improvements to their Aspen Grove Facility; designation as proposed may result in impacts to their planned activities.

			Complexit	y		
Alternative	Segment	Recreation Use	Ownership	Resource Issues	Estimated cost to develop CRMP (per year for 2-3 years)	Estimated annual administration costs
3	Fifth Water Creek	Moderate to High	Low	Moderate to High	\$58,800	\$58,800
3, 6	North Fork Provo River	Moderate to High	Low	Low	\$58,800	\$58,800
5	South Fork American Fork	Moderate	Low	Low to Moderate	\$29,500	\$29,500

Table 3.10.36. Estimated costs.

Table 3.10.37. Potential impacts.

Segment	Competing Uses	Compatibility with current uses	Foreseeable alternative uses	Overall Projected Impact	Alternative
Fifth Water Creek	No	Yes -Mostly Roadless Area	-Withdrawal of surrounding lands by DOI for CUP -Surrounding area under oil & gas lease; considered high potential for oil & gas resources -Fuel management planned within corridor	Low	3
North Fork Provo River	No	Yes, recognizing that wild designation may conflict with future modification/maintenance of current water uses -Portion of segment within Mt. Timpanogos Wilderness, also designation as wildlife viewing area	-Water developments in corridor	Low to moderate	3, 6
South Fork American Fork	No	Yes -Wild segment within Mt. Timpanogos Wilderness -Corridor within Critical Environmental Zone Planning Area of Utah County General Plan	No	Low	5

Wasatch County

Alternatives 3, 6, and 7 (The impact to Alternatives 3, 6, and 7 are identical).

The Little Provo Deer Creek area hosts a variety of dispersed recreation activities, including hunting and camping, with some fishing opportunities. Heavy use of trails occurs in all seasons, for ATV, motorcycle, and snowmobile use. The Cascade Springs Scenic Drive is also heavily used. Sections of three roads, as well as the South Cascade Dispersed Camping site and the Cascade Springs Recreation Site are located within the corridor.

Mineral and energy resource activity potential is low. One vacant grazing allotment exists; no farming or timber use is expected.

Table 3.10.38. Estimated costs.

			Complexit	y		
Alternative	Segment	Recreation Use	Ownership	Resource Issues	Estimated cost to develop CRMP (per year for 2-3 years)	Estimated annual administration costs
3, 6, 7*	Little Provo Deer Creek	Moderate to High	Low**	Moderate	\$58,800	\$58,800

* Only 1 mile is recommended as suitable under Alternative 7.

**Corridor truncated at private property boundary.

Table 3.10.39. Potential impacts.

Segment	Competing Uses	Compatibility with current uses	Foreseeable alternative uses	Overall Projected Impact	Alternative
Little Provo Deer Creek	No	Yes -Cascade Springs is a designated wildlife viewing areas and interpretive site	No	Low	3, 6, 7

Washington County

Alternatives 3, 5 and 6 (The impact to Alternatives 3, 5 and 6 are identical).

Access to the area includes Forest Service Roads and a non-system, non-motorized trail. Recreation use is low, and includes some ATV/OHV use.

There are no existing or planned water development projects. Overall, mineral and energy resource activity development is low. Two grazing allotments exist. Other uses, such as farming and timber harvest, are unlikely due to limited access, vegetation, and topography.

Table 3.10.40. Estimated costs.

			Complexity			
Alternative	Segment	Recreation Use	Ownership	Resource Issues	Estimated cost to develop CRMP (per year for 2-3 years)	Estimated annual administration costs
3, 5, 6	Moody Wash	Low	Moderate	Low to moderate	\$29,500	\$29,500

 Table 3.10.41. Potential impacts.

Segment	Competing Uses	Compatibility with current uses	Foreseeable alternative uses	Overall Projected Impact	Alternative
Moody Wash	No	Yes -Roadless Area -FS participation in Conservation Agreement for Virgin River Spindace	-Potential private land development	Low	3, 5, 6

Weber County

Alternative 5

Limited access to the segment under consideration keeps recreation use very low. The area is only accessible by boat; no public trails access this property, although private roads and trails exist. Use includes fishing, some hunting and horseback riding.

No grazing or commercial recreation exists; nor are mineral/energy resource activities expected. The Causey Dam, part of the Weber Basin Project, is present below the stream segment. A large parcel of land adjacent to the watershed is privately owned and managed as a ranch, including grazing and guided big game hunting.

 Table 3.10.42. Estimated costs.

			Complexity			
Alternative	Segment	Recreation Use	Ownership	Resource Issues	Estimated cost to develop CRMP (per year for 2-3 years)	Estimated annual administration costs
5	Left Fork South Fork Ogden River: Frost Canyon/Bear Canyon Confluence to Causey	Low	Moderate	Low	\$29,500	\$29,500

Table 3.10.43. Potential impacts.

Segment	Competing Uses	Compatibility with current uses	Foreseeable alternative uses	Overall Projected Impact	Alternative
Left Fork South Fork Ogden River: Frost Canyon/Bear Canyon Confluence to Causey	No	Yes -Category 1 Fish- Bearing Stream RHCA -Roadless Area -Surface Water Drinking Water Source Protection Zone	-Potential private land development	Low	5

Table 3.10.44 presents counties' support for or opposition to designation in relation to economic and/or social impacts. This information was drawn from applicable suitability factors from the Forest Suitability Evaluation Reports (Appendix A – Suitability Evaluation Reports) and comments received by counties as part of the suitability assessment process. Many, but not all, counties indicated support of or concern with social and economic aspects of designation.

Level of county support or opposition is identified as follows:

Support = County supports designation; designation is consistent with county plans.

Neutral = County neither supports nor opposes designation, or no inconsistencies with county plans have been identified at this time. Designation may be consistent with some aspects of county plans but inconsistent with others (e.g., consistent with protection of land/open space and wildlife habitat but inconsistent with stated purpose of agriculture and mining).

Oppose = County does not support designation; county has expressed concern with economic and/or social impacts as inconsistent with aspects of county plans (e.g., for future water development, zoning for area development, agricultural use, mining, oil & gas, forestry, or other uses), or county plans explicitly do not support special designations such as WSR.

County	River	Consistency or inconsistency with social/economic aspects of county plans and/or goals
Box Elder	Willard Creek: Source to Forest	-Neutral
	Boundary	-No inconsistencies with county plans identified at this time
Cache	Beaver Creek: South Boundary of State Land to Mouth	-Oppose -Designation may conflict with density of subdivision development on SITLA and private land
	Bunchgrass Creek: Source to Mouth	-Oppose -No inconsistencies with county plans identified at this time; county opposes designation
	Little Bear Creek: Little Bear Spring to Mouth	-See above
	Logan River: Confluence with Beaver Creek to Bridge at Guinavah-Malibu Campground	-Oppose -Designation may conflict with density of subdivision development on SITLA and private land -County comment letter (6/29/2007) expresses concern about effects on future water development or storage projects
	Logan River: Idaho State line to confluence with Beaver Creek	-Oppose -Designation may conflict with density of subdivision development on SITLA and private land
	Spawn Creek: Source to Mouth	-Oppose -No inconsistencies with county plans identified at this time; county opposes designation
	Temple Fork: Source to Mouth	-Oppose -Designation may conflict with density of subdivision development on SITLA and private land
	White Pine Creek Source to Mouth	-See above
Carbon, Sanpete, & Utah	Fish Creek and Gooseberry Creek	 -Oppose (Carbon County); comment letter (4/8/2007) expresses concern about county stability and growth in relation to water management in the Fish Creek watershed -Oppose (Sanpete County); comment letters (5/10/2007; 6/29/2007) express concern about development of Narrows Water Project -Designation inconsistent with Carbon and Sanpete County Plans -No inconsistencies with Utah County plans identified at this time; Utah County does not support WSR designation
Daggett	Carter Creek	-Oppose -Concerns regarding potential effects to water rights, future development, water management; but county plan does not specifically address WSR designation -Daggett County requested analysis and disclosure of economic impacts (6/29/2007)
	Cart Creek Proper	-See above
	Middle Main Sheep Creek	-See above
	Lower Main Sheep Creek	-See above
	Green River	-Oppose -Daggett County requested analysis and disclosure of economic impacts (6/29/2007)
	Pipe Creek	-Oppose -Concerns regarding potential effects to water rights, future development, water management; but county plan does not specifically address WSR designation -Daggett County requested analysis and disclosure of economic impacts

	Table 3.10.44.	County	support fo	or WSR	designation.
--	----------------	---------------	------------	--------	--------------

County	River	Consistency or inconsistency with social/economic aspects of county plans and/or goals
		(6/29/2007)
Duchesne	Garfield Creek	-Oppose all segments especially those outside wilderness areas to maintain flexibility for future water development (this segment is entirely within wilderness area)
		 -County plan policy requires evaluation of effects on local and state economies and related issues; plan generally opposes special designations such as WSR -Oppose for potential downstream effects to water rights and future
		developments, etc -County comments that support will be withheld until evaluation of social and economic effects (6/27/2007)
	Reader Creek	-Oppose all segments especially those outside wilderness areas to maintain flexibility for future water development -County plan policy requires evaluation of effects on local and state
		economies and related issues; plan generally opposes special designations such as WSR
	Shale Creek and Tributaries	 Oppose all segments especially those outside wilderness areas to maintain flexibility for future water development (this segment is entirely within wilderness area) County plan policy requires evaluation of effects on local and state economies and related issues; plan generally opposes special designations such as WSR Oppose for potential downstream effects to water rights and future
	Upper Lake Fork River,	developments -See above
	including Ottoson and East Basin Creeks (35 miles) and Oweep Creek (20 miles)	
	Upper Rock Creek (21 miles) and Fall Creek (6 miles)	-See above
	Upper Uinta River, including Gilbert Creek, Center Fork, and Painter Draw	-See above
	Upper Yellowstone Creek, including Milk Creek	-See above
-	West Fork Rock Creek, including Fish Creek	-See above
Emery	Huntington Creek	-Oppose -Conflict with Emery County's General County Plan (based on water development and associated economic issues)
	Lower Left Fork of Huntington Creek	-See above
Garfield	Death Hollow Creek	- County opposes designation as inconsistent with Garfield County General Management Plan*
	East Fork Boulder Creek	-See above
	Mamie Creek Slickrock – (Located on Dixie NF, but administered by Fishlake NF)	-See above -See above
	Steep Creek – (Located on Dixie NF, but administered by Fishlake NF)	-See above
	The Gulch – (Located on Dixie NF, but administered by Fishlake NF)	-See above
*Specifically, the	Pine Creek county comment stated that WSR de	 County opposes designation esignation "is detrimental to the custom, culture, socioeconomic base, health
and wealth of the	e County."	• · · · · · ·
Kane	North Fork Virgin River	-Oppose -County plan is not specifically referenced, local social and economic impacts are of concern to the county; comment letter (6/29/2007) expresses
Piute	Manning Creek	concern about local property impacts and water development impacts -Neutral -Piute County plan is silent on WSR and Manning Creek -No inconsistencies with county plan identified at this time

County	River	Consistency or inconsistency with social/economic aspects of county plans and/or goals
	Pine Creek / Bullion Falls	-See above -Sevier County commission has expressed opposition to designation.
Salt Lake County	Little Cottonwood Creek: Source to Murray City Diversion	-Neutral
San Juan	Hammond Canyon	-Oppose -Designation would conflict with San Juan County Master Plan
	Lower Dark Canyon, including Poison Canyon, Deadman Canyon, and Woodenshoe and Cherry Canyons	-See above
	Mill Creek Gorge	-See above
	Upper Dark Canyon, including Horse Pasture, Peavine & Kigalia Canyons	-Designation inconsistent with San Juan County Master Plan
San Juan & Montrose, CO	Roc Creek	-Neutral -No inconsistencies with Montrose county plan identified at this time
Sevier	Salina Creek	-Oppose -County plan is silent on Wild and Scenic Rivers in general and Salina Creek in particular -Sevier County comment letter (6/26/2007) opposed designation for economic concerns including minerals, oil and gas, agriculture, private lands, etc.
Sevier & Piute	Fish Creek	-Oppose -Both county plans are silent on Wild and Scenic Rivers in general and Fish Creek in particular -Sevier County comment letter (6/26/2007) opposed designation for economic concerns including minerals, oil and gas, agriculture, private lands, etc.
Summit	Beaver Creek: Source to Forest Boundary	-Support -Summit County comment letter 5/30/2007 supports inclusion of all listed segments in the Wild and Scenic Rivers Act designation
	Boundary Creek: Source to Confluence with East Fork Bear River	-Support (see above)
	East Fork Blacks Fork: Headwaters to Confluence with Little East Fork	-Support (see above)
	East Fork Smiths Fork: Red Castle Lake to Trailhead	-Support (see above)
	Hayden Fork: Source to Mouth	-Support (see above)
	Henry's Fork: Henry's Fork Lake to Trailhead	-Support (see above)
	Left, Right, and East Fork Bear River: Alsop Lake and Norice Lake to near Trailhead	-Support (see above)
	Little East Fork: Source to Mouth	-Support (see above)
	Middle Fork Beaver Creek: Beaver Lake to Confluence with East Fork Beaver Creek	-Support (see above)
	Middle Fork Weber River: Source to Forest Boundary	-Support (see above)
	Ostler Fork: Source to Mouth	-Support (see above)
	Provo River: Trial Lake to U35 Bridge	-Support (see above)
	Stillwater Fork: Source to Mouth	-Support (see above)
	Thompson Creek: Source to Hoop Lake Diversion	-Support (see above)
	West Fork Beaver Creek: Source to Forest Boundary	-Support (see above)
	West Fork Blacks Fork: Source to Trailhead	-Support (see above)
Summit County and Uinta County, WY	West Fork Smiths Fork: Source to Forest Boundary	-Support (Summit County) -Oppose (Uinta County, WY); general and land use plans do not support actions, such as WSR designations, which would impede, limit or restrict the

County	River	Consistency or inconsistency with social/economic aspects of county plans and/or goals				
		lawful development and utilization of water rights. See e.g., UC Comprehensive Plan, p. 17 (2003); comment letter refers to potential negative social-economic impacts.				
Uintah	Ashley Gorge Creek	-Oppose -County General Plan Draft (2005) for water quality maintenance would be in accordance with WSR; County Public Lands Policy reluctant to accept special designations as potentially detrimental to area economy -Comment letter (7/2/2007) requests analysis and disclosure of potential economic impact resulting from designation				
	Black Canyon	-See above				
	Lower Dry Fork Creek	-See above				
	Middle Whiterocks River	-See above				
Uintah & Duchesne	Upper Whiterocks River (4 miles) and East Fork Whiterocks River (4 miles)	-Oppose (Uintah and Duchesne Counties) -Duchesne opposes all segments outside wilderness areas -Duchesne County Plan Policy requires evaluation of effects on local and state economies and related issues -Oppose for potential downstream effects to water rights and future developments, etc				
	West Fork Whiterocks River	-Oppose (Uintah and Duchesne Counties) -Concern for limitations on development				
Utah	Fifth Water Creek	-Designation appears to be consistent with the zoning allocation of the 1997 Utah County Plan -County comment letter 6/29/2007 opposes designation of all 3, but not for socio-economic reasons				
	North Fork Provo River	-See above				
	South Fork American Fork	-See above				
Wasatch	Little Provo Deer Creek	 -Acknowledge and will not contest 1 mile segment -Wasatch County Public Lands Ordinance of the General Plan concern that special designations can be detrimental to the County's economy, life style, culture, and heritage - Designation inconsistent with Wasatch County General Plan 				
Washington	Moody Wash	-No specific reference to county plan -Comment letters 6/29/2007, 9/24/2007 oppose designation but not for socio- economic reasons				
Weber	Left Fork South Fork Ogden River: Frost Canyon/Bear Canyon Confluence to Causey	-Neutral -No inconsistencies with county plans identified at this time				

3.11 Timber Harvest

Introduction

During the eligibility determination, the National Forests in Utah used Classification Criteria to determine classification as Wild, Scenic, or Recreational rivers. One attribute, among many, was to look at shoreline development and past or ongoing timber harvest. In general, for a Wild classification there was little or no evidence of past timber harvest and no ongoing timber harvest. For a Scenic classification, evidence of past or ongoing timber harvest is acceptable, provided the forest appears natural from the riverbank. For a Recreational classification, the river corridor may show evidence of past and ongoing timber harvest. (FSH 1909.12, Sec. 82.3 – Exhibit 01). There are 45 Wild, 30 Scenic, and 22 Recreational total classifications for the 86 river segments totaling 840 miles.

Detailed information for Section 3.11 came from Appendix A – Suitability Evaluation Reports, "Other Resource Activities."

Affected Environment

Twenty-eight segments (281 miles) of the 86 eligible river segments have past, present, and/or reasonably foreseeable timber harvest. All segments were reviewed; however, Table 3.11.1 only shows segments with past, present, or reasonably foreseeable timber harvest. The information was obtained from and is described in more detail in Appendix A – Suitability Evaluation Reports.

River Segment	Miles Classification		Past, Present, and/or Reasonably Foreseeable Timber Harvest Activities	Segment Suitable in Alternatives	
Ashley NF					
Black Canyon	10	Wild	Past timber harvest in the upper headwaters. Possible future harvest in the upper watershed, with no direct harvest expected along the river corridor.	3, 5	
Cart Creek Proper	10	Scenic	No timber harvest has occurred along the river corridor, but past harvest has occurred in the upper watershed and could potentially occur in the future. Recent salvage logging activities are evident on the lower slopes of the surrounding mountains.	5	
Carter Creek	16	Scenic	Past timber harvest has occurred in the upper portions of this watershed. There is a potential for future timber harvest, but it would not be expected along the river corridor.	5	
Lower Dry Fork	7	Recreational	Past harvest. Future harvest possible, not expected in river corridor.	3	
Middle Whiterocks River	9	Wild	Timber harvest has only occurred in the upstream headwaters of this watershed. The rugged nature and limited access of the river corridor has precluded any harvest, and no harvest activities are expected in the future.	6	
Pipe Creek	6	Scenic	Past harvest. Future harvest possible, not expected in river corridor.	5	
Reader Creek	6	Scenic	Past harvest. Future harvest possible, not expected in river corridor.	3, 5, 6	
South Fork Ashley Creek	15	Scenic	Past and recent harvest. Future harvest possible, not expected in river corridor.	*	
Upper and East Fork Whiterocks	8	Scenic	Past harvest. Future harvest possible, not expected in river corridor.	5, 6	
West Fork Whiterocks	11	Scenic	Past harvest. Future harvest possible, not expected in river corridor.	5, 6	
Dixie NF					
Cottonwood Canyon – (Located on Dixie NF, but administered by Fishlake NF)	6	Wild	Possible future aspen regeneration work in the upper one mile of the corridor.	*	
North Fork Virgin River	1	Scenic	No past harvest. Below the Virgin River Rim, there is a notable die off of Douglas-fir trees. Timber projects may be pursued In the future (e.g., helicopter logging).	3, 5, 6, 7	
Steep Creek – (Located on Dixie NF, but administered by Fishlake NF)	7	Wild	Possible future aspen regeneration work in the upper one half mile of the Steep Creek corridor.	3, 5	
Fishlake NF					
N/A. Manti-La Sal NF					
Chippean and Allen Canyons	21	Scenic (2.6 mi.); Recreational (19 mi.)	Future harvest possible at upper end of Chippean Canyon.	*	
Huntington Creek	19	Recreational	Spruce throughout the corridor are dead or dying and create a potential hazard for campers and those traveling the Scenic Byway. These trees will eventually be removed.	4, 6	
Lower Left Fork Huntington Creek	5	Scenic	Past timber harvest.	4, 6	
Roc Creek	9	Wild	Some timber harvesting has occurred on the adjacent mesa tops some of it within a ¼ mile of the eligible	3, 5	

Table 3.11.1. River segments with past, present, and reasonably foreseeable timber harvest.

River Segment	iver Segment Miles Classification		Past, Present, and/or Reasonably Foreseeable Timber Harvest Activities	Segment Suitable in Alternatives
			segment. This use could potentially occur again in the area.	
Upper Dark Canyon Including Horse Pasture Canyon, Peavine & Kigalia Canyon	26	Recreational	Timber harvest potential exists in the heads of the canyons outside the Wilderness and Roadless Areas.	5, 6
Uinta NF				
Fifth Water Creek	8	Scenic	Fuels management activities are planned within the corridor above Sheep Creek-Rays Valley Road.	3
Wasatch-Cache NF				
Beaver Creek: Source to Forest Boundary	6	Recreational	Two current timber projects: the Ponderosa Pine Restoration project is within the upper portion of this stream corridor and the Roadside Salvage project is within the stream corridor.	6
Boundary Creek: Source to Confluence with East Fork Bear River	4	Wild	East Fork Salvage Sale near future.	6
Left, Right, and East Forks Bear River: Alsop Lake and Norice Lake to near Trailhead	13	Wild	Past (approx. 100 years) evidence of tie-hacking.	3, 6
Little Bear Creek	1	Scenic	Historical timber harvests visible from stream segment. No current or planned projects within this stream corridor.	3, 6
Main Fork Weber	6	Scenic	Past fuels treatment work conducted along the Forest boundary with the private land to provide defensible space to the Alpine Acres subdivision. No other current or planned projects within stream corridor.	*
Middle Fork Beaver Creek	11	Wild (6.9 mi.); Scenic (4.2 mi.)	Past evidence of harvest. No future harvest.	3, 5, 6
Middle Fork Weber	6	Wild	Past fuels treatment work conducted along the Forest boundary with the private land to provide defensible space to the Alpine Acres subdivision. No other current or planned projects within stream corridor.	5
Provo River	20	Recreational	The area around the Upper Setting Road on the north side of the segment has had many past timber harvests. There are three vegetation/fuels treatments planned for this area: the Ponderosa Restoration Prescribed Burn, Roadside Salvage, and the Murdock Basin Fuels Treatment.	3, 6
West Fork Smiths Fork	14	Wild (4 mi.); Scenic (10 mi.)	Portions of this reach have been logged in the past. There are active timber harvest activities on the private lands within this stream segment.	3
28 river segments	281 Total Miles			

* Segment(s) only occur in Alternatives 1 and 2

Table 3.11.2. Miles of segments found suitable with past present, and reasonably foreseeable timber
harvest or fuels activities, by classification and alternative.

Segments with Timber Harvest / Fuels Activities		Alternatives						
		1	2	3	4	5	6	7
Total # of Segments	28	0	0	12	2	14	14	1
Total Miles	281	0	0	107	24	127	131	1
Recreational Miles	97	0	0	27	19	26	71	0
Scenic Miles	110	0	0	30	5	62	36	1
Wild Miles	75	0	0	50	0	39	24	0

The Timber Harvest section will describe the effects of WSR designation on harvesting practices on

Federal lands located within wild and scenic river corridors, harvesting practices outside the wild and scenic river corridors, and private timber harvesting if future projects were proposed.

Currently, most river corridors (riparian zones) are already protected by other laws and regulations and Forest Plans, and best management practices. If timber harvesting activities are proposed on or adjacent to the eligible river segment, it would be analyzed in a separate NEPA document, outside of this process.

Environmental Consequences

See Table 3.1.1 for restriction to activities within stream corridors based on classification. Refer to Table 3.1.2 for a list of basic assumptions.

Section 3.11 addresses one issue:

Issue 2 – Uses and activities may be precluded, limited or enhanced if the river segment and its corridor were included in the National System. The measurement indicator for is miles of river affected by timber harvesting.

This resource will be analyzed by alternative, and the effects will be generally displayed. Currently, most river corridors (riparian areas) are already protected by other laws and regulations and Forest Plans, and best management practices. If timber harvesting activities are proposed on or adjacent to the eligible river segment, it would be analyzed in a separate NEPA document, outside of this process.

General Environmental Impacts

Harvesting on Federal Lands located within Wild and Scenic River Corridors

Harvesting practices on federal lands located within WSR corridors must be designed to help achieve land-management objectives consistent with the protection and enhancement of the values which caused the river to be added to the National System. WSR designation is not likely to significantly affect timber harvesting or logging practices beyond existing limitations to protect riparian zones and wetlands which are guided by other legal mandates and planning direction. (Marsh 2006).

Once designated as Wild, Scenic, or Recreational, the river must be managed to maintain that classification within the established corridor. Wild river segments have no roads or railroads along them or ongoing timber harvest. The degree of protection and enhancement is a management prerogative based on an appropriate level of analysis typically done through the river planning process. For example, if scenery is identified as an ORV, then visual resources must be protected by developing appropriate objectives to guide management activities both within and outside the river corridor. (Marsh 2006).

Federal and state regulations which protect wildlife, visual values, water quality, etc., may prohibit timber harvesting from streamside areas regardless of whether or not a river is designated (Marsh 2006).

Timber Harvest Practices Outside the Wild and Scenic River Corridor

Timber harvesting would be further analyzed under a site-specific NEPA process outside of the current process. Federal timber management activities outside the WSR corridor will be designed to not adversely affect the values which caused the river to be designated. Values such as water quality, scenery, and riparian-dependent resources would be considered. These types of resources are addressed in the river planning process to guide action both inside and outside the designated river corridor. (Marsh 2006)

Private Timber Management Practices

Private timber management practices are guided by state and local authorities, along with management agencies who may provide technical assistance to mitigate incompatible or inappropriate activities. Under

the Act, the only way the federal government can restrict private timber harvesting is through purchase of timber rights (in easement or fee title) or under cooperative agreement. (Marsh 2006)

Alternative 1 – No action, maintain eligibility of all river segments.

All 86 river segments (840 miles) would continue to be managed for their potential inclusion into the National System, and the Forest Service would continue to use its existing authorities to protect free flow, water quality, recommended classification, and ORVs.

If timber harvesting activities are proposed on Federal land adjacent to the eligible river segment or on any of the 19 segments with reasonably foreseeable timber harvesting (see Table 3.11.1), it would be analyzed in a separate NEPA document, outside of this process. Harvesting practices on federal lands located within WSR corridors would be designed to help achieve land-management objectives consistent with the protection and enhancement of the values which caused the river to be added to the National System. River corridors would be protected by existing laws, regulations, and standards within Forest Plans, and best management practices.

Alternative 2 – No rivers recommended.

Under Alternative 2, a determination would be made that all 86 river segments (840 miles) are not suitable and released from Wild and Scenic River interim protection. There would be no impact to reasonably foreseeable timber harvesting activities on 19 river segments (see Table 3.11.1). If timber harvesting activities are proposed on federal lands adjacent to the eligible river segment or on any of the 19 segments, it would be analyzed in a separate NEPA document, outside of this process. River corridors would continue to be protected by other laws and regulations and standards within Forest Plans, and best management practices.

Impacts Common to Alternatives 3, 4, 5, 6, or 7

There are twelve river segments (107 miles) with past, present, or reasonably foreseeable timber harvesting activities under Alternative 3; two segments (24 miles) under Alternative 4; fourteen segments (127 miles) under Alternative 5; fourteen segments (131 miles) under Alternative 6; and one river segment (1 mile) under Alternative 7 (see Table 3.11.2). Following selection of any of the action alternatives, and designation of a river segment, timber management practices would be evaluated during comprehensive river management plan by the river administering agency. Harvesting practices on federal lands located within WSR corridors must be designed to help achieve land-management objectives consistent with the protection and enhancement of the values which caused the river to be added to the National System. Federal timber management activities outside the WSR corridor will be designed to not adversely affect the values which caused the river to be designated. Values such as water quality, scenery, and riparian-dependent resources would be considered. WSR designation is not likely to significantly affect timber harvesting or logging practices beyond existing limitations to protect riparian zones and wetlands which are guided by other legal mandates and planning direction.

3.12 Water Resources and Water Developments_____

Introduction

This section will first define and describe the water resources and the water resources developments related to the study segments. Then this section will discuss which streams in this study may be recommended for suitability in each alternative and then relate the affects of those recommendations to

these stream related water resources and water developments.

The water resources of a stream segment will be described in terms of the type of flow, the water quality and beneficial uses of the water, if the stream is identified as a Drinking Water Source Protection Zone (DWSPZ). The water resources developments related to stream segments will be described in terms of existing and reasonably foreseeable projects. Stream segments with existing and reasonably foreseeable water developments located upstream, immediately downstream of, or on the segment could be impacted if the potential projects were constructed.

Detailed information for the water resource portion of Section 3.12 was compiled from the 2006 303d lists of impaired waters for Utah, Wyoming, and Colorado, the 2006 305b lists of waters requiring a Total Maximum Daily Load (TMDL) studies for Utah, Wyoming, and Colorado from each State's Division of Water Quality and Drinking Water Source Protection data and the Utah Division of Drinking Water. The data regarding the existing and potential water developments were compiled from Appendix A – Suitability Evaluation Reports, State and Basin Water Plans, scoping and DEIS comments, the Bureau of Reclamation and the Central Utah Water Conservancy District.

Affected Environment

Water Resources

The 86 stream segments being studied are located on five National Forests in Utah. These river segments contain 840 miles of free-flowing rivers and streams. Variations in stream type and flow depend on the location of the stream within the State and associated climate, the size and position of the watersheds that these streams flow through, and the locations of the stream segments within their related drainage basin.

The characteristics of these streams vary widely, with 76 segments (715 miles of stream) with perennial flow, 3 segments (46 miles of stream) have perennial flow in the mainstem of the river with intermittent or ephemeral conditions in the headwater reaches, 5 segments (75 miles of stream) with intermittent flow, 1 segment (2 miles) has a combination of intermittent and ephemeral conditions, and 1 segment (2 miles) has ephemeral flow (see Table 3.12.1).

All of the streams on the Ashley and Uinta-Wasatch-Cache National Forests have perennial flow. The streams with intermittent flow are located the Dixie and the Manti-La Sal National Forests and the majority of the segments with combinations of flow regimes including perennial, intermittent, and ephemeral flow are located on the Dixie, and the Manti-La Sal National Forests. This pattern represents the climatic, geologic, and physiographic differences between the National Forests in Utah. Rivers with intermittent or non-perennial flows exist within the National System and may be representative of rivers within particular physiographic regions. For the purposes of this suitability study, the volume of flow is sufficient if it can sustain or complement the ORVs identified within the segment.

Eligible River Segment	Miles	Classification	Type of Stream Flow	Segment Found Suitable in Alternative				
Ashley National Forest								
Ashley Gorge Creek	10	Wild	Intermittent	3				
Black Canyon	10	Wild	Intermittent	3, 5				
Cart Creek Proper	10	Scenic	Perennial	5				

Table 3.12.1. Flow regimes of Wild and Scenic River segments (perennial, intermittent, or ephemeral). This information is from Appendix A – Suitability Evaluation Reports.

Eligible River Segment	Miles	Classification	Type of Stream Flow	Segment Found Suitable in Alternative
Carter Creek	16	Scenic	Perennial	5
East Fork Whiterocks River	4	Scenic	Perennial	5, 6
Fall Creek	6	Wild	Perennial	5
Garfield Creek	17	Wild	Perennial	5, 6
Green River	13	Scenic	Perennial	3, 5, 6, 7
Lower Dry Fork Creek	7	Recreational	Intermittent	3
Lower Main Sheep Creek	4	Recreational	Perennial	3, 5
Middle Main Sheep Creek	5	Recreational	Perennial	3, 5
Middle Whiterocks River	9	Wild	Perennial	6
Oweep Creek	20	Wild	Perennial	5
Pipe Creek	6	Scenic	Perennial	5
Reader Creek	6	Scenic	Perennial	3, 6
Shale Creek and Tributaries	10	Wild	Perennial	5, 6
South Fork Ashley Creek	15	Scenic	Perennial	*
Upper Lake Fork River, including Ottoson and East Basin Creeks	35	Wild	Perennial	5
Upper Rock Creek	21	Wild	Perennial	5
Upper Uinta River, including Gilbert Creek, Center Fork and Painter Draw	40	Wild	Perennial	3, 5, 6, 7
Upper Whiterocks River	4	Scenic	Perennial	5, 6
Upper Yellowstone Creek, including Milk Creek	33	Wild	Perennial	5, 6
West Fork Rock Creek, including Fish Creek	13	Wild	Perennial	5
West Fork Whiterocks River	11	Scenic	Perennial	5, 6
Dixi	e National F	orest		
Death Hollow Creek	10	Wild	Perennial in mainstem, ephemeral at headwaters	3, 5, 6, 7
East Fork Boulder Creek	3	Wild	Perennial	5
Mamie Creek	2	Wild	Ephemeral	3, 5, 7
Moody Wash	5	Wild	Intermittent	3, 5, 6
North Fork Virgin River	1	Scenic	Perennial	3, 5, 6, 7
Pine Creek	8	Wild	Perennial	3, 5, 7
Cottonwood Canyon – (Located on Dixie NF, but administered by Fishlake NF)	6	Wild	Intermittent	*
Slickrock Canyon – (Located on Dixie NF, but administered by Fishlake NF)	2	Wild	Intermittent/ ephemeral	5
Steep Creek – (Located on Dixie NF, but administered by Fishlake NF)	7	Wild	Perennial	3
The Gulch – (Located on Dixie NF, but administered by Fishlake NF)	2	Recreational	Perennial	3
Fishla	ke National	Forest		
Corn Creek	2	Scenic	Perennial	*
Fish Creek	15	Wild/Rec.	Perennial	3, 5, 7
Manning Creek	4	Wild	Perennial	5, 6

Eligible River Segment	Miles	Classification	Type of Stream Flow	Segment Found Suitable in Alternative
Pine Creek / Bullion Falls	4	Wild	Perennial	5
Salina Creek	7	Wild	Perennial	5
Manti-La	a Sal Nation	al Forest	I	
Chippean and Allen Canyons	21	Scenic/ Rec.	Intermittent	*
Fish Creek and Gooseberry Creek	21	Scenic/ Rec.	Perennial	4, 6
Hammond Canyon	10	Scenic Kec.	Perennial in mainstem, intermittent at headwaters	3, 6
Huntington Creek	19	Recreational	Perennial	4, 6
Lower Dark Canyon, including Poison Canyon, Deadman Canyon, and Woodenshoe and Cherry Canyons	41	Wild	Intermittent	5, 6
Lower Left Fork of Huntington Creek	5	Scenic	Perennial	4, 6
Mill Creek Gorge	3	Wild	Perennial	5
Miners Basin (Placer Creek)	2	Recreational	Intermittent	*
Roc Creek	9	Wild	Perennial	3, 5
Upper Dark, Horse Pasture, Peavine & Kigalia Canyons in Upper Dark Canyon	26	Recreational	Perennial in mainstem, intermittent in headwaters	5, 6
Uint	a National F	orest		
Fifth Water Creek	8	Scenic	Perennial	3
Little Provo Deer Creek	3	Recreational	Perennial	3, 6, 7
North Fork, Provo River	1	Wild/ Rec.	Perennial	3
South Fork, American Fork River	1	Wild/ Rec.	Perennial	5
Wasatch-	Cache Natio	onal Forest		
Beaver Creek	6	Recreational	Perennial	6
Beaver Creek (Logan)	3	Recreational	Perennial	3, 6
Blacks Fork	3	Recreational	Perennial	*
Boundary Creek	4	Wild	Perennial	6
Bunchgrass Creek	5	Scenic	Perennial	3, 6
East Fork Blacks Fork	10	Wild	Perennial	5
East Fork Smiths Fork	12	Wild	Perennial	3, 5
Hayden Fork	12	Recreational	Perennial	3, 6
Henry's Fork	8	Wild	Perennial	3, 5, 6
High Creek	7	Wild/ Rec.	Perennial	*
Left Fork South Fork Ogden River	5	Wild	Perennial	5
Left Hand Fork Blacksmiths Fork	15	Recreational	Perennial	*
Left, Right, and East Forks Bear River	13	Wild	Perennial	3, 6
Little Bear Creek	1	Scenic	Perennial	3, 6
Little Cottonwood Creek	8	Recreational	Perennial	3
Little East Fork	9	Wild	Perennial	3, 5
Logan River: Confluence with Beaver Creek to Bridge at Guinavah-Malibu Campground	19	Recreational	Perennial	3, 6

Eligible River Segment	Miles	Classification	Type of Stream Flow	Segment Found Suitable in Alternative
Logan River: Idaho State line to confluence with Beaver Creek	7	Scenic	Perennial	3, 6
Main Fork Weber River	6	Scenic	Perennial	*
Middle Fork Beaver Creek	11	Wild/ Scenic	Perennial	3, 5, 6
Middle Fork Weber River	6	Wild	Perennial	5
Ostler Fork	4	Wild	Perennial	3, 5, 6, 7
Provo River	20	Recreational	Perennial	3, 6
Red Butte Creek	3	Scenic	Perennial	3
Spawn Creek	4	Scenic	Perennial	6
Stillwater Fork	14	Wild/ Scenic	Perennial	3, 6, 7
Temple Fork	6	Scenic	Perennial	3, 6
Thompson Creek	5	Wild	Perennial	5
West Fork Beaver Creek	10	Wild/ Scenic	Perennial	3, 5, 6
West Fork Blacks Fork	12	Wild/ Scenic	Perennial	3, 5
West Fork Smiths Fork	14	Wild/ Scenic	Perennial	3
White Pine Creek	1	Scenic	Perennial	3, 6
Willard Creek	4	Scenic	Perennial	3, 5

*Only found in Alternatives 1 and 2.

Due to the variations in water resource characteristics across the five National Forests in Utah, the existing condition of water resources will be discussed in terms of water uses, water quality, and the concurrence of Drinking Water Source Protection Zones (DWSPZ) in the stream segment corridors. Analyzing these water resource factors will help describe the quality and importance of the available water resource value related to the 86 river segments. The protection of water quality and stream areas within a State designated DWSPZ would continue to be managed by the Forest Service to State and Federal standards through adherence to standard water quality monitoring directed by the Clean Water Act, the Environmental Protection Agency (EPA), and state laws including: Utah Code R309-605-7/8, Utah Code 19-4-101, the Utah Division of Water Quality, the Utah Safe Drinking Water Act (SDWA); Colorado law, Title 25-8, The Colorado Water Quality Act administered by the Water Quality Control Commission; and Wyoming law, Title 35-11, The Wyoming Environmental Quality Act and the Wyoming Water Quality Rules and Regulations.

Water Uses and Water Quality

The status of water quality for the river segments will be discussed generally in terms of the States of Utah, Wyoming, and Colorado's designated beneficial uses and whether the water quality of the stream is supporting these uses. The concurrence of State of Utah DWSPZ and river segment corridors were identified using GIS to describe areas that have high quality waters that are protected for drinking water supplies in municipalities and seasonal recreation sites.

Of the 86 stream segments, 84 of the stream segments considered in this analysis are located in one or more of Utah's ten Watershed Management Units that are administered by the Utah Water Quality Board, and include the Great Salt Lake Desert, Bear River, Weber River, Jordan River and Utah Lake, San Juan, Provo, Spanish Fork, Uinta Basin, Sevier River, Cedar/Beaver, Lower Colorado, Colorado River West, and Colorado River Southeast basins. A small portion of Roc Creek (Manti-La Sal NF) is located in Utah and Colorado and flows within the Colorado River Southeast Management Unit of Utah, with the majority of the segment within the Delores River Basin of Colorado. A portion of the West Fork Smiths Fork (Wasatch-Cache Portion of the Uinta-Wasatch-Cache National Forest) is located in Utah and

Wyoming, and flows into Wyoming within the Green River Basin.

Water Quality of Stream Segments in Utah

Water quality protection in Utah has been delegated by the Federal Environmental Protection Agency (EPA) to the State. The State enforces tenets of the Clean Water Act under Utah law, Title 19-5, Water Quality Act. This act defines water quality objectives as "to prevent, abate, and control the pollution of the waters of the state". The Water Quality Board categorizes waters of the state into classes so as to protect against controllable pollution the beneficial uses designated within each class as set forth. Water quality standards are distributed pursuant to Utah State Code, Sections 19-5-104 and 19-5-110 with Rule R317-2 that outlines the Standards of Quality for Waters of the State. This information was located at State of Utah Division of Administrative Rules, Standards for Quality of Waters for the State of Utah at http://www.rules.utah.gov/publicat/code/r317/r317-002.htm#T4.

All of the portions of the 86 stream segments that are located in Utah are classified as High Quality waters under Classes 1 and/or 2, Class 3 streams are protected for use by aquatic wildlife, and Class 4 streams are protected for agricultural uses. The designated beneficial uses identified for the 86 stream segments are: Class 1 (protected for use as a raw water source for domestic water systems); Class 1C (protected for domestic purposes with prior treatment by treatment processes as required by the Utah Division of Drinking Water); Class 2 (protected for recreational use and aesthetics); Class 2B (protected for secondary contact recreation such as boating, wading, or similar uses); Class 3A (protected for cold water species of game fish and other cold water aquatic life, including the necessary aquatic organisms in their food chain); Class 3D (protected for waterfowl, shore birds and other water-oriented wildlife not included in Classes 3A, 3B, 3C, including the necessary aquatic organisms in their food chain); and Class 4(protected for agricultural uses including irrigation of crops and stock watering).

Water Quality of Stream Segments in Colorado

Water quality protection in Colorado has been delegated by the Federal Environmental Protection Agency (EPA) to the State. The State enforces tenets of the Clean Water Act under Colorado law, Title 25-8, The Colorado Water Quality Act administered by the Water Quality Control Commission. The designated Water Quality classifications for Roc Creek, the single segment in Colorado, are for Aquatic Life Cold Water 1, Recreation E, Water Supply, and Agriculture. This information was found at the Colorado Department of Health and Environment, Water Quality Control Commission Regulations (<u>http://www.cdphe.state.co.us/regulations/wqccregs/index.html</u>). Water uses in this stream fully support the water quality standards.

Water Quality of Stream Segments in Wyoming

Water quality protection in Wyoming has been delegated by the Federal Environmental Protection Agency (EPA) to the State. The State enforces tenets of the Clean Water Act under Wyoming law, Title 35-11, The Wyoming Environmental Quality Act and the Wyoming Water Quality Rules and Regulations. The advisory board sets the Wyoming Surface Water Quality Standards. The designated water use classifications for the portion of the West Fork Smiths Fork that is in Wyoming are Class 2AB and water quality standards are set to support Drinking Water, Other Aquatic Life, Game Fish, Recreation, Wildlife, Agriculture, Industry, and Scenic Value uses. Water quality for these water uses in this stream fully support the water quality standards

(http://deq.state.wy.us/wqd/watershed/surfacestandards/Downloads/Standards/2-3648-doc.pdf).

Stream Segments with Impaired Water Quality

Pursuant to Section 303(d) of the Clean Water Act as amended, each state is required to identify those assessment units for which existing pollution controls are not stringent enough to implement state water quality standards. Thus, those waters or assessment units (i.e., lakes, reservoirs, rivers, and streams) that

are not currently achieving or are not expected to achieve those standards are identified as water quality limited. An assessment unit is considered water quality limited when it is known that its water quality does not meet applicable water quality standards or is not expected to meet applicable water quality standards. Assessment units can be water quality limited due to point sources of pollutants, non point sources of pollutants or both. Examples of pollutants that can cause beneficial use impairment include chemicals for which there are numeric standards (e.g., ammonia, chlorine, organic compounds and trace elements), and pathogens (Utah Department of Environmental Quality, Department of Water Quality, 2006).

Each State prepares a 303(d) list, and is required to prioritize its assessment units for Total Maximum Daily Load (TMDL) development and to identify those assessment units that will be targeted for TMDL development within the next two years. None of the Wild and Scenic study streams were listed on the 2006 lists for Utah, Colorado or Wyoming. Streams that were impaired in the past and have had TMDL studies approved in the past include: Cottonwood Wash, which includes Hammond Canyon, Chippean and Allen Canyons, the Virgin River, which includes the North Fork Virgin River segment, the Upper Uinta River, which includes the Upper Uinta and Whiterocks River segments, and Little Cottonwood Canyon (http://www.waterquality.utah.gov/TMDL/index.htm#addinfo).

Each of these TMDLS has been approved and implementation strategies have been adopted for improving the impaired parameters within these drainages. The water quality issues for Little Cottonwood Canyon have been addressed through the Abandoned Mine Lands Initiative. In 1996, Salt Lake County began construction on a pilot project to build a constructed wetland for pollutant removal in Alta, Utah. This project utilized a fen for adsorption and bioaccumulation of metals, thereby reducing the metals load in Little Cottonwood Creek. In addition, the fen has been used to neutralize pH levels in the Creek. The fen has been in operation for the last nine years with repeated monitoring. Recently, the United States Geological Survey (USGS) has been contracted to create an OTEQ model to determine if the Fen has the capacity to treat the entire Columbus-Rexall Mine Drainage. In order to treat the entire discharge, the fen would be deepened to accommodate increased removal capacity. There is concern that designation would interfere with this project and impede the necessary increase in the capacity of the Fen Pilot Project (http://www.waterresources.slco.org/html/TMDLstudies/wqAltaFen.html).

Drinking Water Source Protection Zones

Some of the stream segments and stream corridors are within and recognized by the State of Utah as a DWSPZ. A DWSPZ is an area that is defined as the area where contaminants are limited from the surface and subsurface areas surrounding a surface source of drinking water supplying a public water system (PWS), over which or through which contaminants are reasonably likely to move toward and reach the source. Surface water means all water which is open to the atmosphere and subject to surface runoff, and subsurface water relates to any well, spring, tunnel, adit, or other underground opening from or through which ground-water flows or is pumped from subsurface water-bearing formations.

Table 3.12.2 lists the stream segments by Forest, where approximately 43 segments with 368 miles of the eligible 86 segments and 840 miles are within DWSPZs. The Ashley National Forest has 28 segments and 272 miles, the Fishlake National Forest has 1 segment and 1 mile, the Dixie National Forest has 1 segment and 1 mile, the Manti-La Sal National Forest has 3 segments and 39 miles, the Uinta National Forest has 3 segments and 5 miles, and the Wasatch-Cache National Forest has 7 segments and 49 miles. This data was provided from the Utah Department of Environmental Quality, Division of Drinking Water.

Protection for Water Quality and DWSPZs

The protection of water quality and stream areas within a State designated DWSPZ would continue to be managed by the Forest Service to State and Federal standards through adherence to standard water quality monitoring directed by the Clean Water Act, EPA, Utah Code R309-605-7/8, and the Utah Division of

Water Quality, the Safe Drinking Water Act (SDWA), Utah Code 19-4-101, and the Utah Safe Drinking Water Act. The Safe Drinking Water Act (SDWA) was originally passed by Congress in 1974 to protect public health by regulating the nation's public drinking water supply. The law was amended in 1986 and 1996 and requires many actions to protect drinking water and its sources: rivers, lakes, reservoirs, springs, and ground water wells (US EPA, Safe Drinking Water Act and Utah Safe Drinking Water Act).

Recommendation of stream segments would promote no change to the monitoring and management currently in place for water quality or DWSPZ across the alternatives presented in this section. This analysis serves only to identify the stream areas that have identified water quality impairments and are Drinking Water Source Protection Zones to show areas if recommended would need to be addressed in the long-term comprehensive river management plan for the segment.

Water Developments

Water is a limited and therefore very valuable resource in Utah. Utah is the second-driest state in the nation where there is only 13 inches average of precipitation annually. The precipitation varies from 5 inches in the arid desert areas to 60 inches in some of the high mountain regions. The mountain watershed regions, located largely within National Forest System lands collect large amounts of precipitation in the form of snow, which in turn supply the state's natural and manmade water storage systems. The flows from these upper watershed areas are the major source of water used for irrigation, municipal and industrial supplies, power production, recreational activities, fish and wildlife habitat, and other uses. The construction of dams, reservoirs, and water systems has been essential for capturing and delivering the state's water. Agricultural, municipal, and industrial water uses rely heavily on spring runoff from mountain snowpacks stored in reservoirs to meet summer water needs. The majority of the existing and potential water development projects identified in this study that deliver surface water for municipal and agricultural uses are located on the Ashley, Manti-La Sal and Uinta-Wasatch-Cache National Forests.

Eligible River Segment	DWSPZ Miles	Classification	Segment Found Suitable in Alternatives
Ashley Natio	nal Forest		
Ashley Gorge Creek	10	Wild	3
Black Canyon	10	Wild	3, 5
Cart Creek Proper	10	Scenic	5
Carter Creek	16	Scenic	5
East Fork Whiterocks River	4	Scenic	5, 6
Garfield Creek	13	Wild	5, 6
Lower Dry Fork Creek	7	Recreational	3
Lower Main Sheep Creek	4	Recreational	3, 5
Middle Main Sheep Creek	5	Recreational	3, 5
Middle Whiterocks River	9	Wild	6
Reader Creek	6	Scenic	3, 5, 6
South Fork Ashley Creek	15	Scenic	*
Upper Lake Fork River including Ottoson and East Basin Creeks	34	Wild	5
Upper Rock Creek	9	Wild	5
Fall Creek	6	Wild	5
Upper Uinta River including Gilbert Creek, Painter Draw, and Center Fork	40	Wild	3, 5, 6, 7

 Table 3.12.2. Segments that have drinking water source protection zones (DWSPZ) by alternative.

 This information is from the Utah Division of Drinking Water.

Eligible River Segment	DWSPZ Miles	Classification	Segment Found Suitable in Alternatives
Upper Whiterocks	4	Scenic	5, 6
Upper Yellowstone Creek	33	Wild	5, 6
West Fork Rock Creek including Fish Creek	25	Wild	5
West Fork Whiterocks River	11	Scenic	5, 6
Dixie	National Forest		1
North Fork Virgin River	1	Scenic	3, 5, 6, 7
Fishlak	e National Forest	-	
Corn Creek	1	Scenic	*
Manti-La	Sal National Forest	-	
Huntington Creek	19	Recreational	4, 6
Fish Creek and Gooseberry Creek	20	Scenic	4, 6
Left Fork of Huntington Creek	4	Scenic	4, 6
Uinta	National Forest		
Little Provo Deer Creek	3	Recreational	3, 6, 7
South Fork American Fork	1	Wild	5
North Fork Provo River	1	Wild	3, 6
Wasatch-C	ache National Forest		
Beaver Creek (Weber)	6	Recreational	6
Provo River	20	Recreational	3, 6
Little Cottonwood Creek	8	Recreational	3
Weber River	6	Scenic	*
Boundary Creek	2	Wild	6
Thompson Creek	2	Wild	*
Middle Fork Weber River	6	Wild	*

* Segment(s) only occur in Alternatives 1 and 2

Approximately 80% of the state's water is used for irrigation. As the state's population increases, however, municipal and industrial water use will increase and irrigation needs will decrease slightly. More than one-third of Utah's total public water is supplied from this snowmelt surface water. Over time, this percentage will probably increase as more water is diverted from surface courses and treated for municipal uses as communities continue to grow. Currently, groundwater supplies about one-tenth of the total used statewide for irrigation (Utah State Water Plan, Division of Water Resources).

This section will describe the existing and reasonably foreseeable water resource development projects located on stream segments being studied. A water development by definition includes: dams, diversions, and other modifications of the waterway (WSR Act 16b). The DEIS stated that the lists of existing and reasonably foreseeable water resources development used in this analysis is based on the best available information from the Division of Water Resources, State Water Plans, personal communication, scoping comment letters, and is subject to change during this process. Comments on the DEIS provided more detailed information regarding the locations of projects, withdrawn lands, and the development of feasibility studies. These changes resulted in additions to or omissions of water development projects that are currently being analyzed. Following receipt of new information from the DEIS comments, the Forest Service determined that many of the water development projects were not reasonably foreseeable.

Existing Water Developments

There are 50 stream segments that have existing water developments downstream, upstream, or on the

segment. There are 540 miles of river with existing water resource developments of the 840 miles being studied. These segments were determined to be free-flowing and have at least one ORV with the current operation and management of these water resource projects. These existing water development projects are located on all of the five National Forests in Utah. Table 3.12.3 lists the segments with existing water developments by Forest and the location of those developments on the segments. The water developments are described as on the segment (S), upstream of the segment (U), downstream (D), or a combination of where there are multiple projects in the drainage basin.

The developments on the segment and upstream are water developments that may divert water away, import water to, or control the release of flow through the segment. The water developments that are downstream include dams and reservoirs that the segment may flow into, or may be located much further downstream, where water flowing through the segment is stored below. The reality of how each water development described in this section affects the stream segment is unique and is specific to the location, the stream, the flow, and the time of year, and the operation of the water development. Therefore this discussion is general in that it shows the stream segments and the general location of the water developments within the drainage.

Some of the river segments studied and found suitable have existing water development projects that exist above or below the segment. The segments that have maintenance access will continue to have that access and any new access will need to be requested, and guided and addressed in the Comprehensive River Management Plan. Emergency projects will need to be addressed on a case-by-case basis with the administering forest. A finding of suitability on a segment is based on existing conditions and will not remove exiting authorized operation and maintenance access to water developments.

The river management plans developed after designation will recognize the current uses and authorizations while protecting the Outstanding Remarkable Values and free flow of the river.

Table 3.12.3 Existing Water Developments on or near wild and scenic river segments (the locations of the water developments are indicated by a D, S, or U, signifying that the development is either downstream (D) of the segment, on (S) the segment, or upstream (U) of the segment).

Eligible Segment	Miles	Existing Water Developments	Location of Water Dev.	Suitable in Alt.	Miles by Alt. 3	Miles by Alt. 4	Miles by Alt. 5	Miles by Alt. 6	Miles by Alt. 7
Ashley National Forest									
Ashley Gorge Creek	10	Reservoirs on Ashley and Goose Lakes are in the upper watershed upstream of the segment, a cross-drainage diversion from Oaks Park Reservoir flows into the eligible segment, BOR, CUP-Vernal and Jensen Units are downstream of segment.	U, D	3	10	0	0	0	0
Black Canyon	10	BOR, CUP - Vernal and Jensen Units are downstream of segment.	D	3	10	0	10	0	0
Carter Creek	16	Water developments upstream affect flows, BOR withdrawals for Flaming Gorge at end of segment.	U, D	5	0	0	16	0	0
East Fork Whiterocks River	4	Dams on headwaters lakes that store irrigation water (UWCD).	U	5, 6	0	0	4	4	0
Fall Creek	6	BOR withdrawal below segment for Upper Stillwater Reservoir.	D	5	0	0	6	0	0
Garfield Creek	17	BOR, CUP- Bonneville Unit, High Lake Stabilization.	U	5, 6	0	0	17	17	0
Green River	13	Colorado River Storage Project - Flaming Gorge, BOR withdrawals along segment.	U	3, 5, 6, 7	13	0	13	13	13
Lower Dry Fork Creek	7	BOR, CUP - Vernal and Jensen Units.	D	3	7	0	0	0	0
Lower Main Sheep Creek	4	Two small diversions upstream of segment. Main Fork Sheep Creek is completely diverted into Long Park Reservoir via Sheep Creek Canal.	U	3, 5	4	0	4	0	0
Middle Main Sheep Creek	5	Existing diversions in the upstream watershed (out of the eligible segment) include the Lodgepole canal, which diverts water from the North and Middle Forks of Sheep Creek into Lodgepole canyon. This diversion is not always used or active (ANF). The Main Fork of Sheep Creek is completely diverted into Long Park Reservoir via the Sheep Creek canal (Sheep Creek Irrigation Co.).	U	3, 5	5	0	5	0	0
Middle Whiterocks River	9	Chepeta and Whiterocks Dams upstream of segment (UWCD).	U	6	0	0	0	9	0
Oweep Creek	20	BOR, Moon Lake Project.	D	5	0	0	20	0	0
Shale Creek and Tributaries	10	Fox and Crescent Lakes provide water	U	5, 6	0	0	10	10	0

Eligible Segment	Miles	Existing Water Developments	Location of Water Dev.	Suitable in Alt.	Miles by Alt. 3	Miles by Alt. 4	Miles by Alt. 5	Miles by Alt. 6	Miles by Alt. 7
		storage and controlled releases (Dry Gulch Irrig. Co.).							
South Fork Ashley Creek	15	BOR, CUP - Vernal and Jensen Units.	D	None	0	0	0	0	0
Upper Lake Fork River, including Ottoson and East Basin Creeks	35	BOR, Moon Lake Project.	U, D	5	0	0	35	0	0
Upper Rock Creek	21	BOR withdrawal below segment for Upper Stillwater Reservoir.	D	5	0	0	21	0	0
Upper Uinta River, including Gilbert Creek, Center Fork and Painter Draw	40	CUWCD projects on upstream tributaries.	U	3, 5, 6, 7	40	0	40	40	40
Upper Whiterocks River	4	Whiterocks Dam upstream of segment (UWCD).	U	5, 6	0	0	4	4	0
Upper Yellowstone Creek, including Milk Creek	33	BOR, CUP- Bonneville Unit.	D	5, 6	0	0	33	33	0
West Fork Whiterocks River	11	Diversion for irrigation (UWCD).	U, S	5, 6	0	0	11	11	0
Total Miles	290			Total Miles	89	0	249	141	53
Dixie National Forest									
East Fork Boulder Creek	3	Hydroelectric Project downstream of segment, pending new FERC license No.2219, Scoping comments from Garkane Energy Cooperative.	D	5	0	0	3	0	0
Total Miles	3			Total Miles	0	0	3	0	0
Fishlake National Forest									
Manning Creek	7	Manning Meadow Reservoir upstream of segment, operated by Division of Wildlife Resources for fish.	U	5, 6	0	0	7	7	0
Total Miles	7			Total Miles	0	0	7	7	0
Manti-La Sal National Forest									
Chippean and Allen Canyons	Two diversions, located approximately four					0	0	0	0
Fish Creek and Gooseberry Creek	21	BOR, Sanpete Project.	U	4, 6	0	21	0	21	0
Hammond Canyon	10	The White Mesa Ute Tribe diverts water for agricultural and culinary purposes from the stream on Tribal Land.	S	3, 6	10	0	0	10	0
Huntington Creek	19	BOR, Emery Project, Electric Lake (U),	D, U	4, 6	0	19	0	19	0

Eligible Segment	Miles	Existing Water Developments	Location of Water Dev.	Suitable in Alt.	Miles by Alt. 3	Miles by Alt. 4	Miles by Alt. 5	Miles by Alt. 6	Miles by Alt. 7
		Huntington Power Plant (D), five private reservoirs impound water at the head of this drainage. Through a series of canals and diversions, water from the top of this drainage can be diverted to Carbon, Emery, or Sanpete Counties. Huntington Cleveland Irrigation Company has multiple diversions.							
Lower Left Fork of Huntington Creek	5	Emery Project.	D	4, 6	0	5	0	5	0
Mill Creek Gorge	3	Diversions upstream of segment.	U	5	0	0	3	0	0
Miners Basin (Placer Creek)	2	Earthen impoundment on segment.	S	None	0	0	0	0	0
Roc Creek	9	Diversions upstream of segment.	U	3, 5	9	0	9	0	0
Total Miles						45	12	55	0
Uinta Portion of the Uinta- Wasatch-Cache National Forest									
Fifth Water Creek	8	CUWCD, CUP Syar Tunnel maintenance, DOI Withdrawal.	ADJ	3	8	0	0	0	0
Little Provo Deer Creek	3	BOR, Provo River CUP- Bonneville Unit.	D	3, 7	3	0	0	3	1
North Fork, Provo River	1	BOR, Provo River CUP- Bonneville Unit, Spring Development (North Fork Special Service District).	U, D	3, 6	1	0	0	1	0
Total Miles	12			Total Miles	12	0	0	4	1
Wasatch-Cache Portion of the Uinta-Wasatch-Cache National Forest									
Beaver Creek: Source to Forest Boundary	6	BOR, Provo River and Weber River Projects, water is diverted from the Provo Basin into Beaver Creek for storage in Echo Reservoir (Weber Basin).	S	6	0	0	0	6	0
Blacks Fork: Confluence of West Fork and East Fork to Meeks Cabin Reservoir	acks Fork: Confluence of est Fork and East Fork to 3 BOR, Lyman Project.		D	None	0	0	0	0	0
East Fork Blacks Fork: Headwaters to confluence with Little East Fork	10	BOR, Lyman Project.	D	5	0	0	10	0	0
East Fork Smiths Fork: Red Castle Lake to Trailhead	12	BOR, Lyman Project downstream. BOR, Weber Basin Project Causey	D	3, 5	12	0	12	0	0
Left Fork South Fork Ogden River: Frost Canyon/Bear	D	5	0	0	5	0	0		

Eligible Segment	Miles	Existing Water Developments	Location of Water Dev.	Suitable in Alt.	Miles by Alt. 3	Miles by Alt. 4	Miles by Alt. 5	Miles by Alt. 6	Miles by Alt. 7
Canyon Confluence to Causey									
Little Bear Creek: Little Bear Spring to Mouth	1	One small diversion for USU Forestry camp.	S	3, 6	1	0	0	1	0
Little Cottonwood Creek: Source to Murray City Diversion	8	Salt Lake City, Department of Public Utilities, Metropolitan Water District, and Sandy City operate upstream storage reservoirs include Cecret, White Pine, and Red Pine Lake, diversions on segment for ski resorts, Murray Diversion downstream of segment.	U, S, D	3	8	0	0	0	0
Little East Fork: Source to Mouth	9	BOR, Lyman Project.	D	3, 5	9	0	9	0	0
Logan River: Confluence with Beaver Creek to Bridge at Guinavah-Malibu Campground	19	Small diversions on segment, Dam 1, 2, 3 downstream.	D	3, 6	19	0	0	19	0
Main Fork Weber River: Source to Forest Boundary	6	BOR, Provo River, Weber basin, Weber River Projects 4 small reservoirs with dams. Insignificant effect on stream flows.	DS	None	0	0	0	0	0
Middle Fork Beaver Creek: Beaver Lake to Confluence with East Fork Beaver Creek	11	One small diversion downstream of segment.	D	3, 5, 6	11	0	11	11	0
Middle Fork Weber River: Source to Forest Boundary	6	BOR, Provo River, Weber basin, Weber River Projects.	D	5	0	0	6	0	0
Provo River: Trial Lake to U35 Bridge	20	Provo River CUP- Bonneville Unit -Dams above segment.	U, S	3, 6	20	0	0	20	0
Red Butte Creek: Source to Red Butte Reservoir	3	CUWCD, Red Butte Reservoir downstream of segment.	D	None	0	0	0	0	0
Thompson Creek: Source to Hoop Lake Diversion	5	Hoop Lake Reservoir, Diversion below segment.	D	5	0	0	5	0	0
West Fork Beaver Creek: Source to Forest Boundary	10	Irrigation diversions below Forest boundary.	D	3, 5, 6	10	0	10	10	0
Willard Creek: Source to Forest Boundary	4	Diversions downstream of segment.	D	3, 5	4	0	4	0	0
Total Miles	138			Total Miles	94	0	72	67	0
Forests Total Miles	540			Forests Total Miles	214	45	345	276	54

Table 3.12.3 shows that the Ashley National Forest has 20 segments with approximately 290 miles of stream that are related to existing water developments. There are approximately 147 miles of stream that have water developments downstream of the segment. There are approximately 42 miles of stream that have existing water developments on the segment. There are approximately 85 miles of stream that only have existing water developments upstream of the segment. There are approximately 26 miles of stream that only have existing water developments upstream and downstream of the segment.

Table 3.12.3 shows that the Dixie National Forest has one segment with approximately 3 miles of stream have existing water developments downstream from the segment. This project is a hydroelectric project and is not on the segment, but has a new application in to FERC for license renewal.

Table 3.12.3 shows that the Fishlake National Forest has one segment with approximately 7 miles of stream have existing water developments upstream of the segment. There is a dam and reservoir upstream that is administered by the Division of Wildlife for fisheries.

Table 3.12.3 shows that the Manti-La Sal National Forest has eight segments with approximately 90 miles of stream that are related to existing water developments. There are approximately 26 miles of stream that only have existing water developments downstream of the segment. There are approximately 19 miles of stream with existing water developments downstream and upstream of the segment. There are approximately 33 miles of stream with existing water developments on the segment. There are approximately 12 miles of stream with existing water developments upstream of the segment.

Table 3.12.3 shows that the Uinta National Forest has 3 segments with approximately 12 miles of stream that are related to existing water developments. There are 8 miles of stream that has an existing water development adjacent to segment (When Syar Tunnel is maintained water is diverted into Fifth Water for short periods of time). There are 4 miles of stream with an existing water development downstream of the segment.

Table 3.12.3 shows that the Wasatch-Cache National Forest has 17 segments with approximately 138 miles of stream that are related to existing water developments. There are approximately 97 miles of stream that have existing water developments downstream of the segment. There are 6 miles of stream that have existing water developments on the segment (low dams at headwaters lakes) and downstream of segment. There are approximately 6 miles of stream that have existing water developments on the segment (low dams at headwaters lakes) and downstream of segment (one diversion, one import). There are approximately 20 miles of stream that has an existing water developments on the segment (water is exported from the Duchesne River and imported into the Provo River), and (CUP dams and reservoirs) upstream of the segment. There are approximately 8 miles of stream that have existing water developments on the segment (water is added to flow from Wasatch Drain Tunnel and diverted for use at ski areas), and (dams reservoirs) upstream of the segment.

Reasonably Foreseeable Future Water Developments

This discussion of potential water developments is related to those reasonably foreseeable future projects which are those Federal or Non-Federal projects not yet undertaken that are based on information presented to the Wild and Scenic Rivers Interdisciplinary Team which includes: completed and approved plans, project documents that are in the final stages of the NEPA process (e.g., final or draft environmental impact statement or an environmental assessment), or projects that are documented as ready to implement. Where no scoping or DEIS comments were received during the comment periods by the Wild and Scenic Rivers Interdisciplinary Team related to specific water development projects the decision makers concluded that projects were not reasonably foreseeable. Table 3.12.4 provides information considered and rationale for determining if potential water developments discussed in scoping and DEIS comments are reasonably foreseeable future water developments. Table 3.12.5 provides a list of reasonably foreseeable water development projects that are analyzed in the FEIS.

The location of water projects were located from references in the individual stream segment's Appendix A – Suitability Evaluation Reports, scoping letters, topographic maps, limited withdrawal data from the Bureau of Reclamation, the Narrows Project EIS, withdrawal reports from the Central Utah Water Conservancy District, the Wyoming State Water Plan, the Colorado State Water Plan, the Utah State Water Plans for each basin, and personal communication with water user groups. See Table 3.12.3 in the Existing Water Developments section for existing water developments and Table 3.12.4 in the Potential Water Developments section which lists the potential water developments and locations upstream, downstream, or within the segment.

Water development projects by definition include: dams, diversions, and other modifications of the waterway (WSR Act 16b). These potential water development projects are located on the Ashley, Manti-La Sal, and Wasatch-Cache National Forests. The Dixie, Fishlake, and Uinta National Forests do not have any potential water developments planned on Wild and Scenic River segments. Of the 86 segments, three have some type of reasonably foreseeable water developments downstream, upstream, or on the segment. There are approximately 45 miles of river affected by reasonably foreseeable water resource developments of the 840 miles being studied.

Table 3.12.4 lists the segments with existing and potential water developments by Forest and the location of those developments on the segments. It also includes a description of whether the water development is reasonably foreseeable. The water developments are described as on the segment (S), upstream of the segment (U), downstream (D), or a combination of where there are multiple projects in the drainage basin. The developments are water developments that may divert water away, import water to, or control the release of flow through the segment. The water developments that are downstream include dams and reservoirs that the segment may flow into, or may be located much further downstream, where water flowing through the segment is stored below. The reality of how each water development described in this section affects the stream segment is unique and is specific to the location, the stream, the flow, and the time of year, and the operation of the water development. Therefore this discussion is general in that it shows the stream segments and the general location of the water developments within the drainage. To summarize the existing and potential water developments related to Wild and Scenic stream segments on the five National Forests in Utah: the Ashley National Forest has the most existing and potential water development sites of all of the Forests, the Wasatch-Cache is second, followed by the Manti-La Sal National Forest. However, the Manti-La Sal has the most reasonably foreseeable water developments. The Dixie, Fishlake and Uinta National Forests do not have any potential water developments only existing ones.

Withdrawn Lands and Potential Water Developments

The term "withdrawal" means withholding an area of Federal land from settlement, sale, location, or entry, under some or all of the general land laws, for the purpose of limiting activities under those laws in order to maintain other public values in the area or reserving the area for a particular public purpose or program; or transferring jurisdiction over an area of Federal land, other than "property" governed by the Federal Property and Administrative Services Act, as amended (40 U.S.C. 472) from one department, bureau or agency to another department, bureau or agency (http://www.blm.gov/flpma/FLPMA.pdf).

The Bureau of Reclamation's general authority to withdraw lands comes from Section 3 of the Reclamation Act of 1902:

The Secretary of the Interior shall, before giving the public notice provided for in Section 4 of this act, withdraw from public entry the lands required for any irrigation works contemplated under the provisions of this act...

Over the years, this authority has been clarified a number of times as noted in the Bureau of

Reclamation's Blue Books which contain and explain all of the laws pertaining to Reclamation activities and related administrative decisions, court decisions, and the like. A 1909 decision states:

The discretion of the Secretary of the Interior in making first-form withdrawals of lands cannot be questioned, and no application to enter can be allowed on the ground that the land is not needed (Ernest Woodcock, 38 L.D. 349,; see BOR Blue Book, Vol. 1, p. 38 Note 2.)

Particular guidance regarding National Forests is as follows:

Reclamation withdrawals within the national forests are dominant, but until needed by the Reclamation Service, the lands will remain for administrative and protection purposes under control and direction of the Forest Service (Departmental Decision, February 27, 1909; see BOR Blue Book Vol. 1, p. 46, Note 33).

There are 23 segments that have been identified to have existing Bureau of Reclamation projects which are mostly upstream or downstream of the segments, however there are some in the Provo River drainage that are on the segment. There is one project with a Department of Interior withdrawal for a Central Utah Project, there are existing withdrawals for all of these existing water projects, however the extent and intent of these withdrawn project areas is not known. There is one instance of withdrawn lands associated with the proposed Narrows Project on the Manti-La Sal National Forest. These withdrawals are cited in Table 3.12.3 for the existing project withdrawals and Table 3.12.4 for the potential projects with withdrawn lands.

Table 3.12.4. Description of segments with existing and potential water developments (the locations of the water developments are indicated by a D, S, or U, signifying that the development is either downstream (D) of the segment, on (S) the segment, or upstream (U) of the segment).

WSR Stream Segments	Miles	Suitable in Alt.	Withdrawn Lands on segment	Existing or Potential Water Dev.	Water Development Name	Location of Water Dev.	Administering Agency and Water Users	Scoping Comment Letter # / DEIS Comment Letter #	Information from Scoping / DEIS Comments	Reasonably Foreseeable Water Development
Ashley National Forest Ashley Gorge Creek	10	3	No	Existing	Reservoirs on Ashley and Goose Lakes are in the upper watershed upstream of the segment, a cross- drainage diversion from Oaks Park Reservoir flows into the eligible segment, BOR, CUP-Vernal and Jensen Units are	U, D	Bureau of Reclamation, UWCD	Scoping: BOR Letter #224, Table 1., Uintah Water Conservancy District #71 DEIS: UWCD UTD 120	Scoping: Letter #224 listed segment, but did not provide any detailed information about the WSR segment, Letter #71 describes the water used by segments in Uintah County and all the reasons they think that these WSR segments are not suitable, no site specific information regarding operation of locations. DEIS: UWCD UTD 120, qualitative description of segments from local knowledge.	Existing development. There are no proposed projects related to this segment.
Black Canyon	10	3, 5	No	Existing	downstream of segment. Central Utah Project - Vernal and Jensen Units	D	Bureau of Reclamation, UWCD	Scoping: BOR Letter #224, Table 1., Uintah Water Conservancy District #71 DEIS: UWCD UTD120	Scoping: Letter #224 listed segment, but did not provide any detailed information about the WSR segment, Letter #71 describes the water used by segments in Uintah County and all the reasons they think that these WSR segments are not suitable, no site specific information regarding operation of locations. DEIS: UWCD UTD 120, qualitative description of segments from local knowledge.	Existing development. There are no proposed projects related to this segment.
Cart Creek	10	5	Yes, at inflow to Flaming Gorge Reservoir	Existing	Colorado River Compact- BOR withdrawals for Flaming Gorge at end of segment	D	Sweetwater County Conservation District	Scoping: SCCD 165 DEIS: SCCD UTD342, Wyoming Collective Governments (Sweetwater, Lincoln, and Uinta Counties, and the Sweetwater County, Lincoln County, and Uinta County Conservation Districts) UTD232	Scoping: SCCD 165, this segment is in or flows into Sweetwater County Wyoming and decisions made in this study may directly affect the SCCD's management of the stream. SCCD wants to be a cooperating agency in this study. The Colorado River System, including the Green River and tributaries; waters are fully committed to downstream users. The State of Colorado and conservancy districts are developing storage on the Yampa and the Green rivers to meet Colorado's water needs and ensure Colorado River Compact water rights. These planned projects and existing water rights may directly affect flows of water in Utah on the Green River. DEIS: SCCD UTD 342, SCCD is appealing the WSR Teams rejection of MOU for cooperating status based on their water management issues of a trans-State water compact qualify SCCD and Wyoming as cooperators, and also because the WSRA protection may affect future Wyoming water projects. Wyoming Collective Governments UTD232, state that the Forest Services administrative recommendations for WSRA designation will directly affect the interests of the Wyoming Local Governments including adversely affecting existing and potential water developments and water rights, and is in conflict with the Counties' land use plans. The WSR Team has signed MOUs with these individual agencies as of July 2008.	Existing development. There are no proposed projects related to this segment.
Carter Creek	16	5	Yes, at inflow to Flaming Gorge Reservoir	Existing	Colorado River Compact- water developments upstream affect flows, BOR withdrawals for Flaming Gorge at end of segment	U, D	Sweetwater County Conservation District	Scoping: SCCD 165 DEIS: SCCD UTD342, Wyoming Collective Governments (Sweetwater, Lincoln, and Uinta Counties, and Sweetwater, Lincoln, and Uinta County Conservation Districts) UTD232	 Scoping: SCCD 165, this segment is in or flows into Sweetwater County Wyoming and decisions made in this study may directly affect the SCCD's management of the stream. SCCD wants to be a cooperating agency in this study. The Colorado River System, including the Green River and tributaries; waters are fully committed to downstream users. The State of Colorado and conservancy districts are developing storage on the Yampa and the Green rivers to meet Colorado's water needs and ensure Colorado River Compact water rights. These planned projects and existing water rights may directly affect flows of water in Utah on the Green River. DEIS: SCCD UTD 342, SCCD is appealing the WSR Teams rejection of MOU for cooperating status based on their water management issues of a trans-State water compact qualify SCCD and Wyoming water projects. Wyoming Collective Governments UTD232, state that the Forest Services administrative recommendations for WSRA designation will directly affect the interests of the Wyoming Local Governments including adversely affecting existing and potential water developments and water rights, and is in conflict with the Counties' land use plans. The WSR Team has signed MOUs with these individual agencies as of July 2008. 	Existing development. There are no proposed projects related to this segment.
East Fork Whiterocks	4	5, 6	No	Existing	Uintah Water Conservancy District, Ouray Park	U	Uintah Water Conservancy	Scoping: UWCD 71, OPIC 157, Duchesne	Scoping: UWCD states that the Ouray Park Irrigation Co. releases water from the lake for downstream irrigation needs. The water from these two lakes is released	Existing development. There are no specific plans or proposals

WSR Stream Segments	Miles	Suitable in Alt.	Withdrawn Lands on segment	Existing or Potential Water Dev.	Water Development Name	Location of Water Dev.	Administering Agency and Water Users	Scoping Comment Letter # / DEIS Comment Letter #	Information from Scoping / DEIS Comments	Reasonably Foreseeable Water Development
					Irrigation CoDams on headwaters lakes that store irrigation water		District	County #19,#124 DEIS: UWCD UTD 120	during the irrigation season and delivered to either Pelican Lake via Cottonwood Reservoir or to Brough Reservoir via the Whiterocks-Ouray Valley Canal. OPIC 157 states that they release water for irrigation downstream and are concerned that designation will impact their water rights since they regulate flows (dry during parts of the year). SERS states that entire Whiterocks system is proposed to be developed downstream in the UBRP. DC 319, #124, opposes designations outside Wilderness areas due to impact on long-term water development. DEIS: UWCD UTD 120, qualitative description of segments from local knowledge	developed for the Whiterocks drainage, there has been a study completed, Conceptual Analysis of Uinta and Green River Water Development Projects Technical Memorandum 1-5, prepared by Franson and CH2MHill Study, (however a BOR and DOI withdrawals occur on the segment, and the reservoirs upstream at the headwaters of the segment are also part of the Uinta Basin Replacement project with the High Lake Stabilization project (in progress).
Green River	13	3, 5, 6, 7	Yes, entire length	Existing	Colorado River Storage - Flaming Gorge Dam and Reservoir upstream of segment, BOR withdrawals along entire segment	U	BOR, Sweetwater County Conservation District	Scoping: BOR Letter #224, Table 1., SCCD 165 DEIS: Sweetwater County Conservation District UTD342, DOI UTD96, Wyoming Local Governments UTD 232	Scoping: Letter #224 listed segment, but did not provide any detailed information about the WSR segment, SCCD 165, this segment is in or flows into Sweetwater County Wyoming and decisions made in this study directly affects the SCCD's management of the stream. SCCD wants to be a cooperating agency in this study. The Colorado River System, including the Green River and tributaries; waters are fully committed to downstream users. The State of Colorado and conservancy districts are developing storage on the Yampa and the Green rivers to meet Colorado's water needs and ensure Colorado River Compact water rights. These planned projects and existing water rights may directly affect flows of water in Utah on the Green River. DEIS: SWCCD Letter UTD342 is concerned about the segments related to Green River and Bear River and possible impacts that it will have on downstream users. Wyoming does not use all of its water allocated in the compact to develop water rights using storage and diversion facilities. There are proposals to sell the Wyoming water in the Green River Basin, which would also include construction of storage and diversion facilities (no specific info regarding proposals or locations of these projects). Projects identified in the Bear River and Green River Water Plans are identified in DEIS Table 3.12.4. Letter did not state which projects they were concerned about. DOI UTD96, discusses how the Flaming Gorge Dam is operated. Wyoming Collective Governments UTD232, state that the Forest Service's administrative recommendations for WSRA designation will directly affect the interests of the Wyoming Local Governments including adversely affecting existing and potential water developments and water rights, and is in conflict with the Counties' land use plans.	Existing development. SCCD states that there are proposals to sell the Wyoming water in the Green River Basin, which would also involve construction of storage and diversion facilities. There was no evidence provided to support the construction and storage diversion facilities as a reasonably foreseeable water development.
Lower Dry Fork	7	3	No	Potential	East Cottonwood-this reservoir would be located on Dry Fork Creek at the south end of Brownie Canyon, Blanchett Park- this reservoir site is located 5 miles upstream of the segment, topography limits development of this site	U	Utah Division of Water Resources	Scoping: State of Utah, 74 and 158 DEIS: State of Utah, UTD200	Scoping: Utah's proposed reservoirs in conflict with WSR designation of NFS lands, no documentation was provided supporting any of these projects (only references to Div. Water Resources files). DEIS: Provided the same information as scoping, no evidence that any of these projects are reasonably foreseeable.	There was no evidence provided to support any proposed project as reasonably foreseeable.
Lower Dry Fork	7	3	No	Existing	Central Utah Project - Vernal and Jensen Units, projects are downstream of segment	D	Bureau of Reclamation, UWCD	Scoping: BOR Letter #224, Table 1. DEIS: UWCD UTD 120	Scoping: Letter #224 listed segment, but did not provide any detailed information about the WSR segment. DEIS: UWCD UTD 120, qualitative description of segments from local knowledge, UWCD states that the FS found this segment eligible while the BLM did not find the stream on its land eligible.	Existing development.
Lower Main Sheep Creek	4	3, 5	Yes, at inflow to Flaming Gorge Reservoir	Existing	Colorado River Compact- two small diversions upstream of segment, Main Fork Sheep creek is diverted into Long Park reservoir via Sheep Creek Canal	U	Sweetwater County Conservation District	Scoping: SCCD 165 DEIS: SCCD UTD342, Wyoming Collective Governments (Sweetwater, Lincoln, and Uinta Counties, and Sweetwater, Lincoln, and Uinta County Conservation	Scoping: SCCD 165, this segment is in or flows into Sweetwater County Wyoming and decisions made in this study directly affect the SCCD's management of the stream. SCCD wants to be a cooperating agency in this study. The Colorado River System, including the Green River and tributaries; waters are fully committed to downstream users. The State of Colorado and conservancy districts are developing storage on the Yampa and the Green rivers to meet Colorado's water needs and ensure Colorado River Compact water rights. These planned projects and existing water rights may directly affect flows of water in Utah on the Green River. DEIS: SWCCD Letter UTD342 is concerned about the segments related to Green	There was no evidence provided to support any proposed project as reasonably foreseeable.

WSR Stream Segments	Miles	Suitable in Alt.	Withdrawn Lands on segment	Existing or Potential Water Dev.	Water Development Name	Location of Water Dev.	Administering Agency and Water Users	Scoping Comment Letter # / DEIS Comment Letter #	Information from Scoping / DEIS Comments	Reasonably Foreseeable Water Development
								Districts) UTD232	River and Bear River and possible impacts that it will have on downstream users. Wyoming Collective Governments UTD232, state that the Forest Services administrative recommendations for WSRA designation will directly affect the interests of the Wyoming Local Governments including adversely affecting existing and potential water developments and water rights, and is in conflict with the Counties' land use plans. The WSR Team has signed MOUs with these individual agencies as of July 2008.	
Middle Main Sheep Creek	5	3, 5	Yes, at inflow to Flaming Gorge Reservoir	Potential	Hickerson Park, T02N R18E Section 19, Heights of 60 ft and 96 ft, with capacities of 4,000 ac-ft and 8,997 ac-ft respectively. Dam would be on Sheep Creek 6 miles above proposed W&S section. This proposed reservoir is located west of existing Long Park Reservoir and was investigated at the same time. The Long Park site was chosen over this site due to its larger capacity of 14,300 ac-ft. This reservoir could be useful if leaks reappear in Long Park Reservoir.	U	Utah Division of Water Resources	Scoping: State of Utah, 74 and 158 DEIS: Wyoming Local Governments UTD 232 (Sweetwater, Lincoln, and Uinta Counties, and Sweetwater, Lincoln, and Uinta County Conservation Districts), State of Utah, UTD200	Scoping: Utah's proposed reservoirs in conflict with WSR designation of NFS lands, no documentation was provided supporting any of these projects (only references to Div. Water Resources files). DEIS: Wyoming Collective Governments UTD232, state that the Forest Services administrative recommendations for WSRA designation will directly affect the interests of the Wyoming Local Governments including adversely affecting existing and potential water developments and water rights, and is in conflict with the Counties' land use plans. The WSR Team has signed MOUs with these individual agencies as of July 2008. State of Utah UTD 200, provided the same information as scoping.	There was no evidence provided to support any proposed project as reasonably foreseeable.
Middle Main Sheep Creek	5	3, 5	Yes, at inflow to Flaming Gorge Reservoir	Existing	Colorado River Compact- segment flows into Flaming Gorge Reservoir. Existing diversions in the upstream watershed (upstream of the segment) include the Lodgepole Canal, which diverts water from the North and Middle Forks Sheep Creek into Lodgepole Canyon. This diversion is not always active (ANF). The Main Fork of Sheep Creek is completely diverted into Long Park Reservoir via Sheep Creek Irrigation Co.).	U	Sweetwater County Conservation District	Scoping: SCCD 165 DEIS: SCCD UTD342	Scoping: SCCD 165, this segment is in or flows into Sweetwater County Wyoming and decisions made in this study directly affect the SCCD's management of the stream. SCCD wants to be a cooperating agency in this study. The Colorado River System, including the Green River and tributaries; waters are fully committed to downstream users. The State of Colorado and conservancy districts are developing storage on the Yampa and the Green rivers to meet Colorado's water needs and ensure Colorado River Compact water rights. These planned projects and existing water rights directly affect flows of water in Utah on the Green River. DEIS: SCCD UTD 342, SCCD is appealing the WSR Teams rejection of MOU for cooperating status. This letter outlines their argument for wanting the MOU based on their water management issues of a trans-State water compact qualify SCCD and Wyoming as cooperators, and also because the WSRA protection may affect future Wyoming water projects.	Existing development. There are no proposed projects related to this segment.
Middle Whiterocks	9	6	No	Existing	Co.j. Chepeta and Whiterocks Dams upstream of segment (UWCD)	U	Uintah Water Conservancy District	Scoping: UWCD 71, OPIC 157 DEIS: UWCD UTD 120	Scoping: UWCD manages flow from Chepeta Reservoir through segment for downstream users. OPIC 157, OPIC delivers water from two reservoirs through this segment for OPIC and from Chepeta Lake for White Rocks Irrigation Co., flows in these segments are regulated. The water from these two lakes is released during the irrigation season and delivered to either Pelican Lake via Cottonwood Reservoir or to Brough Reservoir via the Whiterocks-Ouray Valley Canal. DEIS: UWCD UTD 120, qualitative description of segments from local knowledge	Existing Development. There are no specific plans or proposals developed for the Whiterocks drainage, there has been a study completed, Conceptual Analysis of Uinta and Green River Water Development Projects Technical Memorandum 1-5, prepared by Franson and CH2MHill Study, (however BOR and DOI withdrawals occur on the segment, and the reservoirs upstream at the headwaters of the segment are also part of the Uinta Basin Replacement project with the High Lake Stabilization project (in progress).
Middle Whiterocks	9	6	No	Potential	UBRP-Chepeta Reservoir and Cliff Lake Reservoir, proposed Whiterocks	D	Uintah Water Conservancy District, Utah	Scoping: Duchesne County #19, #124, State of Utah, 74 and	Scoping: DC #19, #124, opposes designations outside Wilderness areas due to impact on long-term water development. SERS states that entire Whiterocks system is proposed to be developed downstream in the UBRP. Utah's proposed	There are no specific plans or proposals developed for the Whiterocks drainage, there has

WSR Stream Segments	Miles	Suitable in Alt.	Withdrawn Lands on segment	Existing or Potential Water Dev.	Water Development Name	Location of Water Dev.	Administering Agency and Water Users	Scoping Comment Letter # / DEIS Comment Letter #	Information from Scoping / DEIS Comments	Reasonably Foreseeable Water Development
					Reservoir (swiger alignment-Utah), proposed Whiterocks Reservoir (Utah). A recommended reservoir is mentioned in the Utah State water Plan for the Uintah Basin (1999), but is near the town of Whiterocks, several miles downstream of the eligible segment		Division of Water Resources	158 DEIS: UWCD UTD 120, Utah UTD 200	reservoirs in conflict with WSR designation of NFS lands, no documentation was provided supporting any of these projects (only references to Div. Water Resources files). DEIS: UWCD UTD 120, qualitative description of segments from local knowledge.	been a study completed, Conceptual Analysis of Uinta and Green River Water Development Projects Technical Memorandum 1-5, prepared by Franson and CH2MHill Study, (however a BOR and DOI withdrawals occur on the segment, and the reservoirs upstream at the headwaters of the segment are also part of the Uinta Basin Replacement project with the High Lake Stabilization project (ir progress).
Pipe Creek	6	5	Yes, at inflow to Flaming Gorge Reservoir	Existing	Colorado River Compact- segment flows into Flaming Gorge Reservoir.	D	Sweetwater County Conservation District	Scoping: SCCD 165 DEIS: SCCD UTD342, Wyoming Collective Governments (Sweetwater, Lincoln, and Uinta Counties, and Sweetwater, Lincoln, and Uinta County Conservation Districts) UTD232	 Scoping: SCCD 165, this segment is in or flows into Sweetwater County Wyoming and decisions made in this study directly affect the SCCD's management of the stream. SCCD wants to be a cooperating agency in this study. The Colorado River System, including the Green River and tributaries; waters are fully committed to downstream users. The State of Colorado and conservancy districts are developing storage on the Yampa and the Green rivers to meet Colorado's water needs and ensure Colorado River Compact water rights. These planned projects and existing water rights may directly affect flows of water in Utah on the Green River. DEIS: SCCD UTD 342, SCCD is appealing the WSR Teams rejection of MOU for cooperating status based on their water management issues of a trans-State water compact qualify SCCD and Wyoming water projects. Wyoming Collective Governments UTD232, state that the Forest Services administrative recommendations for WSRA designation will directly affect the interests of the Wyoming Local Governments including adversely affecting existing and potential water developments and water rights, and is in conflict with the Counties' land use plans. The WSR Team has signed MOUs with these individual agencies as of July 2008. 	Existing Development. There was no evidence provided to support any proposed project as reasonably foreseeable.
Reader Creek	6	3, 5, 6	No	Existing	UBRP (Whiterocks system)-Reader Lake reservoir	U	Uintah Water Conservancy District	Scoping: UWCD 71, DCWCD 55 DEIS: UWCD UTD 120	Scoping: UWCD 71, manages flow from Reader Lakes down through segment for downstream users, SERS stated that the entire Whiterocks drainage was identified in the UBRP (Whiterocks system). DEIS: UWCD UTD 120, qualitative description of segments from local knowledge.	Existing development. There are no proposed projects related to this segment.
Shale Creek and Tributaries	10	5, 6	No	Existing	Fox and Crescent Lakes provide water storage and controlled releases (Dry Gulch Irrig. Co.)	U	Dry Gulch Irrigation Co.,	Scoping: DGIC #123, Duchesne County #124, DCWCD 55 DEIS: Duchesne County Commission UTD94, DGIC UTD199	 Scoping: DCWCD #124, DGIC #123 owns filings on Shale Creek and its tributaries and have the following reservoirs on those river systems: Fox Lake, Crescent Lake, Fox and Crescent Lake have a Colorado Ditch Bill easement. DC #124, opposes designations outside Wilderness areas due to impact on long-term water development. DCWCD 55, 2006 Colorado Ditch Bill easements for Fox and Crescent Lakes, reservoirs at headwaters. Flows below these reservoirs are regulated. MLWU 164, MLWU operates and maintains many storage facilities on this segment. These reservoirs dry dam October through June in order to store water for owners. These reservoirs are in the High Lake Stabilization project of the UBRP. DEIS: DGIC UTD 199, page 3-163, Table 3.12.3, Existing Water Developments, Crescent and Fox Lake Dams/Res, could be affected by both the Upper Uinta and the Shale Creek segments. We are concerned about maintaining our right to 	Existing development. There are no proposed projects related to this segment.
									access the dams for operation and maintenance, including the embankments, outlet works, spillways, toe drains, etc and the right to store and release water for irrigation purposes may be affected by designation into the WSR system.	
South Fork Ashley Creek	15	None	No	Potential	Dry Fork Twins, Harmston Park, Reynolds Lake Reservoir, Trout Creek Reservoir	U	Utah Division of Water Resources	Scoping: State of Utah, 74 and 158 DEIS: State of Utah, UTD200, UWCD UTD 120	Scoping: Utah's proposed reservoirs in conflict with WSR designation of NFS lands, no documentation was provided supporting any of these projects (only references to Div. Water Resources files). DEIS: State of Utah, UTD 200, Provided the same information as scoping, no evidence that any of these projects are reasonably foreseeable. UWCD UTD 120, qualitative description of segments from local knowledge.	There was no evidence provided to support any proposed project as reasonably foreseeable.
South Fork Ashley Creek	15	None	No	Existing	Central Utah Project - Vernal and Jensen Units	D	Bureau of Reclamation, UWCD	Scoping: BOR Letter #224, Table 1., Uintah Water	Scoping: Letter #224 listed segment, but did not provide any detailed information about the WSR segment, Letter #71 describes the water used by segments in Uintah County and all the reasons they think that these WSR segments are not	Existing development. There are no proposed projects related to this segment.

WSR Stream Segments	Miles	Suitable in Alt.	Withdrawn Lands on segment	Existing or Potential Water Dev.	Water Development Name	Location of Water Dev.	Administering Agency and Water Users	Scoping Comment Letter # / DEIS Comment Letter #	Information from Scoping / DEIS Comments	Reasonably Foreseeable Water Development
								Conservancy District #71 DEIS: None	suitable, no site specific information regarding operation of locations	
Upper Whiterocks	4	5, 6	No	Existing	Uintah Water Conservancy District, Ouray Park Irrigation CoWhiterocks Lake	U	Uintah Water Conservancy District	Scoping: UWCD 71, OPIC 157, Duchesne County #19,#124 DEIS: UWCD UTD 120	Scoping: UWCD states that the Ouray Park Irrigation Co. releases water from the lake for downstream irrigation needs. The water from these two lakes is released during the irrigation season and delivered to either Pelican Lake via Cottonwood Reservoir or to Brough Reservoir via the Whiterocks-Ouray Valley Canal. OPIC 157 states that they release water for irrigation downstream and are concerned that designation will impact their water rights since they regulate flows (dry during parts of the year). SERS states that entire Whiterocks system is proposed to be developed downstream in the UBRP. DC 319, #124, opposes designations outside Wilderness areas due to impact on long-term water development. DEIS: UWCD UTD 120, qualitative description of segments from local knowledge.	Existing development. There are no specific plans or proposals developed for the Whiterocks drainage, there has been a study completed, Conceptual Analysis of Uinta and Green River Water Development Projects Technical Memorandum 1-5, prepared by Franson and CH2MHill Study, (however BOR and DOI withdrawals occur on the segment, and the reservoirs upstream at the headwaters of the segment are also part of the Uinta Basin Replacement project with the High Lake Stabilization project (in progress).
Upper Lake Fork River, including East Basin Creek, Ottoson Creek	35	5	No	Existing	Uinta Basin Replacement Project-High Lake Stabilization, Moon Lake Project, Moon Lake Reservoir High lakes stabilization upstream of mainstem Lake Fork only includes Clements Reservoir.	U, D	High Lake Stabilization (UBRP) Central Utah Water Conservancy District, Duchesne County Water Conservancy District, Uintah Water Conservancy District, Dry Gulch Irrigation Co.	Scoping: BOR Letter #224, Table 1., CUWCD Letter #142, BOR Letter #208, DCWCD #55, Moon Lake Water Users #164, DGIC#123 DEIS: DCWCD UTD121, MLWU UTD251, UTD199 Dry Gulch Irrigation Co.,	Scoping: Letter #224 listed segment, but did not provide any detailed information about the WSR segment, Letter #142 and #208 states that the High Lake Stabilization project occurs on the Lake Fork system and the Yellowstone River, Letter #55 describes that there are existing reservoirs on Garfield Creek operated by Moon Lake Water Users, Letter #164 MLWUs operate reservoirs on Upper Lake Fork, Yellowstone, Garfield Creek and Uinta River, no detailed information was provided by any of these agencies. DGIC#123, DGIC is a member of the MLWU and own storage facilities on Upper Lake Fork River, Upper Yellowstone Creek and Garfield Creek. These reservoirs are in the process of being stabilized under the direction of the CUWCD. DGIC owns filings on the Uinta River and Shale Creek and its tributaries and have the following reservoirs on those river systems: Fox Lake, Crescent Lake, Three Chain Lakes and Atwood Lake. These reservoirs dry dam October through June in order to store water for owners. Fox and Crescent Lake have a Colorado Ditch Bill easement. DEIS: DCWCD UTD121, listed existing projects that are in DEIS Table 3.12.3 and 4, did add information regarding the Uinta River UBRP details that were new since DEIS, this project is in Table 3.12.4 but more details can be added. MLWU UTD 251 states that WSR designation will hamper enlargement of Moon Lake Dam, and adversely affect operation of Fox and Crescent Lakes (private reservoirs), but did not say how. UTD199 DGIC uses water from this segment, MLWU manage upstream reservoirs that are a part of the UBRP lake stabilization project in progress, and DGIC is intreested in the development of the Upper Uinta Reservoir as part of the UBRP (Farson and CH2MHill study). DGIC is concerned with access and maintenance of existing developments.	Existing development. Work on selected High Lake Stabilization is in progress and should be completed in 4-5 years. This will help to restore natural flows in outlet streams below these lakes. See DOI letter of 2/8/08.
Upper Lake Fork, Oweep Creek	20	5	No	Existing	Uinta Basin Replacement Project-High Lake Stabilization, Moon Lake Project, Moon Lake Reservoir. High lakes stabilization upstream of mainstem Lake Fork only includes Clements Reservoir.	U, D	High Lake Stabilization (UBRP) Central Utah Water Conservancy District, Duchesne County Water Conservancy District, Uintah Water Conservancy District, Dry Gulch Irrigation Co.	Scoping: BOR Letter #224, Table 1., CUWCD Letter #142, BOR Letter #208, DCWCD #55, Moon Lake Water Users #164, DGIC#123 DEIS: DCWCD UTD121, MLWU UTD251, UTD199 Dry Gulch Irrigation Co.,	Scoping: Letter #224 listed segment, but did not provide any detailed information about the WSR segment, Letter #142 and #208 states that the High Lake Stabilization project occurs on the Lake Fork system and the Yellowstone River, Letter #55 describes that there are existing reservoirs on Garfield Creek operated by Moon Lake Water Users, Letter #164 MLWUs operate reservoirs on Upper Lake Fork, Yellowstone, Garfield Creek and Uinta River, no detailed information was provided by any of these agencies. MLWU 164, MLWU operates and maintains many storage facilities on this segment. These reservoirs are in the High Lake Stabilization project of the UBRP. These reservoirs dry dam October through June in order to store water for owners. This segment is one of the main water sources for storage facilities, regulate flow in this segment for downstream users. DGIC#123, DGIC is a member of the MLWU and own storage facilities on Upper Lake Fork River, Upper Yellowstone Creek and Garfield Creek. These reservoirs are in the process of being stabilized under the direction of the CUWCD. DGIC owns filings on the Uinta River and Shale Creek and its tributaries and have the following reservoirs on those river systems: Fox Lake, Crescent Lake, Three Chain Lakes and Atwood Lake. These reservoirs dry dam October through June in order to store water for owners. Fox and Crescent Lake have a Colorado Ditch Bill easement.	Existing development. Work on selected High Lake Stabilization is in progress and should be completed in 4-5 years. This will help to restore natural flows in outlet streams below these lakes. See DOI letter of 2/8/08.

WSR Stream Segments	Miles	Suitable in Alt.	Withdrawn Lands on segment	Existing or Potential Water Dev.	Water Development Name	Location of Water Dev.	Administering Agency and Water Users	Scoping Comment Letter # / DEIS Comment Letter #	Information from Scoping / DEIS Comments	Reasonably Foreseeable Water Development
									DEIS: DCWCD UTD121, listed existing projects that are in DEIS Table 3.12.3 and 4, did add information regarding the Uinta River UBRP details that were new since DEIS, this project is in Table 3.12.4 but more details can be added. MLWU UTD 251 states that WSR designation will hamper enlargement of Moon Lake Dam, and adversely affect operation of Fox and Crescent Lakes (private reservoirs), but did not say how. UTD199 DGIC uses water from this segment, MLWU manage upstream reservoirs that are a part of the UBRP lake stabilization project in progress, DGIC is interested in the development of the Upper Uinta Reservoir as part of the UBRP (Farson and CH2MHill study). DGIC is concerned with access and maintenance of existing developments.	
Upper Uinta	40	3, 5, 6, 7	Yes (BOR) 4.5 miles upstream from wilderness boundary? Withdrawal downstream	Existing	CUWCD projects on upstream tributaries, Lake Atwood Reservoir is not on segment, but Atwood Creek drains into the Upper Uinta River about 3 miles upstream from the wilderness boundary. Upper and Lower Chain Lake Reservoirs drain down Krebs Creek to the mainstem Uinta River, but the confluence is at the lower boundary of the eligible segment. Fox and Crescent Reservoirs are in the upstream headwaters of the Uinta River.	U	CUWCD and DWCD, Uintah Water Conservancy District, Dry Gulch Irrigation Co. , Moon Lake Water Users	Scoping: CUWCD 142, DGIC #123, Duchesne County #124, DCWCD 55, MLWU 164 DEIS: Duchesne County Commission UTD94, DOI UTD95, DOI UTD 96, DGIC UTD199, MLWU UTD 251	 Scoping: DGIC#123, DGIC is a member of the MLWU and own storage facilities on Upper Lake Fork River, Upper Yellowstone Creek and Garfield Creek. These reservoirs are in the process of being stabilized under the direction of the CUWCD. DGIC owns filings on the Uinta River and Shale Creek and its tributaries and have the following reservoirs on those river systems: Fox Lake, Crescent Lake, Three Chain Lakes and Atwood Lake. Fox and Crescent Lake have a Colorado Ditch Bill easement. DC #124, opposes designations outside Wilderness areas due to impact on long-term water development. DCWCD 55, 2006 Colorado Ditch Bill easements for Fox and Crescent Lakes, reservoirs at headwaters. Flows below these reservoirs are regulated. MLWU 164, MLWU operates and maintains many storage facilities on this segment. These reservoirs are in the High Lake Stabilization project of the UBRP. DEIS: DGIC UTD 199, DGIC is a member of the MLWU and own storage facilities on Upper Lake Fork River, Upper Yellowstone Creek and Garfield Creek. These reservoirs are in the process of being stabilized under the direction of the CUWCD. DGIC owns filings on the Uinta River and Shale Creek and its tributaries and have the following reservoirs on those river systems: Fox Lake, Crescent Lake, Three Chain Lakes and Atwood Lake. Fox and Crescent Lake have a Colorado Ditch Bill easement. DC UTD 94, opposes designations outside Wilderness areas due to impact on long-term water development. These reservoirs at headwaters. Flows below these reservoirs are regulated. MLWU UTD 251, MLWU operates and maintains many storage facilities on this segment. These reservoirs dry dam October through June in order to store water for owners. These reservoirs are in the High Lake Stabilized on the UID 94, opposes designations outside Wilderness areas due to impact on long-term water development. These reservoirs at headwaters. Flows below these reservoirs are regulated. MLWU UTD 251, MLWU operates and maintains many storage facilities on this seg	There are no specific plans or proposals developed for the existing Upper Uinta water developments.
Upper Uinta	40	3, 5, 6, 7	Yes (BOR) 4.5 miles upstream from wilderness boundary? Withdrawal downstream	Potential	UBRP-Upper Uinta Reservoir from Franson and CH2MHill for the CUWCD and DWCD. The CUWCD is also studying potential reservoirs within the Uinta River Basin as part of the Uinta River Basin/Green River Water Development Project in the Atwood Basin, Upper and Lower Chain Lakes, and Krebs Creek, and on the Uinta River near the Wilderness Boundary.	D	CUWCD and DWCD, Uintah Water Conservancy District, Dry Gulch Irrigation Co. , Moon Lake Water Users	Scoping: CUWCD 142, DGIC #123, Duchesne County #124, DCWCD 55, MLWU 164 DEIS: Duchesne County Commission UTD94, DOI UTD95, DOI UTD 96, DGIC UTD199, MLWU UTD 251, CUWCD UTD 332	Scoping: CUWCD 142, CUWCD, DCWCD and UWCD have signed an MOU to prepare study "Water Development Prospectus: Developing Water from both the Uinta and the Green Rivers within the Uinta Basin." DEIS: DOI UTD95, 96, DOI withdrawals are documented correctly in the DEIS, however withdrawals downstream are actively being studied for possible development of an irrigation reservoir by the CUWCD and DWCD. While the Upper Uinta River segment does not include this southern withdrawal area, it is close enough to warrant a more thorough discussion of potential conflicts in the FEIS. All of the agencies submitted the study titled, Conceptual Analysis of Uinta and Green River Water Development Projects, prepared by Franson and CH2MHill Study discusses the availability of water for development.	There are no specific plans or proposals developed for the Upper Uinta Reservoir, which is located downstream from the WSR segment. There are has been a study completed, Conceptual Analysis of Uinta and Green River Water Development Projects Technical Memorandum 1-5, prepared by Franson and CH2MHill Study, (however a BOR and DOI withdrawals occur on the segment, and the reservoirs upstream at the headwaters of the segment are also part of the Uinta Basin Replacement project with the High Lake Stabilization project (in progress).
Upper Yellowstone and Garfield Creek	33	5, 6	No	Existing	UBRP-Fivepoint, Superior, Drift, Bluebell reservoirs	U	Moon Lake Water Users	Scoping: MLWU 164, DCWCD 55, Duchesne County #19, #124	 Scoping: MLWU 164, MLWU operates and maintains many storage facilities on this segment. These reservoirs are in the High Lake Stabilization project of the UBRP. This segment is one of the main water sources for storage facilities, regulate flow in this segment for downstream users. DCWCD 55, these reservoirs dry dam October through June in order to store water for owners and is part of the UBRP High Lake Stabilization project. DC #19, #124, opposes designations outside Wilderness areas due to impact on long-term water development. DEIS: UBRP plans to relocate irrigation storage from certain lakes on the Upper Yellowstone and Garfield Creek drainages and stabilize lakes at low hazard level. 	Existing development. Work on selected High Lake Stabilization is in progress and should be completed in 4-5 years. This will help to restore natural flows in outlet streams below these lakes. See DOI letter of 2/8/08.

WSR Stream Segments	Miles	Suitable in Alt.	Withdrawn Lands on segment	Existing or Potential Water Dev.	Water Development Name	Location of Water Dev.	Administering Agency and Water Users	Scoping Comment Letter # / DEIS Comment Letter #	Information from Scoping / DEIS Comments	Reasonably Foreseeable Water Development
									This would return natural flows below the lakes and improve natural flows in Upper Yellowstone/Garfield.	
Upper Yellowstone and Garfield Creek	33	5, 6	No	Potential	Upper Yellowstone B, T02N R04W Section 10, 134 ft height, 6,440 ac-ft capacity. This on-stream dam site is located 1.5 miles north of the Yellowstone Ranch. The dam was proposed to be constructed of roller compacted concrete or earthfill. Nine canals would furnish irrigation water for 13,100 acres of Indian land and 30,400 of non-Indian land. The reservoir would be located on Forest Service land and would inundate the Riverview Campground.	D	Utah Division of Water Resources	Scoping: State of Utah, 74 and 158 DEIS: State of Utah, UTD200	Scoping: Scoping Comments from the Utah Div. of Water Resources, Preliminary site geology was examined in the summer of 1993 by CH2M Hill/Horrocks. DEIS: DEIS Comments from the Utah Div. of Water Resources, Preliminary site geology was examined in the summer of 1993 by CH2M Hill/Horrocks.	There are no proposed projects related to this segment. There was no evidence provided to support any proposed project as reasonably foreseeable.
Upper Yellowstone and Garfield Creek	33	5, 6	No	Potential	Upper Yellowstone C, T02N R04W Section 15, 275 ft height, 61,350 ac-ft capacity. This on-stream dam site is located 0.75 miles north of the Yellowstone Ranch. The dam was proposed to be constructed of roller compacted concrete or earthfill. Nine canals would furnish irrigation water for 13,100 acres of Indian land and 30,400 of non-Indian land. The reservoir would be located on Forest Service land and inundate both the Swift Creek and Riverview Campgrounds. This reservoir would be located entirely on federal land, backing water up into the proposed Wild and Scenic River section.	D	Utah Division of Water Resources	Scoping: State of Utah, 74 and 158 DEIS: State of Utah, UTD200	Scoping: Scoping Comments from the Utah Div. of Water Resources, Preliminary site geology was examined in the summer of 1993 by CH2M Hill/Horrocks. DEIS: DEIS Comments from the Utah Div. of Water Resources, Preliminary site geology was examined in the summer of 1993 by CH2M Hill/Horrocks.	There are no proposed projects related to this segment. There was no evidence provided to support any proposed project as reasonably foreseeable.
Upper Yellowstone and Garfield Creek	33	5, 6	No	Potential	Upper Yellowstone E, T02N R04W Section 15, 330 ft height, 101,040 ac-ft capacity. This on-stream dam site is located 0.25 miles north of the Yellowstone Ranch. The dam was proposed to be constructed of roller compacted concrete or earthfill. Nine canals would furnish irrigation water for 13,700 acres of Indian land and 30,400 of non-Indian land. The reservoir would be located on Forest Service land and inundate Swift Creek, Riverview and Reservoir Campgrounds. This proposed reservoir	D	Utah Division of Water Resources	Scoping: State of Utah, 74 and 158 DEIS: State of Utah, UTD200	Scoping: Scoping Comments from the Utah Div. of Water Resources, Preliminary site geology was examined in the summer of 1993 by CH2M Hill/Horrocks. DEIS: DEIS Comments from the Utah Div. of Water Resources, Preliminary site geology was examined in the summer of 1993 by CH2M Hill/Horrocks.	There are no proposed projects related to this segment. There was no evidence provided to support any proposed project as reasonably foreseeable.

WSR Stream Segments	Miles	Suitable in Alt.	Withdrawn Lands on segment	Existing or Potential Water Dev.	Water Development Name	Location of Water Dev.	Administering Agency and Water Users	Scoping Comment Letter # / DEIS Comment Letter #	Information from Scoping / DEIS Comments	Reasonably Foreseeable Water Development
					would be located entirely on federal land, backing water up into the proposed Wild and Scenic River section.					
Garfield Creek	17	5, 6	No	Existing	BOR, CUP- Bonneville Unit, High Lake Stabilization, Uinta Basin Replacement Project- Moon lake is in the Lake Fork drainage, not applicable to Yellowstone and Garfield segments	U	High Lake Stabilization (UBRP) Central Utah Water Conservancy District, Duchesne County Water Conservancy District, Uintah Water Conservancy District, Dry Gulch Irrigation Co.	Scoping: BOR Letter #224, Table 1., CUWCD Letter #142, BOR Letter #208, DCWCD #55, Moon Lake Water Users #164, DGIC#123 DEIS: None	Scoping: Letter #224 listed segment, but did not provide any detailed information about the WSR segment, Letter #142 and #208 states that the High Lake Stabilization project occurs on the Lake Fork system and the Yellowstone River, Letter #55 describes that there are existing reservoirs on Garfield Creek operated by Moon Lake Water Users, Letter #164 MLWUs operate reservoirs on Upper Lake Fork, Yellowstone, Garfield Creek and Uinta River, no detailed information was provided by any of these agencies. DGIC#123, DGIC is a member of the MLWU and own storage facilities on Upper Lake Fork River, Upper Yellowstone Creek and Garfield Creek. These reservoirs are in the process of being stabilized under the direction of the CUWCD. DGIC owns filings on the Uinta River and Shale Creek and its tributaries and have the following reservoirs on those river systems: Fox Lake, Crescent Lake, Three Chain Lakes and Atwood Lake. These reservoirs dry dam October through June in order to store water for owners. Fox and Crescent Lake have a Colorado Ditch Bill easement.	Existing development. There are no proposed projects related to this segment.
Upper Yellowstone including Milk Creek	33	5, 6	No	Existing	Central Utah Project - Bonneville Unit, State of Utah proposed reservoirs- Uinta Basin Replacement Project-High Lake Stabilization, Upper Yellowstone B,C,E High Lakes Stabilization work is upstream of segment.	D, U	High Lake Stabilization (UBRP) Central Utah Water Conservancy District, Duchesne County Water Conservancy District, Uintah Water Conservancy District, Moon Lake Water Users, Dry Gulch Irrigation Co., State of Utah	Scoping: BOR Letter #224, Table 1., CUWCD Letter #142, BOR Letter #208, DCWCD #55, Moon Lake Water Users #164, DGIC#123, Duchesne County #124, State of Utah 74, 158 DEIS: UTD199 Dry Gulch Irrigation Co.,	Scoping: Letter #224 listed segment, but did not provide any detailed information about the WSR segment, Letter #142 and #208 states that the High Lake Stabilization project occurs on the Lake Fork system and the Yellowstone River, Letter #55 describes that there are existing reservoirs on Garfield Creek operated by Moon Lake Water Users, Letter #164 MLWUs operate reservoirs on Upper Lake Fork, Yellowstone, Garfield Creek and Uinta River, no detailed information was provided by any of these agencies. DGIC#123, DGIC is a member of the MLWU and own storage facilities on Upper Lake Fork River, Upper Yellowstone Creek and Garfield Creek. These reservoirs are in the process of being stabilized under the direction of the CUWCD. DGIC owns filings on the Uinta River and Shale Creek and its tributaries and have the following reservoirs on those river systems: Fox Lake, Crescent Lake, Three Chain Lakes and Atwood Lake. Fox and Crescent Lake have a Colorado Ditch Bill easement. DC #124, opposes designations outside Wilderness areas due suspected impact on long-term water development. MLWU 164, MLWU operates and maintains many storage facilities on this segment. These reservoirs are in the High Lake Stabilization project of the UBRP. This segment is one of the main water sources for storage facilities, regulate flow in this segment for downstream users. Utah's proposed reservoirs in conflict with WSR designation of NFS lands, no documentation was provided supporting any of these projects (only references to Div. Water Resources files). DEIS: UTD199 DGIC uses water from this segment, MLWU manage upstream reservoirs that are a part of the UBRP lake stabilization project in progress, DGIC is interested in the development of the Upper Uinta Reservoir as part of the UBRP (Farson and CH2MHill study). DGIC is concerned with access and maintenance of existing developments.	Existing development. Work on selected High Lake Stabilization is in progress and should be completed in 4-5 years. This will help to restore natural flows in outlet streams below these lakes. See DOI letter of 2/8/08.
West Fork Whiterocks	11	5, 6	No	Existing	Headwater reservoirs hold irrigation water	U	Uintah Water Conservancy District	Scoping: UWCD 71, Duchesne County#19, #124 DEIS: UWCD UTD 120	Scoping: DC #19, #124, opposes designations outside Wilderness areas due to impact on long-term water development. DEIS: UWCD UTD 120, qualitative description of segments from local knowledge.	Existing development. There are no specific plans or proposals developed for the Whiterocks drainage, there has been a study completed, Conceptual Analysis of Uinta and Green River Water Development Projects Technical Memorandum 1-5, prepared by Franson and CH2MHill Study, (however a BOR and DOI withdrawals occur on the segment, and the reservoirs upstream at the headwaters of the segment are also part of the Uinta Basin Replacement project with the High Lake Stabilization project (in progress).
West Fork Whiterocks	11	5, 6	No	Potential	Proposed reservoirs downstream	D	Uintah Water Conservancy District	Scoping: UWCD 71, Duchesne County#19, #124	Scoping: SERS states that entire Whiterocks system is proposed to be developed downstream in the UBRP. DC #19, #124, opposes designations outside Wilderness areas due to impact on long-term water development.	There are no specific plans or proposals developed for the Whiterocks drainage, there has been a study completed,

WSR Stream Segments	Miles	Suitable in Alt.	Withdrawn Lands on segment	Existing or Potential Water Dev.	Water Development Name	Location of Water Dev.	Administering Agency and Water Users	Scoping Comment Letter # / DEIS Comment Letter #	Information from Scoping / DEIS Comments	Reasonably Foreseeable Water Development
								DEIS: UWCD UTD 120	DEIS: UWCD UTD 120, qualitative description of segments from local knowledge.	Conceptual Analysis of Uinta and Green River Water Development Projects Technical Memorandum 1-5, prepared by Franson and CH2MHill Study, (however a BOR and DOI withdrawals occur on the segment, and the reservoirs upstream at the headwaters of the segment are also part of the Uinta Basin Replacement project with the High Lake Stabilization project (in progress).
Dixie National Forest East Fork Boulder Creek	3	None	No	Existing	Hydroelectric power production downstream of segments managed by Garkane Energy	D	Garkane Energy	Scoping: Garkane Energy, 270 DEIS: Wade UTD27, Garfield County UTD333	Scoping: This development is listed in the Existing Water Dev. Table 3.12.3, Garkane Energy is concerned that WSR study will conflict with its current FERC relicensing and operation and maintenance of plant. DEIS: Related to SERS Factor 6 being incorrectThere is no evidence that Garkane Energy and the Boulder Creek Alliance are interested in supporting Wild and Scenic designation of East Fork Boulder Creek with volunteer commitments or funding. In fact, the purposes of the WSR Act are contrary to Garkane Energy efforts to develop hydropower.	Existing development. Garkane Energy is relicensing currently with FERC for powerplant downstream of WSR segment, there is no conflict between WSR and completion of this project.
Manti-La Sal National Forest										
Hammond Canyon	10	3,6	No	Potential	The White Mesa Ute Tribe diverts water for agricultural and culinary purposes and may wish to expand those diversions.	S	Ute Tribe	Scoping: Manti-La Sal National Forest DEIS: None	Scoping: DEIS, Water Dev. Section p. 3-31, Table 3.12.4.	There are no proposed projects related to this segment. There was no evidence provided to support any proposed project as reasonably foreseeable.
Fish Creek and Gooseberry Creek	21	4	No, water dev. is upstream of Gooseberry and Fish Creek segment	Potential	Proposed Narrows Dam and Reservoir project (BOR), Mammoth Dam (State of Utah, UDWR)	U	Sanpete Water Conservancy District, Utah Division of Water Resources	Scoping: BOR Letter #224, Table 1., Sanpete Water Conservancy District Letter #125, State of Utah Letter #158, Carbon County #10, Utah Farm Bureau #219, Sanpete County #222, State of Utah 74 and 158 DEIS: Sanpete County UTD206, SWCD UTD30, DOI UTD 96, Utah Farm Bureau UTD 124, State of Utah UTD 200	 Scoping: Letter #224 listed segment, but did not provide any detailed information about the WSR segment, Letter #125, Letter #158 Div. of Water Resources has identified a potential dam site on Gooseberry Creek upstream of segment and one on Fish Creek above segments (this information is in Table 3.12.4 of DEIS), Carbon Co. #10, CC depends on Upper Fish Creek for almost all of the culinary and irrigation water in their county. The county's growth is dependant on their ability to manage and have some authority on the Fish Creek watershed. UFB#219 water development at the Narrows project on Fish/Gooseberry Creek is essential to sustain growth in northern Sanpete County by impounding water that is now flowing into Carbon County. SC #222, primary focus of SWCD has been to develop the Narrows Project to provide Sanpete County with an annual supply of 5,400 acre-ft of water to help alleviate the drastic shortfalls in water for their rapidly growing population and agricultural needs. Cited 1941 BOR withdrawal for Narrows Project. State of Utah's (74 and 158) proposed reservoirs in conflict with WSR designation of NFS lands. DEIS: UTD206 discusses history of water rights and transfer from FS to Sanpete Water Conservancy District and there is a BOR withdrawal (no location), SWCD UTD30, describes history of development with dates of withdrawn land and water rights transfer. DOI UTD 96, Designation of Fish and Gooseberry Creek could be of concern with respect to operation of the Scofield project and the proposed Narrows project. Utah Farm Bureau UTD 124, does not support suitability for these streams because designation would preclude the Gooseberry Narrows Project. State of Utah UTD 200, Provided the same information as scoping, no evidence that any of these projects are reasonably foreseeable. 	This project is considered to be reasonably foreseeable. The BOR is completing an EIS for the Narrows Project. Proposed project includes dam and recreation areas upstream from stream segment that may reduce flows through the segment. UDWR provided the same information as scoping, no evidence that the Mammoth project is reasonably foreseeable.
Huntington Creek	19	4	No	Potential	Russell Site, T14S R06E Section 24, 121 ft high, 3,325 ac-ft capacity. This site is located downstream of Electric Lake on the proposed Huntington Creek Wild and Scenic River segment. Electric Lake has been leaking into	S, U	CVSSD, H-CIC, PCE, Utah Division of Water Resources	Scoping: BOR Letter #224, Table 1., Castle Valley Special service District #18, Emery County #153, Pacific Corp Energy #163, State of Utah, 74 and 158	Scoping: Letter #224 listed segment, but did not provide any detailed information about the WSR segment, CVSSD #18, CVSSD opposed designation of this segment because CVSSD provides municipal drinking water for the communities of Huntington, Cleveland, and Elmo. CVSSD currently have developed springs and water transmission lines in Huntington Canyon that supply the water for these communities. CVSSD diverts water directly out of Huntington Creek into a water treatment plant at the mouth of Huntington Canyon and is dependent upon the upstream watershed and reservoir storage for its water supply. CVSSD also supplies irrigation water to these communities through shares in the Huntington-	This project is considered to be reasonably foreseeable. Emery County UTD 188, Engineering studies have been completed on one reservoir site and others are currently being considered. UDWR provided the same information as scoping, no evidence that the Russel and

WSR Stream Segments	Miles	Suitable in Alt.	Withdrawn Lands on segment	Existing or Potential Water Dev.	Water Development Name	Location of Water Dev.	Administering Agency and Water Users	Scoping Comment Letter # / DEIS Comment Letter #	Information from Scoping / DEIS Comments	Reasonably Foreseeable Water Development
					the nearby coal mines and may have to be replaced or supplemented in the future if leaks cannot be plugged. Millset Creek-Millset Creek, T13S R06E Section 27, 69 ft high, 1,060 ac-ft capacity. USBR site just upstream of Electric Lake and the Huntington Creek Wild and Scenic River segment. The State Engineer performed preliminary design and cost estimates. (State of Utah, UDWR)			DEIS: Emery County UTD 188, State of Utah, UTD200	Cleveland Irrigation Company. EC#153, H-CIC operates 6 storage reservoirs in this drainage and flow is regulated. Huntington and Left Fork Huntington Creek are part of a water delivery system supplying agricultural, industrial and municipal water needs for communities in Emery Co. PCE #163, PCE operates water storage facility at Electric Lake upstream of the segment, owns 1/3 the shares in H-CIC, owns and operates the Huntington Power Plant, which receives its entire water supply from Huntington Creek and Left Fork Huntington Creek. State of Utah's (74 and 158) proposed reservoirs in conflict with WSR designation of NFS lands, it is unclear if their proposed site is the same as the others since. DEIS: EC UTD 188, a future impoundment along Huntington Creek is actively being sought by the H-CIC in order to better control, distribute, and preserve water for its owners. Engineering studies have been completed on one reservoir site and others are currently being considered. State of Utah UTD 200, Provided the same information as scoping, no evidence that any of these projects are reasonably foreseeable.	Millset projects are reasonably foreseeable.
Left Fork of Huntington Creek	5	4	No	Potential	An impoundment along Lower left Fork of Huntington Creek is actively being sought by Huntington Cleveland irrigation Company in order to control, distribute, preserve, and regulate water for its owners. Engineering studies have been completed on one reservoir site (Johnny Jensen Hollow Reservoir) and others are currently being looked at. Potential impoundment would likely be upstream or downstream of the segment.	U, D	CVSSD, H-CIC, PCE	Scoping: BOR Letter #224, Table 1., Castle Valley Special service District #18, Huntington- Cleveland Irrigation Co. #78, Emery County #153, Pacific Corp Energy #163 DEIS: Emery County UTD 188	Scoping: Letter #224 listed segment, but did not provide any detailed information about the WSR segment, CVSSD #18, CVSSD opposed designation of this segment because CVSSD provides municipal drinking water for the communities of Huntington, Cleveland, and Elmo. CVSSD currently have developed springs and water transmission lines in Huntington Canyon that supply the water for these communities. CVSSD diverts water directly out of Huntington Creek into a water treatment plant at the mouth of Huntington Canyon and is dependent upon the upstream watershed and reservoir storage for its water supply. CVSSD also supplies irrigation water to these communities through shares in the Huntington- Cleveland Irrigation Company. H-CIC#78, H-CIC does not think the ORV is nationally significant. EC#153, H-CIC operates 6 storage reservoirs in this drainage and flow is regulated. Huntington and Left Fork Huntington Creek are part of a water delivery system supplying agricultural, industrial and municipal water needs for communities in Emery Co. PCE #163, PCE operates water storage facility at Electric Lake upstream of the segment, owns 1/3 the shares in H-CIC, owns and operates the Huntington Power Plant, which receives its entire water supply from Huntington Creek and Left Fork Huntington Creek. DEIS: EC UTD 188, a future impoundment along Huntington Creek is actively being sought by the H-CIC in order to better control, distribute, and preserve water for its owners. Engineering studies have been completed on one reservoir site and others are currently being considered. State of Utah UTD 200, Provided the same information as scoping, no evidence that any of these projects are reasonably foreseeable.	This project is considered to be reasonably foreseeable. Emery County indicated that engineering studies have been completed on one reservoir site and others are currently being considered (Emery County UTD 188).
Uinta Portion of the Uinta-Wasatch-Cache National Forest										
Little Provo Deer Creek	3	3	No	Existing	The Provo River Project includes the Deer Creek Dam and Reservoir, the enlarged Provo Reservoir Canal and Murdock Diversion Dam, the enlarged Weber-Provo Diversion Canal, the Duchesne Tunnel and Diversion Dam, and the Provo River Channel Revisionwater from Little Provo Deer Creek flows into the Deer Creek Reservoir below the segment and FS boundary. CUWCD operates Jordanelle Reservoir and Deer Creek Reservoir is operated by PRWUA.	D	Provo River Water Users Association (PRWUA) is the local sponsor of the Deer Creek Division of the Provo River Project, constructed by the BOR in phases since the 1930's. Under the Deer Creek Reservoir/Jordanell e Reservoir Operating Agreement (1994), the Central Utah Water Conservancy District (CUWCD) and PRWUA operate certain	Scoping: BOR Letter #224, Table 1., Central Utah Water Conservancy District Letter #142 DEIS: NFSSD UTD32, operates spring water source for Sundance Ski area and residential area, concerned about WSR designation and maintenance of spring source	Scoping: Letter #224 listed segment, but did not provide any detailed information about the WSR segment, Letter #142 describes that there is a gauging station on LPDC that is used to regulate the instream flow below the Deer Creek dam for the Provo River. There is also a wetland protection station located on LPDC. In addition, there is a water treatment diversion and other irrigation diversions. DEIS: Existing stream gauging station used to determine instream flows below the Deer Creek Dam. There are no proposed projects for this segment, however there are water right deliveries and obligations that need to be maintained. Changes to current practices would be unacceptable. Operation and maintenance activities that could occur on the listed facilities range from minor maintenance to work in the river with large equipment. Existing facilities may need to be upgraded at some point in time.	Existing development. There are no proposed projects related to this segment.

WSR Stream Segments	Miles	Suitable in Alt.	Withdrawn Lands on segment	Existing or Potential Water Dev.	Water Development Name	Location of Water Dev.	Administering Agency and Water Users	Scoping Comment Letter # / DEIS Comment Letter #	Information from Scoping / DEIS Comments	Reasonably Foreseeable Water Development
							PRP facilities to store water to benefit the Bonneville Unit of the Central Utah Project (CUP).			
North Fork Provo River	1	3	No	Existing	Provo River Project - Central Utah Project - Bonneville Unit, Spring Development	U	North Fork Special Service District	Scoping: BOR Letter #224, Table 1. DEIS: North Fork Special Service District UTD32	Scoping: Letter #224 listed segment, but did not provide any detailed information about the WSR segment. DEIS: Concerned with maintaining their ability to access and maintain their spring development if found suitable.	Existing development. There are no proposed projects related to this segment.
Fifth Water	8	3	Yes, land was withdrawn in 2006 for the transmission line.	Existing	Utah Lake System, Bonneville Unit, CUP completion, installation of Diamond Fork hydropower transmission lines across segment	S	Bureau of Reclamation, Central Utah Project, Central Utah Water Conservancy District	Scoping: BOR-CUP #208, CUWCD 142 DEIS: CUWCD UTD 332, DOI UTD96	Scoping: BOR-CUP 208, CUWCD 142, Water will be delivered from Strawberry Reservoir through the Diamond Fork System, hydropower is planned to be developed as a part of this larger project, and a transmission line will be built. Also CUWCD 142, CUWCD manages the Syar tunnel that runs adjacent to Fifth Water and regulates flow within the stream during maintenance. DEIS: CUWCD UTD 332, Provided the same information as scoping, no evidence that any of these projects are reasonably foreseeable DOI UTD 96, An existing powerline crossing Fifth Water Creek will be upgraded in the future by the CUWCD, designation of this segment could jeopardize or seriously impair this work.	Existing water development. There are no proposed water development projects related to this segment. There will be a power transmission line crossing the segment in Section 20, T8S, R6E (approx.) part of definite plan for CUP Bonneville Unit completion plan.
Wasatch-Cache Portion of the Uinta- Wasatch-Cache National Forest										
Beaver Creek	3	3, 6	No	Potential	Beaver Narrows, Beaver Narrows (lower)	S	State of Utah, Division of Water Resources	Scoping: State of Utah 74 and 158, DEIS: State of Utah UTD 200	Scoping: State of Utah compiled a list of segments that were related to potential reservoirs that have been studied by the Division of Water Resources. DEIS: State of Utah UTD200, after reassessment, the State has removed this stream segment from its potential water development list.	There are no proposed projects related to this segment.
Beaver Creek	6	6	No	Existing	Provo River Project - Weber Basin Projects-The Provo River Project includes the Deer Creek Dam and Reservoir, the enlarged Provo Reservoir Canal and Murdock Diversion Dam, the enlarged Weber-Provo Diversion Canal, the Duchesne Tunnel and Diversion Dam, and the Provo River Channel Revision, Beaver Creek- Shingle Creek Diversion (on Shingle Creek) sends water from Weber basin into Provo basin via Beaver Creek to Provo River (June -October).	S	Weber River Water Users, Weber Basin Water Conservancy District (?), Beaver and Shingle Creek Irrigation Co.	Scoping: BOR Letter #224, Table 1., Central Utah Water Conservancy District Letter #142 DEIS: Beaver and Shingle Creek Irrigation Co. Letter UTD338, Hansen, Allen and Luce UTD125	Scoping: Letter #224 listed segment, but did not provide any detailed information about the WSR segment, Letter #142 describes Beaver-Shingle Creek Diversion, which is located at the head of Beaver Creek - approximately N40 36 35.1 W111 07 14.0. DEIS: UTD338, said that WSR designation would adversely impact B&SCIC and its shareholders by restricting access to the stream, impact grazing and stockwater use, and the ability to manage, operate, and maintain diversions along Beaver Creek. HAL UTD125 same letter as UTD338	No evidence provided to support the proposed project is reasonably foreseeable. CUWCD is concerned that if Beaver Creek were designated as Wild and Scenic, there would be a desire from the Forest Service to alter the way that the Beaver-Shingle Creek diversion is operated. The Beaver-Shingle Creek diversion is used to deliver CUP and other water rights from Shingle Creek. CUWCD is also concerned with Beaver Creek being considered for "Wild" designation since it is fed by a diversion in the summer and otherwise would be dry on low water years.
Blacks Fork	3	None	No	Existing, potential expansion	Meeks Cabin Reservoir (Wyoming), State of Utah proposed developments Old Headquarters, Big Bend, Blacks Fork Upper	D	Bridger Valley Water Conservancy District provide project operation (1964, 1976)	Scoping: BOR Letter #224, Table 1., State of Utah, 74 and 158 DEIS: BVWCD UTD182, Larson Livestock UTD183, Wyoming Water Dev. Comm. UTD66, Wyoming Local Governments UTD 232, State of Utah, UTD200	Scoping: Letter #224 listed segment, but did not provide any detailed information about the WSR segment, State of Utah 74 and 158, Utah's proposed reservoirs in conflict with WSR designation of NFS lands, no documentation was provided supporting any of these projects (only references to Div. Water Resources files). DEIS: BVWCD UTD182 describes early warning site for Meeks Cabin dam on Blacks Fork, UTD 183, concerned with Blacks Fork WSR designation, would impact grazing and timber (no specifics of how). WWDC UTD66, Meeks Cabin Reservoir has been identified as a possible future enlargement project, this project would benefit agriculture and possibly future municipal water supplies in the Bridger Valley. Expansion of reservoir would back up onto WSR segment Wyoming Collective Governments UTD232, state that the Forest Services administrative recommendations for WSRA designation will directly affect the interests of the Wyoming Local Governments including adversely affecting existing and potential	WWDC UTD66, Meeks Cabin Reservoir has been identified as a possible future enlargement project to benefit agriculture and possibly future municipal water supplies in the Bridger Valley. There is no evidence provided to support that the State of Utah's proposed project is reasonably foreseeable.

WSR Stream Segments	Miles	Suitable in Alt.	Withdrawn Lands on segment	Existing or Potential Water Dev.	Water Development Name	Location of Water Dev.	Administering Agency and Water Users	Scoping Comment Letter # / DEIS Comment Letter #	Information from Scoping / DEIS Comments	Reasonably Foreseeable Water Development
									water developments and water rights, and is in conflict with the Counties' land use plans. The WSR Team has signed MOUs with these individual agencies as of July 2008. State of Utah UTD 200, Provided the same information as scoping, no evidence that any of these projects are reasonably foreseeable.	
Boundary Creek	4	6	No	Potential	Wyoming potential water development	?	Wyoming Local Governments	Scoping: None DEIS: Wyoming Local Governments UTD 232, State of Utah, UTD200	Scoping: No scoping comments DEIS: Wyoming Collective Governments UTD232, state that the Forest Services administrative recommendations for WSRA designation will directly affect the interests of the Wyoming Local Governments including adversely affecting existing and potential water developments and water rights, and is in conflict with the Counties' land use plans. The WSR Team has signed MOUs with these individual agencies as of July 2008.	There are no proposed projects related to this segment.
East Fork Blacks Fork	10	5	No	Existing	Colorado River Storage - Lyman Project, Meeks Cabin Reservoir (Wyoming)	D	Bridger Valley Water Conservancy District provide project operation (1964, 1976)	Scoping: BOR Letter #224, Table 1. DEIS: Wyoming Local Governments UTD 232 (Sweetwater, Lincoln, and Uinta Counties, and Sweetwater, Lincoln, and Uinta County Conservation Districts), State of Utah, UTD200	Scoping: Letter #224 listed segment, but did not provide any detailed information about the WSR segment. DEIS: Wyoming Collective Governments UTD232, state that the Forest Services administrative recommendations for WSRA designation will directly affect the interests of the Wyoming Local Governments including adversely affecting existing and potential water developments and water rights, and is in conflict with the Counties' land use plans. The WSR Team has signed MOUs with these individual agencies as of July 2008. State of Utah UTD 200, Provided the same information as scoping, no evidence that any of these projects are reasonably foreseeable.	Existing development. No evidence provided to support that the State of Utah's proposed project is reasonably foreseeable
East Fork Smiths Fork	12	None	No	Existing	Colorado River Storage - Lyman Project, Stateline Reservoir (Wyoming)	D	Bridger Valley Water Conservancy District provide project operation (1964, 1976)	Scoping: BOR Letter #224, Table 1. DEIS: Uinta County Citizens Coalition for Sound Resource Use UTD341, Wyoming Local Governments (Sweetwater, Lincoln, and Uinta Counties, and Sweetwater, Lincoln, and Uinta County Conservation Districts) UTD 232, State of Utah, UTD200	Scoping: Letter #224 listed segment, but did not provide any detailed information about the WSR segment. DEIS: Wyoming Collective Governments UTD232, state that the Forest Services administrative recommendations for WSRA designation will directly affect the interests of the Wyoming Local Governments including adversely affecting existing and potential water developments and water rights, and is in conflict with the Counties' land use plans. The WSR Team has signed MOUs with these individual agencies as of July 2008. State of Utah UTD 200, Provided the same information as scoping, no evidence that any of these projects are reasonably foreseeable.	Existing development. There are no proposed projects related to this segment.
Hayden Fork	12	3, 5, 6	No	Potential	Gold Hill, T01N R09E Section 14 or 23 (?), upstream of segment on a tributary stream	U	State of Utah, Division of Water Resources	Scoping: State of Utah, 74 and 158 DEIS: Wyoming Local Governments UTD 232, State of Utah, UTD200	Scoping: State of Utah compiled a list of segments that were related to potential reservoirs that have been studied by the Division of Water Resources. DEIS: Wyoming Collective Governments UTD232, state that the Forest Services administrative recommendations for WSRA designation will directly affect the interests of the Wyoming Local Governments including adversely affecting existing and potential water developments and water rights, and is in conflict with the Counties' land use plans. The WSR Team has signed MOUs with these individual agencies as of July 2008.	No evidence provided to support that the State of Utah's proposed project is reasonably foreseeable. There are no proposed projects related to this segment.
Henrys Fork	8	3, 5, 6	No	Potential	Wyoming potential water development	?	Wyoming Local Governments	Scoping: None DEIS: Wyoming Local Governments UTD 232, State of Utah, UTD200	Scoping: No scoping comments. DEIS: Wyoming Collective Governments UTD232, state that the Forest Services administrative recommendations for WSRA designation will directly affect the interests of the Wyoming Local Governments including adversely affecting existing and potential water developments and water rights, and is in conflict with the Counties' land use plans. The WSR Team has signed MOUs with these individual agencies as of July 2008. State of Utah UTD 200, Provided the same information as scoping, no evidence that any of these projects are reasonably foreseeable.	There are no proposed projects related to this segment.
Left Hand Fork Blacksmiths Fork	15	None	No	Potential	Forks, T10N R02E Section 03, 230 ft height and capacity of 47,000 ac-ft. Just downstream of W&S section, would back water up into the proposed river	D	Utah Division of Water Resources	Scoping: State of Utah, 74 and 158 DEIS: State of Utah, UTD200	Scoping: Utah's proposed reservoirs in conflict with WSR designation of NFS lands, no documentation was provided supporting any of these projects (only references to Div. Water Resources files). DEIS: Provided the same information as scoping, no evidence that any of these projects are reasonably foreseeable.	There is no evidence to support that the State of Utah's proposed projects are reasonably foreseeable

WSR Stream Segments	Miles	Suitable in Alt.	Withdrawn Lands on segment	Existing or Potential Water Dev.	Water Development Name	Location of Water Dev.	Administering Agency and Water Users	Scoping Comment Letter # / DEIS Comment Letter #	Information from Scoping / DEIS Comments	Reasonably Foreseeable Water Development
					section. Forks, T10N R02E Section 03, 255 ft height and capacity of 35,000 ac- ft. Reference 2. Just downstream of W&S section, would back water up into the proposed river section.					
Left, Right and East Fork Bear River	13	3, 6	No	Potential	East Fork Reservoir, sites 1, 2, 3, below segment, T01N R10E Section 26 or 27(?)	D	State of Utah, Division of Water Resources	Scoping: State of Utah 74 and 158, Wyoming Water Plan DEIS: Wyoming Local Governments UTD 232, State of Utah, UTD200	Scoping: State of Utah compiled a list of segments that were related to potential reservoirs that have been studied by the Division of Water Resources. DEIS: State of Utah UTD200, after reassessment, the State has removed this stream segment from its potential water development list. Wyoming Collective Governments UTD232, state that the Forest Services administrative recommendations for WSRA designation will directly affect the interests of the Wyoming Local Governments including adversely affecting existing and potential water developments and water rights, and is in conflict with the Counties' land use plans. The WSR Team has signed MOUs with these individual agencies as of July 2008.	There are no proposed projects related to this segment that were supported from the DEIS or scoping comments, the potential reservoir site was identified in Wyoming and Utah's Bear River Water Plan. No evidence provided to support that the State of Utah's proposed project is reasonably foreseeable.
Little Cottonwood Canyon	8	3	No	Existing	Alta Fen Pilot Project	U	Town of Alta, Salt Lake County, Alta Ski Lifts, Salt Lake County Service District #3	Scoping: Scoping comments from Town of Alta, pers. comm. SL Co. SA#3 DEIS: None	Scoping: Designation may limit Alta Fen Project (Water Quality Improvement Project within stream corridor to treat water from the Columbus-Rexall Mine) and impact operations of Salt Lake County Service Area #3 (these projects do not affect the free-flowing condition of the stream).	There are no proposed projects related to this segment that would affect the WSR segment. However, there are concerns that designation may complicate the expansion of the Alta Fen Project because it is within the 1/4 mile corridor.
Little East Fork	9	3, 5	No	Existing	Colorado River Storage - Lyman Project, Meeks Cabin Reservoir (Wyoming)	U	Bridger Valley Water Conservancy District provide project operation (1964, 1976)	Scoping: BOR Letter #224, Table 1. DEIS: Wyoming Local Governments UTD 232, State of Utah, UTD200	Scoping: Letter #224 listed segment, but did not provide any detailed information about the WSR segment. DEIS: Wyoming Collective Governments UTD232, state that the Forest Services administrative recommendations for WSRA designation will directly affect the interests of the Wyoming Local Governments including adversely affecting existing and potential water developments and water rights, and is in conflict with the Counties' land use plans. The WSR Team has signed MOUs with these individual agencies as of July 2008. State of Utah UTD 200, Provided the same information as scoping, no evidence that any of these projects are reasonably foreseeable	This segment is upstream from the existing Meeks Cabin Reservoir, there are no proposed projects for this segment. There is no evidence to support that the State of Utah's proposed project is reasonably foreseeable.
Logan River (lower)	19	3, 6	No	Potential	Card Canyon, DeWitt, Logan River (Twin Bridge), Logan River No. 2A, No. 3A, No. 4, No. 5, Twin Creek.	D	State of Utah, Division of Water Resources	Scoping: State of Utah 74 and 158, DEIS: State of Utah UTD 200	Scoping: State of Utah compiled a list of segments that were related to potential reservoirs that have been studied by the Division of Water Resources. DEIS: State of Utah UTD200, after reassessment, the State has removed this stream segment from its potential water development list.	There are no proposed projects related to this segment.
Main Fork Weber River	6	None	No, PRP facilities are off Forest and downstream of segment	Existing	Provo River Project, Weber River and Weber Basin Projects-The Provo River Project includes the Deer Creek Dam and Reservoir, the enlarged Provo Reservoir Canal and Murdock Diversion Dam, the enlarged Weber-Provo Diversion Canal, the Duchesne Tunnel and Diversion Dam, and the Provo River Channel Revision, Echo Dam and Reservoir, Smith- Morehouse and Rockport Reservoirs (downstream)	D	Weber River Water Users, Weber Basin Water Conservancy District	Scoping: BOR Letter #224, Table 1. DEIS: None	Scoping: Letter #224 listed segment, but did not provide any detailed information about the WSR segment.	Existing development. There are no proposed projects related to this segment.
Middle Fork Beaver Creek	11	5, 6	No	Potential	Wyoming potential water development	?	Wyoming Local Governments	Scoping: None DEIS: Wyoming Local Governments UTD 232, State of Utah, UTD200	Scoping: No comments. DEIS: Wyoming Collective Governments UTD232, state that the Forest Services administrative recommendations for WSRA designation will directly affect the interests of the Wyoming Local Governments including adversely affecting existing and potential water developments and water rights, and is in conflict with the	There are no proposed projects related to this segment.

WSR Stream Segments	Miles	Suitable in Alt.	Withdrawn Lands on segment	Existing or Potential Water Dev.	Water Development Name	Location of Water Dev.	Administering Agency and Water Users	Scoping Comment Letter # / DEIS Comment Letter #	Information from Scoping / DEIS Comments	Reasonably Foreseeable Water Development
									Counties' land use plans. The WSR Team has signed MOUs with these individual agencies as of July 2008. State of Utah UTD 200, Provided the same information as scoping, no evidence that any of these projects are reasonably foreseeable.	
Ostler Fork	4	3, 7	No	Potential	Wyoming potential water development	?	Wyoming Local Governments	Scoping: None DEIS: Wyoming Local Governments UTD 232, State of Utah, UTD200	Scoping: No comments. DEIS: Wyoming Collective Governments UTD232, state that the Forest Services administrative recommendations for WSRA designation will directly affect the interests of the Wyoming Local Governments including adversely affecting existing and potential water developments and water rights, and is in conflict with the Counties' land use plans. The WSR Team has signed MOUs with these individual agencies as of July 2008.	There are no proposed projects related to this segment.
Provo River	20	Image: Constructed by theImage: Constructed by th		DEIS: UTD364, Exhibits A-F describe concerns in detail and provide legal descriptions for the withdrawn lands for Duchesne Tunnel and Diversion and the Provo Channel Revision and the Acts that withdraw the land for the projects.	There are no proposed projects for this segment, however water deliveries and flows are based on established water rights that dictate flow levels. Routine operations can dry up or induce inordinately high flows in streams below these water features and may be incompatible with WSR designations. If WSR designations could lead to efforts to alter timing and amounts of flow, then we would oppose such designation. Extraordinary or emergency operations could involve heavy equipment in the streams without warning or time for pre-approvals. Repair of damaged or faulty equipment may involve shut off of flows and construction in bed and on banks of streams. Replacement of facilities would normally allow for prior consultations but would also likely involve disruption of flows and impacts to bed and banks of streams.					
Red Butte	3	No	No	Existing	Red Butte Reservoir and Dam	U	CUWCD	Scoping: CUWCD 142 DEIS: CUWCD UTD 332	Scoping: CUWCD 142, CUWCD is concerned that this segment of Red Butte Creek could be impacted by futures actions by the District associated with operation and maintenance of the dam and reservoir. DEIS: Provided the same information as scoping, no evidence that any of these projects are reasonably foreseeable.	No evidence provided to support the proposed project is reasonably foreseeable
Stillwater Fork	14	3, 6, 7	No	Potential	Wyuta, T01N R10E Section 09, Two heights proposed; 130 ft and 170 ft, with capacities of 6,325 ac-ft and 146,000 ac. ft. respectively. These projects would be located on-stream in the middle of this proposed Wild and Scenic segment (UT); Stillwater Reservoir site (WY)	S	State of Utah, Division of Water Resources, State of Wyoming, Water Development Commission	Scoping: Scoping Comments Utah Div. of Water Resources; Wyoming State Water Plan, Bear River Basin Plan, Chapter 6, Figure 6- 35, Banner and Associates 1958. DEIS: Wyoming Local Governments UTD 232, State of Utah, UTD200	State of Utah compiled a list of segments that were related to potential reservoirs that have been studied by the Division of Water Resources. DEIS: Wyoming Collective Governments UTD232, state that the Forest Services administrative recommendations for WSRA designation will directly affect the interests of the Wyoming Local Governments including adversely affecting existing and potential water developments and water rights, and is in conflict with the Counties' land use plans. The WSR Team has signed MOUs with these individual agencies as of July 2008.	There are no proposed projects related to this segment that were supported from the DEIS or scoping comments, the potential reservoir site was identified in Wyoming and Utah's Bear River Water Plan, but is not reasonably foreseeable.
Thompson Creek	5	5	No	Potential	Wyoming potential water development	?	Wyoming Local Governments	Scoping: None	Scoping: No comments	There are no proposed projects related to this segment.

WSR Stream Segments	Miles	Suitable in Alt.	Withdrawn Lands on segment	Existing or Potential Water Dev.	Water Development Name	Location of Water Dev.	Administering Agency and Water Users	Scoping Comment Letter # / DEIS Comment Letter #	Information from Scoping / DEIS Comments	Reasonably Foreseeable Water Development
								DEIS: Wyoming Local Governments UTD 232, State of Utah, UTD200	DEIS: Wyoming Collective Governments UTD232, state that the Forest Services administrative recommendations for WSRA designation will directly affect the interests of the Wyoming Local Governments including adversely affecting existing and potential water developments and water rights, and is in conflict with the Counties' land use plans. The WSR Team has signed MOUs with these individual agencies as of July 2008. State of Utah UTD 200, Provided the same information as scoping, no evidence that any of these projects are reasonably foreseeable.	
West Fork Beaver Creek	10	3, 5, 6	No	Potential	Wyoming potential water development	?	Wyoming Local Governments	Scoping: None DEIS: Wyoming Local Governments UTD 232, State of Utah, UTD200	Scoping: No comments. DEIS: Wyoming Collective Governments UTD232, state that the Forest Services administrative recommendations for WSRA designation will directly affect the interests of the Wyoming Local Governments including adversely affecting existing and potential water developments and water rights, and is in conflict with the Counties' land use plans. The WSR Team has signed MOUs with these individual agencies as of July 2008. State of Utah UTD 200, Provided the same information as scoping, no evidence that any of these projects are reasonably foreseeable.	There are no proposed projects related to this segment.
West Fork Blacks Fork	12	3, 5	No	Potential	Wyoming potential water development	?	Wyoming Local Governments	Scoping: None DEIS: Wyoming Local Governments UTD 232, State of Utah, UTD200	Scoping: No comments. DEIS: Wyoming Collective Governments UTD232, state that the Forest Services administrative recommendations for WSRA designation will directly affect the interests of the Wyoming Local Governments including adversely affecting existing and potential water developments and water rights, and is in conflict with the Counties' land use plans. The WSR Team has signed MOUs with these individual agencies as of July 2008.	There are no proposed projects related to this segment.
West Fork Smiths Fork	14	3	No	Potential	Wyoming potential water development	?	Wyoming Local Governments	Scoping: None DEIS: Wyoming Local Governments UTD 232, State of Utah, UTD200	Scoping: No comments. DEIS: Wyoming Collective Governments UTD232, state that the Forest Services administrative recommendations for WSRA designation will directly affect the interests of the Wyoming Local Governments including adversely affecting existing and potential water developments and water rights, and is in conflict with the Counties' land use plans. The WSR Team has signed MOUs with these individual agencies as of July 2008. State of Utah UTD 200, Provided the same information as scoping, no evidence that any of these projects are reasonably foreseeable	There are no proposed projects related to this segment.

Table 3.12.5. Segments with Reasonably Foreseeable Future Water Developments (the locations of the water developments are indicated by a D, S, or U, signifying that the development is either downstream (D) of the segment, on (S) the segment, or upstream (U) of the segment). For more details, see Table 3.12.4.

WSR Stream Segments	Miles	Suitable in Alternative	Water Development Name	Location of Water Dev.
Fish Creek and Gooseberry Creek	21	4	Proposed Narrows Dam and Reservoir project (BOR), Mammoth Dam (State of Utah, UDWR)	U
Huntington Creek	19	4	Russell Site, T14S R06E Section 24, 121 ft high, 3,325 ac-ft capacity. This site is located downstream of Electric Lake on the proposed Huntington Creek Wild and Scenic River segment. Electric Lake has been leaking into the nearby coal mines and may have to be replaced or supplemented in the future if leaks cannot be plugged. Millset Creek-Millset Creek, T13S R06E Section 27, 69 ft high, 1,060 ac-ft capacity. USBR site just upstream of Electric Lake and the Huntington Creek Wild and Scenic River segment. The State Engineer performed preliminary design and cost estimates. (State of Utah, UDWR)	S, U
Left Fork of Huntington Creek	5	4	An impoundment along Lower left Fork of Huntington Creek is actively being sought by Huntington Cleveland irrigation Company in order to control, distribute, preserve, and regulate water for its owners. Engineering studies have been completed on one reservoir site (Johnny Jensen Hollow Reservoir) and others are currently being looked at. Potential impoundment would likely be upstream or downstream of the segment.	U, D

Environmental Consequences

Impacts to the 86 Wild and Scenic study segments will be discussed in terms of which stream segments will be recommended as suitable and not suitable by alternative, the implications of managing those stream segments free-flowing and ORVs, and the expected impacts to those segments not found suitable by Alternative.

Classification of the stream segments describes the existing level of development within the stream corridor and also relates to how National Forest System lands within suitable stream corridors will be managed in the future. See Table 3.1.1 for restrictions to activities within stream corridors based on classification of suitable stream segments.

For Alternatives 1 through 7, each alternative selects a different set of stream segments and has different implications for the future management of activities within the 86 Wild and Scenic study segment corridors. Refer to Table 3.1.2 for a list of basic assumptions about how each Alternative may influence Forest management and activities allowed within these stream corridors.

The effects analysis in Section 3.12 will address Issues 1, 4, and 6:

Issue 1—Designation of river segments in a National Wild and Scenic River System may affect reasonably foreseeable future water resources development projects. The measurement indicators for estimating these impacts are miles of river affecting existing and reasonably foreseeable water resources projects, and social/economic impacts (see Section 3.10 – Social and Economic analysis). The information used in this analysis is from Appendix A – Suitability Evaluation Reports, suitability factor 3, and the water development discussion. Tables 3.12.3 and 3.12.4 will be used to analyze these impacts by Alternative.

Issue 4—Designations offers long-term protection of resources values. The measurement indicator for the long-term protection of the free-flowing character, water quality, DWSPZ, and stream related ORVs is miles of river by Wild, Scenic, and Recreational classification. This measurement indicator will also be used to analyze the impacts of existing and reasonably foreseeable water resource projects on the stream related ORVs that may result if streams are not recommended for suitability. The information used in this analysis is from Appendix A – Suitability Evaluation Reports, suitability factor 3, and the water development discussion. Table 3.12.6 will be used to analyze these impacts by alternative.

Issue 6—Conflicts with state, county, and local government plans. The measurement indicator for consistency with Section 63-38d-401 of the Utah Code Annotated is miles of stream by Alternative that do not meet the Utah Code criteria for having water present and flowing at all times; therefore segments with intermittent or ephemeral conditions would not be suitable. The information used in this analysis is from Appendix A – Suitability Evaluation Reports, suitability factor 4, and the physical description of river segment section and is compiled in Table 3.12.1. Flow regimes of Wild and Scenic River segments (perennial, intermittent, or ephemeral).

General Environmental Impacts

Table 3.12.1 will be source information for tracking Issue 6. Tables 3.12.3 and 3.12.4 will be used to track Issues 1 and 4. Table 3.12.4 lists the miles of stream with existing and potential water developments by classification and will be used with 3.1.1 to describe what restrictions will apply to which stream. Table 3.12.6 list the stream segments with potential water developments found not suitable by Alternative.

Table 3.12.6. River miles by classification of segments that have existing and reasonably foreseeable water developments (all mileage approximate).

Existing Water Projects	Class.	Miles Alt. 1 & 2	Miles Alt. 3	Miles Alt. 4	Miles Alt. 5	Miles Alt. 6	Miles in Alt. 7
Vater	Rec.	119	66	23	9	71	40
ting V	Scenic	129	46	22	61	74	13
Exis	Wild	292	102	0	273	129	1
	Totals	540	214	45	343	274	54
Reasonably Foreseeable Water Projects	Class.	Miles Alt. 1 & 2	Miles Alt. 3	Miles Alt. 4	Miles Alt. 5	Miles Alt. 6	Miles Alt. 7
y Forese Projects	Rec.	23	0	23	0	23	0
onably Water	Scenic	22	0	22	0	22	0
Reas	Wild	0	0	0	0	0	0
	Totals	45	0	45	0	45	0

The information in the Tables 3.12.4, 3.12.5, and 3.12.6 will be used in combination to discuss the impacts of Alternatives 3 through 7 on the free-flowing condition and on water developments. Stream segments selected in an alternative may be found suitable and managed to protect the ORVs or the freeflowing condition within the Wild and Scenic River system. Stream segments not selected in an alternative would be found not suitable and would not be managed to protect the ORVs or the freeflowing condition within the Wild and Scenic system. The river segment's ORVs may be impacted by this lack of protection due to large-scale projects that change the landscape such as mining, road building, or water resource development projects. The impacts of these landscape changing activities are related to development within the stream corridor and can be managed to limit the impacts to the free-flowing condition and the river related ORVs, except for instance of water development projects. If a stream segment is not found suitable and designated under the Wild and Scenic River Act, there is no other protection available to protect the free-flowing condition of a stream. The free-flowing condition is crucial to sustain water quality, beneficial uses, and ORVs that depend on high quality water. Therefore, stream segments with that are not suitable, which are also identified as having reasonably foreseeable water development projects related to them may be impacted by reasonably foreseeable water projects. Stream segments that fall into this category will be listed in the following alternative discussions, please see Table 3.2.1 for the complete list of all the ORVs that may be impacted by reasonably foreseeable water developments.

Alternative 1 – No action, maintain eligibility of all river segments.

In Alternative 1, all 840 miles would be protected by the Forest Service as eligible for inclusion into the Wild and Scenic River system to maintain the free-flowing condition, the ORVs, and classification

criteria (see Table 3.1.1 and 3.1.2); free-flowing condition and related ORVs may be adversely affected by projects of others for which the Forest Service has no or limited authority over (e.g., development of a Federal dam or hydroelectric power plant).

Choosing Alternative 1 would have no impact on the water resources related to the stream segments. There would be no negative impact on water quality or DWSPZs because there would be no change to current management in accordance with State and Federal standards through adherence to standard water quality monitoring directed by the Clean Water Act, the Environmental Protection Agency (EPA), and state laws including: Utah Code R309-605-7/8, Utah Code 19-4-101, the Utah Division of Water Quality, the Utah Safe Drinking Water Act (SDWA); Colorado law, Title 25-8, The Colorado Water Quality Act administered by the Water Quality Control Commission; and Wyoming law, Title 35-11, The Wyoming Environmental Quality Act and the Wyoming Water Quality Rules and Regulations.

Rivers which are determined eligible or suitable for the National System through agency planning processes (Section 5(d)(1) study rivers) are not protected from proposed hydroelectric facilities or other federally assisted water resources projects; because the protection afforded by Section 7(b) of the Act does not apply to Section 5(d)(1) study rivers. However, the managing agency should, within its authorities, protect the free-flowing values and ORVs which make the river eligible or suitable (http://www.rivers.gov/publications/q-a.pdf).

In Alternative 1, as Tables 3.12.3 and 3.12.4 show, all of the 540 miles of river with existing water developments and 45 miles with reasonably foreseeable water developments would be protected as eligible for inclusion into the Wild and Scenic River system to maintain the free-flowing condition, the ORVs, and classification criteria (see Table 3.1.1 and 3.1.2). The stream segments with existing water developments would continue to be managed based on the classification criteria for 292 miles of Wild river, 129 miles of Scenic river and 119 miles of Recreational river. The stream segments with reasonably foreseeable water developments would continue to be managed based on the classification criteria for 22 miles of Scenic, and 23 miles of Recreational river (see Table 3.12.5). For the implications of managing these miles by classification please refer to Tables 3.1.1 and 3.1.2.

Under Alternative 1, there are a number of streams that do not meet the State of Utah's prerequisite of having water present and flowing at all times, but in the case of Alternative 1, where streams are not recommended as suitable, this requirement does not apply. This list of streams is compiled from Table 3.12.1 to illustrate which streams would not be suitable under Section 63-38d-401 of the Utah Code Annotated. These include ephemeral and intermittent streams named: Mamie Creek, Moody Wash, Cottonwood Canyon, Slickrock Canyon, Chippean and Allen Canyons, Lower Dark Canyon (including Poison canyon, Deadman Canyon, and Woodenshoe and Cherry Canyons), and Miners Basin. There are also several streams that have a combination of flow regimes which are mainly perennial, but do have sections of intermittent or ephemeral flows in the headwater portions of the segments. These streams include: Death Hollow Creek, Hammond Canyon, and Upper Dark Canyon (including Horse Pasture, Peavine, and Kigalia Canyons).

Alternative 2 – No rivers recommended.

In Alternative 2, all 840 miles would be not be recommended as suitable and protection of segments as eligible for inclusion into the Wild and Scenic River system to maintain the free-flowing condition, the ORVs, and classification criteria (see Tables 3.1.1 and 3.1.2) would not longer be required.

This decision would have no impact on the water resources related to the stream segments, because management and protection of water quality and DWSPZs is required by the State and of Federal agencies regardless of this study. The construction of reasonably foreseeable water developments may

have localized impacts the water quality and standards for project related segment. Beneficial uses and water quality standards may change to reflect drastic alterations to the flow of water through a segment if a stream was inundated by a reservoir or if water was diverted out of the segment. Under Alternative 2, 3 segments are related to reasonably foreseeable water developments and 35 contain DWSPZs (see Tables 3.12.2 and 3.12.4). In these cases, the construction of these water projects would have to be in accordance with State Law (Utah Code R309-605-7/8).

Under Alternative 2, there would be flexibility for managers of existing water projects on 540 miles of stream to make changes to the current management of flow through the segment. This means that reservoir managers could change the regulation of flow through the related stream segment by either reducing or increasing the flows from how they are currently managed. Table 3.12.3 describes the existing water developments. The developments on the segment (S) and upstream (U) are water developments that may divert water away, import water to, or control the release of flow through the segment. The water developments that are downstream (D) include dams and reservoirs that the segment may flow into, or may be located much further downstream, where water flowing through the segment is stored below. The reality of how each water development described in this section affects the stream segment is unique and is specific to the location, the stream, the flow, and the time of year, and the operation of the water development. Therefore this discussion is general in that it shows the stream segments and the general location of the water developments within the drainage.

Table 3.12.4 shows that 3 eligible segments and 45 miles of stream with reasonably foreseeable water developments would not longer be restricted by the Wild and Scenic River Act; and there are 23 miles of Recreational stream, 22 miles of Scenic stream would have their free-flowing condition and river related ORVs threatened by water projects upstream, on the segment, or downstream. This value represents a maximum effect and is subject to decrease when more specific information on project location and development potential is presented and verified. At this time, with the information available, we were unable to confidently determine which of reasonably foreseeable water projects would be completed at what time and which would be contrary to suitability. Therefore it is only practical to analyze the effects as if all of the reasonably foreseeable water developments were developed, including potential management changes for existing water projects that would possibly increase the capacity of the project and further regulate flows within the segments.

Over time, without designation, the identified reasonably foreseeable future water projects could be approved for some segments, depending on area management standards. Under Alternative 2, the combined effect of existing and reasonably foreseeable water projects if managed to change the free-flowing character of the streams would be to 53 segments, with a total of 585 miles of stream (see Tables 3.12.3 and 3.12.4). The tables describe the water developments as on the segment (S), upstream of the segment (U), downstream (D), or a combination of where there are multiple projects in the drainage basin. The developments on the segment and upstream are water developments that may divert water away, import water to, or control the release of flow through the segment. The water developments that are downstream include dams and reservoirs that the segment may flow into, or may be located much further downstream, where water flowing through the segment is stored below. The reality of how each water development described in this section affects the stream segment is unique and is specific to the location, the stream, the flow, and the time of year, and the operation of the water development. Therefore this discussion is general in that it shows the stream segments and the general location of the water developments within the drainage.

The issue of the streams meeting the requirements of Section 63-38d-401 of the Utah Code Annotated is not applicable to this Alternative since no streams would be recommended as suitable. For a list of streams that do not meet this requirement see the discussion in Section 3.12 Alternative 1.

Alternative 3 – Recommend rivers that best represent Utah ORVs while having the least affect on existing or reasonably foreseeable future water resources projects and other developmental activities.

In Alternative 3, 370 miles of river would be recommended as suitable for inclusion into the Wild and Scenic River system and the Forest Service would manage the streams to maintain the free-flowing condition, the ORVs, and classification criteria (see Tables 3.1.1 and 3.1.2); and 470 miles would be found not suitable. The free-flowing condition and related ORVs may be adversely affected by projects of others for which the Forest Service has no or limited authority over (e.g., development of a Federal dam or hydroelectric power plant). Rivers which are determined eligible or suitable for the National System through agency planning processes (Section 5(d)(1) study rivers) are not protected from proposed hydroelectric facilities or other federally assisted water resources projects; because the protection afforded by Section 7(b) of the Act does not apply to Section 5(d)(1) study rivers. However, the managing agency should, within its authorities, protect the free-flowing values and ORVs which make the river eligible or suitable or suitable or suitable or suitable or suitable.

This decision would have no impact on the water resources related to the stream segments, because management and protection of water quality and DWSPZs is required by the State and of Federal agencies regardless of this study as per Federal and State laws and standards. In Alternative 3, three segments with reasonably foreseeable water development projects would be determined not suitable including Fish and Gooseberry Creek, Huntington Creek, and Left Fork Huntington Creek. Water development projects would become unrestricted, therefore, there could be localized impacts to water quality related to development of water development projects (see Tables 3.12.2 and 3.12.4). All three of these segments are within DWSPZs and Federal and State laws including State Law (Utah Code R309-605-7/8) and would require actions to protect drinking water sources within these areas during development.

This Alternative would not preclude construction of reasonably foreseeable water developments which may contribute to localized impacts the water quality and standards for project related segment. Beneficial uses and water quality standards may change to reflect drastic alterations to the flow of water through a segment if a stream was inundated by a reservoir or if water was diverted out of the segment.

In Alternative 3, Table 3.12.6 shows that 214 miles of river with existing water developments would be found suitable and 326 miles with existing water developments would be found not suitable. Segments recommended as suitable will be managed by the Forest Service based on classification of the segment for 102 miles of Wild, 46 miles of Scenic, and 66 miles of Recreational river (see Tables 3.12.5 and 3.1.1 for the list of streams and the applicable management implications). For the segments that have existing water developments that were not found suitable, there would be flexibility for managers of existing water projects to make changes to the current management that could change the regulation of flow through the related stream segment by either reducing or increasing the flows from how they are currently managed.

In Alternative 3, Table 3.12.4 shows that there are no rivers with reasonably foreseeable water developments would be found suitable. Therefore all of the reasonably foreseeable future water development projects on the 3 segments with 45 miles of stream would not be further restricted within these stream corridors by the Forest Service under the Wild and Scenic River Act. Table 3.12.6 lists the segments not found suitable and the related potential water projects. For the discussion of impacts to streams that are not found suitable, Tables 3.12.3 and 3.12.4 describe the existing and potential water developments or a combination of where there are multiple projects in the drainage basin. The water developments on the segment and upstream may divert water away, import water to, or control the release of flow through the segment. The water developments that are downstream include dams and reservoirs that the segment may flow into, or may be located much further downstream, where water flowing

through the segment is stored below. The reality of how each water development described in this section affects the stream segment is unique and is specific to the location, the stream, the flow, and the time of year, and the operation of the water development. Therefore this discussion is general in that it shows the stream segments and the general location of the water developments within the drainage.

Under Alternative 3, there are a number of streams that do not meet the State of Utah's prerequisite of having water present and flowing at all times. This list of streams is compiled from Table 3.12.1 to illustrate which streams would not be suitable under Section 63-38d-401 of the Utah Code Annotated. Mamie Creek is ephemeral and Moody Wash is intermittent. There are also four streams that have a combination of flow regimes which are mainly perennial, but do have sections of intermittent or ephemeral flows in the headwater portions of the segments. These streams include: Mamie Creek, Death Hollow Creek, Hammond Canyon and Moody Wash.

Alternative 4 – Recommend rivers that best represent Utah ORVs that could be adversely affected by existing or reasonably foreseeable future water resources projects and other developmental activities.

In Alternative 4, three river segments with 45 miles of river would be recommended as suitable for inclusion into the Wild and Scenic River system and managed by the Forest Service to maintain the free-flowing condition, the ORVs, and classification criteria (see Tables 3.1.1 and 3.1.2); and 795 miles would be found not suitable. The free-flowing condition and related ORVs may be adversely affected by projects of others for which the Forest Service has no or limited authority over (e.g., development of a Federal dam or hydroelectric power plant).

This decision would have no impact on the water resources related to the stream segments, because management and protection of water quality and DWSPZs is required by the State and of Federal agencies regardless of this study as per Utah Water Quality Act and Utah Code R309-605-7/8 and EPA standards. This Alternative would possibly preclude construction of reasonably foreseeable water developments which may prevent localized impacts the water quality and standards for project related segment. Beneficial uses and water quality standards may change to reflect drastic alterations to the flow of water through a segment if a stream was inundated by a reservoir or if water was diverted out of the segment. Under Alternative 3, 45 miles are related to reasonably foreseeable water developments and contain DWSPZs (see Tables 3.12.2 and 3.12.4). These segments include Fish and Gooseberry Creek, Huntington Creek, and Lower Left Fork Huntington Creek. In these cases, the suitability of these WSR segments may preclude construction of these water projects or would have to be in accordance with State Law (Utah Code R309-605-7/8).

In Alternative 4, Table 3.12.4 shows that 45 miles of river with existing water developments would be found suitable and 495 miles with existing water developments would be found not suitable. Segments recommended as suitable will be managed based on classification of the segment for 22 miles of Scenic, and 23 miles of Recreational river (see Tables 3.12.5 and 3.1.1 for the list of streams and the applicable management implications).

Rivers which are determined eligible or suitable for the National System through agency planning processes (Section 5(d)(1) study rivers) are not protected from proposed hydroelectric facilities or other federally assisted water resources projects; because the protection afforded by Section 7(b) of the Act does not apply to Section 5(d)(1) study rivers. However, the managing agency should, within its authorities, protect the free-flowing values and ORVs which make the river eligible or suitable (<u>http://www.rivers.gov/publications/q-a.pdf</u>). For the segments that have existing water developments that were not found suitable, there would be flexibility for managers of existing water projects to make changes to the current management that could change the regulation of flow through the related stream

segment by either reducing or increasing the flows from how they are currently managed.

In Alternative 4, Table 3.12.4 shows that 45 miles of river with reasonably foreseeable water developments would be found suitable. Segments recommended as suitable will be managed based on classification of the segment for 22 miles of Scenic, and 23 miles of Recreational river (see Tables 3.12.5 and 3.1.1 for the list of streams and the applicable management implications).

The free-flowing condition of rivers not found suitable would not be protected by the Forest Service under the Wild and Scenic River Act. Table 3.12.4 lists the segments not found suitable and the related potential water projects. For the discussion of impacts to streams that are not found suitable, Tables 3.12.3 and 3.12.4 describe the existing and potential water developments as on, upstream, or downstream of the segment, or a combination of where there are multiple projects in the drainage basin. The developments on the segment and upstream may divert water away, import water to, or control the release of flow through the segment. The water developments that are downstream include dams and reservoirs that the segment may flow into, or may be located much further downstream, where water flowing through the segment is stored below. The reality of how each water development described in this section affects the stream segment is unique and is specific to the location, the stream, the flow, and the time of year, and the operation of the water development. Therefore this discussion is general in that it shows the stream segments and the general location of the water developments within the drainage.

Under Alternative 4, there are no streams that do not meet the State of Utah's prerequisite of having water present and flowing at all times.

Alternative 5 – Recommend rivers with low cost for management that are consistent with other Federal wild and scenic studies and which have limited negative impact to community economic development.

In Alternative 5, 530 miles of river would be recommended as suitable for inclusion into the Wild and Scenic River system and managed by the Forest Service to maintain the free-flowing condition, the ORVs, and classification criteria (see Table 3.1.1 and 3.1.2); and 310 miles would be found not suitable. The free-flowing condition and related ORVs may be adversely affected by projects of others for which the Forest Service has no or limited authority over (e.g., development of a Federal dam or hydroelectric power plant).

This decision would have no impact on the water resources related to the stream segments, because management and protection of water quality and DWSPZs is required by the State and of Federal agencies regardless of this study as per Utah Water Quality Act and Utah Code R309-605-7/8. The construction of reasonably foreseeable water developments may have localized impacts on the water quality and standards for projects related segment. Beneficial uses and water quality standards may change to reflect drastic alterations to the flow of water through a segment if a stream was inundated by a reservoir or if water was diverted out of the segment. Under Alternative 5, river segments with reasonably foreseeable water developments that also contain DWSPZs, construction of water projects would have to be in accordance with State Law (Utah Code R309-605-7/8) (see Tables 3.12.2 and 3.12.4).

In Alternative 5, Table 3.12.3 shows that 343 miles of river with existing water developments would be found suitable and 197 miles with existing water developments would be found not suitable. Segments recommended as suitable will be managed based on classification of the segment for 273 miles of Wild, 61 miles of Scenic, and 9 miles of Recreational river (see Tables 3.12.4 and 3.1.1 for the list of streams and the applicable management implications). Rivers which are determined eligible or suitable for the National System through agency planning processes (Section 5(d)(1) study rivers) are not protected from

proposed hydroelectric facilities or other federally assisted water resources projects; because the protection afforded by Section 7(b) of the Act does not apply to Section 5(d)(1) study rivers. However, the managing agency should, within its authorities, protect the free-flowing values and ORVs which make the river eligible or suitable (<u>http://www.rivers.gov/publications/q-a.pdf</u>). For the segments that have existing water developments that were not found suitable, there would be flexibility for managers of existing water projects to make changes to the current management that could change the regulation of flow through the related stream segment by either reducing or increasing the flows from how they are currently managed.

In Alternative 5, Table 3.12.6 shows that there are no streams segments with reasonably foreseeable water developments would be found suitable. The free-flowing condition of rivers not found suitable would not be protected by the Forest Service under the Wild and Scenic River Act, therefore all of the reasonably foreseeable future water development projects would not be further restricted within these stream corridors. Table 3.12.4 lists the segments not found suitable and the related reasonably foreseeable and existing water projects. For the discussion of impacts to streams that are not found suitable, Tables 3.12.3 and 3.12.4 describe the existing and potential water developments as on the segment, upstream or downstream of the segment, or a combination of where there are multiple projects in the drainage basin. The developments on the segment. The water developments that are downstream include dams and reservoirs that the segment may flow into, or may be located much further downstream, where water flowing through the segment is stored below. The reality of how each water development described in this section affects the stream segment is unique and is specific to the location, the stream, the flow, and the time of year, and the operation of the water development. Therefore this discussion is general in that it shows the stream segments and the general location of the water developments within the drainage.

Under Alternative 5, there are a number of streams that do not meet the State of Utah's prerequisite of having water present and flowing at all times. This list of streams is compiled from Table 3.12.1 to illustrate which streams would not be suitable under Section 63-38d-401 of the Utah Code Annotated. Mamie Creek is ephemeral and Moody Wash is intermittent. There are also two streams that have a combination of flow regimes which are mainly perennial, but do have sections of intermittent or ephemeral flows in the headwater portions of the segments. These streams include: Death Hollow Creek, Mamie Creek, Moody Wash, Lower Dark canyon, Miners Basin, and Upper Dark Canyon.

Alternative 6 – Recommend river segments recognized by public groups that represent a diversity of river systems in Utah and those that face future threats.

In Alternative 6, 441 miles of river would be recommended as suitable for inclusion into the Wild and Scenic River system and managed by the Forest Service to maintain the free-flowing condition, the ORVs, and classification criteria (see Tables 3.1.1 and 3.1.2); and 399 miles would be found not suitable. The free-flowing condition and related ORVs may be adversely affected by projects of others for which the Forest Service has no or limited authority over (e.g., development of a Federal dam or hydroelectric power plant).

This decision would have no impact on the water resources related to the stream segments, because management and protection of water quality and DWSPZs is required by the State and of Federal agencies regardless of this study as per Utah Water Quality Act and Utah Code R309-605-7/8 and EPA standards. The construction of reasonably foreseeable water developments may have localized impacts the water quality and standards for project related segment. Beneficial uses and water quality standards may change to reflect drastic alterations to the flow of water through a segment if a stream was inundated by a reservoir or if water was diverted out of the segment. Under Alternative 6, segments not found suitable with reasonably foreseeable water developments that also contain DWSPZs, construction of

water projects would have to be in accordance with State Law (Utah Code R309-605-7/8) (see Tables 3.12.2 and 3.12.4).

In Alternative 6, Table 3.12.3 shows that 274 miles of river with existing water developments would be found suitable and 266 miles with existing water developments would be found not suitable. Segments recommended as suitable will be managed based on classification of the segment for 129 miles of Wild, 74 miles of Scenic, and 71 miles of Recreational river (see Tables 3.12.5 and 3.1.1 for the list of streams and the applicable management implications). Rivers which are determined eligible or suitable for the National System through agency planning processes (Section 5(d)(1) study rivers) are not protected from proposed hydroelectric facilities or other federally assisted water resources projects; because the protection afforded by Section 7(b) of the Act does not apply to Section 5(d)(1) study rivers. However, the managing agency should, within its authorities, protect the free-flowing values and ORVs which make the river eligible or suitable (<u>http://www.rivers.gov/publications/q-a.pdf</u>). For the segments that have existing water projects to make changes to the current management that could change the regulation of flow through the related stream segment by either reducing or increasing the flows from how they are currently managed.

In Alternative 6, Table 3.12.4 shows that 45 miles of river segments with reasonably foreseeable water developments would be found suitable.

The free-flowing condition of rivers not found suitable would not be protected by the Forest Service under the Wild and Scenic River Act. Table 3.12.4 lists the segments not found suitable and the related potential and existing water projects. For the discussion of impacts to streams that are not found suitable, Tables 3.12.3 and 3.12.4 describe the existing and potential water developments as on, upstream, and downstream of the segment, or a combination of where there are multiple projects in the drainage basin. The water developments on the segment and upstream may divert water away, import water to, or control the release of flow through the segment. The water developments that are downstream include dams and reservoirs that the segment may flow into, or may be located much further downstream, where water flowing through the segment is stored below. The reality of how each water development described in this section affects the stream segment is unique and is specific to the location, the stream, the flow, and the time of year, and the operation of the water development. Therefore this discussion is general in that it shows the stream segments and the general location of the water developments within the drainage.

Under Alternative 6, there are a number of streams that do not meet the State of Utah's prerequisite of having water present and flowing at all times. This list of streams is compiled from Table 3.12.1 to illustrate which streams would not be suitable under Section 63-38d-401 of the Utah Code Annotated. Moody Wash is intermittent. There are also streams that have a combination of flow regimes which are mainly perennial, but do have sections of intermittent or ephemeral flows in the headwater portions of the segments. These streams include: Death Hollow Creek, Upper Dark Canyon, and Hammond Canyon.

Alternative 7 - Recommend river segments that reflect the broad range of public comments and emphasize specific suitability factors.

In Alternative 7, 180 miles of river would be recommended as suitable for inclusion into the Wild and Scenic River system and the Forest Service would manage the streams to maintain the free-flowing condition, the ORVs, and classification criteria (see Tables 3.1.1 and 3.1.2); and 660 miles would be found not suitable. The free-flowing condition and related ORVs may be adversely affected by projects of others for which the Forest Service has no or limited authority over (e.g., development of a Federal dam or hydroelectric power plant). Rivers which are determined eligible or suitable for the National System through agency planning processes (Section 5(d)(1) study rivers) are not protected from proposed

hydroelectric facilities or other federally assisted water resources projects; because the protection afforded by Section 7(b) of the Act does not apply to Section 5(d)(1) study rivers. However, the managing agency should, within its authorities, protect the free-flowing values and ORVs which make the river eligible or suitable (<u>http://www.rivers.gov/publications/q-a.pdf</u>).

This decision would have no impact on the water resources related to the stream segments, because management and protection of water quality and DWSPZs is required by the State and of Federal agencies regardless of this study as per Utah Water Quality Act and Utah Code R309-605-7/8 and EPA standards. There are three reasonably foreseeable future water developments that would become unrestricted under a suitability finding under Alternative 7, therefore, there could be localized impacts the water quality related to development of water development projects on Fish and Gooseberry Creek, Huntington Creek, and Left Fork Huntington Creek. All three of these segments are within DWSPZs and Federal and State laws would require actions to protect drinking water sources within these areas during development.

In Alternative 7, Table 3.12.6 shows that 54 miles of river with existing water developments would be found suitable and 328 miles with existing water developments would be found not suitable. Segments recommended as suitable will be managed by the Forest Service based on classification of the segment for 1 mile of Wild, 13 miles of Scenic, and 40 miles of Recreational river (see Tables 3.12.5 and 3.1.1 for the list of streams and the applicable management implications). For the segments that have existing water developments that were not found suitable, there would be flexibility for managers of existing water projects to make changes to the current management that could change the regulation of flow through the related stream segment by either reducing or increasing the flows from how they are currently managed.

In Alternative 7, Table 3.12.4 shows that there are no rivers with reasonably foreseeable water developments that would be found suitable. Therefore all of the reasonably foreseeable water development projects on the 3 segments with 45 miles of stream would not be further restricted within these stream corridors by the Forest Service under the Wild and Scenic River Act. Table 3.12.6 lists the segments not found suitable and the related potential water projects. For the discussion of impacts to streams that are not found suitable, Tables 3.12.3 and 3.12.4 describe the existing and potential water developments as on, upstream, downstream, or a combination of where there are multiple projects in the drainage basin. The water developments on the segment and upstream may divert water away, import water to, or control the release of flow through the segment may flow into, or may be located much further downstream, where water flowing through the segment is stored below. The reality of how each water development described in this section affects the stream segment is unique and is specific to the location, the stream, the flow, and the time of year, and the operation of the water development. Therefore this discussion is general in that it shows the stream segments and the general location of the water developments within the drainage.

This Alternative would not preclude construction of reasonably foreseeable water developments which may contribute to localized impacts the water quality and standards for project related segment. Beneficial uses and water quality standards may change to reflect drastic alterations to the flow of water through a segment if a stream was inundated by a reservoir or if water was diverted out of the segment. Under Alternative 7, the Fish and Gooseberry Creek, Huntington Creek, and Lower Left Fork Huntington Creek segments are related to reasonably foreseeable water developments and contain DWSPZs (see Tables 3.12.2 and 3.12.4). In these cases, by finding these 3 segments with reasonably foreseeable future water projects not suitable construction of these water projects or would have to be in accordance with State Law (Utah Code R309-605-7/8).

Under Alternative 7, there are a number of streams that do not meet the State of Utah's prerequisite of

having water present and flowing at all times. This list of streams is compiled from Table 3.12.1 to illustrate which streams would not be suitable under Section 63-38d-401 of the Utah Code Annotated. Mamie Creek is ephemeral and Moody Wash is intermittent. There are also two streams that have a combination of flow regimes which are mainly perennial, but do have sections of intermittent or ephemeral flows in the headwater portions of the segments. These streams include: Death Hollow Creek, and Mamie Creek.

3.13 Wildlife (Terrestrial) Resources

Introduction

River corridors are, in most cases, the most productive for terrestrial wildlife species. Depending on mobility, animals move in and out of these corridors at will. Species and species diversity depend on the vegetative community and in many instances the age class of the community in a given area.

Area of Influence

The area of influence is one quarter mile on each side of an identified stream segment.

General Wildlife

Big game species that exist in Utah include mule deer (*Odocoileus hemionus*), elk (*Cervis canidensis*), moose (*Alces alces*), pronghorn (*Antilocapra americana*), bighorn sheep (Rocky Mountain [*Ovis canadensis*], desert [*Ovis canadensis nelsoni*] and *California* [*Ovis Canadensis californiana*]), and mountain goats (*Oreamnos americanus*). White-tailed deer (*Odocoileus viginianus*) are moving into some areas in Northern Utah. These species can be expected along any stream segments in areas where the species exist.

Upland game species include pheasant (*Phasianus colchicus*), mourning dove (*Zenaida macroura*), bandtailed pigeon (*Columba fasciata*), chukar partridge (*Alectoris chukar*), sage grouse (*Centrocercus urophasianus*), forest grouse (ruffed [*Bonasa umbellus*]; blue grouse [*Dendragapus obscurus*]), California quail (*Callipepla californica*), Hungarian partridge (*Perdix perdix*), sharp-tailed grouse (*Tympanuchus phasianellus*), white-tailed ptarmigan (*Lagopus leucurus*), cottontail rabbit (*Sylvilagus nuttalli*), snowshoe hare (*Lepus americanus*), sandhill crane (*Grus canadensis*), and turkey (*Meleagris gallopavo*).

Other species that are hunted or trapped include black bear (Ursus americanus), cougar (Felis concolor), bobcat (Lynx rufus), and beaver (Castor Canadensis).

There are many other species of wildlife that are not hunted or trapped. Any of these species, and those listed as being hunted or trapped may occur within the area of influence on any stream segment depending on vegetation types and age classes of that vegetation that is present.

There are approximately 406 species of birds that are in the state for at least a portion of the year. Of these approximately 137 are summer residents and migrate out for the winter. The State of Utah has created their list of Partners in Flight species which are of concern in Utah. The U.S. Wildlife and Wildlife Service have created their list of Birds of Conservation Concern for Utah. These lists have been put together along with habitat associations in Table 3.13.1. The list contains 43 species, all of which are not migratory. Many of these birds are found in vegetation types and age classes contained in stream segments being considered in this document.

	Utah Mountains	Basin and Range	Mojave Desert	Wyoming Basin	Colorado Plateau	Primary Breeding	Secondary Breeding	Winter Habitat
PIF ^A and FWS	Wouldanis	Kange	Deseit	Dasiii	Flateau	Dreeding	Breeding	Παυιται
BCC ^B								
Priority Species ^c								
opeoleo								
Abert's			Х			Lowland	Lowland	Lowland
Towhee						Riparian	Riparian	Riparian
American		Х		Х	Х	Wetland	Playa	Migrant
Avocet *		~		~	~	wedana	i laya	wiigrant
American		Х		Х		Water	Wetland	Migrant
White Pelican		~		~		Water	Wettand	wigrant
Bell's Vireo *			Х			Lowland	Lowland	Migrant
20110 11100						Riparian	Riparian	ingrant
Bendire's		Х	Х		Х	Low Desert	Low Desert	Migrant
Thrasher		~	~		~	Scrub	Scrub	wigrant
Black Rosy	Х					Alpine	Alpine	Grassland
Finch	X					7 aprile	7 apine	Crassiana
Black Swift *	Х					Lowland	Cliff	Migrant
Short Owne	~					Riparian	Oiiii	ingrant
Black-chinned		х	Х		Х	Low Desert	High Desert	Migrant
Sparrow					^	Scrub	Scrub	ingrant
Black-necked		х				Wetland	Playa	Migrant
Stilt		~				wedana	Гауа	wiigrant
Black-throated	Х	х	Х		Х	Pinyon-	Mountain	Migrant
Gray Warbler	~	~	~		^	Juniper	Shrub	wigram
Bobolink		х				Wet	Agriculture	Migrant
DODOIIIIK		~				Meadow	Agriculture	wigrant
Brewer's	Х	х	Х	Х	Х	Shrubsteppe	High Desert	Migrant
Sparrow	^	^	^	^	^	Sillubsleppe	Scrub	wigrant
Broad-tailed	Х	Х		-	Х	Lowland	Mountain	Migrant
Hummingbird	^	^			^	Riparian	Riparian	wigrant
Crissal			Х			Low Desert	Lowland	Low Desert
Thrasher			~			Scrub	Riparian	Scrub
Ferruginous		х		Х	Х	Pinyon-	Shrubsteppe	Grassland
Hawk		^		^	^	Juniper	Sillubsleppe	Glassiallu
Flammulated	х	х			Х	Ponderosa	Sub-Alpine	Migrant
Owl	~	~			~	Pine	Conifer	wigram
Gambel's		х	Х		Х	Low Desert	Lowland	Low Desert
Quail		~	~		~	Scrub	Riparian	Scrub
Golden Eagle	Х	х	Х	х	Х	Cliff	High Desert	High Desert
	~	~	~	~	~	Cim	Scrub	Scrub
Grace's	Х	х			Х	Ponderosa	Mixed Conifer	Migrant
Warbler	^	^			^	Pine		wigram
Gray Vireo	Х	Х	Х		Х	Pinyon-	Northern Oak	Migrant
Giay vileo	^	^	^		^	Juniper	Northern Oak	wigrant
Greater Sage-	Х	Х		Х	Х	Shrubsteppe	Shrubsteppe	Shrubsteppe
-	^	^		^	^	Sinubsleppe	Sinubsleppe	Sinubsleppe
grouse Gunnison				<u> </u>	Х	Shrubsteppe	Shrubsteppe	
Sage-grouse					^	Sinubsleppe	Sinubsleppe	
			х			Low Depart	Low Depart	Low Depart
La Conte's Thrasher			~			Low Desert	Low Desert	Low Desert Scrub
Lewis'	Х	Х		Х	Х	Scrub Ponderosa	Scrub Lowland	
	~	^		^	^	Ponderosa Pine	Riparian	Northern Oak
Woodpecker *	Х	х	х	X	Х			Linh Doort
Loggerhead	~	^	~	^	^	High Desert	Pinyon-	High Desert
Shrike		Х		~	~	Scrub	Juniper	Scrub
Long-billed		~		Х	Х	Grassland	Agriculture	Migrant
Curlew *			v	<u> </u>		المتعامين المتعا	Laur Door of	N 41
Lucy's			Х			Lowland	Low Desert	Migrant
Warbler						Riparian	Scrub	
Mountain					Х	High Desert	High Desert	Migrant
Plover						Scrub	Scrub	
Northern	Х	Х	Х	Х	Х	Wet	High Desert	Agriculture
Harrier				ļ		Meadow	Scrub	
Peregrine	Х	Х	Х		Х	Cliff	Lowland	Wetland

Table 3.13.1. Habitat associations for birds on the PIF and BCC lists in Utah.

	Utah Mountains	Basin and Range	Mojave Desert	Wyoming Basin	Colorado Plateau	Primary Breeding	Secondary Breeding	Winter Habitat
Falcon							Riparian	
Pinyon Jay	Х	Х	Х	Х	Х	Pinyon- Juniper	Ponderosa Pine	Pinyon- Juniper
Prairie Falcon	Х	Х	Х	Х	Х	Cliff	High Desert Scrub	Agriculture
Pygmy Nuthatch	Х				Х	Ponderosa Pine	Aspen	Ponderosa Pine
Red-naped Sapsucker	X	Х	Х	Х	Х	Aspen	Mixed Conifer	Mountain Riparian
Sage Sparrow	Х	Х	Х	Х	Х	Shrubsteppe	High Desert Scrub	Low Desert Scrub
Sharp-tailed Grouse	Х	Х				Shrubsteppe	Grassland	Grassland
Snowy Plover	Х	Х			Х	Playa	Playa	Migrant
Swainson's Hawk	Х	Х		Х	Х	Agriculture	Aspen	Migrant
Three-toed Woodpecker	Х					Sub-Alpine Conifer	Lodgepole Pine	Sub-Alpine Conifer
Virginia's Warbler	Х	Х	Х		Х	Northern Oak	Pinyon Juniper	Migrant
Williamson's Sapsucker	Х	Х			Х	Sub-Alpine Conifer	Aspen	Migrant
Wilson's Phalarope		Х		х		Wetland	Water	Migrant
Yellow-billed Cuckoo *	Х	Х	Х		Х	Lowland Riparian	Agriculture	Migrant

^APIF – Partners in Flight

^BBCC – Birds of Conservation Concern (FWS) ^CBold = PIF

Regular = BCC

* = Both Lists

List provided by Diana Wittington, Utah Field Office, U.S. Wildlife and Wildlife Service

*The species listed in Table 3.13.1 have habitat within river corridors of at least one of the 86 eligible river segments. The species with an * are dependent on the river corridor for primary or secondary breeding, or winter habitat. Those species without an * are not river-dependent, i.e., they may use the river to obtain water, but are not dependent on it for part of their life cycle.

Management Indicator Species

Table 3.13.2 lists terrestrial Management Indicator Species (MIS) by forest.

Table 3.13.2. Management indicator species of the five National Forests of Utah.
--

Species	Ashley NF	Dixie NF	Fishlake NF	Manti- La Sal NF	Uinta NF	Wasatch- Cache NF
Golden eagle Aquila chrysaetos	х			х		
Northern goshawk Accipiter gentilis	х	Х	х	x	x	х
White-tailed ptarmigan Lagopus leucurus	х					
Sage grouse Centrocercus urophasianus	х					
Wild turkey Meleagris gallopavo		х				
Warbling vireo * Vireo gilvus	х					
Lincoln sparrow Melospiza lincolnii	х		х			
Red-naped sapsucker Sphyrapicus nuchalis	х					
Northern flicker Colaptes auratus		Х				

Species	Ashley NF	Dixie NF	Fishlake NF	Manti- La Sal NF	Uinta NF	Wasatch- Cache NF
Hairy woodpecker			X		O IIId III	
Picoides villosus						
Song sparrow	х		х			
Melospiza melodia						
Brewer's sparrow			х			
Spizella breweri						
Vesper sparrow			х			
Pooecetes gramineus						
Sage thrasher			х			
Oreoscoptes montanus						
Northern three-toed woodpecker					х	
Picoides tridactylus						
Western bluebird			х			
Sialia mexicana						
Mountain bluebird			х			
Sialia currucoides						
MacGillivray's warbler			х			
Oporornis tolmiei						
Yellow warbler *			х			
Dendroica petechia						
Elk	х	Х	х	х		
Cervus canadensis						
Mule deer	х	Х	х	х		
Odocoileus hemionus						
Abert squirrel				х		
Sciurus aberti						
Beaver *					х	х
Castor canadensis						
Snowshoe hare						х
Lepus americanus						

*The species listed in Table 3.13.1 have habitat within river corridors of at least one of the 86 eligible river segments. The species with an * are dependent on the river corridor for primary or secondary breeding, or winter habitat. Those species without an * are not river-dependent, i.e., they may use the river to obtain water, but are not dependent on it for part of their life cycle.

Endangered, Threatened, Proposed, Candidate, and Sensitive Species

Table 3.13.3 lists terrestrial endangered, threatened, and Forest Service sensitive species (TES) by forest. A complete listing of all TES by forest is contained in Appendix C.2

Table 3.13.3. Five National Forests in Utah proposed, endangered, threatened and sensitive terrestrial species (from regional list (12/03) (technical edits 7/04). Known/suspected distribution by forest.

	Ashley NF	Dixie NF	Fishlake NF	Manti- La Sal NF	Uinta NF	Wasatch- Cache NF				
ENDANGERED										
Birds										
Southwestern willow flycatcher *		Х	х	х						
Empidonas trallii extimus										
	THREATENED									
Mammals										
N. American lynx	?			?	?	?				
Lynx canadensis										
Utah prairie dog		Х	х							
Cynomys parvidens										
Birds										
Mexican spotted owl		Х	х	х						
Strix occidentalis lucida										
Reptiles/Amphibians										

Desert tortoise ? Gopherus agassizii CANDIDATE Birds CANDIDATE Mountain plover x Charadrius montanus FOREST SERVICE SENSITIVE Mammals X x Pygmy rabbit X x Brachylagus idahoensis X x Spotted bat X X x Renderma maculatum X X x x N. American Wolverine ? ? ? Guido guio X X x x Birds		Ashley NF	Dixie NF	Fishlake NF	Manti- La Sal NF	Uinta NF	Wasatch- Cache NF
Gopherus agassizii CANDIDATE Mountain plover Charadrius montanus X X Mammais X X POREST SERVICE SENSITIVE X X Mammais X X Pgmy rabit X X Spotted bat X X Euderma maculatum X X N. American Wolverine ? Guilo guio ? Western big-eared bat X X Corynorthinus townsendii pallescens	Desert tortoise	INF		INF	La Sai INF	INF	
Birds CANDIDATE Mountain plover Charadrius montanus x FOREST SERVICE SENSITIVE Mammals Pygmy rabbit X Spotted bat X Euderma maculatum X N. American Wolverine ? Guido gulo ? Western big-eared bat X Birds			:				
Birds x Mountain plover Charadrius montanus x FOREST SERVICE SENSITIVE FOREST SERVICE SENSITIVE Mammals X Pygmy rabbit Brachylagus idahoensis X x Spotted bat X X Spotted bat X X N. American Wolverine ?		-					
Mountain plover Charadrius montanus x FOREST SERVICE SENSITIVE Mammals Pygmy rabbit X x Promy rabbit X x Spotted bat X X Euderma maculatum ? N. American Wolverine ? Gld gulo ? Western big-eared bat X Corynorthinus townsendii pallescens ? Birds	Birds			-		1	
Charadrius montanus FOREST SERVICE SENSITIVE Mammals X X X Processor Pygmy rabbit X X X X X X Brachylagus idahoensis X X X X X X X Spotted bat X X X X X X X X Rudema maculatum N. American Wolverine ? ? ? ? ? Gulo gulo X		x					
Mammals POREST SERVICE SENSITIVE Pygmy rabbit X X Brachylagus idahoensis X X Spotted bat X X Euderma maculatum X X N. American Wolverine ? Gulo gulo ? Western big-eared bat X X Birds		~					
MammalsXXXPygmy rabbit Brachylagus idahoensisXXX?Spotted bat Euderma maculatumXXXXXN. American Wolverine Gulo gulo???Western big-eared bat Corynorthinus townsendii pallescensXXXXXBirds		FOREST	SERVICE S	ENSITIVE	1		
Brachylagus idahoensis x X X X x X Spotted bat x X X x x x x N. American Wolverine ?	Mammals						
Brachylagus idahoensis x X X X x X Spotted bat x X X x x x x N. American Wolverine ?	Pvgmv rabbit		Х	х		?	?
Spotted bat x X x <td< td=""><td></td><td></td><td></td><td></td><td></td><td></td><td></td></td<>							
N. American Wolverine ?		х	Х	х	х	х	х
Gulo gulo X							
Western big-eared bat x X X x <th< td=""><td>N. American Wolverine</td><td>?</td><td></td><td></td><td></td><td></td><td>?</td></th<>	N. American Wolverine	?					?
Corynorthinus townsendii pallescensBirdsXXXXXXBald eagle*XXXXXXBoreal owlXXXXXXAegolius funereusX?XXXXGreater sage grouseX?XXXXCentrocercus urophasianusXXXXXXPregrine falconXXXXXXFalco peregrinus anatumXXXXXXFlammulated owlXXXXXXOtus flammeoulusXXXXXXThree-toed woodpeckerXXXXXXStrix nebulosaXXXXXXColumbia sharp-tail grouseXXXXXXTympanuchus phasianellus columbianusXXXXXXNorthern goshawkXXXXXXXAccipiter gentillis							
Corynorthinus townsendii pallescensBirdsXXXXXXBald eagle*XXXXXXBoreal owlXXXXXXAegolius funereusX?XXXXGreater sage grouseX?XXXXCentrocercus urophasianusXXXXXXPregrine falconXXXXXXFalco peregrinus anatumXXXXXXFlammulated owlXXXXXXOtus flammeoulusXXXXXXThree-toed woodpeckerXXXXXXStrix nebulosaXXXXXXColumbia sharp-tail grouseXXXXXXTympanuchus phasianellus columbianusXXXXXXNorthern goshawkXXXXXXXAccipiter gentillis	Western big-eared bat	х	Х	х	х	х	х
Bald eagle * Haliaeetus leucocephalusxXXxxxBoreal owl Aegolius funereusxxxxxBoreal owl Aegolius funereusxxxxGreater sage grouse Centrocercus urophasianusx?xxxPeregrine falcon Flammulated owl Otus flammeoulusxXxxxxFlammulated owl Otus flammeoulusxXxxxxxThree-toed woodpecker Picoides tridactylusxXxxxxxGreat gray owl Strix nebulosaxXXxxxxNorthern goshawk Accipiter gentillisxXXxxxxReptiles/AmphibiansColumbia spotted frog *?xxxxxx	Corynorthinus townsendii pallescens						
Haliaeetus leucocephalus x x x Boreal owl Aegolius funereus x x x x Greater sage grouse Centrocercus urophasianus x ? x x x Peregrine falcon Falco peregrinus anatum x X x x x x Flammulated owl Otus flammeoulus x X X x x x Three-toed woodpecker Picoides tridactylus x X X x x x Great gray owl Strix nebulosa x X X x x x Northern goshawk x X X x x x x Columbia spotted frog * ? Columbia spotted frog * ?							
Boreal owl Aegolius funereus x x x x x Greater sage grouse Centrocercus urophasianus x ? x x x x Peregrine falcon Falco peregrinus anatum x X x x x x Flammulated owl Otus flammeoulus x X x x x x Three-toed woodpecker Picoides tridactylus x X x x x x Great gray owl Strix nebulosa x X x x x x x Northern goshawk x X x x x x x x Reptiles/Amphibians		х	Х	х	х	х	x
Aegolius funereusNormalNormalNormalGreater sage grouse Centrocercus urophasianusX?XXXXPeregrine falcon Falco peregrinus anatumXXXXXXXFlammulated owl Otus flammeoulusXXXXXXXXThree-toed woodpecker Picoides tridactylusXXXXXXXXGreat gray owl Strix nebulosaXXXXXXXXColumbia sharp-tail grouse Tympanuchus phasianellus columbianusXXXXXXXNorthern goshawk Accipiter gentiliisXXXXXXXXColumbia spotted frog *?YXXXXXX							
Greater sage grouse Centrocercus urophasianusx?xxxxxPeregrine falcon Falco peregrinus anatumxXXxxxxxFlammulated owl Otus flammeoulusxXXxxxxxFlammoulusxXXxxxxxThree-toed woodpecker Picoides tridactylusxXXxxxGreat gray owl Strix nebulosaxXxxxxColumbia sharp-tail grouse Tympanuchus phasianellus columbianusxXxxxNorthern goshawk Accipiter gentillisxXxxxxColumbia spotted frog *?xxxxx		х					х
Centrocercus urophasianusXXXXXPeregrine falconXXXXXXFalco peregrinus anatumXXXXXXFlammulated owlXXXXXXOtus flammeoulusXXXXXXThree-toed woodpeckerXXXXXXPicoides tridactylusXXXXXXGreat gray owlXXXXXXStrix nebulosaXXXXXXNorthern goshawkXXXXXXReptiles/Amphibians	· ·						
Peregrine falcon Falco peregrinus anatumXXXXXXXXFlammulated owl Otus flammeoulusXXXXXXXXXThree-toed woodpecker Picoides tridactylusXXXXXXXXXGreat gray owl Strix nebulosaXXXXXXXXXColumbia sharp-tail grouse Tympanuchus phasianellus columbianusXXXXXXXXNorthern goshawk Accipiter gentillisXXXXXXXXXColumbia spotted frog *? </td <td></td> <td>х</td> <td>?</td> <td>х</td> <td>х</td> <td>х</td> <td>х</td>		х	?	х	х	х	х
Falco peregrinus anatum Image: constraint of the system of the syste							
Flammulated owl Otus flammeoulusXXXXXXXXXThree-toed woodpecker Picoides tridactylusXXXXXXXXGreat gray owl Strix nebulosaXXXXXXXXColumbia sharp-tail grouse Tympanuchus phasianellus columbianusXXXXXXXNorthern goshawk Accipiter gentillisXXXXXXXXReptiles/Amphibians		х	Х	х	х	х	х
Otus flammeoulus Image: Constraint of the system of the							
Three-toed woodpecker x X X x		х	Х	х	х	х	х
Picoides tridactylus N N N Great gray owl Strix nebulosa x x x Columbia sharp-tail grouse Tympanuchus phasianellus columbianus x X x Northern goshawk Accipiter gentillis x X x x Reptiles/Amphibians - - - Columbia spotted frog * ? x x x			N N				
Great gray owl Strix nebulosa x x x Columbia sharp-tail grouse Tympanuchus phasianellus columbianus x x Northern goshawk Accipiter gentillis x X x x Reptiles/Amphibians		x	X	x	х	x	x
Strix nebulosa Image: Columbia sharp-tail grouse X Columbia sharp-tail grouse X X Tympanuchus phasianellus columbianus X X X Northern goshawk X X X X Accipiter gentillis X X X X Reptiles/Amphibians Image: Columbia spotted frog * Y X X							
Columbia sharp-tail grouse Tympanuchus phasianellus columbianus x x Northern goshawk x X x x x Accipiter gentillis x X x x x Reptiles/Amphibians x x x x x Columbia spotted frog * ? x x x		X					X
Tympanuchus phasianellus columbianus x X x <th< td=""><td></td><td></td><td> </td><td></td><td></td><td></td><td>v</td></th<>							v
Northern goshawk Accipiter gentillis x X x x x x Reptiles/Amphibians Image: Columbia spotted frog * ? Image: X x x x							×
Accipiter gentillis Image: Columbia spotted frog * Reptiles/Amphibians	Northern goshawk	×	X	×	×	×	×
Reptiles/Amphibians x x Columbia spotted frog * ? x x		^	~	^	^	^	^
Columbia spotted frog * ? x x x			<u> </u>				
Columbia spotted frog * ? x x x	Reptiles/Amphibians		<u> </u>				
		?		1	x	x	x
	Rana luteiuentris						

x = known distribution species and/or habitat

? = suspected or potential habitat

o = offsite impacts (e.g., downstream)

*The species listed in Table 3.13.1 have habitat within river corridors of at least one of the 86 eligible river segments. The species with an * are dependent on the river corridor for primary or secondary breeding, or winter habitat. Those species without an * are not river-dependent, i.e., they may use the river to obtain water, but are not dependent on it for part of their life cycle.

Environmental Consequences Introduction

There are two factors that run consistently through a discussion of comparing alternatives to designate suitable segments of wild, scenic and recreational streams. These are:

- 1. There will be no ground disturbing activities in determining suitability.
- 2. Designation of a stream segment as wild, scenic or recreational is another layer of protection for that segment.

Appendix VIII in the Wasatch-Cache Forest Plan, "Protection Standards for Eligible Wild and Scenic River Segments," lists standards to be applied for each designation. These standards are essentially the same for all five National Forests. They are:

Wild Rivers: No protection specifically for wildlife. Standards that regulate timber production, water supply, hydroelectric power, flood control, mining, road construction, agriculture, recreational development, structures, utilities and motorized travel all protect habitat and excessive intrusions into these river corridors.

Scenic Rivers: No protection specifically for wildlife. Standards that regulate timber production, water supply, hydroelectric power, flood control, mining, road construction, agriculture, recreational development, structures, utilities and motorized travel are identified but are somewhat less restrictive than those for wild rivers.

Recreational Rivers: Standards are less regulatory than with wild and scenic rivers but still somewhat restrictive. "Timber harvesting would be allowed under standard restrictions to protect the immediate river environment, water quality, scenic, wildlife, and other values."

Discussion

The decision being made does not include any ground disturbing activities. Some alternatives and stream segment classifications allow ground disturbing activities, but when they come out in an official project proposal they will be subject to site specific NEPA.

Alternative 1 – No action, maintain eligibility of all river segments.

All 86 river segments (840 miles) would continue to be managed as eligible for their potential inclusion into the National System, and the Forest Service would continue to use its existing authorities to protect free flow, water quality, recommended classification, and ORVs (see Table 3.1.2 for description of interim management). All Alternative 1 would provide the most protection to wildlife since all 86 segments (840 miles) would be managed as "eligible."

Alternative 2 – No rivers recommended.

In this alternative, a determination would be made that all 86 segments (840 miles) are found not suitable and released from Wild and Scenic River interim protection. Protection of river values would continue to be managed by existing laws and regulations and standards provided in Forest Plans. Alternative 2 would provide the least protection to wildlife since no stream segment would be identified as suitable and all eligible designations would be dropped.

Effects Common to Alternatives 3 through 7

In descending order of protection come Alternative 5 (50 segments, 530 miles), Alternative 6 (40 segments, 441 miles), Alternative 3 (43 segments, 370 miles), Alternative 7 (10 segments, 108 miles), and Alternative 4 (3 segments, 45 miles).

All terrestrial species can be affected by successional stages and age class in a vegetation community. Any change in vegetation diversity, juxtaposition, or age class will be beneficial to some species and a detriment to others. Big game is affected the least because of mobility and how they use variations in vegetation (hiding cover, thermal cover, and foraging). Many species (game and non-game) have adapted, to some degree, in the same way. Migratory birds may be the least adapted. Ground nesting migratory birds prefer an abundance of grasses, forbs, and shrubs to help hide nests and make little use of areas without ground cover. Canopy nesting birds may pay little attention to ground cover but are tied to canopies, canopy cover and their height above the ground. Management indicator species (MIS) are listed by Forest are found in Table 3.13.2 (terrestrial species only). With no ground disturbing activities there is no change expected in population trends for any terrestrial species. Aquatic species are discussed in Section 3.5 – Fish and Other Aquatic Species and plant species is discussed in Section 3.4 – Botanical Resources section of this document.

Federally listed species and Forest Service sensitive species are listed by Forest in Table 3.13.3 (terrestrial species only). It has been determined that there will be no effect/no impact on terrestrial TES species because there are no ground disturbing activities proposed in this action. Determinations for aquatic and botanical species will be discussed in their appropriate sections of this document. All will be covered in the biological evaluation and biological assessment.

Protection of an area from ground disturbing activities allows the area to proceed through natural successional stages and leads to mature and old age classes of vegetation favoring species that prefer mature and old age classes. Whether protected or not, catastrophic natural events such as fire, flood, wind, and disease can affect succession and age class diversity within vegetation types in all stages of succession.

3.14 Cumulative Effects Analysis ____

"Cumulative impact" is the impact on the environment which results from the incremental impact of the action when added to other past, present, and reasonably foreseeable future actions regardless of what agency (Federal or non-Federal) or person undertakes such other actions. Cumulative impacts can result from individually minor but collectively significant actions taking place over a period of time (§ 1508.7, CEQ Regulations).

Decisions as a result of this National Environmental Policy Act (NEPA) process could combine with other past, present, and reasonably foreseeable future actions to produce cumulative impacts to resources within the National Forests in Utah. During the eligibility process, Forests worked with other surrounding Federal agencies (where applicable). As the Forest Service moved forward into this NEPA process, the BLM and the State of Utah became cooperating agencies.

Assessing the cumulative impacts of designation involved the following assumptions:

- Wild and scenic river management actions are restricted to National Forest System lands in Utah, Colorado, and Wyoming managed by the National Forests in Utah.
- Portions of the river corridor under nonfederal ownership or management would be excluded.
- Congressional action to include rivers in the National Wild and Scenic River System would not affect the use of private property.
- Designation does not open nonfederal lands to public access. The right to buy and sell property will not be affected.
- Ongoing management actions currently being implemented would occur on National Forest System lands in which the river corridors are located.

In March 1999, the St. George Field Office completed their Record of Decision and Resource Management Plan (USDI BLM 1999). In February 2000, the Grand Staircase-Escalante National Monument completed their Approved Management Plan Record of Decision (USDI BLM 2000). In September 2008, the Monticello Field Office completed its Proposed Resource Management Plan and Final Environmental Impact Statement, but has not signed a final decision. It is possible that when the BLM approves the final decision for the Monticello Field Office that the Preferred Alternative and determination of suitability may differ from what is presented in Appendix B. However, this is the best available data. In October 2008, the Kanab Field Office, Moab, Price, Richfield, and Vernal Field Offices

of the BLM completed their Record of Decisions and Approved Resource Management Plans (USDI BLM 2008). Appendix B has a list of rivers considered by the Grand Staircase-Escalante National Monument and Kanab, Moab, Monticello, Price, Richfield, St. George, and Vernal Field Offices (BLM) and a determination of suitability or eligibility.

The Grand Staircase-Escalante National Monument (BLM) considered wild and scenic rivers in the Grand Staircase-Escalante National Monument Management Plan (effective February 2000). The GSENM found five segments eligible and suitable on BLM land. At that time, eight stream segments on the Dixie National Forest were found eligible for a suitability analysis and potential recommendation by the interagency planning process that included the Grand Staircase Escalante National Monument (BLM) and the Glen Canyon National Recreation Area (National Park Service). The eligibility results of this process are found within the Grand Staircase Escalante National Monument Plan and Final Environmental Impact Statement, which can be found on the web at: http://www.ut.blm.gov/monument/planning-index.php.

In addition to the BLM, there are National Park Service (NPS) lands located in Utah that could find segments eligible and/or suitable. Two National Park Service units in Utah have completed Wild and Scenic River suitability determinations during their General Management Plan process. They are Natural Bridges National Monument and Zion National Park. Those river segments are listed in Appendix B.

Some of the Forest Service's eligible river segments are adjacent to or have State of Utah and Utah School and Institutional Trust Land Administration (SITLA) Lands in between eligible portions of segments. There are no rivers being recommended as eligible on these State lands.

The Nationwide Rivers Inventory (NRI) is a listing of more than 3,400 free-flowing river segments in the United States that are believed to possess one or more "outstandingly remarkable" natural or cultural values judged to be of more than local or regional significance. Under a 1979 Presidential Directive, and related Council on Environmental Quality procedures, all federal agencies must seek to avoid or mitigate actions that would adversely affect one or more NRI segments. The Team reviewed the NRI list and made a table of river segments that are eligible and being studied in this NEPA process (see project record - Barker 2007). For the complete list, see the NRI website, available on the web at: http://www.nps.gov/ncrc/programs/rtca/nri/index.html.

The Wild and Scenic Rivers Team also reviewed the NRI list for Wyoming and Colorado for the Roc Creek (Montrose County, Colorado) and West Fork Smiths Fork (Uinta County, Wyoming) river segments. These were not on the NRI list and will not be discussed further under cumulative effects.

The Wild and Scenic Rivers Team reviewed the BLM and NPS tables in Appendix B of this document and Appendix A – Suitability Evaluation Reports of this document, and the National Rivers Inventory (Barker 2007) and developed Table 3.14.1. The table lists all segments determined to be eligible on National Forest System lands in Utah that may connect or lie adjacent to other public lands and whether or not they will be discussed further.

Table 3.14.1. Eligible river segments on National Forest System lands in Utah, which agency they
connect or lie adjacent to, and whether they will be analyzed further in this section.

Eligible National Forest River Segment	River Mile Segment Description	BLM	NPS	Will these segments be discussed further?
Ashley NF				
Ashley Gorge Creek	 0-9.09 Ashley NF 	Vernal FO - Not Eligible.	N/A.	No
	• 9.09-10.16 BLM			
Green River	 0-5 Ashley NF 	Vernal FO – Eligible and	Multiple - Eligible.	Yes, but only portion
	• 5-7 DWR, State of Utah	Suitable Upper Green		connected to Ashley
* Note – The Green River	(south side of river) and	River – Between Little		National Forest (Vernal

Eligible National Forest River Segment	River Mile Segment Description	BLM	NPS	Will these segments be discussed further?
is considered eligible across multiple Federal	Ashley NF (north side) • 7-12.6 BLM (south	Hole and Utah state line.		FO) will be analyzed - State of Utah, BLM, NPS
boundaries (i.e., NPS, BLM) throughout the State	side) Ashley NF (north side)	Moab FO – Suitable.		, , , = =
of Utah, but only on the Ashley NF for this process.	300)	Price FO – Suitable.		
Lower Dry Fork	 0-4.6 Ashley NF 4.6-5.6 Private land 5.6-7.35 BLM 	Vernal FO - Not Eligible.	N/A.	No
Dixie NF				
Death Hollow Creek	0-9.6 Dixie NF (from headwaters to forest boundary). Segment flows from Dixie NF to GSENM.	GSENM - Eligible and Suitable.		Yes - BLM
Mamie Creek	0-2 Dixie NF (from headwaters to Forest boundary (Box-Death Hollow Wilderness Boundary)	GSENM - Eligible and Suitable.		Yes - BLM
North Fork Virgin River *Note East Fork Virgin River, North Fork Virgin River, and Virgin River being considered across multiple Federal boundaries (i.e., BLM, NPS) and in Arizona and	0-9.6 Dixie NF (from headwaters to forest boundary).	Kanab FO - North Fork Virgin River Eligible and Suitable. • Segment 48-49 Section 31 - 33 (northeast of Zion NP). St. George FO – BLM managed portion of Zion NP.	Zion NP – Eligible and Suitable.	Yes - BLM, NPS
Nevada.				
Fishlake NF		Mach Field Office Not		No
Cottonwood Canyon *Located on Dixie NF, but administered by Fishlake NF	0-6.3 *Dixie NF (flows from Dixie NF to GSENM)	Moab Field Office – Not Suitable. GSENM - Eligible, but not Suitable.		No
Fish Creek	0-17 Fishlake NF (from its point or origin to confluence with clear creek)	Richfield FO – Not Suitable.		No
Slickrock Canyon *Located on Dixie NF, but administered by Fishlake NF	0-1.6 *Dixie NF (flows from *Dixie NF to GSENM)	GSENM - Eligible and Suitable.		Yes - BLM
Steep Creek *Located on Dixie NF, but administered by Fishlake NF	0-5.3 *Dixie NF 5.3-5.6 GSENM 5.6-7.6 *Dixie NF	GSENM - Eligible and Suitable.		Yes - BLM
The Gulch *Located on Dixie NF, but administered by Fishlake NF	0-2.1 *Dixie NF (flows from *Dixie NF to GSENM)	GSENM - Eligible and Suitable.		Yes - BLM
Manti-La Sal NF				
Hammond Canyon	 0-7.2 Manti-La Sal NF 7.2-7.6 Tribal land 7.6-8.2 Manti-La Sal NF 8.2-8.3 Tribal land 8.3-10.7 Manti-La Sal NF 	Monticello FO - Not Eligible.		Yes - Tribal Land
Huntington Creek	0-16.01 Manti-La Sal NF mixed with private land	16.01-18.34 BLM mixed with private land. The BLM Price Field Office has coordinated with the Manti-La Sal NF and agrees with their		No, In a meeting prior to establishing eligible rivers, the Manti-La Sal and Price Field Office agreed on an ending point for Huntington

Eligible National Forest River Segment	River Mile Segment Description	BLM	NPS	Will these segments be discussed further?
		preliminary determination that Huntington Creek is eligible for Wild and Scenic River Designation. The BLM defers to the Forest Service for determinations of eligibility and suitability on these lands.		Creek. Since there was little BLM land involved, the BLM asked the Forest to analyze this segment. Nineteen miles of this segment, which includes BLM and National Forest System lands has been analyzed in direct and indirect effects. Therefore, it won't be analyzed in the cumulative effects section.
Chippean Canyon & Allen Canyon	 0-9.6 Manti-La Sal NF mixed with private land 9.6-14.6 Private land 14.6-14.7 BLM 	Monticello FO - Not Eligible.		No
Lower Dark Canyon	0-41.2 Manti-La Sal NF	Monticello FO – Eligible and Suitable. • Forest boundary to Glen Canyon NRA below Young's Canyon		Yes - BLM
Wasatch-Cache				
Beaver Creek: South boundary of State land to confluence with Logan River	 0-2.5 Wasatch-Cache NF 2.5-3.1 Utah State Land (SITLA) 	¹ / ₄ mile corridor on SITLA at beginning of segment.		Yes – State of Utah Land
Boundary Creek: source to confluence with East Fork Bear River	 0-3.8 - Wasatch-Cache NF 3.8-4.3 – Utah State land, administered by Boy Scouts of America 			Yes – State of Utah Land
Logan River: Idaho state line to confluence with Beaver Creek	 0-0.6 Wasatch-Cache NF 0.6-1.7 Private Land 1.7-5.6 Wasatch-Cache NF 5.6-5.8 Utah State Land (SITLA) 5.8-5.9 Wasatch-Cache NF 5.9-6.2 Utah State Land (SITLA) 			Νο
Temple Fork: source to confluence with Logan River	0-6.3 Wasatch-Cache NF * Utah State Land within ¼ mile buffer			Yes – State of Utah Land

Cumulative Effects Analysis Area

The cumulative effects analysis area is composed of the Forest Service's eligible river segments and those eligible and/or suitable segments being considered by other Federal agencies for designation that lie within the river segment or river corridor and connect directly to the eligible river segment. This section also briefly discusses the river segments that have Tribal or State of Utah lands within or adjacent to the Forest Service's eligible river segments.

The Green River and North Fork Virgin River National Park Service (NPS) eligible segments are outside of the cumulative effects analysis area, therefore, they will not be discussed further under the NPS context. They will be discussed where river segments located on National Forest System lands connect

directly to BLM segments.

Cumulative Effects to BLM River Segments

The Green River, Death Hollow Creek, Mamie Creek, North Fork Virgin River, Slickrock Canyon, Steep Creek, The Gulch, and Lower Dark Canyon are BLM river segments that connect to or lie adjacent or within eligible river segments being considered on National Forests in Utah. Table 3.14.2 displays a summary of mileage, classification, and ORV and which Forest Service action alternative they are currently in.

Table 3.14.2. A d	escription of mileage,	classific	ation, ORVs, a	nd alternatives for	river segm	ents
eligible on both U	JSFS and BLM lands.					
						-

River Segment	River Mile Segment Description	Miles	Classification	ORVs	County	Found Suitable in USFS Alternative
Green River (USFS Ashley NF)	 0-5 Ashley NF 5-7 Ashley NF (north side) 7-12.6 BLM (south side) Ashley NF (north side) 	13	Scenic	Scenic, Recreational, Fish, Wildlife, Historic, Cultural	Daggett	3, 5, 6, 7
Green River (BLM - Vernal Field Office)	 Upper Green River Between Little Hole and Utah state line. 	22	Scenic	Scenic, Recreational, Fish and Wildlife Habitat, Cultural	Uintah	
Death Hollow Creek (USFS Dixie NF)	0-9.6 Dixie NF (from headwaters to forest boundary). Segment flows from Dixie NF to GSENM.	10	Wild	Scenic, Recreational	Garfield	3, 5, 6, 7
Death Hollow Creek (BLM GSENM)	GSENM Boundary to (T34S, R3E, S3) to Mamie Creek (T34S, R3E, S36).	9.9	Wild	High scenic quality, part of ONA, southwestern willow flycatcher habitat, prehistoric sites, dinosaur tracks, and riparian areas.	Garfield	
Mamie Creek (USFS Dixie NF)	0-2 Dixie NF (from headwaters to Forest boundary (Box-Death Hollow Wilderness Boundary)	2	Wild	Scenic, Recreational	Garfield	3, 5, 7
Mamie Creek and west tributary (BLM GSENM)	GSENM Boundary to (T34S, R3E, S16) to Escalante River (T35S, R4E, S10).	9.2	Wild	High scenic quality, part of ONA, high recreational use, natural bridge, fish and wildlife habitat, prehistoric and historic sites including an historic mail trail, and riparian area.	Garfield	
North Fork Virgin River (USFS Dixie NF)	0-9.6 Dixie NF (from headwaters to forest boundary).	1	Scenic	Scenic/Geologic, Recreational	Kane	3, 5, 6, 7
North Fork Virgin River (BLM GSENM and Kanab Field Office)	Kanab FO - North Fork Virgin River • Segment 48-49 Section 31-33 (northeast of Zion NP)	Kanab FO – 2.2	Wild	Scenic, Wildlife, Recreational	Kane	
Slickrock Canyon (USFS Dixie NF) *Located on Dixie NF,	0-1.6 *Dixie NF (flows from *Dixie NF to GSENM)	2	Wild	Scenic, Recreational, Cultural, Ecological	Garfield	5

River Segment	River Mile Segment Description	Miles	Classification	ORVs	County	Found Suitable in USFS Alternative
but administered by Fishlake NF						
Slickrock Canyon (BLM GSENM)	GSENM boundary (T33S, R5E, S22) to Deer Creek (T33S, R5E, S33)	2.8	Wild	High quality scenery, recreational values, prehistoric sites, and riparian areas.	Garfield	
Steep Creek (USFS Dixie NF) *Located on Dixie NF, but administered by Fishlake NF	 0-5.3 *Dixie NF 5.3-5.6 GSENM 5.6-7.6 *Dixie NF 	7	Wild	Scenic, Recreational, Ecological	Garfield	(4 miles Alt 3), 5
Steep Creek (BLM GSENM)	GSENM boundary (T33S, R5E, S24) to The Gulch (T34S, R5E, S12).	6.4	Wild	High quality scenery, recreational values, and riparian areas	Garfield	
The Gulch (USFS Dixie NF) *Located on Dixie NF, but administered by Fishlake NF	0-2.1 *Dixie NF (flows from *Dixie NF to GSENM)	2	Recreational	Scenic, Recreational, Cultural	Garfield	3, 5
The Gulch 1 (BLM GSENM)	GSENM boundary (T32S, R6E, S32) to Burr Trail Road (T34S, R5E, S13)	11	Wild	High quality scenery, outstanding recreation, natural arch, peregrine falcon habitat, riparian area, and petrified wood	Garfield	
The Gulch 2 (BLM GSENM)	Along Burr Trail Road to T34S, R5E, S13	0.6	Recreational	Same	Garfield	
The Gulch 3 (BLM GSENM)	Below Burr Trail Road to Escalante River (T35S, R5E, S36)	13	Wild	Same	Garfield	
Lower Dark Canyon (USFS Manti-La Sal NF)	0-41.2 Manti-La Sal NF	41	Wild	Cultural	San Juan	5, 6
(Lower) Dark Canyon (BLM Monticello FO)	Dark Canyon • Forest boundary to Glen Canyon NRA below Young's Canyon.	6.4	Wild	Scenic, Recreation, Wildlife	San Juan	

Effects Common to All Alternatives

State or Tribal lands occur adjacent or within the following river corridors: the Green River, Hammond Canyon, Beaver Creek, Boundary Creek, and Temple Fork. Designation of a Wild, Scenic, and/or Recreational river could cumulatively impact State of Utah lands or Tribal Nation lands with split estates because designation of a Wild and Scenic River could lead to no surface occupancy or no leasing of Federal land for ¼ mile on each side of the center of the river segment. The inability to lease or develop Federal lands may make it unfeasible to lease or develop adjacent State or Tribal lands. However, other activities could continue of those lands where the State of Utah or Tribal Governments own both surface and the estate below ground, regardless of a Wild, Scenic, or Recreational designation on National Forest System lands thus leaving them relatively unaffected.

Alternative 1 – No action, maintain eligibility of all river segments.

Under the No Action Alternative, all 86 river segments (840 miles) would continue to be managed as

eligible for their potential inclusion into the National System, and the Forest Service would continue to use its existing authorities to protect free flow, water quality, recommended classification, and ORVs. This would include those eight segments in the cumulative effects analysis area: Green River, Death Hollow Creek, Mamie Creek, North Fork Virgin River, Slickrock Canyon, Steep Creek, The Gulch, and Lower Dark Canyon. Refer to Table 3.1.2 for a description of interim management. Management would continue to be in accordance with existing laws and regulations and Forest Plans. If Alternative 1 is selected, regardless of future BLM decisions, the eligible river segments on National Forest System lands will continue to be protected and managed by the Forest Service.

In this alternative, no Comprehensive River Management Plan would be created to protect ORVs, so coordination between agencies would not necessarily occur.

On approximately 10 miles of segments classified as Wild not in a designated Wilderness area, mineral leasing and claims would continue as there would be no withdrawal from mineral entry. For most segments there are no Bureau of Reclamation Withdrawals and there would be no dramatic change in ecological resources, as this resource would be managed as per Forest Plan standards. For Huntington Creek and the Green River where there are existing BOR withdrawals, the potential for dam enlargement and other water projects continues to exist. These projects could dramatically change the ability to protect river values.

Alternative 2 – No rivers recommended.

Under this alternative, a determination is made that all 86 river segments (840 miles) are not suitable and released from Wild and Scenic River interim protection, including those eight segments in the cumulative effects analysis area: Green River, Death Hollow Creek, Mamie Creek, North Fork Virgin River, Slickrock Canyon, Steep Creek, The Gulch, and Lower Dark Canyon. Protection of river values would revert to the direction provided in the underlying Forest Plans for the area, and existing laws and regulations. Choosing this alternative would not in itself initiate any changes to river segments nor would it provide any additional protection.

Over time, without designation, dams and other water projects could be approved for some segments, depending on area management standards, possibly resulting in the creation of reservoirs and associated facilities. If reservoirs are developed on some of the main rivers such as Huntington Creek, the change would be dramatic. The change could be from a moving river and associated canyon and riparian areas, to a flat water reservoir. Values associated with rivers would be greatly affected, as would the values on adjoining river segments managed by the BLM.

Seventeen segments (52 miles) will not be affected by water development projects or other activities. Segments would be managed as per land management plan objectives and existing laws and regulations. Segments without water resource development potential, or in extremely rugged, inaccessible areas, may remain undeveloped. Additionally, approximately 400 miles of eligible river segments are located in Wilderness and Research Natural Areas will generally remain unaffected.

Alternative 3 – Recommend rivers that best represent Utah ORVs while having the least affect on existing or reasonably foreseeable future water resources projects and other developmental activities.

Under this alternative, the Forest Service would find suitable all segments listed in Chapter 2, Table 2.2.1. Direct and indirect effects to that list of rivers have been analyzed by resource area in Chapter 3. Alternative 3 would include the following six river segments in the cumulative effects analysis area: Green River, Death Hollow Creek, Mamie Creek, North Fork Virgin River, Steep Creek (4 miles only), and The Gulch. On all segments under this alternative, Congressional action would protect segments from all federally assisted water development projects that would adversely affect a river's free flowing condition, water quality, recommended classification, and ORVs, and require that a comprehensive river management plan within three years of designation.

The **Green River** is currently eligible and classified as Scenic by the Vernal Field Office (BLM) and the Ashley National Forest. The BLM has also recommended it as suitable in their Record of Decision and Resource Management Plan (USDI BLM 2008). If the USFS and BLM find the Green River suitable, it would protect 35 miles (13 miles USFS and 22 miles BLM). It would also protect the following ORVs: Scenic, Recreational, Fish, Wildlife, Historic, Cultural (USFS) and Scenic, Recreational, Fish and Wildlife Habitat, Cultural (BLM). This river segment would be located in both Daggett (USFS) and Uintah (BLM) Counties, and essentially stretch from the Ashley NF below Flaming Gorge Dam to the Utah State line.

The Green River has one road right of way and other right of ways (see Section 3.9). Although the Green River has an existing BOR withdrawal, there are no reasonably foreseeable future water resources projects or activities that would impact the river segment. If both the BLM and Forest Service found this segment suitable, it would protect 35 miles of the ORVs listed in the previous paragraph. In addition, both agencies would continue to protect free-flow and water quality which could result in long-term beneficial impacts to plants, wildlife, and aquatic species.

The Green River is considered eligible across multiple Federal boundaries (i.e., NPS, BLM) throughout the State of Utah, but the segment is only being analyzed on the Ashley National Forest. The Green River has a total of 565 additional miles (outside the cumulative effects analysis area) being considered in the State of Utah. If both the BLM and the Forest Service find this segment suitable, it could possibly result in one of the larger river segment systems in the State of Utah.

Death Hollow Creek is currently eligible and classified as Wild and by both the USFS and the GSENM (BLM). The BLM has also determined it is suitable (USDI BLM 2000). If the USFS and BLM find Death Hollow Creek suitable, it would protect 19.9 miles (10 miles USFS and 9.9 miles BLM). It would also protect the following ORVs: Scenic, Recreational (USFS) and High scenic quality, part of ONA, southwestern willow flycatcher habitat, prehistoric sites, dinosaur tracks, and riparian areas (BLM). It is located in Garfield County and would stretch from its headwaters on the Dixie NF to Mamie Creek (T34S, R3E, S36) on the GSENM.

There are no reasonably foreseeable future water resources projects, mineral activities, or rights of ways that would impact the river segment. If both the BLM and Forest Service found this segment suitable, it would protect 19.9 miles of the ORVs listed in the previous paragraph. In addition, both agencies would continue to protect free-flow and water quality which could result in long-term beneficial impacts to plants, wildlife, and aquatic species.

Mamie Creek is currently eligible and classified as Wild by the GSENM (BLM) and USFS. The BLM has also determined it is suitable (USDI BLM 2000). If the USFS and BLM find Mamie Creek suitable, it would protect 11.2 miles (2 miles USFS and 9.2 miles BLM). It would also protect the following ORVs: Scenic, Recreational, (USFS) and High scenic quality, part of ONA, high recreational use, natural bridge, fish and wildlife habitat, prehistoric and historic sites including an historic mail trail, and riparian area (BLM). It is located in Garfield County and would stretch from its headwaters on the Dixie NF to the Escalante River (T35S, R4E, S10) on the GSENM.

There are no reasonably foreseeable future water resources projects, mineral activities, or rights of ways that would impact the river segment. If both the BLM and Forest Service found this segment suitable, it

would protect 11.2 miles of the ORVs listed in the previous paragraph. In addition, both agencies would continue to protect free-flow and water quality which could result in long-term beneficial impacts to plants, wildlife, and aquatic species.

North Fork Virgin River is currently eligible and classified as Wild by the Kanab Field Office (BLM), Wild and Recreational by Zion National Park, and Scenic by the Dixie National Forest. It is also recommended as suitable by the Kanab Field Office in their Record of Decision and Approved Management Plan (USDI BLM 2008) and Zion National Park in their General Management Plan (USDI NPS 2001). The North Fork Virgin River would stretch from its headwaters on the Dixie NF to the Forest boundary (1 mile), exclude approximately 7 miles of private property and BLM lands, include 2.2 miles located in Section 31-33 on the BLM lands (Kanab Field Office), and include 18 miles located at the northeast corner of Zion National Park. If the USFS, BLM, and NPS find North Fork Virgin River suitable, it would protect 21.2 miles (1 mile USFS, 2.2 miles BLM, and 18 miles NPS). It would also protect the following ORVs: Scenic, Geologic, Recreational (USFS) and Scenic, Wildlife, Recreational (BLM). It is located in Kane County and would stretch from its headwaters on the Dixie NF to the Forest boundary and include Segment 48-49 Section 31-33 (northeast of Zion NP) located on the BLM (Kanab Field Office).

There is a potential coal reserve on the North Fork Virgin River. There are no reasonably foreseeable future water resources projects or rights of ways that would impact the river segment. If both the BLM and Forest Service found this segment suitable, it would protect 3.2 miles of the ORVs listed in the previous paragraph. In addition, both agencies would continue to protect free-flow and water quality which could result in long-term beneficial impacts to plants, wildlife, and aquatic species.

The East Fork Virgin River, North Fork Virgin River, and Virgin River are being considered across multiple Federal boundaries (i.e., BLM, NPS) and in Arizona and Nevada. The Virgin River (including North and East Forks) has an additional 104 miles outside of the cumulative effects analysis area being considered in Utah. The Virgin River is also being considered in Arizona and 106 miles in Nevada. If Congress decides to add this to the National Wild and Scenic River System, it could quite possibly result in one of the larger river segments in the State of Utah.

Steep Creek is currently eligible and classified as Wild by the GSENM (BLM) and the USFS. The BLM has also determined it is suitable (USDI BLM 2000). If the USFS and BLM find Steep Creek suitable, it would protect 10.4 miles (4 miles only for this alternative USFS and 6.4 miles BLM). It would also protect the following ORVs: Scenic, Recreational, Ecological (USFS) and High quality scenery, recreational values, and riparian areas (BLM). It is located in Garfield County and would include segments on the Dixie NF and a segment from the GSENM boundary (T33S, R5E, S24) to The Gulch (T34S, R5E, S12).

There are no reasonably foreseeable future water resources projects, mineral activities, or rights of ways that would impact the river segment. If both the BLM and Forest Service found this segment suitable, it would protect 10.4 miles of the ORVs listed in the previous paragraph. In addition, both agencies would continue to protect free-flow and water quality which could result in long-term beneficial impacts to plants, wildlife, and aquatic species.

The Gulch is currently eligible and classified as Wild and Recreational by the GSENM (BLM) and Recreational by the USFS. The BLM has also determined it is suitable (USDI BLM 2000). If the USFS and BLM find The Gulch suitable, it would protect 26.6 miles (2 miles USFS and 24.6 miles BLM). It would also protect the following ORVs: Scenic, Recreational, Cultural (USFS) and High quality scenery, outstanding recreation, natural arch, peregrine falcon habitat, riparian area, and petrified wood (BLM). It is located in Garfield County and would stretch from (T32S, R6E, S28) on the Dixie NF to the GSENM

boundary (T33S, R6E, S32) and include The Gulch 1, 2, and 3 segments to the Escalante River (T35S, R5E, S36).

There are no reasonably foreseeable future water resources projects, mineral activities, or rights of ways that would impact the river segment. If both the BLM and Forest Service found this segment suitable, it would protect 26.6 miles of the ORVs listed in the previous paragraph. In addition, both agencies would continue to protect free-flow and water quality which could result in long-term beneficial impacts to plants, wildlife, and aquatic species.

Segments not found suitable would be released from Wild and Scenic River interim protection and effects similar to Alternative 2 may occur.

Alternative 4 – Recommend rivers that best represent Utah ORVs that could be adversely affected by existing or reasonably foreseeable future water resources projects and other developmental activities.

In a meeting prior to establishing eligible rivers, the Manti-La Sal and Price Field Office agreed on an ending point for Huntington Creek. Since there was little BLM land involved, the BLM asked the Forest to analyze this segment. Nineteen miles of Huntington Creek, which includes BLM and National Forest System lands has been analyzed in direct and indirect effects. Therefore, it won't be analyzed in the cumulative effects section.

Alternative 5 – Recommend rivers with low cost for management that are consistent with other Federal wild and scenic studies and which have limited negative impact to community economic development.

Under this alternative, the forest would find suitable all segments listed in Table 2.2.3. Direct and indirect effects to that list of rivers have been analyzed by resource area in Chapter 3. This would include eight segments in the cumulative effects analysis area, including: Green River, Death Hollow Creek, Mamie Creek, North Fork Virgin River, and The Gulch (see analysis under Alternative 3), and Slickrock Canyon, Steep Creek, and Lower Dark Canyon. On all segments under this alternative, Congressional action would protect segments from all federally assisted water development projects that would adversely affect a river's free flowing condition, water quality, recommended classification, and ORVs, and require that a comprehensive river management plan within three years of designation.

Steep Creek is currently eligible and classified as Wild by the GSENM (BLM) and the USFS. The BLM has also determined it is suitable (USDI BLM 2000). If the USFS and BLM find Steep Creek suitable, it would protect 13.4 miles (7 miles USFS and 6.4 miles BLM). It would also protect the following ORVs: Scenic, Recreational, Ecological (USFS) and High quality scenery, recreational values, and riparian areas (BLM). It is located in Garfield County and would include segments on the Dixie NF and a segment from the GSENM boundary (T33S, R5E, S24) to The Gulch (T34S, R5E, S12).

There are no reasonably foreseeable future water resources projects, mineral activities, or rights of ways that would impact the river segment. If both the BLM and Forest Service found this segment suitable, it would protect 13.4 miles of the ORVs listed in the previous paragraph. In addition, both agencies would continue to protect free-flow and water quality which could result in long-term beneficial impacts to plants, wildlife, and aquatic species.

Slickrock Canyon is currently eligible and classified as Wild by the GSENM (BLM) and the USFS. The BLM has also determined it is suitable (USDI BLM 2000). If the USFS also finds Steep Creek suitable, it would protect 4.8 miles (2 miles USFS and 2.8 miles BLM). It would also protect the following ORVs:

Scenic, Recreational, Cultural, Ecological (USFS) and High quality scenery, recreational values, prehistoric sites, and riparian areas (BLM). It is located in Garfield County and would stretch from (T33S, R5E, S9) on the Dixie NF to Deer Creek on the GSENM (T33S, R5E, S33).

There are no reasonably foreseeable future water resources projects, mineral activities, or rights of ways that would impact the river segment. If both the BLM and Forest Service found this segment suitable, it would protect 4.8 miles of the ORVs listed in the previous paragraph. In addition, both agencies would continue to protect free-flow and water quality which could result in long-term beneficial impacts to plants, wildlife, and aquatic species.

Lower Dark Canyon is currently eligible and classified as Wild by the Monticello Field Office (BLM) and the USFS (USDI BLM 2008). If the USFS and BLM find Lower Dark Canyon suitable, it would protect 47.4 miles (41 miles USFS and 6.4 miles BLM). It would also protect the following ORVs: Cultural (USFS) and Scenic, Recreation, Wildlife (BLM). It is located in San Juan County and would include a segment on the Manti-La Sal NF and the Youngs Canyon to Glen Canyon National Recreation Area on the BLM.

There are no reasonably foreseeable future water resources projects, mineral activities, or rights of ways that would impact the river segments. If both the BLM and Forest Service found this segment suitable, it would protect 47.4 miles of the ORVs listed in the previous paragraph. In addition, both agencies would continue to protect free-flow and water quality which could result in long-term beneficial impacts to plants, wildlife, and aquatic species.

Segments not found suitable would be released from Wild and Scenic River interim protection and effects similar to Alternative 2 may occur.

Alternative 6 – Recommend river segments recognized by public groups that represent a diversity of river systems in Utah and those that face future threats.

Under this alternative, the forest would find suitable all segments listed in Chapter 2, Table 2.2.4. Direct and indirect effects to that list of rivers have been analyzed by resource area in Chapter 3. This would include four segments in the cumulative effects analysis area, including: Green River, Death Hollow Creek, North Fork Virgin River (see cumulative effects analysis under Alternative 3), and Lower Dark Canyon (see cumulative effects analysis under Alternative 5).

Segments not found suitable would be released from Wild and Scenic River interim protection and effects similar to Alternative 2 may occur.

Alternative 7 - Recommend river segments that reflect the broad range of public comments and emphasize specific suitability factors.

Under this alternative, the forest would find suitable all segments listed in Chapter 2, Table 2.2.5. Direct and indirect effects to that list of rivers have been analyzed by resource area in Chapter 3. This would include four segments in the cumulative effects analysis area, including: Green River, Death Hollow Creek, Mamie Creek, and North Fork Virgin River (see cumulative effects analysis under Alternative 3).

Segments not found suitable would be released from Wild and Scenic River interim protection and effects similar to Alternative 2 may occur.

3.15 Short-term Uses and Long-term Productivity _

NEPA requires consideration of "the relationship between short-term uses of man's environment and the maintenance and enhancement of long-term productivity" (40 CFR 1502.16). As declared by the Congress, this includes using all practicable means and measures, including financial and technical assistance, in a manner calculated to foster and promote the general welfare, to create and maintain conditions under which man and nature can exist in productive harmony, and fulfill the social, economic, and other requirements of present and future generations of Americans (NEPA Section 101).

Forest management, practiced under either federal or state standards, ensures that short-term resource activities do not significantly impair the land's long-term productivity. However, in some cases, implementation of the alternatives could impede short-term resource yields, such as water developments, and oil and gas. See Sections 3.12 – Water Resources and Water Developments and Section 3.6 – Mineral Resources for an in depth description of effects by alternative.

3.16 Unavoidable Adverse Effects

None of the alternatives result in use or modification of a resource (ground disturbance); therefore, there would be no unavoidable adverse effects. If a river segment is designated, individual comprehensive river management plans would address mitigation actions to reduce any environmental problems along the recommended river segments.

3.17 Irreversible and Irretrievable Commitments of Resources

Irreversible commitments of resources are those that cannot be regained, such as the extinction of a species or the removal of mined ore. None of the alternatives result in use or modification of a resource; therefore, there would be no irreversible commitment of resources. Designation of a river segment could protect threatened, endangered, or sensitive fish, wildlife, and plants and eligible or listed historic properties from becoming irreversibly lost due to dam construction.

Irretrievable commitments are those that are lost for a period of time such as the temporary loss of timber productivity in forested areas that are kept clear for use as a power line rights-of-way or a road. Implementation of the alternatives may eliminate or reduce the management of some resources, while increasing management opportunities of others.

In the six action alternatives, there is the potential for some level of irretrievable loss of reasonably foreseeable future water development for those rivers recommended for designation. Designation of a river clearly precludes future dam construction. Several of the rivers have been identified in the past for potential projects at specific sites, the Forest Service has determined that there are reasonably foreseeable projects that could affect 45 miles of river segments. Alternatives 1, 2, and 7 would have the least impact to the irretrievable loss of future options for water development. Alternative 3 would have a moderate impact and Alternative 5 would have a slight impact on the irretrievable loss of future options for water development. Alternatives 4 and 6 would have the most impact.

The withdrawal of lands from mineral entry for Wild rivers is an irretrievable commitment (subject to valid existing rights) if a given river is ultimately designated as Wild and the area is not already withdraw from mineral entry. Alternatives 1 and 2 would have no irretrievable commitment of resources because no Wild rivers found suitable. If designated, 4.3 miles (approximately 1,376 acres) of Fish Creek classified as Wild and located in a Research Natural Area on the Fishlake National Forest would have an irretrievable loss of mineral entry. There would be no impact to river segments with a Wild classification that have been withdrawn from mineral entry previously due to a Wilderness Area designation and

subject to existing, valid rights. Alternatives 3, 5, and 7 would have the largest irretrievable commitment because a portion of Fish Creek (4.3 miles) would be withdrawn from mineral entry if determined suitable.

3.18 Environmental Justice

Executive Order 12898, Federal Actions to Address Environmental Justice in Minority Populations and Low-Income Populations, and Departmental Regulation 5600-2 direct federal agencies to integrate environmental justice considerations into federal programs and activities. Environmental justice means that, to the greatest extent practicable and permitted by law, all populations are provided the opportunity to comment before decisions are rendered on, are allowed to share in the benefits of, are not excluded from, and are not affected in a disproportionately high and adverse manner by, government programs and activities affecting human health or the environment. Implementation of any of the alternatives will be consistent with this Order and will not have a discernible effect on minorities, American Indians, women, or the civil rights of any United States Citizen. Nor will it have a disproportionate adverse impact on minorities or low-income individuals. No civil liberties will be affected. Public involvement and comment was sought and incorporated into this document. The Forest Service has considered all public input from individuals or groups regardless of age, race, income status, gender, or other social/economic characteristics. (See project record – scoping letters/DEIS letters).

Executive Order 12898 also directs agencies to consider patterns of subsistence hunting and fishing when an agency action may affect fish or wildlife. While the decision resulting from this analysis may alter the amount of access in the project area provided by the National Forests in Utah, the decision would not alter opportunities for subsistence hunting by Native American tribes. Native American tribes holding treaty rights for hunting and fishing on the National Forests in Utah were provided an opportunity to comment on the proposal. (See project record – scoping letters/DEIS letters).

Based on experience with similar projects, none of the alternatives would substantially affect minority or low-income individuals, women, or civil rights.

CHAPTER 4

CONSULTATION AND COORDINATION

CHAPTER 4. CONSULTATION AND COORDINATION

4.1 Preparers and Contributors

The Forest Service consulted the following individuals, Federal, State, and local agencies, tribes and non-Forest Service persons during the development of this environmental impact statement:

Contributor	Education/Experience	Contribution
Cathy Kahlow	B.S. Recreation Resources Management; 24 years of Forest Service experience	Team Leader
Amy C. Barker	B.S. Forestry, 12 years experience with Forest Service	Planning Specialist (NEPA)
Lisa Perez	M.P.A Public Affairs, 8 years experience with the Forest Service	Writer/Editor
Molly Hanson	B.A. Resource Management, M.S. Geography, 7 years experience with Forest Service	Hydrologist/Writer/Editor
Val Payne	B.S. Game Management, 21 years NEPA experience	State of Utah
Kenton Call	Masters Public Policy (MPP) - Environmental Policy and Dispute Resolution, B.A. Political Science, 6 years experience	Public Affairs

CORE ID TEAM MEMBERS:

EXTENDED ID TEAM MEMBERS:

Contributor	Education/Experience	Contribution
Dave Myers	B.S. Range Management,	Utah Forest Supervisors' Liaison
	28 Years with Forest Service	
Teresa Rhoades	B.S. Environmental Studies/Geography,	GIS Support
	M.S. Geography/ GIS and Remote	
	Sensing; 15 years with the Forest Service	
Kathy Paulin	B.S. in Biology, MS in Wildlife Ecology,	Ashley Representative
	19 years with the Forest Service	
Nick Glidden	B.S. Recreation Resource Management,	Dixie Representative
	M.S. Forestry (Recreation), 8 years	
	experience with Forest Service	
Frank Fay	B.S. Forestry, 23 years experience with	Fishlake Representative
	Forest Service	
Ann King	M.S. Outdoor Recreation, 17 years	Manti-La Sal Representative
	experience with the Forest Service	
Reese Pope	B.S. Forest Management, M.S. Soils, 3	Uinta Representative
	years experience with Bureau of Indian	
	Affairs, 28 years experience with the	
	Forest Service	
Julie Hubbard	B.S. Forest Recreation; 29 years with the	Wasatch-Cache Representative
	Forest Service	
Tim Garcia	B.S. Forest Management, 19 years	State/FS Coordination
	service with USFS	

Lisa Machnik	B.A. Recreation and Leisure Studies; M.S. Parks, Recreation, and Tourism Management; Ph.D. Recreation Resource Management; 1 year experience with the Forest Service	Social Economist
Adam Shaw	M.P.A. Environmental Policy, B.S. Geography; 5 years experience with Forest Service	Suitability Evaluation Support
Michael Duncan	B.S. Botany, 9 years with Forest Service	Botanist
Paul Cowley	B.S. Fish and Wildlife Management, M.S. Fisheries; 19 years with the Forest Service	Fisheries Biologist
Richard Williams	B.S. Wildlife; 35 years with the Forest Service	Wildlife Biologist
Tom Flanigan	B.A. Anthropology, M.A. Anthropology; 11 years experience as Archaeologist, 7 years with Forest Service	Historical/Cultural Resources Specialist

4.2 Distribution of the Environmental Impact Statement

This environmental impact statement has been distributed to individuals who specifically requested a copy of the document. In addition, copies have been sent to the following Federal agencies, federally recognized tribes, Sate and local governments, and organizations representing a wide range of views regarding Wild and Scenic Rivers.

FEDERAL AGENCIES			
U.S. Department of Interior	U.S. Department of Agriculture		
Bureau of Indian Affairs	APHIS PPD/EAD		
Bureau of Land Management	National Agricultural Library		
Bureau of Reclamation	Natural Resources Conservation Service		
National Park Service			
Fish and Wildlife Service			
Office of Environmental Policy and			
Compliance			
CUP Completion Act Office			
U.S. Environmental Protection Agency	U.S. Army Engineer		
Office of Federal Activities	Northwestern Division		
Region 8	South Pacific		
U.S. Department of Energy	Federal Highway Administration		
Office of NEPA Policy and Compliance	Utah, Colorado, and Wyoming		
Federal Aviation Administration	U.S. Coast Guard		
Advisory Council on Historic Preservation			
TRIBAL GOVERNMENTS			
Band of Shoshone Nation	Navajo Nation		
Confederated Tribes of Goshute	Northern Ute		
Reservations			
Eastern Shoshone Tribe	Northwestern Band of Shoshoni Tribe		
Hopi Tribe	Paiute Indian Tribe of Utah		
Kaibab Paiute Tribe	Skull Valley Band of Goshute Indians		
Kanosh Band of Paiutes	Ute Indian Tribe		
Koosharem Band of Paiutes			

STATE AND LOCAL GOVERNMENTS

••••••••••••	
Governors	
Governor Bill Ritter, Colorado	Governor Jon M. Huntsman, Utah
Governor Dave Freudenthal, Wyoming	
Utah Congressional Delegation	
Congressman Rob Bishop	Senator Robert F. Bennett
Congressman Jim Matheson	Senator Orrin G. Hatch
Congressman Chris Cannon	
Wyoming Congressional Delegation	
Senator Michael B. Enzi	Congresswoman Barbara Cubin
Senator John A. Barrasso	Representatives Owen Petersen and Allen M. Jaggi
Colorado Congressional Delegation	
Congressman John Salazar	Senator Ken Salazar
Senator Wayne Allard	
Utah State Government	
Department of Natural Resources	Division of Water Resources
Department of Transportation	Division of Water Rights, State Engineer
Division of Forestry Fire and State Lands	Natural Resources Coordinating Committee
Division of Indian Affairs	Office of Planning and Budget
Division of Oil, Gas and Mining	Public Lands Policy Coordination Office
Division of Parks and Recreation	School and Institutional Trust Lands
	Administration
Division of State History Society	Utah Attorney Generals
Division of Wildlife Resources	Utah State Historic Preservation Office
Division of Water Quality	
Wyoming State Government	
Department of Transportation	State Engineer's Office
Historical Preservation Office	Wyoming Capitol City Coordinator
Office of Federal Land Policy	
Utah Counties	
Box Elder County	Summit County
Cache County	Tooele County
Carbon County	Uintah County
Daggett County	Utah County
Duchesne County	Wasatch County
Emery County	Washington County
Garfield County	Weber County
Grand County	Bear River Association of Governments
Kane County	Five County Association of Governments
Millard County	Mountainland Association of Governments
Piute County	Six County Association of Governments
Salt Lake County	Southeastern Association of Local
	Governments
Sanpete County	Uinta Basin Association of Governments
San Juan County	Wasatch Front Regional Council Association
	of Governments
Sevier County	
Wyoming Counties	
Lincoln County	Uinta County
Sweetwater County	
Colorado Counties	
Montrose County	

CHAPTER 5

REFERENCES AND GLOSSARY

CHAPTER 5. REFERENCES AND GLOSSARY

5.1 References

This section provides a list of references used for the EIS.

Alta Fen Pilot Project Background. (2004 Copyright Date). [Homepage of Salt Lake County, Water Resources Planning and Restoration, Water Quality], [Online]. Available: <u>http://www.waterresources.slco.org/html/TMDLstudies/wqAltaFen.html</u>.

Bear River Basin Water Plan, Final Report, September 2001, prepared for the Wyoming Water Development Commission, by Forsgren Associates Inc., Anderson Consulting Engineers, Inc., Leonard Rice Engineers, Inc., BBC Research and Consulting.

Box Elder County, Utah. (11/7/2007 Last Update). [Homepage of Box Elder County], [Online]. Available: <u>http://www.boxeldercounty.org/</u>.

Burr, S.; Reiter, D.; Zeitlin, J; Keith, J; Jakus, P.; Larse, J. 2007. Draft Final Report Wild and Scenic River Study. Institute for Outdoor Recreation and Department of Economics, Utah State University.

Burr, S.; Reiter, D.; Zeitlin, J.; Keith, J.; Jakus, P.; Larse, J. 2008. Final Report Wild and Scenic River Study. Institute for Outdoor Recreation and Department of Economics, Utah State University.

Cache County, Utah. (11/7/2007 last update). [Homepage of Cache County], [Online]. Available: <u>http://www.cachecounty.org/</u>.

Call, K. 2006. Comprehensive Evaluation Report: Social and Economic Dixie and Fishlake National Forests, September 2006.

Carbon County, Utah. (11/7/2007 last update). [Homepage of Carbon County], [Online]. Available: <u>http://www.carboncountyutah.com/</u>.

Colorado Department of Health and Environment, Water Quality Control Commission. 2007. Regulation 34 - Classifications and Numeric Standards for San Juan River and Dolores River Basins, last amended 2/12/2007, effective 7/1/07. Available: <u>http://www.cdphe.state.co.us/regulations/wqccregs/34_0207ts.pdf</u>.

Colorado Division of Water Resources, Office of the State Engineer. (November 2006). Vision, Mission, Strategy. [Online]. Available: <u>http://water.state.co.us/org/strategicplan.pdf</u>.

Council on Environmental Quality. 1992. Regulations for Implementing the Procedural Provisions of the National Environmental Policy Act. 40 CFR Parts 1500-1508. [Online]. Available: <u>http://ceq.eh.doe.gov/nepa/regs/ceq/toc_ceq.htm</u>. [Accessed June 1, 2007].

Daggett County, Utah. (11/7/2007 last update). [Homepage of Daggett County], [Online]. Available: <u>http://www.daggettcounty.org/index.asp</u>.

Departmental Decision, February 27, 1909; see Bureau of Reclamation Blue Book, Vol. 1, p. 46, Note 33.

Duchesne County, Utah. (11/7/2007 last update). [Homepage of Duchesne County], [Online]. Available:

http://www.duchesnegov.net/index.html.

EDCUTAH: Economic Development Corporation of Utah. County Profiles. [Online]. Available: <u>http://www.edcutah.org/datacenter/publications/countyprofiles.php</u>.

Emery County, Utah. (Nov 7, 2007 last update). [Homepage of Emery County], [Online]. Available: <u>http://www.emerycounty.com/index.htm</u>.

Federal Energy Regulatory Commission. (Last update August 11, 2005). [Online]. Available: <u>http://www.ferc.gov/about/ferc-does.asp</u>. [Accessed August 15, 2007].

Federal Land Policy Act 1976, As Amended, Compiled by the U.S. Department of Interior, Bureau of Land Management and Office of the Solicitor, Washington, D.C. [Online]. Available: <u>http://www.blm.gov/flpma/FLPMA.pdf</u>.

Forest Service Handbook 1909.12 Chapter 80, Land Management Planning Handbook, Wild and Scenic River Evaluation, Department of Agriculture, Forest Service, January 31, 2006.

Green River Basin Water Planning Process, Final Report, February 2001, prepared for the Wyoming Water Development Commission, Basin Planning Program, by States West Water Resources Corporation.

Interagency Wild and Scenic Rivers Coordinating Council. Available: http://www.rivers.gov/index.html.

Interagency Wild and Scenic Rivers Coordinating Council. 2001. Developing costs for administration of Forest Service administered wild and scenic rivers – July 10, 2001.

Interagency Wild and Scenic Rivers Coordinating Council. 2004. Estimated costs of wild and scenic rivers program – V. 091104.

Kane County, Utah. (11/7/2007 last update). [Homepage of Kane County], [Online]. Available: <u>http://kane.utah.gov/</u>

Life History and Analysis of Endangered, Threatened, Candidate, Sensitive and Management Indicator Species of the Fishlake National Forest. (Version 2.0 December 12, 2002). [Online]. Available: http://www.fs.fed.us/r4/fishlake/publications/Life History/v2/index.shtml.

Marsh, Gary G. 2006. A compendium of questions and answers relating to wild and scenic rivers. Technical Report of the Interagency Wild and Scenic Rivers Coordinating Council. Washington, DC. 2006 (updated).

Montrose County, Colorado. (11/7/2007 last update). [Homepage of Montrose County], [Online]. Available: <u>http://www.co.montrose.co.us/index.cfm</u>.

National Forest Management Act (1976) and Forest Service policy (FSH 2609.25 and FSM 2670 and FSM 2609) Utah Department of Workforce Services. County and Statewide Information. [Online]. Available: <u>http://jobs.utah.gov/jsp/wi/utalmis/gotoCounties.do</u>. [Retrieved 9/4/2007].

Piute County, Utah. (11/7/2007 last update). [Homepage of Piute County], [Online]. Available: <u>http://www.piute.org/</u>.

Preliminary Draft Narrows SDEIS, Section 3.11 of the preliminary draft Narrows SDEIS (In preparation),

U.S. Department of Interior, Bureau of Reclamation. Email to Molly Hanson from Beverly Heffernan, received August 9, 2007.

Rule R317-2. Standards of Quality for Waters of the State, as in effect on September 1, 2007. [Online]. Available: <u>http://www.rules.utah.gov/publicat/code/r317/r317-002.htm#T4</u>.

Safe Drinking Water Act, EPA website. [Online]. Available: <u>http://www.epa.gov/safewater/sdwa/basicinformation.html</u>. [Accessed 10/25/2007].

Salt Lake County, Utah. (11/7/2007 last update). [Homepage of Salt Lake County], [Online]. Available: <u>http://www.slco.org/</u>.

San Juan County, Utah. (11/7/2007 last update). [Homepage of San Juan County], [Online]. Available: <u>http://www.sanjuancounty.org/</u>.

Sanpete County, Utah. (11/7/2007 last update). [Homepage of Sanpete County], [Online]. Available: <u>http://sanpetecounty.org/</u>.

Sevier County, Utah. (11/7/2007 last update). [Homepage of Sevier County], [Online]. Available: <u>http://www.sevierutah.net/</u>.

State of Utah. (7/19/2007 last update). Utah Code Annotated. Title 63, Chapter 38d Governors Office of Planning and Budget (63-38d-401 (8)(a)(b)). [Online]. Available: http://le.utah.gov/%7Ecode/TITLE63/htm/63_17007.htm. [Accessed September 1, 2007].

Stynes, D. J. 2005. Social Science Research Review: Economic Significance of Recreational Uses of National Parks and Other Public Lands. Department of Interior.

Summit County, Utah. (11/7/2007 last update). [Homepage of Summit County], [Online]. Available: <u>http://www.co.summit.ut.us/</u>.

TMDL Water Quality Study of the Virgin River Watershed, September 20, 2004, prepared by: Tetra Tech, Inc., Water Resources and TMDL Center, for the Utah Department of Environmental Quality, Division of Water Quality. [Online]. Available: http://www.waterquality.utah.gov/TMDL/Virgin River Watershed TMDL.pdf.

Total Maximum Daily Load for Dissolved Zinc in Little Cottonwood Creek, prepared for: Utah Division of Water Quality by: Shepherd Miller 3801 Automation Way, Suite 100, Fort Collins, Colorado 80525. March 2002. Available: <u>http://www.waterquality.utah.gov/TMDL/Little_Cottonwood_Creek_TMDL.pdf</u>.

Uinta River, Deep Creek and Dry Gulch Creek TMDLs for Total Dissolved Solids, prepared by: Tetra Tech, Inc., for: United States Environmental Protection Agency Region 8, State of Utah, Department of Environmental Quality, and Ute Indian Tribe. [Online]. Available: http://www.waterquality.utah.gov/TMDL/Uinta River Watershed TMDL.pdf.

Uintah County, Utah. (11/7/2007 last update). [Homepage of Uintah County], [Online]. Available: <u>http://www.co.uintah.ut.us/</u>.

University of Utah Center for Public Policy & Administration Survey of Local Government Finances. [Online]. Available: <u>http://www.cppa.utah.edu</u>. [Retrieved 9/4/2007].

US Census. (n.d.). Quickfacts. [Online]. Available: <u>http://quickfacts.census.gov/qfd/states/49000.html</u>. [Retrieved 9/10/2007].

USDA Forest Service, Ashley National Forest. 1986. Ashley National Forest Land and Resource Management Plan. (p. II-18, II-22, A-43 to A-45).

USDA Forest Service, Ashley National Forest. 1989. Forest Plan Amendment #07.

USDA Forest Service, Ashley National Forest. 2002. National Visitor Use Monitoring Results, August 2002.

USDA Forest Service, Ashley National Forest. 2005. Final Eligibility Determination of Wild and Scenic Rivers, July 2005.

USDA Forest Service, Code of Federal Regulations. 2002. Title 36, Part 228-Minerals, revised July 1, 2002.

USDA Forest Service, Dixie National Forest. 1986. Dixie National Forest Land and Resource Management Plan. (p. II-48).

USDA Forest Service, Dixie National Forest. 2004. National Visitor Use Monitoring Results (August 2004).

USDA Forest Service, Fishlake National Forest. 1986. Fishlake National Forest Land and Resource Management Plan. (p. II-24).

USDA Forest Service, Fishlake National Forest. 2003. National Visitor Use Monitoring Results (August 2003).

USDA Forest Service, Fishlake and Dixie National Forests. 2004. Wild and Scenic River Evaluation, December 2004.

USDA Forest Service, Fishlake and Dixie National Forests. 2007. Wild and Scenic River Eligibility Evaluation. April 2007.

USDA Forest Service, Fishlake and Dixie National Forests. 2007. Wild and Scenic River Eligibility Evaluation. June 2007.

USDA Forest Service, Manti-La Sal National Forest. 1986. Land and Resource Management Plan.

USDA, Forest Service, Manti-La Sal National Forest. 2002. National Visitor Use Monitoring Results (August 2002).

USDA Forest Service, Manti-La Sal National Forest. 2003. Final Eligibility Determination of Wild and Scenic Rivers of Rivers, March 2003.

USDA Forest Service, Manti-La Sal National Forest. 2003. Supplement to the Manti-La Sal National Forest Final Eligibility Determination of Wild and Scenic Rivers Report (March 2003).

USDA Forest Service, Manti-La Sal National Forest. 2006. Reevaluation of Eligible River Segments on the Monticello Ranger District (2006).

USDA Forest Service, Manti-La Sal National Forest. 2007. Re-evaluation of Eight River Segments on the Monticello Ranger District (June 2007).

USDA Forest Service, Uinta National Forest. 1998. Final Inventory of Rivers on the Uinta National Forest Eligible for Inclusion in the National Wild and Scenic Rivers System, January 1998.

USDA, Forest Service, Uinta National Forest. 2002. National Visitor Use Monitoring Results (August 2002).

USDA Forest Service, Uinta National Forest. 2003. Uinta National Forest Land and Resource Management Plan Revision, May 2003. (p. 2-1, 2-24, 3-7, 3-23, 3-21, 3-25, 3-39 to 3-42, 4-2 to 4-3, 5-11 to 5-12, 5-23, 5-48 to 5-49, 5-59, 5-74 to 75, 5-85, D-2, F-8, F-14).

USDA Forest Service, Wasatch-Cache National Forest. 1999. DRAFT Inventory of Rivers on the Wasatch-Cache National Forest Eligible for Inclusion in the National Wild and Scenic Rivers System, January 1999.

USDA Forest Service, Wasatch-Cache National Forest. 2003. Revised Forest Plan Wasatch-Cache National Forest, February 2003. (p. 2-15, 2-16, 4-15, 4-65, 4-66, 4-123, 4-145, 4-146, 4-159, 4-185, 4-186, 4-197 to 4-198, IX-3, IX-4, VIII-1 to VIII-6).

USDA, Forest Service, Wasatch-Cache National Forest. 2004. National Visitor Use Monitoring Results (August 2004).

USDA Forest Service; USDI Bureau of Reclamation. 1996. Wild and Scenic River Review in the State of Utah, Process and Criteria for Interagency Use, an Interagency Whitepaper. July 1996.

USDI Bureau of Land Management. 11/3/2006. BLM_MAP_SOLID_MINERALS, Land and Resources Project Office. [Online] Available: <u>http://www.geocommunicator.gov/GeoComm/index.shtm</u>.

USDI Bureau of Land Management. 10/30/2006. BLM_MAP_OIL_AND_GAS, Land and Resources Project Office. [Online] Available: <u>http://www.geocommunicator.gov/GeoComm/index.shtm</u>.

USDI Bureau of Land Management, Grand Staircase-Escalante National Monument. 1998. Grand Staircase-Escalante National Monument (GSENM), Appendix 4, Wild and Scenic River Eligibility.

USDI Bureau of Land Management, Grand Staircase-Escalante National Monument. 2000. Grand Staircase-Escalante National Monument approved management plan record of decision, [Online]. Available: <u>http://www.ut.blm.gov/monument/planning-monument-plan.php</u>. [Accessed September 1, 2007]. (p. 61, 94 to 110).

USDI Bureau of Land Management, Kanab Field Office. 2007. Draft Resource Management Plan. (p. AG5 to AG 12).

USDI Bureau of Land Management, Kanab Field Office. 2008. Proposed Resource Management Plan and Final Environmental Impact Statement. (p. 251 to255, 3-102 to 3-103).

USDI Bureau of Land Management, Kanab Field Office. 2008. Record of Decision and Approved Management Plan. October 2008. (p. 119 to 123).

USDI Bureau of Land Management, Moab Field Office. 2007. Draft resource management plan and environmental impact statement, [CD]. BLM-UT-PL-07-004-1610. (p. 2-39 to 2-42, 3-134 to 3-135, 4-500 to 4-501, 4-508 to 4-509).

USDI Bureau of Land Management, Moab Field Office. 2008. Proposed Resource Management Plan and Final Environmental Impact Statement. (p. 2-39 to2-44).

USDI Bureau of Land Management, Moab Field Office. 2008. Record of Decision and Approved Resource Management Plan. October 2008. (p. 111 to 114).

USDI Bureau of Land Management, Monticello Field Office. 2004. Eligible rivers for suitability study in the wild and scenic process. (p. 15-16, 21, 23-26, 29, 31-33).

USDI Bureau of Land Management, Monticello Field Office. 2008. Proposed Resource Management Plan and Final Environmental Impact Statement. (p. 1-21 to 1-22, 2-64 to 2-71, 2-157 to 2-159).

USDI Bureau of Land Management, Price Field Office. 2004. Draft resource management plan and draft environmental impact statement. DES 04-35. [Online]. Available: <u>http://www.blm.gov/ut/st/en/fo/price/planning/Resource_Management_Plan/Draft_EIS.html</u>. [Accessed September 1, 2007]. (p. 1-13, 3-57 to 3-58, 4-9, Appendix 3).

USDI Bureau of Land Management, Price Field Office. 2008. Proposed Resource Management Plan and Final Environmental Impact Statement. (p. 2-124 to 2-141).

USDI Bureau of Land Management, Price Field Office. 2008. Record of Decision and Approved Resource Management Plan. October 2008. (p. 143 to 145).

USDI Bureau of Land Management, Richfield Field Office. Draft resource management plan / draft environmental impact statement. (Appendix 2, p. A2-2, Appendix 3, p. A3-1).

USDI Bureau of Land Management, Richfield Field Office. 2008. Proposed Resource Management Plan and Final Environmental Impact Statement. (p. 2-105 to 2-113).

USDI Bureau of Land Management, Richfield Field Office. 2008. Record of Decision and Approved Resource Management Plan. October 2008. (p. 51).

USDI Bureau of Land Management, St. George Field Office. 1999. Record of Decision and Resource Management Plan. March 1999. (p. 2.57 to 2.61, Appendix 6, p. A6.1 to A6.3).

USDI Bureau of Land Management, Vernal Field Office. 2005. Vernal resource management plan – Draft environmental impact statement, [Online]. Available: <u>http://www.blm.gov/rmp/ut/vernal/</u> [Accessed September 1, 2007]. (p. 2-1, 3-84 to 3-85, 4-210 to 214).

USDI Bureau of Land Management, Vernal Field Office. 2008. Proposed Resource Management Plan and Final Environmental Impact Statement. (p. 2-67 to 2-71, 4-437 to 4-440).

USDI Bureau of Land Management, Vernal Field Office. 2008. Record of Decision and Approved Resource Management Plan. October 2008. (p. 122 to 124).

USDI Bureau of Land Management and Office of the Solicitor. The Federal Land Policy and Management Act of 1976 *As Amended*, October 2001, Washington, D.C. [Online]. Available:

http://www.blm.gov/flpma/FLPMA.pdf.

USDI Bureau of Reclamation. 1995. Narrows Final Environmental Impact Statement.

USDI National Park Service. Last update June 17, 2004. Utah Segments, [Online]. Available: <u>http://www.nps.gov/ncrc/programs/rtca/nri/states/ut.html</u>. [Accessed September 19, 2007].

USDI National Park Service. Last update September 4, 2007. Nationwide Rivers Inventory, [Online]. Available: <u>http://www.ncrc.nps.gov/rtca/nri/auth.html</u>. [Accessed August 15, 2007].

USDI National Park Service, Zion National Park. 2001. Zion National Park General Management Plan. (p. iii, 54, 57).

Utah Code, Title 19, Chapter 04, Safe Drinking Water Act. [Online]. Available: <u>http://www.le.state.ut.us/~code/TITLE19/19_04.htm</u>. [Accessed 10/25/2007].

Utah County, Utah. (11/7/2007 last update). [Homepage of Utah County], [Online]. Available: <u>http://www.utahcountyonline.org/index.asp</u>.

Utah Department of Environmental Quality, Division of Water Quality. Cottonwood Wash TMDL, (March 2002). Available: <u>http://www.waterquality.utah.gov/TMDL/Cottonwood_Wash_TMDL.pdf</u>.

Utah Department of Environmental Quality, Division of Water Quality. Surface Water Standards, (June 21, 2001). [Online]. Available: http://deq.state.wy.us/wqd/watershed/surfacestandards/Downloads/Standards/2-3648-doc.pdf.

Utah Department of Environmental Quality, Division of Water Quality. Utah's 2006 Integrated Report, Volume II (303d) List of Impaired Waters, (April 1, 2006). [Online]. Available: <u>http://www.waterquality.utah.gov/documents/Utah305b_2006Vol1_6-30-06.pdf</u>.

Utah Department of Environmental Quality, Division of Water Quality. Utah's 2006 Integrated Report Volume I: 305(b) Assessment. [Online]. Available: http://www.waterquality.utah.gov/documents/Utah305b 2006Vol1 6-30-06.pdf.

Utah Department of Environmental Quality. (Copyright 2007). [Homepage Division of Water Quality], [Online]. Available: <u>http://www.waterquality.utah.gov/TMDL/index.htm#addinfo</u>.

Utah Department of Natural Resources, Sevier River Basin. June 1999.

Utah Division of Wildlife Resources, Blue Ribbon Fisheries. [Online]. Available: <u>http://wildlife.utah.gov/blueribbon/</u>. [Accessed 9/11/07].

Utah Governor's Office of Planning and Budget. Demographic and Economic Analysis – Other Data. [Online]. Available: <u>http://www.governor.utah.gov/dea/OtherData.html</u>. [Retrieved 8/30/2007].

Utah Governor's Office of Planning and Budget. 2007 Economic Report to the Governor. [Online]. Available: <u>http://governor.utah.gov/dea/ERG/ERG/2007/2007ERG.pdf</u>. [Retrieved 9/4/2007].

Utah Governor's Office of Planning and Budget. 2007 Economic Summary. [Online]. Available: <u>www.governor.utah.gov/dea</u>. [Retrieved 9/12/2007].

Utah Governor's Office of Planning and Budget. Long Term Projections. [Online]. Available: <u>http://www.governor.utah.gov/dea/LongTermProjections.html</u>. [Retrieved 8/31/2007].

Utah Governor's Office of Planning and Budget (2003). People and the Forests: Socio-Economic Tools and Data for Forest Plan Revision. [Online]. Available: <u>http://www.planning.utah.gov/usfs.htm</u>. [Retrieved 9/12/2007].

Utah Population Estimates Committee. (2007). Economic Report to the Governor. [Online]. Available: <u>http://governor.utah.gov/DEA/2007AnnualUtahEconomicReview.pdf</u>. [Retrieved 9/11/2007].

Utah Rivers Council. (2007a). Private Land and Wild and Scenic Rivers – Fear Vs. Fact. [Online]. Available: <u>www.utahrivers.org</u>. [Retrieved 9/14/07].

Utah State BEARFACTS 1995-2005. [Online]. Available: <u>http://www.bea.gov/regional/bearfacts/stateaction.cfm?fips=49000&yearin=2005</u>. [Retrieved 9/10/2007].

Utah State Natural Resources Division of Parks & Recreation. 2003. State Comprehensive Outdoor Recreation Plan 2003.

Utah State Water Plan, Bear River Basin. January 2004. Prepared for the Utah Board of Water Resources, by the Division of Water Resources.

Utah State Water Plan, Cedar/Beaver Basin. April 1995. Utah Department of Natural Resources, Utah Division of Water Resources.

Utah State Water Plan, Kanab Creek/Virgin River Basin. August 1993. Utah Department of Natural Resources, Utah Board of Water Resources.

Utah State Water Plan, Sevier River Basin. June 1999. Utah Department of Natural Resources Division of Water Resources.

Utah State Water Plan, Southeast Colorado River Basin. October 2000. Utah Department of Natural Resources Division of Water Resources.

Utah State Water Plan, Uintah River Basin. December 1999. Utah Department of Natural Resources Division of Water Resources.

Utah State Water Plan, Utah Lake Basin. December 1997. Utah Department of Natural Resources Division of Water Resources.

Utah State Water Plan, Weber Basin, Public Review Draft, July 20, 2004. Prepared for the Utah Department of Natural Resources Division of Water Resources, by Todd Stonely.

Utah State Water Plan, West Colorado River Basin. August 2000. Utah Department of Natural Resources Division of Water Resources.

Utah State Water Plan, West Desert Basin. April 2001. Division of Water Resources Utah State Water Plan.

Wasatch County, Utah. (11/7/2007 last update). [Homepage of Wasatch County], [Online]. Available: <u>http://www.co.wasatch.ut.us/</u>.

Water Quality Control Commission, Colorado Department of Public Health and the Environment. Section 303d TMDL List, April 12, 2006. [Online]. Available: http://epa.gov/region08/water/tmdl/2006 CO%20303d%20List%20 %20EPA%20Action%20Letter.pdf.

Weber County, Utah. (11/7/2007 last update). [Homepage of Weber County], [Online]. Available: <u>http://www1.co.weber.ut.us/</u>.

Wild and Scenic Rivers. (8/16/2007 last update). [Homepage of Wild and Scenic Rivers System], [Online]. Available: <u>http://www.rivers.gov/</u>.

Wild and Scenic Rivers. (August 16, 2007 Last Update). Compendium of Questions and Answers [Homepage of Wild and Scenic Rivers System], [Online]. Available: <u>http://www.rivers.gov/publications/q-a.pdf</u>.

Wild and Scenic River Guide, Federal Register /Vol. 47, No 173/ Tuesday, September 7, 1982.

Wittington, Diana. Utah Field Office, U.S. Fish and Wildlife Service.

Williams, B.; Smith, M.; Rose, S. 1996. Conservation Agreement Avoids Listing of Virgin Spinedace. US Fish and Wildlife Service. Lakewood, Colorado news release February 6, 1996.

Woodcock, Ernest. 38 L.D. 349, see Bureau of Reclamation Blue Book, Vol. 1, p. 38, Note 2.

Wyoming Department of Environmental Quality. (June 21, 2001). Wyoming Surface Water Classification List. [Online]. Available: http://deg.state.wy.us/wqd/watershed/surfacestandards/Downloads/Standards/2-3648-doc.pdf.

Wyoming Department of Environmental Quality. 2006. 305(b) State Water Quality Assessment Report and 2006 303(d) List of Waters Requiring TMDLs, (2006). [Online]. Available: http://deq.state.wy.us/wqd/watershed/Downloads/305b/2006/2006_305b_.pdf.

5.2 Glossary

This section provides a glossary of definitions of terms used in the EIS.

Allotment: An area of land assigned to one or more livestock operators for grazing livestock.

<u>Alternatives</u>: Different ways of addressing the environmental issues and management activities considered in the environmental impact statement. These serve to provide the decision maker and the public a clear basis for choices among options.

<u>Aquatic habitat</u>: Habitat that is inundated by water with a frequency sufficient to support a prevalent form of aquatic life.

<u>Classification</u>: The process whereby designated rivers are classified as wild, scenic, and/or recreational according to criteria established in Section 2(b) of the Wild and Scenic Rivers Act.

Cultural resources: Those fragile and nonrenewable remains of human activities, occupations, and

endeavors as reflected in sites, buildings, structures, or objects. Cultural resources are commonly discussed as prehistoric or historic values.

Designation: The process whereby rivers are added to the national Wild and Scenic Rivers System by an act of Congress or by administrative action of the Secretary of the Interior with regard to state-designated rivers under Section 2(a)(ii) of the Wild and Scenic Rivers Act.

Economic impact: The change, positive or negative, in economic conditions that directly or indirectly result from an activity, project or program.

Ecosystem: A complex self-sustaining natural system which includes living and nonliving components of the environment and the circulation of matter and energy between organisms and their environment.

Eligibility: Qualification of a river for inclusion into the National wild and Scenic Rivers System through the determination (professional judgment) that is free-flowing and, with its adjacent land area, possesses at least one river-related value considered to be outstandingly remarkable.

Endangered Species Act of 1973 (as amended): Federal law to ensure that no federal action will jeopardize federally listed or proposed threatened or endangered species of plants or animals.

Ephemeral: Streams or drainages that flow in direct response to precipitation for a short period of time. The precipitation events are primarily summer storms or sudden spring snowmelt. The duration of flow is typically a day to a week. Ephemeral streams do not usually support riparian vegetation.

Existing right-of-way corridor: A parcel of land, with fixed limits or boundaries that is being used as the location for one or more rights-of-way.

Free-flowing: as applied to any river or section of a river, means existing or flowing in natural condition without impoundment, diversion, straightening, rip-rapping, or other modification of the waterway. The existence, however, of low dams, diversion works, and other minor structures at the time any river is proposed for inclusion in the national wild and scenic rivers system shall not automatically bar its consideration for such inclusion: Provided, That this shall not be construed to authorize, intend, or encourage future construction of such structures within components of the national wild and scenic rivers system (WSR Act, Section 16(b)).

Intermittent: Streams that flow for a longer period of time than ephemeral streams. The duration of flow is typically several months and is usually in response to spring snowmelt. Intermittent streams typically do not have surface flows of water during the winter and summer. However, many intermittent streams have riparian vegetation supported by the surface flows and shallow groundwater that is likely perennial.

Leasable minerals: Minerals such as coal, oil and gas, sodium, and all other minerals that may be acquired under the Mineral Leasing Act of 1920, as amended.

Locatable minerals: Any valuable mineral that is not saleable or leasable, including gold, silver, copper, tungsten, uranium, etc.

<u>Mineral material disposals</u>: Disposal of sand, building and decorative stone, gravel, pumice, clay and other mineral materials and petrified wood through permit or contract for salt or fee.

<u>Mineral withdrawal</u>: Closure of land to mining laws, including sales, leasing, and location, subject t valid existing rights.

Motorized travel: Travel in any motorized vehicle for recreation purposes; includes driving or riding in off-highway areas.

National Register of Historic Places: A list of districts, sites, structures, and objects significant in American history and culture maintained by the Secretary of the Interior.

National Wild and Scenic Rivers System: Established by the Wilderness Act of 1968 to protect rivers and their immediate environments that have outstanding scenic, recreational, geologic, fish and wildlife, historic, cultural, and other similar values and are preserved in free-flowing conditions.

Outstandingly Remarkable Values: Values among those listed in Section 1(b) of the Wild and Scenic Rivers Act: "scenic, recreational, geological, fish and wildlife, historical, cultural, or other similar values..." Other similar values which may be considered include ecological, biological, or botanical, paleontological, hydrological, scientific, or research values.

<u>Patent</u>: A government instrument (or deed) that conveys legal title for public land to an individual or another government entity.

Perennial: Streams that typically flow year-round. Perennial streams may have interrupted surface flow characterized by stream segments with flowing water or a series of pools between sections of dry to moist stream channel. Stream segments with interrupted flow are supported by perennial, shallow ground water. During drought, a perennial stream may go dry.

<u>Placer mining</u>: That form of mining in which the surface soil is washed for gold or other valuable minerals.

<u>**Preferred alternative:**</u> The alternative, in the environmental impact statement, which management has initially selected as offering the most acceptable resolution for the issues and concerns.

"Recreational" river areas: Those rivers or sections of rivers which are readily accessible by road or railroad, that may have some development along their shorelines, and that may have undergone some impoundment or diversion in the past. (Wild and Scenic Rivers Act, Section 2(b))

<u>Right-of-way</u>: The legal right for use, occupancy, or access across land or water areas for a specified purpose or purposes. Also the lands covered by such a rights.

<u>Riparian habitat</u>: Areas of land directly influences by permanent water and having visible characteristics, such as a vegetation type which reflects the presence of permanent surface or subsurface water.

<u>River</u>: a flowing body of water or estuary or a section, portion, or tributary thereof, including rivers, streams, creeks, runs, kills, rills, and small lakes. (WSR Act, Section 16(a))

<u>River segment/corridor</u>: The portion of the river segment and corridor authorized either by Congress or an agency for study and its immediate environment comprising a minimum area extending at least ¹/₄ mile fro each river bank. For designated rivers, the river and adjacent land within the authorized boundaries.

<u>"Scenic" river areas</u>: Those rivers, or sections of rivers that are free of impoundments, with shorelines or watersheds still largely primitive and shorelines largely undeveloped, but accessible in places by roads. (Wild and Scenic Rivers Act, Section 2(b))

Scoping Process: An early and open process for determining the scope of issues to be addressed and for identifying the significant issues related to a proposed action.

Suitability Evaluation Report: The report on the eligibility and suitability of a study river for the inclusion in the National Wild and Scenic Rivers System. Section 4(a) of the Wild and Scenic Rivers Act requires the Secretary of the Interior, or the Secretary of Agriculture—or both—to prepare and submit the report to the President. The President transmits the report with his recommendation(s) to the Congress.

<u>Wetlands</u>: Lands including swamps, marshes, bogs, and similar areas such as wet meadows, spring areas, river overflow areas, mud flats, and natural ponds.

Wild and Scenic River Act: National Wild and Scenic Rivers Act ("the Act") of 1968, as amended, Public Law 90-542 (16 U.S.C. 1271-87, et seq.).

<u>"Wild" river areas</u>: Those rivers or sections of rivers, which are free of impoundments and generally inaccessible except by trail, with watersheds or shorelines essentially primitive and waters unpolluted. These represent vestiges of America. (Wild and Scenic Rivers Act, Section 2(b)).

Withdrawal: The term "withdrawal" means withholding an area of Federal land from settlement, sale, location, or entry, under some or all of the general land laws, for the purpose of limiting activities under those laws in order to maintain other public values in the area or reserving the area for a particular public purpose or program; or transferring jurisdiction over an area of Federal land, other than "property" governed by the Federal Property and Administrative Services Act, as amended (40 U.S.C. 472) from one department, bureau or agency to another department, bureau or agency (Federal Land Management Policy Act (as amended), 1976).

CHAPTER 6

AGENCY RESPONSES TO PUBLIC COMMENT

CHAPTER 6. AGENCY RESPONSES TO PUBLIC COMMENT

6.1 Responses to Public Comment _____

A. Introduction _____

This section is divided into the following subsections: Background, Comment Analysis, Comment Response, and Additional Information.

The Forest Service has documented, analyzed, and responded to the public comments received on the Wild and Scenic River Suitability Study for National Forest System Lands in Utah Draft Environmental Impact Statement (DEIS). This Chapter describes comments received on the DEIS and provides the agency's response to those comments. This Chapter complies with section 40 CFR 1503.4, Response to Comments, of the National Environmental Policy Act (NEPA) regulations.

Background

During the public comment period on the DEIS running from December 7, 2007 to February 15, 2008, the public submitted approximately 2,558 separate pieces of input, called "responses." Of these, approximately 2,183 were form letters, while the remaining letters consisted of original responses or form letters with additional original text. Responses were received in a variety of forms including letters, faxes, e-mail, Web site responses, and public hearing comments.

Input received as comment on the Wild and Scenic River Suitability Study for National Forest System Lands in Utah DEIS was documented and analyzed by a government contractor, ICF Jones and Stokes, using a process developed and overseen by the U.S. Forest Service NEPA Services Group (NSG) / Content Analysis Team (CAT), a unit of the Washington Office Ecosystem Management Coordination branch. This content analysis process is designed to systematically manage large volumes of information while capturing the full range of public viewpoints and concerns. All submissions (letters, emails, faxes, and other types of input) are included in this analysis. The NSG conducts quality control on all products received before returning them to the Wild and Scenic Rivers Interdisciplinary Team.

Comment Analysis

Content analysis is a method developed by a specialized Forest Service unit, the NSG, for analyzing public comment. This method employs both qualitative and quantitative approaches. It is a systematic process designed to extract topics from each letter, evaluate similar topics from different responses, and identify specific topics of concern. Content analysis helps the interdisciplinary team organize, clarify, analyze, and be responsive to information the public provides to the agency.

The goals of the content analysis process are to:

- Ensure that every response is considered,
- Identify the concerns raised by all respondents,
- Represent the breadth and depth of the public's viewpoints and concerns as fairly as possible, and
- Present those concerns in such a way as to facilitate the Forest Service's consideration of comments.

Throughout the content analysis process, the content analysis team strives to identify all relevant concerns, not just those represented by the majority of respondents. Breadth and depth of comment are important. The content analysis process is not a vote-counting process. The process is designed to read each response, capture the meaning of each individual comment within that response, and provide that meaning to the interdisciplinary team and decision maker in a clear, understandable form.

Upon receipt of each response, each was assigned a unique identifier, and the type of respondent (individual, agency, elected official, etc.) and geographic origin was identified. Comment coders then read each response, highlighted substantive comments within each, and labeled each by subject area. From the 2,558 responses, NSG identified approximately 510 separate public comments in those responses.

Data entry personnel copied the highlighted comments verbatim into the database. Analysts organized them by topic, and divided them into separate, distinct public concern statements. They selected a representative variety of verbatim quotations from the database and displayed these after the concern statement. The NSG sent such concerns to Wild and Scenic Rivers Interdisciplinary Team of the Forest Service for review, action, and response.

The entire content analysis process described in this introduction is summarized in the document, *Utah National Forests Wild and Scenic Rivers Draft Environmental Impact Statement, Summary of Public Comment.* That document is located in the project record.

Comment Response

The Wild and Scenic Rivers Interdisciplinary Team reviewed the public concern statements along with the sample quotations, considered the concerns, evaluated whether they triggered a change in the environmental analysis, and drafted responses. For some concerns, they reviewed the original letters or other input to ascertain the full context for the concern statement.

The Wild and Scenic Rivers Interdisciplinary Team provided any recommendations for improvements to the DEIS analysis or documentation to the decision makers of the Forest Service for review, consideration, and action. The agency provided responses to approximately 435 consolidated concerns in this Chapter of the Final Environmental Impact Statement (FEIS).

In general, the agency responded in the following five basic ways to the public comments as prescribed in 40 CFR 1503.4 – "An agency preparing a final EIS shall assess and consider comments both individually and collectively, and shall respond by one or more of the means listed below, stating its response in the final statement. Possible responses are to:

1. *Modifying alternatives including the proposed action*. The Forest Service did not modify the proposed action which is to make preliminary recommendation of suitable additions to the National System from the 86 eligible river segments studied. However, following the collection of additional information from DEIS comments and further clarification of the definition of reasonably foreseeable water developments and other projects, the decision makers chose to modify Alternatives 3 and 4 as appropriate in 40 CFR 1503.4. This resulted in the movement of many river segments from Alternative 4 to Alternative 3.

2. Developing and evaluating alternatives not previously given serious consideration by the agency.

Prior to the release of the DEIS, the Forest Service added Alternative 6, which was brought forward by some conservation groups and analyzed in the DEIS. No new alternatives were brought fourth from the public during the DEIS comment period. The Forest Service considered but did not analyze in detail a

variety of added alternatives that public comments suggested as described in the DEIS on pages 2-15 to 2-18. The Forest Service did add one new alternative and considered it in detail in the FEIS. It is titled Alternative 7 – Recommend river segments that reflect the broad range of public comments and emphasize specific suitability factors.

3. *Supplementing, improving, or modifying the analyses.* The Forest Service improved its analyses in a large number of areas. Following the collection of additional data, and review of the DEIS comments, some of the updates were in the Section 3.12 - Water Resources and Water Developments, and Appendix A – Suitability Evaluation Reports.

4. *Making factual corrections.* The Forest Service made a number of factual and technical corrections. For example, in the FEIS it removed graphical errors, updated Section 3.12 – Water Resources and Water Developments, and updated Appendix A – Suitability Evaluation Reports.

5. *Explaining why the comments do not warrant further agency response, citing the sources, authorities, or reasons which support the agency's position and, if appropriate, indicate those circumstances which would trigger agency reappraisal or further response.* The public submitted several suggestions about national forest management in general, rather than this project in specific. This Chapter explains or summarizes in each resource section those comments, and why it was not necessary for the agency to analyze or respond to them in further detail. Usually the comments referred to an option or alternative considered but not analyzed in detail, as explained at the end of Chapter 2 (DEIS, pages 2-15 to 2-18). In addition, some comments clearly did not refer to the DEIS or wild and scenic rivers. In most cases, this Chapter explained that these were outside the scope of the analysis.

Additional Information

Chapter 1 of FEIS contains Section 1.10 – Public Involvement that summarizes the public involvement activities that occurred during the scoping and DEIS public comment period. That summary sets the stage for this Chapter of the FEIS – Agency Responses to Public Comment.

Following each public concern is a list of number(s) that corresponds to the Utah National Forests Wild and Scenic Rivers Draft EIS, Summary of Public Comment.

Preceding each chapter of the FEIS is a new section titled, "Summary of Changes between Draft and Final EIS." For convenience, it summarizes the main changes in the analysis and documentation that the agency made between the DEIS and the FEIS in response to public comment and other new information.

B. Public Involvement _

This section is divided into the following subsections: General, Tribal Governments, Federal Agencies, State Governments, County and Local Governments, Consistency with County Plans, Agency Involvement and Consistency with Plans, Programs, and Policies.

<u>General</u>

B1. The Forest Service should avoid undue influence from the Administration, local and non-local politicians, and special interest groups. [1-1, 1-3, 1-4, 1-5a, 1-5b, 1-6].

Response: All public comments submitted during scoping and the DEIS were considered equally, whether from individuals or from groups. The content of comments is what matters. Various interest

groups and their State, Federal, local, and Congressional representatives have all engaged the Forest Service during the scoping and DEIS process. Throughout the process, the Forest Service has sought the broadest possible public involvement. In addition, the Forest Service has had numerous contacts with Congressional, Federal, State, and local officials through briefings, correspondence, and meetings.

During development of the scoping and DEIS no interest group's views or comments were given preferential treatment or consideration, nor did any interest group monopolize the environmental analysis processes.

B2. The Forest Service should recognize that only Congress can include a river segment in the Wild and Scenic River System. [1-7].

Response: The United States Congress is responsible for designation of wild and scenic rivers. The responsibility to manage designated rivers is delegated to the appropriate Federal land management agency, in this case the Forest Service for the rivers under consideration.

B3. The Forest Service should ensure that all aspects of the designation process are publicly accessible and fully disclosed. [1-9].

Response: The Forest Service has ensured that the study process is publicly accessible and fully disclosed. Since April 2007, a website has been maintained including study newsletters, public meeting notices, maps, list of rivers, and other relevant information (http://www.fs.fed.us/r4/rivers/). In addition, as part of the public involvement process, the Forest Service has listed the project on the Forest Service Schedule of Proposed Actions (SOPA) since April 2007 (http://www.fs.fed.us/sopa/index.php).

On April 30, 2007, a Notice of Intent to Prepare an Environmental Impact Statement was published in the Federal Register. At that time, approximately 2,700 postcards and scoping letters were mailed to libraries, government officials, organizations, and the public. News releases were sent to and appeared in various newspapers in Utah, Wyoming, and Colorado announcing project details and upcoming meetings. In May, June, and July 2007 the Forest Service in conjunction with the State of Utah held 17 public open houses, met with counties and regional association of governments (AOGs), Tribal Governments, and held informal meetings upon request. Fliers were posted in local towns to announce open houses. Approximately 290 people attended public open houses held in Lyman, Wyoming; Paradox, Colorado; and Moab, Castle Dale, Ephraim, Richfield, Cedar City, Escalante, Logan, Park City, Vernal, Heber City, Oakley, Provo, Saint George, Salt Lake City, and Monticello, Utah. County officials, Congressional staff, landowners, mining claimants, local residents, environmental group members, and others who had interest regarding the river segments attended the workshops.

Over 3,000 scoping comments were received. Scoping comments were summarized and posted on the website on July 23, 2007 (see project record Summary of Scoping Comments, Draft Version – July 19, 2007) and updated on January 9, 2008 (see project record Summary of Scoping Comments, Final Version – January 9, 2008). The Forest Service used the insights from the scoping comments to identify issues and concerns that were not identified through internal deliberations, to identify potential alternatives to the proposed action, and to obtain a preliminary assessment of potential environmental, social, and economic effects. The interdisciplinary team evaluated and considered the content of scoping comments during the design and analysis of the DEIS, and included them in the project record.

On December 7, 2007 a Notice of Availability was published in the Federal Register announcing the availability of the DEIS. Notices were published in newspapers and approximately 3,000 copies of the DEIS or postcards were sent to the public announcing availability of the DEIS. Ten public meetings were held January to February 2008 in Lyman, Wyoming and Provo, Escalante, St. George, Richfield,

Monticello, Huntington, Vernal, Ephraim, Salt Lake City, and Logan, Utah. The comment period for the DEIS ended February 15, 2008. The DEIS comment period elicited approximately 375 original responses and 2,183 organized campaign responses for a total of 2,558 total responses. All comments on the DEIS, oral or written or electronic, that were postmarked, e-mailed, or delivered by February 15, 2008, were included in the public comment content analysis process, recorded in a database, and summarized for use by the NSG and sent to the Wild and Scenic Rivers Interdisciplinary Team and the officials responsible for the decision. See response to comment B8.

Following designation of a segment by Congress, the Federal agency charged with the administration of the river segment will prepare a Comprehensive River Management Plan. The plan shall be coordinated with and may be incorporated into resource management planning for affected adjacent Federal lands. The plan shall be prepared after consultation with State and local governments and the interested public. (Wild and Scenic Rivers Act, Sec. 3(d)(d)).

B4. The Forest Service should include the Spanish Fork Press in press release distribution. [1-10].

Response: The administrative procedures at 36 CFR 215 require the Forest Service to publish notices in a newspaper of general circulation. The content of the notices is specified in 36 CFR 215. Information is published in the *Federal Register* on April 1 and October 1 in order to inform interested members of the public which newspapers the Forest Service will use to publish notices of proposed actions and notices of decision. This provides the public with constructive notice of Forest Service proposals and decisions, provides information on the procedures to comment or appeal, and establishes the date that the Forest Service will use to determine if comments or appeals were timely. On the Uinta National Forest, decisions made by the Uinta Forest Supervisor are published in The Daily Herald and on the Wasatch-Cache National Forest, for Forest Supervisor decisions are published in the Salt Lake Tribune. The Spanish Fork Press is limited circulation and decisions pertaining to Utah County are covered by The Daily Herald as required by 36 CFR 215.

B5. The Forest Service should extend the public comment period. [1-11].

Response: Prior to distributing the DEIS, the Forest Service considered that there may be requests for comment period extensions. As a result, the comment period was approximately 65 days, rather than the required 45 days (36 CFR § 215.5(b)(v)). The Forest Service's extensive public involvement efforts made it unnecessary to extend the public comment period for the DEIS beyond the published close of comment period date of February 15, 2008. The DEIS, released in December 2007, is based on a strong foundation of public comment and the best available science. Throughout scoping and the DEIS process, the Forest Service conducted extensive public involvement efforts to give as many interested people as possible an opportunity to help define the issues, alternatives, scope, and effects of the proposal. For a description of public involvement efforts, refer to response to comment B3.

B6. The Forest Service should acknowledge the nature and the quantity of comments received during the scoping and DEIS process in Appendix A – Suitability Evaluation Reports. [1-12a, 1-12b, 1-13a, 1-13b, 1-14, 1-18].

Response: Suitability factor 3 "Support or Opposition to Designation" has been updated in the FEIS, Appendix A – Suitability Evaluation Reports.

The DEIS comment period elicited approximately 375 original responses and 2,183 organized campaign responses for a total of 2,558 total responses (Summary of Public Comment: Utah National Forests Wild and Scenic Rivers DEIS, 2008, Appendices D and E). The nature of four organized campaign responses and the 375 comments are addressed in this Chapter of the FEIS.

The content analysis process is not a vote. In a vote, the only thing that matters is the count, whereas in land and resource management, many other factors to be considered are determined by law and national policy. Regardless of the number of comments received or the affiliation of the submitter, content analysis ensures that every concern is identified for consideration by the project team.

B7. The Forest Service should clearly respond to all comments received during the scoping process. [1-15].

Response: There is no statutory duty to respond to comments received during the scoping process, so the Forest Service did not choose to provide individual responses to them. The Forest Service posted a Summary of Scoping Comments on the Web as described in response to comment B3 and the DEIS, Section 1.10 – Public Involvement on page 1-12. The agency used the insights from the scoping comments to assess the level of controversy about this proposal, to identify issues and concerns that were not identified through internal deliberations, to identify potential alternatives to the proposed action, and to obtain a preliminary assessment of potential environmental, social, and economic effects. The interdisciplinary team evaluated and considered the content of scoping comments during the design and analysis of the DEIS, and included them in the project record.

This Chapter of the FEIS represents the Forest Service's disclosure to citizens that their DEIS comments were received, considered, and addressed as part of the environmental analysis and decision-making processes, as required by the implementing regulations for NEPA (40 CFR 1503.4). Active public involvement and participation are critical to the process. Public comments are reflected in the scope of the proposed action; the development of alternatives to the proposed action; the analysis of potential social, economic, and environmental impacts; and in changes to the document between the DEIS and the FEIS.

B8. The Forest Service should explain why comment letters are being sent to Sacramento, California instead of Utah. [1-20].

Response: Input received as comment on the Wild and Scenic River Suitability Study for National Forest System Lands in Utah DEIS was documented and analyzed by a government contractor, ICF Jones and Stokes (located in Sacramento, California), using a process developed and overseen by the U.S. Forest Service NEPA Services Group (NSG) / Content Analysis Team (CAT), a unit of the Washington Office Ecosystem Management Coordination branch. This content analysis process is designed to systematically manage large volumes of information while capturing the full range of public viewpoints and concerns. Content analysis is intended to facilitate good decision making by helping the agencies involved clarify, revise, or incorporate technical information to prepare the FEIS. All submissions (letters, emails, faxes, and other types of input) are included in this analysis. The NSG conducts quality control on all products received before returning them to the Wild and Scenic Rivers Team.

As a Federal agency, the Forest Service is required to solicit public comment on draft documents involving significant actions under the NEPA. Further, the agencies are directed to "assess and consider [the resulting] comments both individually and collectively." Comments are critical in shaping responsible management of public lands. During the formal comment period, the public commented on the DEIS and the alternative proposals, as well as the extent to which they achieve the purpose and need for the proposed action to make preliminary recommendation of suitable additions to the National Wild and Scenic Rivers System from the 86 eligible river segments studied on National Forests in Utah.

B9. The Forest Service should not include the Little Provo Deer Creek segment in the suitability study for designation because there are no demonstrated commitments to protect this segment. [3-80b].

Response: As described in the DEIS, Appendix A – Suitability Evaluation Reports on page A-380, it is correct that there are currently no demonstrated or potential commitment for public volunteers, partnerships, and/or stewardship commitments for management and/or funding of the river segment. However, this is only one of many suitability factors that will be considered. "The Pleasant Grove Ranger District which manages this river has a long history of high volunteerism. It is likely, that regardless of the support or potentially lack of it by the entities described on page A-380, that volunteers would come forward or could be found to help with management activities associated with a designated river" (Appendix A – Suitability Evaluation Reports).

Tribal Governments

B10. The Forest Service should coordinate with affected Native American tribes and document that consultation in the EIS. [1-40, 3-62].

Response: Agency line officers on each of the National Forests in Utah offered to initiate formal Government-to-Government consultation with Tribal officials during scoping. This is noted in the DEIS, Chapter 1, page 1-9. The goal for these contacts was to share information, answer questions, and ensure that all parties had an adequate understanding of the proposal so they could effectively comment when the DEIS was released. In addition, Tribal officials received notification in the form of scoping and DEIS documents and a brief presentation which was given by Faye Krueger, Forest Supervisor on August 10, 2007 at the Utah Tribal Leaders meeting in Pocatello, Idaho. In September and October 2008, David R. Myers, Deputy Forest Supervisor of the Uinta-Wasatch-Cache National Forest made contact with affected tribes for National Forests in Utah and documented government-to-government consultation (Myers 2008). At this time, most of the tribal leaders indicated support of finding river segments suitable. The Forest Service has consulted with Tribal Governments and will continue to do so, as part of the ongoing process.

B11. The Forest Service should not designate Hammond Canyon because the Forest Service has not properly consulted with the Ute Tribe. [3-62].

Response: See response to comment B10. The Forest Supervisors or a designated government official for the National Forests in Utah consulted with Ute Tribal Governments, among other tribes.

The Manti-La Sal coordinated with the Ute Tribe. A letter with information was sent to the Ute Indian Tribe in Fort Duchesne, Utah, to the Ute Mountain Ute Tribe in Towaoc, Colorado, the White Mesa Ute Council in Blanding, Utah (July 17, 2007). In addition, Craig Harmon visited Betsey Chapoose on July 31, 2007 (King 2007).

The Fishlake National Forest also coordinated with the Ute Indian Tribe in Fort Duchesne, Utah (Carnahan 2007).

The Uinta National Forest consulted with the Northern Ute Indian Tribe in Fort Duchesne, Utah.

Kevin Elliott, Forest Supervisor of the Ashley National Forest sent a letter inviting Ute Tribe participation and comment on July 26, 2007 (Elliott 2007). J.R. Kirkaldie, Roosevelt/Duchesne District Ranger met and consulted with them during scoping on August 6, 2007 and gave them materials to review (Kirkaldie 2007). They were on the mailing list to receive the DEIS but the Ashley National Forest did not receive any comments either formally or informally. J.R. Kirkaldie also represented the Forest Service at a consultation meeting with the Ute Indian Tribal Business Committee concerning the DEIS on September 3, 2008. He explained the Forest Service was seeking any comments or concerns the tribe may have about

the DEIS. He presented the alternatives and answered questions the Business Committee asked about the project. Upon concluding his presentation of the DEIS and it's alternatives, Ute Tribal Chairman - Curtis Cesspooch and the other Business Committee members agreed that they had no concerns or comments they wished to forward concerning the DEIS. They expressed their approval and support of Wild and Scenic River designations as they felt such designations would probably help preserve tribal values on historical tribal lands. They did say that as a normal procedural practice they would forward the DEIS to their water lawyer for review. The Business Committee expected no action from their water lawyer on the subject as he had already reviewed our previous scoping documents on the project and nothing concerning the tribe had come up at that time. They also told J.R. Kirkaldie they did not plan on sending the Forest Service any comment letter on the DEIS (because the meeting and prior letter and attachments sent to them on the DEIS was sufficient consultation).

B12. The Forest Service should give all rivers in its proposal Wild and Scenic status to enhance the sustainability and longevity of tribal rights and the purpose of the reservation and because nothing in the Wild and Scenic Rivers Act diminishes or modifies the rights of Indian tribes. [2-41d, 2-41e].

Response: The Forest Service does not have the ability to designate river segments, only Congress can confer on them Wild and Scenic River designation status. This proposal applies only to National Forest System lands, and does not apply to Reservation lands. See DEIS, page 3-200 regarding tribal lands. While there are potential positive effects to downstream Indian Reservations, such as maintaining the ORVs and free flow through the eligible or suitable segment on National Forest System lands by Wild and Scenic River designation, it is one of many factors that will be considered in the study process. The Forest Service has consulted with the Tribal Governments and will continue to do so, as an ongoing process (see response to comment B10).

Nothing in the final recommendation revokes any rights held by Tribes or others or alters or is inconsistent with any treaty rights held by Tribal Governments.

B13. The Forest Service should consider the difficulty and the costs of acquiring the lands around Hammond Canyon owned by the White Mesa Ute Indians. [2-85].

Response: The proposal applies only to National Forest System lands, and does not apply to Reservation Lands or Tribal Trust Lands. Designation neither gives nor implies Federal government control of private lands. The Federal government has no power to regulate or zone private lands including those lands owned by members of the White Mesa Ute Indians, regardless of whether they are Reservation lands or Tribal Trust Lands. A part of the study process is to consider land acquisitions needs and costs. At this time there has been no expressed need, nor are there any plans for the Forest Service to acquire lands around Hammond Canyon in order to protect or enhance wild and scenic river values.

B14. The Forest Service should explain the reasons for rejecting Alternative 6 in the DEIS because NEPA requires such analysis and Alternative 3 would negatively affect Native American tribes. [4-57].

Response: The Forest Service developed seven alternatives, including the no action and the six action alternatives, in response to issues raised by the public during the scoping and DEIS process. The DEIS presents the affected environment and environmental consequences in order for the responsible officials to compare the effects of the alternatives against each other. The effects of Alternative 3 were described in the FEIS, Chapter 3. Alternative 6 was not rejected by the Forest Supervisors in the DEIS, it remains under consideration until a decision is signed. See the Record of Decision (ROD) for the rationale for the choice of rivers and the selected alternative.

Federal Agencies

B15. The Forest Service should demonstrate that all federal agencies have consistently applied process review for evaluation of Wild and Scenic River segments. [1-22].

Response: The Forest Service does not have the authority to regulate other Federal agencies and their study process. However, the Forest Service has been working closely with other Federal agencies and the State of Utah to ensure that the wild and scenic river study process is applied consistently. The Utah BLM and the State of Utah are cooperating agencies in the preparation of this EIS. Each has a separate Memorandum of Understanding created in 2007 with the Forest Service that specifies how each will participate in the process as described in the DEIS, Section 1.8 – Cooperating Agencies on page 1-8. The Forest Service has shared information with and relied on results from other agencies in the preparation of this FEIS.

Eight stream segments on the Dixie National Forest were found eligible for suitability consideration by an interagency planning process that included the Bureau of Land Management (BLM) (Grand Staircase Escalante National Monument) and the National Park Service (Glen Canyon National Recreation Area) (USDI BLM 2000). The results of that eligibility analysis are found within the Grand Staircase Escalante National Monument Management Plan and Final Environmental Impact Statement (USDI BLM 2000).

In order to be consistent across federal agencies, the Forest Service also considered two technical reports from the Interagency Wild and Scenic Rivers Coordinating Council titled "The Wild and Scenic River Study Process" (December 1999) and "The Wild and Scenic River Management Responsibilities" (March 2002). A report titled "Wild and Scenic River Review in the State of Utah – Process and Criteria for Interagency Use" (July 1996) was also utilized. The last paper was prepared to ensure that all federal agencies in Utah used consistent criteria and process steps for wild and scenic river studies.

B16. The Forest Service should involve the Inspector General to police any actions involving the U.S. Department of the Interior. [1-23].

Response: This comment is outside the scope of this analysis. The Forest Service is part of the U.S. Department of Agriculture.

B17. The Forest Service should not consider the Bureau of Land Management (BLM) a cooperating agency. [1-24].

Response: Federal agencies actively consider designation of Federal and non-Federal cooperating agencies in the preparation of analyses and documentation required by the NEPA. The Council on Environmental Quality (CEQ) regulations addressing cooperating agencies status (40 CFR §§ 1501.6 & 1508.5) implement the NEPA mandate that Federal agencies responsible for preparing NEPA analyses and documentation do so "in cooperation with State and local governments" and other agencies with jurisdiction by law or special expertise. (42 U.S.C. §§ 4331(a), 4332(2)).

The Forest Service considers it essential to include the BLM as a cooperating agency in this process because several river segments flow from the National Forest System lands to BLM public lands as described in the DEIS, Section 3.14 – Cumulative Effects Analysis, pages 3-194 to 3-204. The BLM is also doing concurrent wild and scenic river study planning which may affect future designation proposals in the State of Utah. The benefits of enhanced cooperating agency participation in the preparation of NEPA analyses include: disclosing relevant information early in the analytical process; applying available technical expertise and staff support; avoiding duplication with other Federal, State, Tribal and local procedures; and establishing a mechanism for addressing intergovernmental issues. Other benefits of

enhanced cooperating agency participation include fostering intra- and intergovernmental trust (e.g., partnerships at the community level) and a common understanding and appreciation for various governmental roles in the NEPA process, as well as enhancing agencies' ability to adopt environmental documents. It is incumbent on Federal agency officials to identify as early as practicable in the environmental planning process those Federal, State, Tribal and local government agencies that have jurisdiction by law and special expertise with respect to all reasonable alternatives or significant environmental, social or economic impacts associated with a proposed action that requires NEPA analysis. (Memorandum for the Heads of Federal Agencies 2002).

State Governments

B18. The Forest Service should ensure that the process is consistent with and complies with Utah State Code Section 63-38d-401(8). [1-25, 1-26, 2-28].

Response: The Forest Service has considered Utah State Code section 63-38d-401(8) in its decisionmaking, but is not bound to comply with State law in its river recommendations. The proposed action requires public involvement in the suitability determination process, and coordination with appropriate Federal, State, county, local, and Tribal governments. Some river segments travel through National Forest System land, State land, and other Federal lands, and cooperative planning among affected agencies is essential (see DEIS, Section 3.14 – Cumulative Effects, page 3-194). The Forest Service and the State of Utah are cooperating agencies as described in the DEIS, Section 1.8 – Cooperating Agencies on page 1-8. As cooperating agencies, the Forest Service does carefully consider comments from the State of Utah; however, Utah State Code does not grant supremacy over the Federal lands and decision-making. Following a Forest Service suitability recommendation, the State of Utah may decide to send a separate recommendation to Congress. Nothing in the final designation, however, can relieve the Forest Service of the ultimate responsibility for decisions regarding management of National Forest System river segments. At times even cooperating agencies can agree to disagree on final decisions.

B19. The Forest Service should revise the DEIS to include a detailed analysis of the State of Utah Code Section 63-38d-401(8) as it relates to each eligible segment. [5-81].

Response: See response to comment B18. Some elements of the Utah Code Section 63-38d-401(8) are addressed throughout the DEIS and Appendices if it was relevant to the analysis.

B20. The Forest Service should give greater weight to comments from the State and Counties because they represent all the people in their jurisdictions and the complexity of the document makes it difficult for individuals to respond meaningfully. [1-17].

Response: While the State of Utah and county governments are very important partners with the Forest Service, the Forest Service is responsible for considering all comments on the Wild and Scenic River Suitability Study. The Forest Service weighs the input of all respondents regardless of source to ensure that all viewpoints are heard and considered. See also the response to comments B1 and B18.

B21. The Forest Service should reject Alternative 1 because deferring suitability findings is inconsistent with Utah state law and county policy. [4-22].

Response: The Forest Service is required under NEPA to consider the No Action alternative. See also response to comment B18.

County and Local Governments

B22. The Forest Service should coordinate with local governments and keep decision making as a local process with opportunities for local participation by local governments, as cooperators with Memorandum of Understandings (MOUs) and to comply with the Federal Land Policy Management Act. [1-27, 1-32a, 1-32b].

Response: Decision making has not been removed from the local process nor has participation by local counties been excluded (see response to comment B3). To the extent consistent with the laws governing the administration of National Forest System lands, the Forest Service has coordinated with the land use planning and management programs of other Federal departments and agencies, the States, and local governments. This includes early notice and meetings with the counties and Associations of Governments (AOGs) and sending the counties and AOGs scoping and DEIS information. Through the State of Utah, a cooperating agency in this process, the counties were allowed the opportunity to review the DEIS prior to its distribution to the general public and the majority of the State of Utah's comments were incorporated into the DEIS (which included a summary of information from the counties). In addition, the analysis is consistent with State and local plans to the maximum extent it is also consistent with Federal law and the purposes of the Wild and Scenic Rivers Act. See response to comment B18.

Following the completion of analysis, each Forest Supervisor will make a decision and provide rationale in a ROD for which segments they are going to determine as suitable. The United States Congress is responsible for designation. Following designation of a segment by Congress, the Federal agency charged with the administration of the river segment will prepare a Comprehensive River Management Plan. There will be additional opportunities for consultation with State and local governments and the interested public.

B23. The Forest Service should grant cooperating agency status to Sweetwater County, Sweetwater County Conservation District, Uinta County Conservation District, and Lincoln County, Wyoming. [1-31a, 1-31b, 1-31c].

- Because the existing MOU does not apply to Wyoming
- Because Wyoming local governments are entitled to be cooperating agencies according to NEPA and CEQ rules
- Because Wild and Scenic recommendations are likely to impinge on water rights in Wyoming

Response: As of July 2008, cooperating agency status was granted for Sweetwater County, Sweetwater County Conservation District, Uinta County Conservation District, and Lincoln County, Wyoming. Water rights are addressed in response to comment section "S. Water Resources and Other Developments."

B24. The Forest Service should coordinate with Garfield County to comply with coordination requirements. [1-32c].

Response: The Forest Service has coordinated with state and local governments as described in response to comments B3 and B22.

Eligible river segments for the Dixie National Forest were compiled in two separate processes. River segments found eligible on the Escalante Ranger District were determined eligible during the Grand Staircase-Escalante National Monument planning process. This was an interagency process between the Bureau of Land Management, U.S. Forest Service, and National Park Service. Other river segments found eligible on the Dixie National Forest were determined eligible during forest planning. Eligibility determinations are not required to be done with NEPA analysis. However, cooperating agencies, including Garfield County, were consulted frequently throughout the process of determining eligibility.

County governments were provided regular briefings, working meetings, review of draft documents, and even field trips to discuss and experience rivers segments under consideration. Upon completion of eligibility and initiation of the Statewide Suitability effort, Garfield County and other local counties were informed of forest decisions. Past comments and objections to river segments were discussed.

Garfield County's opposition to designation was noted in the DEIS, Section 3.10 – Social and Economic Resources on page 3-145 and in Appendix A – Suitability Evaluation Reports on pages A-180, 188, 196, 204, 220, 228, 236, and 244.

B25. The Forest Service should submit all studies to Wasatch County for review. [1-35].

Response: Wasatch County was on the mailing list to receive a copy of the scoping letter and the DEIS and will remain on the mailing list for future documents.

Consistency with County Plans

B26. The Forest Service should plan consistently with Wyoming local governments' general and land use plans to avoid interference with water rights or reductions in grazing rights. [1-29].

Response: A local land use plan is not zoning nor does it grant supremacy over the federal lands. However, to the extent consistent with the laws governing the administration of National Forest System lands, the Forest Service has coordinated with the land use planning and management programs of other Federal departments and agencies, the States, and local governments. The Forest Service considers the planning direction of local government plans in preparation of its own studies. The analysis is consistent with State and local plans to the maximum extent it is also consistent with Federal law and the purposes of the Wild and Scenic Rivers Act.

See response to comment section "S. Water Resources and Other Developments" regarding water rights. See response to comment O1 regarding grazing rights, grazing was also described in the DEIS, Appendix A – Suitability Evaluation Reports.

B27. The Forest Service should make a consistency determination as to Wyoming local land use plans to address significant potential downstream impacts on Wyoming local governments and their constituents. [1-28].

Response: See response to comment B26. Social and economic impacts were analyzed in the DEIS, Chapter 3, Section 3.10 – Social and Economic Resources on pages 3-100 to 3-147. More specifically, West Fork Smiths Fork was analyzed in the DEIS on page 3-137 and in Appendix A – Suitability Evaluation Reports on pages A-442 to A-449. The FEIS, Section 3.10 – Social and Economic Resources, Table 3.10.45 - Consistency or inconsistency with social/economic aspects of county plan and or goals will be updated and Appendix A – Suitability Evaluation Reports will be updated in the FEIS. For water rights see response to comments in section "S. Water Resources and Other Developments."

B28. The Forest Service should select Alternative 2 because it is consistent with Wyoming and Garfield County plans and policies and with numerous Wyoming organizations and constituencies. [4-23a, 4-23d].

Response: All alternatives are being considered. See the ROD for the rationale for the choice of rivers and the selected alternative.

B29. The Forest Service should acknowledge Wasatch County plans for Wild and Scenic Rivers

within its jurisdiction. [1-36].

Response: The Wasatch County General Plan regarding Little Provo Deer Creek was acknowledged in the DEIS, Section 3.10 – Social and Economic Resources on page 3-147 and in Appendix A – Suitability Evaluation Reports on pages A-376 and A-378.

B30. The Forest Service should coordinate with Wasatch County to comply with United States Law (42 U.S.C. 4331) and the Wasatch County General Plan. [1-34a].

Response: This study is in compliance with NEPA (42 U.S.C. 4331). See response to comment B26 regarding compliance with county plans.

B31. The Forest Service should not implement Alternative 3 and should not select Alternatives 5 or 6 because it is inconsistent with County plans and policies. [4-27b, 4-53c, 4-56b].

Response: See response to comment B26.

Agency Involvement and Consistency with Plans, Programs, and Policies

B32. The Forest Service should disclose the number of Wild and Scenic recommendations in the National System that have proceeded through the designation process as they were originally recommended by the Forest managers to clarify the intent of this EIS. [1-8].

Response: Dating back to 1968, approximately 104 of the 165 designated segments in the National Wild and Scenic River System list the Forest Service as the Administering Agency or partner of another agency (http://www.rivers.gov/publications/rivers-table.pdf). However, information regarding original recommendations vs. final designations is unknown, not readily available, and the overall costs of obtaining data that is up to 40 years old, in some cases, could be exorbitant. The information is not essential to the decision makers in order for them to make a reasoned choice among the alternatives. The Forest Service has the responsibility to identify and study rivers that might be suitable for inclusion in the National Wild and Scenic Rivers System. It does not have any control over Congress on implementing any of its recommendations. At the present time there are 850 plus river segments identified as eligible or suitable within the Forest Service Candidate River database (Wild and Scenic River Fact Sheet 2008).

B33. The Forest Service should consider the consistency of designation with other agency plans, programs, or policies. [1-21].

Response: The Forest Service is considering which segments are being recommended by the Bureau of Land Management and the National Park Service. This is discussed in the DEIS in Section 3.14 – Cumulative Effects Analysis on pages 3-194 to 3-204. See response to comments B18 and B26.

B34. The Forest Service should designate the Green River because the current management of property owned by the Utah Division of Wildlife Resources is consistent with designation. [3-25f].

Response: This is described in the DEIS, Section 3.14 – Cumulative Effects and has been updated in the SER. A suitable determination for the Green River is being recommended in Alternatives 3, 5, 6, and 7. Appendix A – Suitability Evaluation Reports contains a description of the Green River on pages A-30 through A-40. See the ROD for the rationale for the choice of rivers and the selected alternative.

B35. The Forest Service should consider the implications of a jurisdictional split across the Green River. [5-33].

Response: The Green River was analyzed in the DEIS, Section 3.14 – Cumulative Effects Analysis. In addition, a map is displayed in the DEIS, Appendix A – Suitability Evaluation Reports, page A-30 and jurisdiction is described on page A-35. As noted, the southern side of the Green River is managed by the Utah Division of Wildlife Resources (UDWR) (river miles 5 to 7) and BLM (river miles 7 to 12.6) and the northern side is managed by the Ashley National Forest (river miles 5 to 12.6). Both the BLM and Ashley National Forest have found this segment eligible and it is currently classified as Scenic (DEIS, page 3-201).

B36. The Forest Service should check the accuracy of the specified 12-mile distance from the dam on the Green River to the edge of Forest Service jurisdiction. [5-55].

Response: The Ashley National Forest has reviewed the 12.6 mile distance and it is correct as described in the DEIS, Appendix A – Suitability Evaluation Reports on page A-30. Forest Service ownership is only on the north side of the river from miles 5 to 12.6. See response to comment B35.

B37. The Forest Service should reconsider suitability for Lower Dry Fork Creek because it was not recommended by Bureau of Land Management. [3-32a].

Response: The Vernal Field Office of the BLM did not find Lower Dry Fork eligible as noted in the DEIS on page 3-196. Although this will be taken into consideration in the ROD, the portion of the segment on National Forest System lands was found eligible, and therefore the Forest Service is considering it during this suitability study. The Forest Service does not have the authority to make suitability recommendations for other land management agencies such as the BLM. Lower Dry Fork would be determined "not suitable" for designation in Alternatives 2, 4, 5, 6, and 7. Appendix A – Suitability Evaluation Reports contains a description of Lower Dry Fork on pages A-78 through A-85. See the ROD for the rationale for the choice of rivers and the selected alternative.

B38. The Forest Service should find the North Fork Virgin River suitable because the Bureau of Land Management portions of the river were found suitable and it would receive public support. [3-41a].

Response: The Kanab Field Office, BLM and Zion National Park have found this segment eligible as noted in the DEIS in Section 3.14 – Cumulative Effects Analysis on pages 3-194 to 3-204. A suitable determination for North Fork Virgin River is being recommended in Alternatives 3, 5, 6, and 7. Appendix A – Suitability Evaluation Reports contains a description of North Fork Virgin River on pages A-166 through A-173. See the ROD for the rationale for the choice of rivers and the selected alternative.

B39. The Forest Service should designate both segments of Dark Canyon and the associated tributaries to be consistent with Bureau of Land Management plans. [3-56].

Response: The Monticello Field Office of the BLM determined Lower Dark Canyon was eligible as discussed in the DEIS in Section 3.14 – Cumulative Effects Analysis on pages 3-194 to 3-204. A suitable determination for Upper Dark, Horse Pasture, Peavine and Kigalia Canyons in Upper Dark Canyon and Lower Dark Canyon including Poison Canyon, Deadman Canyon, and Woodenshoe and Cherry Canyons is being recommended in Alternatives 5 and 6 and Hammond Canyon is being recommended in Alternatives 3 and 6. Appendix A – Suitability Evaluation Reports contains a description of Dark Canyon on page A-349 to A-359 and of Hammond Canyon beginning on page A-336. See the ROD for the rationale for the choice of rivers and the selected alternative.

B40. The Forest Service should not designate Hammond Canyon because designation appears to be

inconsistent with the Forest Management Plan and Bureau of Land Management's designation decisions. [3-62h].

Response: The Monticello Field Office of the BLM did not find Hammond Canyon eligible as noted in the DEIS on page 3-196. Although this will be taken into consideration in the ROD, the portion of the segment on National Forest System lands was found eligible, and therefore the Forest Service is considering it during this suitability study. The Forest Service does not have the authority to make suitability recommendations for other land management agencies such as the BLM. Hammond Canyon would be determined "not suitable" for designation in Alternatives 2, 4, 5, and 7. See the ROD for the rationale for the choice of rivers and the selected alternative.

B41. The Forest Service should modify Tables 4.14.1 and 4.14.2 to provide a complete assessment of segments extending onto lands administered by other agencies. [5-73].

Response: Tables 4.14.1 and 4.14.2 have been renumbered in the FEIS as 3.14.1 and 3.14.2, respectively. Table 4.14.1 (now 3.14.1) describes all segments determined to be eligible on National Forest System lands in Utah that may connect or lie adjacent to other public lands and whether or not they will be analyzed further in Section 3.14 – Cumulative Effects Analysis as described in the DEIS on page 3-195. A clarifying statement has been added to the FEIS that, "all river segments that are not listed in the Table 3.14.1 do not extend onto lands administered by other federal agencies and therefore were not included in the table." Table 4.14.2 has been updated in the FEIS to demonstrate whether segments determined eligible by the Forest Service are contiguous with other Federal agencies.

B42. The Forest Service should provide detailed maps that show segments on adjacent land and their relationships to the proposed segments. [5-79].

Response: A map detailing neighboring land manager's segments including the National Park Service and BLM has been created and is located in Appendix B – BLM and NPS List of Rivers.

C. Alternatives _____

This section is divided into the following subsections: General, Designation for all 86 River Segments, Alternatives 1, 2, 3, 4, 5, and 6, Ashley, Dixie, Fishlake, Manti-La Sal, Uinta-Wasatch-Cache National Forests, Future Generations, Multiple Use, River Segment Length, and Range of Alternatives.

<u>General</u>

C1. The Forest Service should identify the environmentally preferred alternative and provide an evaluation in the FEIS. [4-15].

Response: This has been added to the FEIS, Section 2.6 - Environmentally Preferred Alternative and ROD. It is Alternative 1 - No action, maintain eligibility of all river segments. An evaluation of all alternatives considered in detail is presented in the FEIS, Chapter 3.

C2. The Forest Service should pare the list of rivers down to the "best of the best" that go forward as the preferred alternative to ensure public support and sufficient agency funding. [4-12].

Response: The Preferred Alternative is Alternative 7 as identified in the FEIS, Section 2.5 – Preferred Alternative. The rationale for the selected alternative is included in the Record of Decision (ROD).

Public support, agency funding, and recognition of river values are all suitability factors considered in the agency recommendation.

C3. The Forest Service should acknowledge that non-designated areas of designated rivers and streams would be affected. [2-32].

Response: This comment did not specify in what ways the non-designated areas upstream and downstream would be affected. The effects of designation are described in Chapter 3 – Affected Environment and Environmental Consequences of the DEIS.

C4. The Forest Service should consider that segments located at the headwaters pose fewer concerns than downstream reaches in determining suitability where there are more existing uses and conflicts. [2-70].

Response: Comment noted. The extent of existing uses and conflicts varies by river segment. In general headwaters pose fewer concerns but not always, it depends on the nature of each river, its location, and development history.

C5. The Forest Service should move forward with Wild and Scenic River recommendations to protect the rivers as a hedge against global warming. [2-33b].

Response: Comment noted. The Forest Service is increasingly aware of the effects of climate change, including global warming. River recommendations will protect free flow and river values until Congress acts upon the recommendations.

C6. The Forest Service should retain all of the 497 miles of identified suitable Uinta Rivers in the proposal because these resources should be protected. [2-36].

Response: Comment noted.

C7. The Forest Service should designate at least 80 of the river segments as Wild and Scenic. [2-38].

Response: This comment did not specify which 80 of the 86 river segments should be designated. Comment noted.

C8. The Forest Service should not designate Utah's rivers as Wild and Scenic for the following reasons:

- Because designation sacrifices private land and threatens domestic animals, wildlife, plants, human life, dwellings, and equipment.
- Because designation reduces management flexibility and no mechanism exists to undesignated.
- Because designation threatens the outstandingly remarkable value (ORV) it is intended to preserve.
- To avoid complicating recovery objectives. [2-44a, 2-44b, 2-44d, 2-44e].

Response: River segments would be determined "not suitable" for designation in Alternative 2. See the ROD for the rationale for the choice of rivers and the selected alternative.

C9. The Forest Service should designate more areas along the Wasatch Front. [2-111].

Response: Comment noted. The Forest Service is only considering river segments located on National Forest System lands that were found eligible for consideration during forest planning.

C10. The Forest Service should protect the wild areas of Utah. [6-1].

Response: The purpose and need for this project is to complete the process for determining which, if any, eligible rivers on the National Forests in Utah should be recommended for inclusion in the National Wild and Scenic Rivers System. See the purpose and need for the project in DEIS, pages 1-4 to 1-5.

C11. The Forest Service should protect all remaining wild rivers because there is little wilderness remaining in the country. [6-23].

Response: Comment noted. Decommissioning dams is outside the scope of the analysis. See the purpose and need for the project in DEIS, page 1-4 to 1-5.

C12. The Forest Service should designate more river segments in the Wasatch-Cache and Ashley National Forests. [3-149].

Response: Comment noted. The Forest Service is only considering river segments located on National Forest System lands that were found eligible for consideration during forest planning.

C13. The Forest Service should not implement Alternatives 3, 5, or 6 because designating the Upper Uinta River could preclude efforts to meet future water needs. [4-46].

Response: All alternatives are being considered. The Upper Uinta River is described in the DEIS, Appendix A – Suitability Evaluation Reports, page A-151. See the ROD for the rationale for the choice of rivers and the selected alternative.

C14. The Forest Service should implement Alternative 5 or 6 as the preferred alternative because they are more protective and better reflect the desires of the American people and they comply with the requirements of the Wild and Scenic Rivers Act. [4-51a, 4-51b].

Response: The preferred alternative was identified in the FEIS, Section 2.5 – Preferred Alternative and in the ROD. All alternatives are being considered. See the ROD for the rationale for the choice of rivers and the selected alternative.

Designation for all 86 River Segments

C15. The Forest Service should include an alternative that would designate all 86 river segments in its proposal as Wild and Scenic for the following reasons:

- To protect them from American corporations. [2-41c].
- Because they best represent Utah's ORVs and because no clear criteria for determining otherwise has been provided. [2-39].
- Because so little is left of American wilderness that what remains should be preserved. [2-40a].
- Because not a single river has been designated in Utah. [2-40b].
- To support the Utah Comprehensive Wildlife Conservation Strategy's "wet" priorities. [2-40g].
- To protect waterways and water. [2-40h].

- To meet the requirements of NEPA. [4-11a].
- To show a proper range of alternatives. [4-11b].
- To disclose the greatest net public benefits possible and to analyze a viable option of providing stronger standards. [4-11c].
- To protect entire riverine ecosystems and watersheds. [4-11d].
- To protect water resources that are needed in a time of climate change and the attendant drying of the West. [4-11e].
- To protect wildlife, ecosystems, human health, and recreational opportunities. [6-4b].
- To provide areas for peace and quiet. [6-4c].

Response: A "Find suitable all river segments that were determined to be eligible" alternative was considered, but dismissed from detailed study. The reason it was dismissed is displayed in the DEIS, Section 2.3 – Alternatives Considered but Dismissed from Detailed Study on pages 2-15 to 2-16.

C16. The Forest Service should identify as its preferred alternative one that would recommend protections for all eligible segments as Wild and Scenic. [4-16].

Response: See response to comment C15. The preferred alternative is identified in the FEIS, Section 2.5 – Preferred Alternative and in the ROD. See the ROD for the rationale for the choice of rivers and the selected alternative.

Alternative 1

C17. The Forest Service should revise Alternative 1 because it is not truly a "No Action" Alternative and does not accurately describe current protections for eligible segments. [4-17].

Response: Alternative 1 does reflect the status quo. This is easy to see for the Wasatch-Cache and Uinta National Forests that have final revised land and resource management plans (forest plans). It is harder to see for the other four Forests with older plans that are relatively silent on wild and Scenic River issues. However, each of these Forests have completed eligibility studies incorporated by reference into the DEIS. These river segments would receive the full protection of free flow and river values as dictated by Forest Service policy until better site specific standards and guidelines are added through forest plan revision or in a forest plan amendment in the ROD.

C18. The Forest Service should ensure that the protections currently in effect are accurately described in Alternative 1. [4-18].

Response: See response to comment C17. River protections take many forms. Forest plans provide standards and guidelines. Agency policy provides direction. Regulations and laws provide specific requirements. In total each of these forms of direction would be sufficient to ensure that eligible river segments maintain their eligibility under Alternative 1.

C19. The Forest Service should select Alternative 1 if the protections described are actually in effect because this would be the most protective of the alternatives. [4-20].

Response: All alternatives are being considered. See the ROD for the rationale for the choice of rivers and the selected alternative. Short of actual river designation by Congress, all alternatives provide roughly the same level of protection to free flow and river values of eligible and suitable river segments through application of agency policy and/or forest plan standards and guidelines for each river respectively based on the status of current forest planning.

C20. The Forest Service should identify Alternative 1 as the environmentally preferable alternative because the protections described would result in more protections than the other alternatives. [4-21].

Response: The environmentally preferred alternative has been identified in the FEIS in Section 2.6 – Environmentally Preferred Alternative and the ROD. It is Alternative 1 - No action, maintain eligibility of all river segments. See the ROD for the rationale for the choice of rivers and the selected alternative.

Alternative 2

C21. The Forest Service should select Alternative 2 to ensure that rivers on the North Slope of the Uinta Mountains are not included and because designation is not needed. [4-24c, 4-25a].

Response: All alternatives are being considered. See the ROD for the rationale for the choice of rivers and the selected alternative.

C22. The Forest Service should select Alternative 2 because it is consistent with Wyoming and Garfield County plans and policies and with numerous Wyoming organizations and constituencies for the following reasons:

- To refrain from over-regulation. [4-23b].
- To be consistent with the suitability criteria established by the Wild and Scenic Rivers Act. [4-23c].
- Because the other action alternatives are inconsistent with the Federal Land Policy and Management Act and local and state government plans, are not in the public's interest, and do not meet suitability criteria. [4-23e].

Response: All alternatives are being considered. See the ROD for the rationale for the choice of rivers and the selected alternative. See response to comment B26.

Alternative 3

C23. The Forest Service should revise the DEIS to evaluate the broader ecological context of rivers determined to be unsuitable to include areas in Alternative 3 whose ecological and recreational value is greater than the sum of their parts. [4-9].

Response: Ecological and recreational values were considered and described in the DEIS on pages 3-17, 3-52, and 3-92.

C24. The Forest Service should explain the criteria used to determine which rivers best represent Utah ORVs. [2-15].

Response: The Forest Supervisors looked at issues developed from Forest Service personnel, other Federal agencies, scoping comments, information from public meetings, and direction from the Wild and Scenic River Act to develop various themes for the alternatives. The Forest Supervisors then determined which river segments fit into each alternative based on the criteria, which is listed by alternative and described in Chapter 2 of the DEIS. The criteria used in Alternative 3 include the following:

- 1) Recognized those segments that contribute uniqueness and/or diversity of ORVs to a National System as represented by the best examples on the National Forests in Utah.
- 2) Reasonably foreseeable future projects has been defined as those Federal or Non-Federal projects not yet undertaken that are based on information presented to the Wild and Scenic Rivers

Interdisciplinary Team which includes: completed and approved plans, project documents that are in the final stages of the NEPA process (e.g., final or draft environmental impact statement or an environmental assessment), or projects that are documented as approved and ready to implement.

As described in Alternative 3 in the DEIS on page 2-2, the Forest Supervisors chose river segments that would contribute regional uniqueness to the Wild and Scenic Rivers System that would also have the least affect on reasonably foreseeable future water resources projects (dam, diversion, and other modification of the waterway (Wild and Scenic Rivers (WSR) Act 16B)) or other activities (e.g., potential road building projects, mining, etc.) that would result in an irretrievable commitment or loss of ORVs. This alternative contributes to the diversity of the National System while having the least adverse economic effect to the State of Utah.

Choosing the "best" is recognized as subjective and is based on the Forest Supervisors experience, their knowledge of their local river values and attributes, and their knowledge of the National System. The Forest Supervisors in Utah recognize that this decision will not completely satisfy every group or individual, however, they feel their choices would be recognized by most people as "best" representing Utah river values and ORVs as a contribution to the National System.

C25. The Forest Service should include explanations for eliminating segments from the Alternative 3. [4-5].

Response: When choosing segments for an alternative generally the Forest Supervisors choose those segments that best meet the criteria, thereby excluding all others. Segments were not included in Alternative 3 in the DEIS for the following reasons:

- River segments did not best represent Utah ORVs in the opinion of the Forest Supervisors.
- Recommending a river segment as suitable would have major impacts to future planned development, including reasonably foreseeable future water resources projects (e.g., dam, diversion, and other modification of the waterway (WSR Act 16B)) or other activities (e.g., potential road building projects, mining, etc.) that have completed and approved plans, project documents that are in the final stages of the NEPA process (e.g., final or draft environmental impact statement or an environmental assessment), or projects that are documented as approved and ready to implement.
- River segments did not contribute regional uniqueness and/or diversity of ORVs to the Wild and Scenic Rivers System.
- The river segment could have adverse economic effects to the State of Utah.

C26. The Forest Service should implement Alternative 3 for the following reasons:

- Because Wild and Scenic designation is unnecessary or undesirable for the Logan River. [4-26a].
- Because the eligible segments in Emery County are not included in this alternative. [4-26b].
- Because it does not include Fish and Gooseberry Creeks. [4-26d].

Response: All alternatives are being considered. See the ROD for the rationale for the choice of rivers and the selected alternative.

C27. The Forest Service should not implement Alternative 3 because it would negatively impact recreation, local businesses, and municipal water uses and because it excludes Beaver Creek, Logan River, Spawn Creek, and the Left Hand Fork. [4-27a, 4-27c].

Response: All alternatives are being considered. See the ROD for the rationale for the choice of rivers

and the selected alternative.

C28. The Forest Service should not consider an alternative more stringent than Alternative 3. [4-29].

Response: All alternatives are being considered. See the ROD for the rationale for the choice of rivers and the selected alternative.

C29. The Forest Service should add more rivers to Alternative 3 for the following reasons:

- To create a better balance between the miles of water development on rivers and the miles of protected rivers. [4-30a].
- To provide more protections for wildlife and plant species. [4-30b].
- To more accurately represent the national interest. [4-30c].

Response: Comment noted. This comment was general in nature and the names of additional river segments were not suggested. See the ROD for the rationale for the choice of rivers and the selected alternative.

C30. The Forest Service should add the following rivers to Alternative 3 because they meet the criteria: the rivers of the South Slope of the Ashley National Forest; Whiterocks River-Upper Whiterocks, East Fork Whiterocks, West Fork Whiterocks; Shale Creek and tributaries; Upper Yellowstone Creek; Garfield Creek; Manning Creek; Lower Dark Canyon; Upper Dark Canyon; East Fork Blacks Fork; Boundary Creek; Logan River; Beaver Creek; Blacksmith Fork River; and Ostler Fork. [4-40, 4-31, 4-39, 4-43, 4-44].

Response: These river segments were not chosen by the Forest Supervisors for Alternative 3 because they did not meet the criteria, as described on page 2-2 of the DEIS. In general known or expected conflicts with water development projects, lack of best representative ORVs and contribution to the National System were all reasons these rivers were not included in Alternative 3. However, Ostler Fork was revaluated and since it did not have any reasonably foreseeable projects, it was added to Alternative 3.

C31. The Forest Service should add all the rivers from Alternative 5 to Alternative 3 because most of the rivers in Alternative 5 meet the criteria for Alternative 3. [4-45].

Response: These river segments were not chosen by the Forest Supervisors for Alternative 3 because they did not meet the criteria, as described on page 2-2 of the DEIS. However, following a reevaluation of reasonably foreseeable water developments, many of the segments in Alternative 5 were included in Alternative 3.

Alternative 4

C32. The Forest Service should select Alternative 4 as the preferred alternative because it more closely represents the present condition and local use of the rivers. [4-47].

Response: The preferred alternative was identified in the FEIS, Section 2.5 – Preferred Alternative and the ROD. All alternatives are being considered. See the ROD for the rationale for the choice of rivers and the selected alternative.

C33. The Forest Service should review the rivers in Alternative 4 and include all of those lacking active plans for development because rivers not included are unlikely to ever receive protection

under the Wild and Scenic Rivers Act. [4-48].

Response: The Forest Supervisors clarified the definition of reasonably foreseeable future projects which was defined as those Federal or Non-Federal projects not yet undertaken that are based on information presented to the Wild and Scenic Rivers Interdisciplinary Team which includes: completed and approved plans, project documents that are in the final stages of the NEPA process (e.g., final or draft environmental impact statement or an environmental assessment), or projects that are documented as approved and ready to implement. Following a review of public comments, new or updated information received, and water developments and other activities, the Forest Supervisors determined that only three water development projects were reasonably foreseeable including those on: Fish and Gooseberry Creek, Lower Left Fork of Huntington, and Huntington Creek. The Forest Supervisors reviewed Alternative 4 and determined that all segments most at risk of future planned development were included in this alternative. The FEIS was updated which resulted in most of the river segments originally in Alternative 4 moving to Alternative 3.

C34. The Forest Service should clarify why the rivers in Alternative 3 are not also included in Alternative 4. [4-49].

Response: Alternative 3 includes those segments having the least affect on existing or reasonably foreseeable future water resources projects and other developmental activities. Alternative 4 includes segments that could be adversely affected by existing or reasonably foreseeable future water resources projects and other developmental activities. Therefore, those segments without reasonably foreseeable water resources projects and other developmental activities are included in Alternative 3 and those that segments that have reasonably foreseeable water resources projects and other activities are included in Alternative 4.

Alternative 5

C35. The Forest Service should select Alternative 5 because it includes a broader selection of segments. [4-52].

Response: All alternatives are being considered. See the ROD for the rationale for the choice of rivers and the selected alternative.

Alternative 6

C36. The Forest Service should include in the DEIS the ranking of segment importance used to develop Alternative 6 to focus decision makers on segments where tradeoffs between protection and development are most profound. [4-6].

Response: Alternative 6 was submitted by a coalition of environmental groups, including Utah Rivers Council, Utah Environmental Congress, and Grand Canyon Trust in response to scoping. In this alternative, a suitable determination would be made for 40 river segments including 216 miles classified as Wild, 113 miles classified as Scenic, and 112 miles classified as Recreational to protect the most outstanding river segments that represent the diversity of river systems in Utah and those segments that face future threats to development as recognized by these groups. This alternative represents the viewpoint of conservation groups interested in wild and scenic river designations.

The conservation groups considered a number of factors to create an alternative that represents the diversity of river systems in Utah and protects the most outstanding rivers and those that face future threats. The list of rivers in this alternative was arrived at after a careful qualitative and quantitative

analysis and review. This lengthy process involved an initial sorting of rivers, further research, additional sorting, and multiple reviews by numerous individuals and organizations.

The first step in the process was to rank all the eligible river segments based on the Outstandingly Remarkable Values (ORVs) identified in the eligibility phase of review (both those identified by the Forest Service and those identified by other independent sources), granting points for different ORVs. This allowed a heavier "weighting" of some values (largely fish and wildlife) while also acknowledging the importance of multiple ORVs (even where those ORVs were "weighted" less).

After this quantitative review and ranking, the river segments went through a more qualitative review. The conservation groups considered current and future threats to the river segment, possible public support for protection (both local and national), representation of different riparian systems and areas with special status systems (e.g., rare habitat for a species), and/or any additional value provided by protecting multiple pieces of a system (such as a headwaters area or upstream/downstream stretches).

This combination of a quantitative ranking and a qualitative review generated the list of top qualifying river stretches. The overall goals of this analysis were to advocate for the best of the best. In other words, the conservation alternative includes those river segments that best represent the diversity of values and river systems here in Utah, those with the most public support, and those outstanding river segments that face threats, which if not protected may be irreparably harmed.

The weights and factors used are specific to the conservation groups involved in the rankings. Other groups may have chosen other weights and factors depending on their values, personal bias, objectives, and desired outcomes. The Forest Supervisors reviewed the basis for Alternative 6 and were advised by the conservation group process prior to making their own value judgments in the FEIS.

C37. The Forest Service should select Alternative 6 for the following reasons:

- Because it recommends a reasonable number of river segments and better reflects the intent of the Wild and Scenic Rivers Act. [4-54a].
- Because it would provide more protection of ORVs and would avoid conflict with Executive Order 12898 and the Forest Service environmental justice policy. [4-54b].
- Because it includes Logan River among the protected rivers. [4-54c].

Response: All alternatives are being considered. See the ROD for the rationale for the choice of rivers and the selected alternative. None of the alternatives conflict with Executive Order 12898 – Federal Actions to Address Environmental Justice in Minority Populations and Low-Income Populations as described in the DEIS, Section 3.18 – Environmental Justice, page 3-205.

C38. The Forest Service should amend Alternative 6 to include Ashley Gorge Creek and Lower Dry Fork Creek because these segments should be protected for their high biological value. [4-55].

Response: Ashley Gorge Creek and Lower Dry Fork Creek did not meet the criteria for Alternative 6 as described on pages 2-12 to 2-15 of the DEIS. The conservation groups did not include these two segments in their submittal. See response to comment C36.

Ashley National Forest

C39. The Forest Service should not designate Ashley Creek, Anderson Creek, or the Whiterocks River to protect the future of these segments. [3-11].

Response: Anderson Creek was not determined eligible. Ashley Gorge Creek would be determined "not

suitable" for designation in Alternatives 2, 4, 5, 6 and 7 and Whiterocks River would be determined "not suitable" for designation in Alternatives 2, 3, 4, and 7. See the ROD for the rationale for the choice of rivers and the selected alternative.

C40. The Forest Service should designate Whiterocks Canyon to keep it safe, clean, and pristine. [3-16a].

Response: A suitable determination for Upper, East Fork, and West Fork Whiterocks River is being recommended in Alternatives 5 and 6 and Middle Whiterocks River is being recommended in Alternative 6. Appendix A – Suitability Evaluation Reports contains a description of Whiterocks River segments on pages A-54 through A-77. See the ROD for the rationale for the choice of rivers and the selected alternative.

C41. The Forest Service should designate the Green River as Scenic because it has many ORVs. [3-26a].

Response: Classification is a reflection of the current level of development and access along a river segment. The Green River was found to have a number of ORVs. A suitable determination for the Green River (classified as Scenic) is being recommended in Alternatives 3, 5, 6, and 7. Appendix A – Suitability Evaluation Reports contains a description of ORVs beginning on page A-31. See the ROD for the rationale for the choice of rivers and the selected alternative.

Dixie National Forest

C42. The Forest Service should not designate Moody Wash because it does not possess unique characteristics. [3-43c].

Response: In order to be considered as eligible, Moody Wash must be free flowing and possess at least one outstandingly remarkable value. Moody Wash was described in the DEIS, Appendix A – Suitability Evaluation Reports on page A-206. Moody Wash would be determined "not suitable" for designation in Alternatives 2, 4, and 7. See the ROD for the rationale for the choice of rivers and the selected alternative.

C43. The Forest Service should designate East Fork Boulder Creek because it meets the criteria, there would be little cost, it has significant scenic values and the Suitability Evaluation Report does not disqualify them. [3-44a, 3-147].

Response: A suitable determination for East Fork Boulder Creek is being recommended in Alternative 5. Appendix A – Suitability Evaluation Reports contains a description of East Fork Boulder Creek beginning on page A-174. See the ROD for the rationale for the choice of rivers and the selected alternative.

C44. The Forest Service should not designate East Fork Boulder Creek to protect it from public overuse. [3-45a].

Response: East Fork Boulder Creek would be determined "not suitable" for designation in Alternatives 2, 3, 4, 6, and 7. See the ROD for the rationale for the choice of rivers and the selected alternative. Current Forest Service management acknowledges the special values of river and riparian areas, these management considerations should provide some protection from "overuse" regardless of wild and scenic river considerations.

Fishlake National Forest

C45. The Forest Service should designate Slickrock Canyon because the Suitability Evaluation Report does not disqualify the segment. [3-147].

Response: A suitable determination for Slickrock Canyon is being recommended in Alternative 5. Appendix A – Suitability Evaluation Reports contains a description of Slickrock on page A-214. See the ROD for the rationale for the choice of rivers and the selected alternative.

Manti-La Sal National Forest

C46. The Forest Service should not designate Upper Dark Canyon because its boundaries are not definitive and its characteristics render it extremely difficult to manage. [3-55d].

Response: Upper Dark Canyon would be determined "not suitable" for designation in Alternatives 2, 3, 4, and 7. See the ROD for the rationale for the choice of rivers and the selected alternative.

C47. The Forest Service should designate both Dark Canyon and Hammond Canyon because including one of these segments should not preclude the other and because the SER does not disqualify them. [3-59, 3-147].

Response: A suitable determination for Upper Dark, Horse Pasture, Peavine and Kigalia Canyons in Upper Dark Canyon and Lower Dark Canyon including Poison Canyon, Deadman Canyon, and Woodenshoe and Cherry Canyons is being recommended in Alternatives 5, 6 and Hammond Canyon is being recommended in Alternatives 3 and 6. Appendix A – Suitability Evaluation Reports contains a description of Dark Canyon on page A-349 to A-359 and of Hammond Canyon beginning on page A-336. See the ROD for the rationale for the choice of rivers and the selected alternative.

C48. The Forest Service should not designate Hammond Canyon because local residents do not support designation. [3-62b].

Response: Hammond Canyon would be determined "not suitable" for designation in Alternatives 2, 4, 5, and 7. See the ROD for the rationale for the choice of rivers and the selected alternative.

C49. The Forest Service should designate Fish and Gooseberry Creeks because there is public support for designation and to fulfill the purpose of the Wild and Scenic Rivers Act. [3-63a, 3-64].

Response: A suitable determination for Fish and Gooseberry Creeks is being recommended in Alternatives 4 and 6. Appendix A – Suitability Evaluation Reports contains a description of Fish and Gooseberry Creeks beginning on page A-309. See the ROD for the rationale for the choice of rivers and the selected alternative.

C50. The Forest Service should not designate Fish and Gooseberry Creeks for the following reasons:

- To preserve the power and the liberties of the people. [3-68a].
- Because it should be protected through means other than a Federal act. [3-68b].
- Because the U.S. Congressional delegation and the Six-County Association of Governments oppose designation. [3-68c].
- To be consistent with previous findings. [3-68d].
- Should not designate Fish Creek because Sanpete County residents and officials oppose designation. [3-70a].

Response: Fish and Gooseberry Creeks would be determined "not suitable" for designation in Alternatives 2, 3, 5, and 7. See the ROD for the rationale for the choice of rivers and the selected alternative.

C51. The Forest Service should not designate Mill Creek Gorge for the following reasons:

- Because it is not suitable for designation. [3-77e].
- Because local residents do not support designation. [3-77b].
- Because its boundaries are not definitive and its characteristics render it extremely difficult to manage. [3-77d].
- Because it includes a Research Natural Area and the public rarely accesses it. [3-77f].

Response: Mill Creek Gorge would be determined "not suitable" for designation in Alternatives 2, 3, 4, 6, and 7. See the ROD for the rationale for the choice of rivers and the selected alternative.

C52. The Forest Service should designate Huntington Creek and the Lower Left Fork of Huntington Creek to protect it from development. [3-73].

Response: A suitable determination for Huntington Creek and the Lower Left Fork of Huntington Creek is being recommended in Alternatives 4 and 6. Appendix A – Suitability Evaluation Reports contains a description of Huntington Creek on page A-283 and of Lower Left Fork of Huntington Creek on page A-323. See the ROD for the rationale for the choice of rivers and the selected alternative.

C53. The Forest Service should protect the rivers of the Abajo Mountains. [6-42].

Response: Chippean and Allen Canyons are in the Abajo mountains. The Forest Service does not have the ability to designate river segments, only Congress can confer on them Wild and Scenic River designation status. Chippean and Allen Canyons did not meet the criteria of Alternatives 3, 4, 5, 6, or 7. Appendix A – Suitability Evaluation Reports contains a description of Chippean and Allen Canyons on page A-342. See the ROD for the rationale for the choice of rivers and the selected alternative.

Uinta-Wasatch-Cache National Forest

C54. The Forest Service should not include the Little Provo Deer Creek segment in the suitability study for designation because this river segment has no outstanding or remarkable value other than Cascade Springs. [3-80d].

Response: Little Provo Deer Creek would be determined "not suitable" for designation in Alternatives 2, 4, and 5. See the ROD for the rationale for the choice of rivers and the selected alternative.

C55. The Forest Service should designate Blacks Fork because of its scenic, historical, and cultural resources. [3-84a].

Response: A suitable determination for East Fork Blacks Fork is being recommended in Alternative 5 and West Fork Blacks Fork is being recommended in Alternatives 3 and 5. Appendix A – Suitability Evaluation Reports contains a description of ORVs on pages A-415 to A-428. See the ROD for the rationale for the choice of rivers and the selected alternative.

C56. The Forest Service should designate 3 miles of Blacks Fork, 6 miles of Beaver Creek, and 20 miles of the high country river course of the Provo River. [3-87].

Response: A suitable determination for East Fork Blacks Fork (10 miles) is being recommended in Alternative 5 and West Fork Blacks Fork (12 miles) is being recommended in Alternatives 3 and 5. Appendix A – Suitability Evaluation Reports contains a description of Blacks Fork on pages A-415 to A-428.

A suitable determination for Middle Fork Beaver Creek (11 miles) and West Fork Beaver Creek (10 miles) is being recommended in Alternatives 3, 5, and 6 and Beaver Creek (9 miles) is being recommended in Alternative 6. Appendix A – Suitability Evaluation Reports contains a description of Middle Fork Beaver Creek and West Fork Beaver Creek on pages A-394 to A-407 and Beaver Creek on pages A-524 and A-579.

A suitable determination for North Fork Provo River (1 mile) is being recommended in Alternatives 3 and 6. Appendix A – Suitability Evaluation Reports contains a description of North Fork Provo River on page A-360.

See the ROD for the rationale for the choice of rivers and the selected alternative.

C57. The Forest Service should not designate Little Bear Creek, Little Bear Spring to mouth because it is impractical. [3-98].

Response: Little Bear Creek: Spring to mouth would be determined "not suitable" for designation in Alternatives 2, 4, 5, and 7. Appendix A – Suitability Evaluation Reports contains a description of Little Bear Creek on page A-559. See the ROD for the rationale for the choice of rivers and the selected alternative.

C58. The Forest Service should designate Little Bear Creek as Scenic. [3-99].

Response: A suitable determination for Little Bear Creek with a classification of Scenic is being recommended in Alternatives 3 and 6. Appendix A – Suitability Evaluation Reports contains a description of Little Bear Creek on page A-559. See the ROD for the rationale for the choice of rivers and the selected alternative.

C59. The Forest Service should designate proposed segments of the Logan River for the following reasons:

- Because all eligible segments of a river system should be designated to ensure adequate protection. [3-104a].
- Because the ORVs of the river recognized in the 1990s continue to be a compelling rationale for designation. [3-105c].
- To preserve opportunities for solitude and contemplation. [3-107a].
- Because of its uniqueness. [3-107d].

Response: A suitable determination for Logan River is being recommended in Alternatives 3 and 6. Appendix A – Suitability Evaluation Reports contains a description of Logan River on pages A-508 through A-523. See the ROD for the rationale for the choice of rivers and the selected alternative.

C60. The Forest Service should release remaining segments in the Logan Ranger District from suitability in Alternative 3. [3-118].

Response: As described in the DEIS on page 2-2, in Alternative 3, 43 river segments would not be recommended for inclusion in the National System.

C61. The Forest Service should designate Temple Fork as Scenic. [3-120, 3-121].

Response: A suitable determination for Temple Fork as Scenic is being recommended in Alternatives 3 and 6. Appendix A – Suitability Evaluation Reports contains a description of Temple Fork on page A-538. See the ROD for the rationale for the choice of rivers and the selected alternative.

C62. The Forest Service should not designate Temple Fork, source to mouth. [3-123].

Response: Temple Fork: Source to mouth would be determined "not suitable" for designation in Alternatives 2, 4, 5, and 7. See the ROD for the rationale for the choice of rivers and the selected alternative.

C63. The Forest Service should designate Bunchgrass Creek as Scenic. [3-125].

Response: A suitable determination for Bunchgrass Creek as Scenic is being recommended in Alternatives 3 and 6. Appendix A – Suitability Evaluation Reports contains a description of Bunchgrass Creek on page A-559. See the ROD for the rationale for the choice of rivers and the selected alternative.

C64. The Forest Service should designate 6 miles of the wild Main Fork Weber River. [3-127].

Response: The Forest Service does not have the ability to designate river segments, only Congress can confer on them Wild and Scenic River designation status. The Main Fork Weber River did not meet the criteria of Alternatives 3, 4, 5, 6, or 7. Appendix A – Suitability Evaluation Reports contains a description of Main Fork Weber River on page A-565. See the ROD for the rationale for the choice of rivers and the selected alternative.

C65. The Forest Service should include Red Butte Creek in the alternatives. [3-134].

Response: The Forest Service does not have the ability to designate river segments, only Congress can confer on them Wild and Scenic River designation status. Red Butte Creek did not meet the criteria of Alternatives 3, 4, 5, 6, or 7. Appendix A – Suitability Evaluation Reports contains a description of Red Butte Creek on page A-609. See the ROD for the rationale for the choice of rivers and the selected alternative.

C66. The Forest Service should designate Left Hand Fork Blacksmiths Fork because it has been damaged by over-use and should be restored [3-137a] because of its ORVs. [3-137b].

Response: The Forest Service does not have the ability to designate river segments, only Congress can confer on them Wild and Scenic River designation status. Left Hand Fork Blacksmiths Fork did not meet the criteria of Alternatives 3, 4, 5, 6, or 7. Appendix A – Suitability Evaluation Reports contains a description of Left Hand Fork Blacksmiths Fork on page A-501. See the ROD for the rationale for the choice of rivers and the selected alternative.

C67. The Forest Service should remove Left Hand Fork Blacksmiths Fork from all DEIS action alternatives. [3-139].

Response: The Forest Service does not have the ability to designate river segments, only Congress can confer on them Wild and Scenic River designation status. Left Hand Fork Blacksmiths Fork did not meet the criteria of Alternatives 3, 4, 5, 6, or 7. Appendix A – Suitability Evaluation Reports contains a description of Left Hand Fork Blacksmiths Fork on page A-501. See the ROD for the rationale for the

choice of rivers and the selected alternative.

C68. The Forest Service should designate Spawn Creek as Wild. [3-132].

Response: A suitable determination for Spawn Creek as Scenic is being recommended in Alternatives 3 and 6. When the Wasatch-Cache determined Spawn Creek was eligible, they also determined a tentative classification of Scenic because it is accessible in places by Forest Service Road 20164 and Spawn Creek Trail 2134. Appendix A – Suitability Evaluation Reports contains a description of Spawn Creek on page A-545. See the ROD for the rationale for the choice of rivers and the selected alternative.

C69. The Forest Service should not designate Spawn Creek. [3-133].

Response: Spawn Creek would be determined "not suitable" for designation in Alternatives 2, 4, 5, and 7. Appendix A – Suitability Evaluation Reports contains a description of Spawn Creek on page A-545. See the ROD for the rationale for the choice of rivers and the selected alternative.

C70. The Forest Service should designate the area from the Provo River to Trial Lake down Mirror Lake Highway. [3-95].

Response: This river segment is referred to as Provo River: Trial Lake to U35 Bridge. A suitable determination for Provo River: Trial Lake to U35 Bridge is being recommended in Alternatives 3 and 6. Appendix A – Suitability Evaluation Reports contains a description of Provo River on page A-587. See the ROD for the rationale for the choice of rivers and the selected alternative.

C71. The Forest Service should designate Middle Fork Weber River to preserve its primitive environment and the waterfall it contains. [3-126].

Response: A suitable determination for Middle Fork Weber River: Source to Forest Boundary is being recommended in Alternative 5. Appendix A – Suitability Evaluation Reports contains a description of Middle Fork Weber River on page A-572. See the ROD for the rationale for the choice of rivers and the selected alternative.

C72. The Forest Service should recommend Boundary Creek as suitable. [3-154].

Response: A suitable determination for Boundary creek is being recommended in Alternative 6. Appendix A – Suitability Evaluation Reports contains a description of Boundary creek on page A-488. See the ROD for the rationale for the choice of rivers and the selected alternative.

Future Generations

C73. The Forest Service should designate all river segments as wild and scenic to preserve them for future generations. [2-33e, 2-41b, 6-2]. The Forest Service should select Alternative 6. [4-54d]. More specifically, the Forest Service should designate Whiterocks River, Green River, Fish and Gooseberry Creeks, Logan River, East Fork Blacks Fork, West Fork Blacks Fork, and Stillwater River. [3-12d, 3-25a, 3-63a, 3-65b, 6-36b, 6-44b, 6-46].

Response: Some commenters, who support a suitability determination, indicate an interest in providing protection for future generations because they value the clean air and water, habitat, species diversity, and other social and ecological characteristics these areas provide. This concern is directly addressed by the proposed Alternatives 3 through 7.

See response to comment C40 for Whiterocks River, C41 for Green River, C49 for Fish and Gooseberry Creeks, C59 for Logan River, and C55 for East Fork Blacks Fork and West Fork Blacks Fork.

A suitable determination for Stillwater Fork is being recommended in Alternatives 3, 6, and 7. Appendix A – Suitability Evaluation Reports contains a description of Stillwater Fork on page A-465. See the ROD for the rationale for the choice of rivers and the selected alternative.

C74. The Forest Service should protect all the rivers in Utah's Forests as a hedge against global warming and for future generations. [6-24a, 6-24b].

Response: See response to comment C5 regarding global worming and C73 regarding future generations.

C75. The Forest Service should select Alternative 2 to ensure access to needed water supplies by future generations. [4-24a].

Response: Some commenters who support Alternative 2 indicate a concern for future generations. Their concern is that future generations will not be able to participate in their current way of life which is dependent on resource use, and that future generations will not have access to public land. Chapter 3 of the DEIS disclosed the likely short and long-term effects of the alternatives on access to and use of river corridors.

Multiple Use

C76. The Forest Service should select Alternative 2 because designation is not needed to protect the rivers and would impede multiple use management. [4-25b].

Response: Protection of river values comes in many forms. Wild and Scenic River protection preserves free flow and maintains or enhances its ORVs. It is a high standard of protection. Similar protections could be provided by other designations, forest plan direction, standards and guidelines, but Wild and Scenic River designation represents Congressional decision to protect the river for all citizens of the United States in perpetuity, not subject to administrative changes. In this sense it is a multiple-use option. Wild and Scenic River designation does not adversely affect multiple-use per se, but it could constrain or limit the suite of multiple uses allowed on or within the designated river corridor to only those other uses compatible with preserving free flow and maintain or enhancing the ORVs of the river.

All alternatives comply with the laws governing the Forest Service. The Multiple-Use Sustained-Yield Act (MUSYA) authorizes and directs that national forests be managed under principles of multiple use and to produce a sustained yield of products and services, and for other purposes. It does not require multiple uses on all acres, but recognizes a broad range of uses contained with the National Forests. It also directs that National Forests shall be administered for outdoor recreation, range, timber, wilderness, watershed, and wildlife and fish purposes. The National Forest Management Act (NFMA) requires the use of the MUSYA to provide the substantive basis for forest planning and projects. As used in the proposed alternatives, sustainability embodies these congressional mandates including the requirements of the Federal Land Policy and Management Act (FLPMA), Resources Planning Act (RPA), NFMA, and other laws. The interrelated and interdependent elements of sustainability are social, economic, and ecological as described in the DEIS, Chapter 3. The proposed alternatives are intended to be responsive to the desires and needs of present and future generations of Americans, for the multiple uses of National Forest System lands. Proposed site-specific (multiple use) activities would be analyzed in a separate NEPA document.

C77. The Forest Service should continue to manage Little Provo Deer Creek for multiple-use

benefits. [2-105].

Response: The Forest Service will continue to manage the Little Provo Deer Creek for multiple use as directed by the Multiple-Use Sustained-Yield Act. See response to comment C76.

C78. The Forest Service should not designate rivers or streams within the Blacks Fork watershed including Blacks Fork or East Fork Smiths Fork to allow for multiple uses such as grazing, timber harvest, and maintenance of forest health. [3-89, 3-91c]. The Forest Service should not designate East Fork Smiths Fork because designation could harm the historic uses of this area. [3-136]. The Forest Service should not designate the Blacks Fork River or any of its tributaries located on the North Slope of the Uintas Mountains to preserve the rights and interests of the land's historical stewards and the economic benefit to Uinta County. [3-90].

Response: See response to comment C76. Blacks Fork and East Fork Smiths Fork would be determined "not suitable" for designation in Alternative 2, and East Fork Blacks Fork would be determined "not suitable" for designation in Alternatives 2, 3, 4, 6, and 7; West Fork Blacks Fork would be determined "not suitable" for designation in Alternatives 2, 4, 6, and 7; East Fork Smiths Fork would be determined "not suitable" for designation in Alternatives 4, 6, and 7. See the ROD for the rationale for the choice of rivers and the selected alternative. Water development is discussed in response to comment O1, and timber management is discussed in R1.

C79. The Forest Service should analyze and disclose the rationale and justification for proposing segments to the Wild and Scenic Rivers System within the multiple-use mandate. [2-17].

Response: See response to comment C76. See the ROD for the rationale for the choice of rivers and the selected alternative.

River Segment Length

C80. The Forest Service should not designate Utah's rivers as Wild and Scenic because all evaluated segments are too short to justify inclusion. [2-44c]. More specifically, the Forest Service should not designate any segments in the Dixie National Forest, Moody Wash, White Pine Creek, or the Logan River from its confluence with Beaver Creek to the Idaho state line. [3-30, 3-40, 3-43e, 3-101].

Response: To be determined eligible, a river must be free-flowing and, with its adjacent land area, possess one or more ORVs, and recommended classification as Wild, Scenic, or Recreational. As long as these criteria are met, length is not a critical factor in determining eligibility or recommending a river as suitable. Many rivers of short length have already been designated by Congress to be part of the National System. For example, the Horsepasture River in North Carolina is 4.2 miles in length, and the Yellow Dog in Michigan is 4.0 miles. Three river segments in Puerto Rico vary from 2.1 to 4.5 miles in length.

Range of Alternatives

C81. The Forest Service should develop a set of alternatives based on providing an array of preservation schemes to meet the requirements of NEPA. [4-13].

Response: Alternatives were developed to meet the requirements of NEPA. For this proposal a very large or even an infinite number of possible reasonable alternatives exists. Because there is potentially a very large number of alternatives, the Forest Supervisors developed a reasonable number of alternatives

to analyze and compare in the EIS as described in Chapter 2 of the DEIS. An array of preservation schemes is presented in Alternatives 3, 4, 5, 6, and 7.

D. Laws, Regulations, and Policy

This section is divided into the following subsections: Wild and Scenic Rivers Act, National Environmental Policy Act (NEPA) / Administrative Procedure Act (APA), National Forest Management Act (NFMA), Forest Service Handbook (FSH), Federal Land Policy and Management Act (FLPMA), Other, and Dual Protections.

Wild and Scenic Rivers Act

D1. The Forest Service should not have bifurcated the process into separate eligibility and suitability determinations because it is not appropriate to meet the requirements of the Wild and Scenic Rivers Act. [2-1].

Response: Over the past decade, National Forests in Utah have evaluated river segments on the National Forests for their potential eligibility for designation into the National Wild and Scenic Rivers System (National System). Suitability analysis is the next step in wild and scenic river analysis; however, due to timing constraints, budget issues, and workload considerations the National Forests in Utah chose to delay suitability determinations until this study. The Wild and Scenic Rivers Act does not require that a suitability determination be made at the same time as the eligibility study. All eligibility documents prepared by the National Forests in Utah are being considered and are integral to the development of the DEIS, FEIS, and ROD. The majority of the information from eligibility determinations contributed to the information in Appendix A – Suitability Evaluation Reports.

D2. The Forest Service should not consider political criteria over outstandingly remarkable values (ORVs) or other legal standards because it violates the Wild and Scenic Rivers Act. [2-20].

Response: Congress' designation of wild and scenic rivers is an inherently political action. Evaluating their suitability for designation does and should consider the social/political environment along with the biological and physical environment. Support or opposition to designation and the potential for water resources development is described in FSH 1909.12_80, Sec. 82.41 - Basis for Suitability as a factor to consider in a suitability analysis. The Forest Supervisors have considered this as well as other factors in their suitability determinations. Consideration of this factor does not violate the Wild and Scenic Rivers Act.

D3. The Forest Service should revise the Alternative 3 because Federal law and FSH or regulation does not permit using development of surrounding lands as a criterion for excluding rivers from suitability recommendations. [4-28a].

Response: The Forest Supervisors decided to include a suitability factor regarding "an evaluation of the adequacy of local zoning and other land use controls in protecting the river's ORVs by preventing incompatible development" DEIS, page 1-4. This is described as one of the suitability factors that may be considered in the FSH, Section 82.41 – Basis for Suitability, #8. In this construct, the Forest Supervisors are considering whether local zoning and land use controls that apply to private lands near or adjacent to suitable federal wild and scenic rivers are sufficient to help aid in protecting ORVs on a river segment once designated by Congress. In their evaluation those river segments which did not have local private land controls or zoning that would support river designations were rated lower than those having

compatible controls. This criterion applies mainly to river segments with a significant amount of private land near or adjacent to the study river segments. River segments entirely within the National Forest or other federal lands would not be affected by these criteria. In evaluating a river for designation the compatibility of adjacent private land zoning is a factor that can affect the cost of management, the ability to achieve objectives for preserving free flow, and for maintaining or enhancing the ORVs of the river.

D4. The Forest Service should revise Alternative 3 because using the threat of future water development as a criterion for determining the suitability of a river is contrary to the intent of the Wild and Scenic Rivers Act. [4-28b].

Response: The Wild and Scenic Rivers Act was passed partially in response to concerns over water resource development projects and the desire to preserve some rivers in their natural condition. In practice less than 1% of the Nation's rivers have been designated within the Wild and Scenic Rivers System. Many rivers and streams have been dammed or modified in order to provide for flood control, river navigation, recreational use, and hydro-electric power generation. The Wild and Scenic Rivers Act is complementary to other development actions necessary for the health and well being of the citizens of the United States. It is appropriate to consider the development needs of local communities, regions and States against the value of preserving free flow and ORVs for selected river segments.

The Forest Supervisors chose to show this contrast between development and preservation by creating mutually exclusive Alternatives 3 and 4. These alternatives recognize the best rivers in Utah, some with potentially conflicting river developments and others without. By comparing and contrasting between these segments the reader can begin to understand the complexities of designation, the resource trade-offs, the environmental benefits and the economic effects of wild and scenic river designation.

National Environmental Policy Act (NEPA) / Administrative Procedure Act (APA)

D5. The Forest Service should comprehensively study the effects of adding a river segment to the Wild and Scenic Rivers System. [5-25].

Response: The scope, content, and documentation of NEPA analysis in a DEIS is a comprehensive study of the effects of adding a river segment to the National System as required by NEPA. Regulations implementing NEPA are issued by the Council on Environmental Quality and are found at 40 CFR part 1500. Agency direction on NEPA compliance is found in 36 CFR 220. The effects of a river segment addition is evaluated in the DEIS on the following pages: local and state economies and tourism (pages 3-100 to 3-147); private property rights (pages 1-15 to 1-16 and 3-194 to 3-204); agricultural and industrial operations and interests (pages 3-75 to 3-92); water rights, water quality, and water resource planning (pages 3-152 to 3-188); and access to and across river corridors in both upstream and downstream directions from the proposed river segment (pages 3-95 to 3-100).

D6. The Forest Service should revise the DEIS and improve the quality of information provided regarding Mamie and Pine Creek because sufficient information is not provided to make a reasonable decision. [5-1].

Response: This information was updated in Appendix A – Suitability Evaluation Reports.

D7. The Forest Service should have engaged in NEPA analysis as part of the eligibility determination process on the Dixie National Forest to ensure sufficient public involvement and compliance with NEPA. [2-2].

Response: To be eligible for inclusion, a river must be free-flowing and, with its adjacent land area,

possess one or more "outstandingly remarkable" values. The determination of eligibility is an assessment that does not require a decision or approval document, although the results of this inventory need to be documented as a part of the plan document or plan set of documents. (FSH 1909.12_80, Sec. 82.1).

The Fishlake and Dixie National Forests have made available as part of their planning documents, the following eligibility documents: Draft Eligibility Determination of Wild and Scenic Rivers on the Fishlake and Dixie National Forests (December 2004); Fishlake and Dixie National Forests Wild and Scenic River Eligibility Evaluation (April 2007); and Fishlake and Dixie National Forests Wild and Scenic River Eligibility Evaluation (June 2007). These are available on the Web at: http://www.fs.fed.us/r4/dixie/projects/lmp/docs/wsr/index.shtml and http://www.fs.fed.us/r4/rivers/index.shtml.

Eligible river segments for the Dixie National Forest were compiled in two separate processes. River segments found eligible on the Escalante Ranger District were determined eligible during the Grand Staircase-Escalante National Monument planning process. This was an interagency process between the Bureau of Land Management, U.S. Forest Service, and National Park Service. Other river segments found eligible on the Dixie National Forest were determined eligible during forest planning. Eligibility determinations are not required to be done with NEPA analysis. However, cooperating agencies, including Garfield County, were consulted frequently throughout the process of determining eligibility. County governments were provided regular briefings, working meetings, review of draft documents, and even field trips to discuss and experience rivers segments under consideration. Upon completion of eligibility and initiation of the Statewide Suitability effort, Garfield County (and other local counties) were informed of forest decisions. Past comments and objections to river segments were discussed. Finally, the Dixie National Forest followed interagency guidelines for determining eligibility of river segments. Under the interagency guidelines and a statewide MOU (Utah) for wild and scenic rivers, the region of comparison for potential ORVs was identified. In most cases this region of comparison approximated the boundaries of the State of Utah. Therefore, the Dixie National Forest considered National Park Service and other public lands across the State of Utah as a region of comparison for eligibility determinations.

D8. The Forest Service should implement a rating system that emphasizes in-depth evaluation and legal criteria to ensure compliance with NEPA and the Administrative Procedures Act. [2-13].

Response: Suitability evaluation is an inherently subjective process. The Forest Supervisors looked at issues developed from Forest Service personnel, other Federal agencies, scoping comments, information from public meetings, and direction from the Wild and Scenic River Act to develop various themes for the alternatives. The Forest Supervisors then determined which river segments fit into each alternative based on the criteria, which are listed by alternative, described in Chapter 2 of the DEIS. In addition to developing themes for the alternatives, there was an effort to ensure a wide range of alternatives with differing numbers of rivers. Each river was also evaluated separately on its own merits to determine if it should be recommended. There was no effort to pre-determine which rivers were considered more likely to be recommended and there was no priority given to listing rivers in more than one alternative to ensure that a river would be designated.

When the alternatives were developed it was recognized that there were many more ways to organize alternatives and the merits of a river should not be limited by an alternative. Therefore, the selection of rivers to recommend for designation was not constrained by the alternatives. The alternatives were used to display direct, indirect, and cumulative effects from designating river segments. See response to comment C81.

D9. The Forest Service should use objective criteria for designation and should provide the

administrative record supporting removal of rivers from the suitability list to comply with the Administrative Procedures Act. [2-19].

Response: Evaluation of ORVs was completed during eligibility studies. The ORVs were described by river segment in the DEIS, Appendix A – Suitability Evaluation Reports. Criteria were described in Chapter 2 by alternative. If river segments did not meet the criteria, they were not recommended as suitable in that alternative. See the Record of Decision (ROD) for the rationale for the choice of rivers and the selected alternative.

D10. The Forest Service should clarify the nature of the DEIS, the final agency action, and the point where an injured party could seek judicial relief. [5-2].

Response: **Response**: The ROD documents a preliminary administrative recommendation for wild and scenic river designation and qualifies as a legislative EIS. Following the publication of the ROD in the Newspaper of Record(s), there is a 45-day appeal period in which appellants can appeal the decision.

The ROD will contain a preliminary administrative recommendation on suitable river segments which is not appealable. The ROD will also contain forest plan amendments where applicable. The amendments to forest plans of management direction and actual allocation of management areas as a result of the recommendation is appealable, as well as the process or technical adequacy of the analysis.

Following the close of the 45-day appeal period, there is a 45-day review period. The appeal will be reviewed by an Appeal Reviewing Officer and an Appeal Deciding Officer will also review and decide whether to issue either an affirm or remand of the decision. If the project is affirmed and in the event of multiple appeals, the date of the disposition of the last appeal controls the implementation date.

If the appeal is affirmed, the preliminary recommendation will receive further review and possible modification by the Chief of the Forest Service, Secretary of Agriculture, and the President of the United States before a final recommendation is made to Congress. The Congress has reserved the authority to make final decisions on designation of rivers as part of the National System.

National Forest Management Act (NFMA)

D11. The Forest Service should revise the DEIS to account for recent changes to the Planning Rule and clarify how needed modifications to forest plans will provide promised protections of suitable river segments because the changes to the Planning Rule preclude inclusion of commitments in forest plans that will constrain actions. [4-1].

Response: This amendment is proceeding under the transition provisions of the 2008 Rule (36 CFR 219.14), which allow amendments using the procedures of the 1982 rule for forest plan amendments. Currently, all of the forest plans in Utah were prepared under the 1982 planning rule. This amendment would be in effect at least until any forest plan is revised. At the time of revision, the responsible official will have the choice to carry over existing decisions (36 CFR 219.7(a)(5). Additionally, the 2008 rule contains provision for standards if the responsible official determines they are necessary (36 CFR 219.7(a)(3).

D12. The Forest Service should clarify whether the forest plan standards will provide levels of protection for recommended segments that would be greater than those afforded under Alternative 1 to facilitate accurate comparison of effects across alternatives. [4-2].

Response: In Alternative 1 suitability findings would be deferred and current management practices

would continue. All 86 river segments (a total of 840 miles) would continue to be managed as "eligible" for their potential inclusion into the National System, and the Forest Service would continue to use its existing authorities to protect free flow, water quality, ORVs, and recommended tentative classifications (interim management outlined in FSH 1909.12, Chapter 80 - Wild and Scenic River Evaluation).

In most cases, the same levels of protection would exist under the recommended river segments and Alternative 1. Management would continue to be in accordance with existing laws and regulations and land and resource management plans.

D13. The Forest Service should adequately analyze the potential effects of the forest plan amendments required under the action alternatives. [5-26].

Response: The forest plan amendments will reflect the selected alternative. The effects of each alternative have been analyzed and disclosed in the EIS; thus, for whichever alternative is selected, the EIS includes the effects of the associated forest plan amendments.

Forest Service Handbook (FSH)

D14. The Forest Service should not rely on the Forest Service Handbook for authority to protect eligible river segments because the Forest Service Handbook does not have the force of law. [4-3].

Response: The comment is correct insofar as it points out that courts have held some provisions of the Forest Service Handbook and Manual system do not have the force and effect of law and may not be legally enforced by third parties. However, under an array of federal laws, the Forest Service has been granted authority and direction for the management of National Forest System lands, including but not limited to the National Forest Organic Act, National Forest Management Act, Multiple Use Sustained Yield Act, and the Wild and Scenic Rivers Act. Under these authorities, the Forest Service may adopt internal direction through its Manual and Handbook systems regarding the management of lands under its administration. This authority is specifically recognized in 16 U.S.C. 1612(a) and 36 CFR 216. Acting pursuant to these authorities, the Chief of the Forest Service has issued direction for the management of lands found to be eligible or suitable for inclusion in the Wild and Scenic Rivers System pending action by Congress to designate or decline to designate specific rivers.

D15. The Forest Service should determine whether interim protections exceed the scope of the proposed action and should demonstrate a compelling need for interim protections. [5-11].

Response: Interim protection does not exceed the scope of the proposed action. Interim protection applies to our agency actions, projects where we have discretionary authority. Land management plans will be amended to provide interim protection. This is the standard procedure when any river is recommended as suitable. The purpose of interim protection is to maintain the free-flowing status of the river and protect ORVs until such a time as Congress chooses to take action on these rivers. Without interim protection a dam or other land management activity could proceed that would eliminate the free-flowing condition or eliminate the ORV before Congress has a chance to consider designation. The time frame for Congress can range from almost immediately to several years and sometimes beyond ten years. Interim protection is quite important when rivers are not considered for several years.

D16. The Forest Service should suspend interim protection to protect existing and potential water resource development. [5-12].

Response: See response to comment D14. The Forest Service provides internal direction to field units through its directives system, consisting of the Forest Service Manual (FSM) and Forest Service

Handbooks (FSH). The FSM and FSH assist field units in implementing programs established by statutes and regulations. Because a river segment identified for study through agency planning processes is not protected under the Wild and Scenic Rivers Act, protection of its free flow, water quality, and ORVs occurs through agency authority. The FSH states, "The protection necessary to maintain a section 5(d)(1) study river as a potential wild and scenic river may be modified or discontinued for identified rivers upon a finding of ineligibility or nonsuitability (FSH 1909.12_80, Sec. 82.51 – Management Guidelines for Eligible or Suitable Rivers)." Therefore, until such time as a finding of ineligibility or nonsuitability continue to manage eligible segments as described in FSH 1909.12_80.

D17. The Forest Service should acknowledge that its interim protection of eligible or suitable river segments is illegal. [5-13]. The Forest Service should not manage eligible river segments as if they might be included in the Wild and Scenic River System because Congress has conferred no such authority on the Forest Service. [5-14].

Response: The Forest Service does not manage eligible of suitable river segments as if they were designated wild and scenic rivers. Instead interim protection is meant to just protect the values and free-flow of the river segment until Congressional action occurs. See response to comment D15.

D18. The Forest Service should address the impacts of removing interim protection measures. [5-9].

Response: As described in Chapter 3 of the DEIS (see Alternative 2 by resource area) and summarized in Chapter 2, Table 2.4.2 under Alternative 2, if interim protections are removed, protection of river values would revert to the direction provided in the underlying land and resource management plans. Segments are already being managed with existing laws and regulations.

D19. The Forest Service should take action to ensure that the protections described in Alternative 1 are actually in effect because this would provide the best protection for the rivers. [4-19].

Response: See response to comment D15.

D20. The Forest Service should implement a moratorium on any proposed land use authorization that could adversely affect eligibility of a segment to ensure that segments currently eligible would remain so through the designation process. [5-15].

Response: Current Forest Service policy at FSH 1909.12_80, Sec. 82.5 states that to the extent the Forest Service is authorized by statute, a Responsible Official may authorize site-specific projects and activities on National Forest System lands within river corridors eligible or suitable only where the project and activities are consistent with the following:

- 1. The free-flowing character of the identified river is not modified by the construction or development of stream impoundments, diversions, or other water resources projects.
- 2. Outstandingly remarkable values of the identified river area are protected.
- 3. For all Forest Service identified study rivers, classification must be maintained as inventoried unless a suitability study (decision) is completed that recommends management at a less restrictive classification (such as from Wild to Scenic or Scenic to Recreational).

This level of protection has been shown to be adequate to protect river values and free-flow without requiring a moratorium on other actions in order to protect wild and scenic river values.

D21. The Forest Service should allow existing facilities, management actions, and approved uses until designation decisions have been made. [6-25].

Response: In general existing facilities, uses and management actions are allowed to continue after wild and scenic river determinations are made. See also response to comment D20.

Federal Land Policy and Management Act

D22. The Forest Service should have coordinated with Wasatch County during eligibility to comply the Federal Land Policy Management Act. [1-34b].

Response: To be eligible for inclusion, a river must be free-flowing and, with its adjacent land area, possess one or more ORVs. The determination of eligibility is an assessment that does not require a decision or approval document, although the results of this inventory need to be documented as a part of the plan document or plan set of documents. (FSH 1909.12_80, Sec. 82.1). The eligible river segments were part of the forest planning and the National Environmental Policy Act (NEPA) processes, and meet the standards outlined in the Federal Land Policy Management Act.

The Uinta National Forest did invite participation from and coordinate with Wasatch County and others in the Wild and Scenic Rivers inventory process. The Forest contacted the County and others through several mailings, and in response received several letters from the County commenting on Wild and Scenic River eligibility and the inventory process. See below:

2/3/1997: Forest Plan Revision Newsletter #1 mailed to entire Uinta Forest Planning mailing list (about 700 entities including Wasatch County asking them to respond with topics of interest in upcoming revision (wild and scenic rivers inventory and interim protection was specifically identified as one of these areas).

<u>3/12/1997</u>: Letter to interested shareholders initiating wild and scenic river eligibility inventory on the Uinta portion of the Uinta-Wasatch-Cache National Forest. Letter mailed to those who responded to Uinta National Forest Plan Revision Newsletter #1 indicating interest in wild and scenic rivers. This letter included a preliminary inventory and Forest Plan Revision Newsletter #2 (describes wild and scenic river eligibility inventory process, how to participate, contains preliminary list of rivers being considered, and identifies availability of detailed narratives of each segment).

<u>4/2/1997</u>: District Ranger Robert Riddle met with LaRen Provost, Wasatch County Commissioner Chairman, and Robert Mathis, Wasatch County Planner, regarding wild and scenic rivers. Neither County representative supported wild and scenic river eligibility/designation in the County.

7/7/1997: Letter from Sharon Mayes Atkinson, Assistant County Planner, responding to Forest inquiries about wild and scenic rivers inventory and documenting County's concerns about eligibility of rivers in the County.

<u>10/6/1997</u>: A Draft report on wild and scenic rivers inventory sent to those interested for comment and review. The Inventory mailed to about 200 who indicated interest (including Wasatch County Commission). A letter was mailed to another 500 notifying them of report's availability.

<u>11/4/1997</u>: Wasatch County letter signed by Robert Mathis (County Planner) with County policy opposing roadless areas and wild and scenic rivers.

<u>11/18/1997</u>: Wasatch County letter from County Commissioner LaRen Provost acknowledging receipt of Draft Wild and Scenic Rivers inventory (mailed 10/6/97) and opposition to this. This letter also expressed his concern he had not received report until 11/17/97.

<u>11/19/1997</u>: Wasatch County letter to Supervisor Karp, Chief Dombeck, Governor Levitt, senators and Congressman Canon of county policy opposing roadless and wild and scenic rivers in the County.

12/15/1997: Wasatch County letter to Ranger Robert Riddle opposing roadless and wild and scenic rivers in the county, and notifying Ranger Riddle of a new County ordinance stating such.

<u>Winter 1997-1998</u>: Meeting with Wasatch County to discuss wild and scenic rivers inventory (documented in response to comments [#6-1] in Inventory, page G-15).

<u>5/5/1998</u>: Wild and Scenic Rivers Inventory completed and final report mailed to those who commented on draft report. This included Robert Mathis (County Planner) and LaRen Provost (Chair, Wasatch County Commissioners).

<u>11/8/1999</u>: Ranger Julie King contacted Wasatch County Commission Chairman LaRen Provost and discussed the Analysis of the Management Situation and Needs for Change (Wild and Scenic Rivers were one of these) for the Uinta Forest Plan revision.

<u>UNF LRMP Revision</u>: Wild and scenic rivers were identified specifically as a need for change in the scoping document, AMS, and NEPA documents for the Uinta Forest Plan Revision. Wild and scenic rivers inventory results were summarized in Appendix D to the EIS's, and referred to and incorporated in the Forest Plan. Wasatch County was involved throughout the revision process. In responding the scoping and the DEIS, the County did not comment specifically on wild and scenic rivers eligibility or inventory.

<u>Other</u>

D23. The Forest Service should use the instruction booklet, "Wild and Scenic River Review in the State of Utah – Process and Criteria for Interagency Use." [5-7].

Response: The Interagency Whitepaper, "Wild and Scenic River Review in the State of Utah – Process and Criteria for Interagency Use (July 1996)" was considered as described in the DEIS, Section 1.3 – Wild and Scenic Rivers Act, page 1-3.

Dual Protections

D24. The Forest Service should revise the suitability studies to include analysis of whether designation is the best method of protecting the river and alternative protection methods. [2-6, 2-18, 5-82].

Response: The Forest Service, as required by the Wild and Scenic Rivers Act and Forest Service policy, is responsible to evaluate potential additions to the National Wild and Scenic River System, including some river areas located in wilderness or inventoried roadless areas. If the decision makers feel designation is the best method of protecting the river, this will be described in the ROD rationale.

Information regarding "Special Designations" was described in Appendix A – Suitability Evaluation Reports of the DEIS by river segment. This included information such as if the segment was located in a wilderness area, inventoried roadless area, research natural area, a description of the forest plan management prescription, etc.

The location of a river segment, or the kind of plan under which it is managed (e.g., wilderness, resource management plan, etc.), does not limit or enhance its status as a potential wild and scenic river. The

process of considering and evaluating rivers that are potential additions to the National Wild and Scenic Rivers System begins with eligibility determinations. Forest Service policy specifies that "a river segment must be free-flowing and must possess at least one river-related value considered to be outstandingly remarkable." No other factors are considered in determining the eligibility of a river segment.

Designation determinations, similarly, are not limited or enhanced by the management status of a river. In other words, the potential for a river segment to be recommended to Congress for inclusion in the National Wild and Scenic Rivers System has nothing to do with whether the segment is in a wilderness or inventoried roadless area.

If a segment is located in a wilderness area, for example, and is designated by Congress, a river management plan must be developed. If the designation overlaps an area managed as wilderness, or other special designation, there would be no conflict in implementing the required wild and scenic river management actions. The most stringent action would be implemented. The Wilderness Act and the Wild and Scenic Rivers Act, though similar, have different protective provisions.

Designation under the Wild and Scenic Rivers Act will ensure that the free-flowing character of designated rivers and the ORVs identified during the evaluation process will receive special management attention by the Forest Service. Other designations may or may not provide the same level of protection.

Redundancy in protection / dual designation was dismissed as a key issue because it did not drive an alternative (see DEIS, Section 1.11 – Other Issues, page 1-16).

D25. The Forest Service should expand its discussion of how designation would afford additional protections, enhance ORVs, and vary across boundaries. [5-17].

Response: See response to comment D24.

D26. The Forest Service should demonstrate the need for a suitability determination and analyze the Roadless Rule as a connected action. [2-23].

Response: The DEIS, Section 1.4 – Purpose and Need (page 1-4) establishes the purpose and need for the suitability determinations of this analysis. By law the Wild and Scenic Rivers Act requires agencies to evaluate river segments for their potential inclusion in the Wild and Scenic Rivers System. As an agency practice eligibility and suitability determinations have been made through forest planning. With the current changes in the Forest Service Planning Rule, other methods of completing the wild and scenic river study are acceptable. In Forest Guardians, et al. v. United States Forest Service, No. 02-0161, (D.D.C. March 7, 2003) the courts ruled the Forest Service had discretion on the timing and workload for suitability determinations. See also response to comment D24.

The Roadless Rule is currently in effect and its restrictions on road building and timber cutting would apply within inventoried roadless areas (36 CFR Part 294 Roadless Area Conservation; Final Rule; January 12, 2001). The area of overlap with potential wild and scenic river segments is only partial. The Roadless Rule provides a complementary set of requirements that would help protect river values. Appendix A – Suitability Evaluation Reports describes whether each segment is located in, or partially in an inventoried roadless area, approximately how much of the segment is in the Inventoried roadless area.

D27. The Forest Service should acknowledge the wide range of federal and state protections that already exist. [2-29].

Response: Comment noted.

D28. The Forest Service should not eliminate a river from consideration based on the existence of other protections because a Wild and Scenic designation provides protections not afforded by other designations and the Wild and Scenic Rivers Act provides for dual designations. [2-31a, 2-31b].

Response: See response to comment D24. Dual designation (duplicate regulations) is not considered to be a problem because in the case of dual designation the most stringent management requirements would apply.

D29. The Forest Service should not move forward with the proposed action and should not designate segments because existing Forest Service management and regulations are sufficiently protective and are appropriately controlled by Forest Service managers and users. [2-34e, 2-44f, 2-49]. More specifically, the Forest Service should not designate evaluated river segments in southwestern Utah, Whiterocks Canyon, Moody Wash, East Fork Boulder Creek, Pine Creek, Death Hollow Creek, Slickrock Canyon, Cottonwood Canyon, The Gulch, Steep Creek, Gooseberry Creek, Huntington Creek, Lower Left Fork of Huntington Creek, Left Hand Fork Blacksmiths Fork, Blacks Fork, or Smiths Fork. [3-17, 3-43, 3-45f, 3-46a, 3-48b, 3-49b, 3-50b, 3-51b, 3-52b, 3-74a, 3-76a, 3-138, 3-153, 2-50, 3-71b, 3-91b].

Response: We agree that present legislation and regulations allow us to do an appropriate job in protecting the environment and the river values and free flow of rivers within this study. However, the Forest Service, as required by the Wild and Scenic Rivers Act and Forest Service policy, is responsible to evaluate potential additions to the National Wild and Scenic River System, including some river areas located in wilderness areas. In some cases, wild and scenic river management may provide necessary tools to protect the river segments. See the ROD for the rationale for the choice of rivers and the selected alternative.

D30. The Forest Service should not designate Hammond Canyon because Archaeological Resources Protection Act (ARPA), NEPA, NFMA, and FLPMA provide adequate protections for the cultural resources in the canyon. [3-62c, 3-62i].

Response: Regardless of a suitable recommendation of a river segment, the nature of this proposed undertaking will not affect archaeological or historic sites. Archaeological and historic sites are protected from looting, vandalism, and development by The National Historic Preservation Act; The Historic Sites Act of 1935; The Antiquities Act of 1906; and the Archaeological Resources Protection Act (ARPA).

Hammond Canyon would be determined "not suitable" for designation in Alternatives 2, 4, 5, and 7. Appendix A – Suitability Evaluation Reports contains a description of Hammond Canyon beginning on page A-336. See the ROD for the rationale for the choice of rivers and the selected alternative.

D31. The Forest Service should not designate river segments where water quality is a concern because they are already adequately protected. [2-61].

Response: As noted in the DEIS environmental consequences section for water quality, implementation of any alternatives, including no action would have minimal impacts on water quality because management and protection of water quality and Drinking Water Source Protection Zones (DWSPZs) is required by the State and of Federal agencies regardless of this study as per Federal and State laws (DEIS, pages 3-174 to 3-187). The Forest Service is required to minimize detrimental impacts to water quality from other management activities and to ensure that all beneficial uses are preserved.

D32. The Forest Service should acknowledge and not use the designation process to duplicate protection already extended by the Wilderness Act or improperly increase wilderness. [2-30, 2-48]. More specifically, the Forest Service should not designate any of the streams in the Uintas Mountains (High Uintas Wilderness Area), Dark Canyon, North Fork Provo River, Blacks Fork, or Smiths Fork because they are already Congressionally designated and protected by Wilderness Areas. [3-54b, 3-82a, 3-91a, 3-152].

Response: The Forest Service, as required by the Wild and Scenic Rivers Act and Forest Service policy, is responsible to evaluate potential additions to the National Wild and Scenic River System, including some river areas located in wilderness areas. The Wilderness Act and the Wild and Scenic Rivers Act, though similar, have different protective provisions. See response to comment D24.

D33. The Forest Service should designate rivers in the High Uintas Wilderness Area and in the present roadless areas. [2-107, 3-150, 3-151]. The Forest Service should designate all river segments within roadless areas in the Wasatch-Cache and Ashley National Forests because designation will afford additional protection against complacency and loss of these assets. [3-148]. The Forest Service should designate Main Fork Weber River and Middle Fork Weber River because designation would be completely consistent with existing management plans and inventoried roadless areas. [3-128].

Response: The Forest Service, as required by the Wild and Scenic Rivers Act and Forest Service policy, is responsible to evaluate potential additions to the National Wild and Scenic River System, including some river areas located in inventoried roadless areas. The Wild and Scenic Rivers Act and the Roadless Area Conservation Rule (1/12/2001) have different protective provisions. See response to comment D24.

D34. The Forest Service should not designate Fish Creek because the segment is also in an inventoried roadless area. [3-70f].

Response: See response to comments D24 and D33.

D35. The Forest Service should not designate Mill Creek Gorge because it is already protected by other special management designations. [3-77a].

Response: The Forest Service, as required by the Wild and Scenic Rivers Act and Forest Service policy, is responsible to evaluate potential additions to the National Wild and Scenic River System, including some river areas located in research natural areas or a semi primitive non-motorized Recreation Opportunity Spectrum (ROS) setting. The Wild and Scenic Rivers Act and management of research natural areas contain different protective provisions. ROS is another planning tool, but it does not provide any protections.

Mill Creek Gorge did not meet the criteria of Alternatives 2, 3, 4, 5, 6, or 7. Appendix A – Suitability Evaluation Reports contains a description of it on pages A-272 to A-277. See the ROD for the rationale for the choice of rivers and the selected alternative.

D36. The Forest Service should not designate Carter Creek because adequate protections already exist. [3-24].

Response: The Forest Service, as required by the Wild and Scenic Rivers Act and Forest Service policy, is responsible to evaluate potential additions to the National Wild and Scenic River System, including some river areas located in National Recreation Areas.

Carter Creek would be determined "not suitable" for designation in Alternatives 2, 3, 4, 6, and 7. Appendix A – Suitability Evaluation Reports contains a description of it on pages A-16 to A-22. See the ROD for the rationale for the choice of rivers and the selected alternative.

E. Determination of Eligibility and Suitability ____

This section is divided into the following subsections: Determination of Eligibility which includes: Forest Eligibility Determinations, Region of Comparison, Classification Adjustments, Mileage Adjustments and Determination of Suitability.

Determination of Eligibility

Forest Eligibility Determinations

E1. The Forest Service should consider for designation Butts, Arch, and Texas Canyons, the North Fork of Whiskers, including Whisker's Draw; Notch Canyon, Posey Canyon, Leeds Creek Ashdown Creek, Rattlesnake Creek, and the Santa Clara River. [3-146, 2-104, 3-156, 3-144, 3-145].

Response: Rivers must first be found eligible in individual Forest Eligibility processes to be considered in the second stage, this suitability evaluation. These rivers were not found eligible. Please refer to individual forest eligibility reports found at <u>www.fs.fed.us/r4/rivers/</u>.

E2. Forest eligibility analysis not done correctly. [2-102, 2-104, 3-19, 3 -38, 3-80].

Response: Forest eligibility analysis was done correctly. Forests completed eligibility analysis according to the Wild and Scenic River Act, direction, and agency policy. Evaluation of river eligibility is an objective process conducted by agency professionals, primarily the Forest Service, and in the case of the Dixie and Fishlake National Forest coordinated with the BLM and National Park Service. See response to comment B15. Eligibility identified the free flowing nature of the segment, at least one outstandingly remarkable value (ORV), and tentative classification. The Forest Service does not have the ability to designate river segments, only Congress can confer on them Wild and Scenic River designation status.

E3. The Forest Service should more closely involve Wyoming local governments in the eligibility study phase. [1-27].

Response: During eligibility, the Wyoming Farm Bureau was on the mailing list to receive documents from the Ashley National Forest. Open houses were held in Manila, Utah and Green River, Wyoming on July 15, 2004. Informal contacts were made through regular meetings of Flaming Gorge District Ranger and Wyoming commissioners.

Uinta County and its citizens were closely involved during the Wasatch-Cache National Forest's eligibility study and further recognized as a cooperating agency during Forest Plan Revision as the eligibility phase was finalized. Countless meetings were held with the Uinta County Planner, the Uinta County Commissioners, and the Uinta County Resource Committee to address their concerns about many issues, one of which was Wild and Scenic Rivers.

Region of Comparison

E4. The Forest Service should include in the DEIS an adequate and consistent assessment of

whether ORVs are extraordinary when compared to other, similarly situated rivers. [5-16].

Response: During the eligibility studies, the Forests considered the following:

- In order to be assessed as outstandingly remarkable, a river-related value must be a unique, rare, or exemplary feature that is significant at a comparative regional or national scale. A river-related value would be a conspicuous example of that value from among a number of similar examples that are themselves uncommon or extraordinary. (FSH, Chapter 80, 82.14, page 14)
- The interdisciplinary team must identify the area of consideration that will serve as the basis for meaningful comparative analysis. This area of consideration is not fixed; it may be a national forest, grassland, prairie, or comparable administrative unit, a portion of a state, or an appropriately scaled physiographic or hydrologic unit. Once the area of consideration is identified, a river's values can then be analyzed in comparison with other rivers. (FSH, Chapter 80, 82.14, page 14)
- Comparative regions should not be so large as to deem outstandingly remarkable rivers to only those that stand out as the very best in the nation, nor so small that most rivers qualify as exemplary in some way. Within each region, like rivers should be assessed against each other to allow comparison of similar types of river resources. (USDI BLM, NPS and USDA FS 1996).

Each Forest defined an appropriate Region of Comparison. The Uinta and Wasatch-Cache National Forests delineated a Region of Comparison for each resource value defined in section 1(b) of the WSRA (e.g., scenic, geologic, etc.). The Ashley, Fishlake and Dixie, and Manti-La Sal National Forests delineated the Region of Comparison by ecological sections (i.e., broad areas of similar regional climate, geomorphic process, stratigraphy, geologic origin, and drainage networks) and by values, with the exception that the Region of Comparison for the Historical Value was based on State boundaries, political divisions and subdivisions. The Regions of Comparison for the eight segments on the Dixie NF (analyzed in the GSENM Management Plan) were analyzed by outstandingly remarkable value.

Thus ORVs are river-related and unique, rare or exemplary and significant at a comparative regional or national scale. This information is described in the individual forest eligibility reports located at www.fs.fed.us/r4/rivers.

E5. The Forest Service should acknowledge that ORVs do not require rarity to qualify a river as Wild and Scenic. [2-10].

Response: The respondent is correct that the ORV may be either unique, rare, or exemplary according to Forest Service Handbook procedures. See response to comment E4.

E6. The Forest Service should demonstrate that proposed river segments contain outstandingly remarkable water related value within a region of comparison. The Forest service should not designate the Upper Whiterocks, East Fork Whiterocks, Middle Whiterocks, Slickrock Canyon, Cottonwood Canyon Rivers or East Fork Boulder, Pine, Death Hollow, Steep Creeks, as the identified ORV is not unique to in the its region. [2-9, 3-20, 3-22, 3-23, 3-45, 3-46, 3-48, 3-49, 3-50, 3-51, 3-52].

Response: See response to comment E4.

E7. The Forest Service should not designate Cart Creek or Lower Main Sheep Creek because the streams are not regionally or nationally significant. [3-6, 3-4].

Response: The Ashley National Forest found a regionally significant cultural outstandingly remarkable value (ORV) for Cart Creek. It also found Lower Main Sheep Creek ORVs of Recreation, Geologic/Hydrologic, Fisheries, Wildlife and other similar values (ecology) significant at a regional level.

See the Forest eligibility report for more information available at www.fs.fed.us/r4/rivers.

E8. The Forest Service should evaluate a reasonable region of comparison around Dixie National Forest, because nearby National Parks were not adequately considered. [3-39].

Response: The Dixie National Forest included the National Parks is their analysis as seen in the region of comparison maps available in their eligibility reports at www.fs.fed.us/r4/rivers.

Classification Adjustments

E9. The Forest Service should designate White Pine Creek as Wild. [3-129].

Response: A suitable determination for White Pine Creek is being recommended as Scenic in Alternatives 3 and 6. Appendix A – Suitability Evaluation Reports contains a description of why White Pine Creek was classified as Scenic on page A-532. This information is described in the Wasatch-Cache Revised Forest Plan, Appendix VIII – Protection Standards for Eligible Wild and Scenic River Segments which is located at www.fs.fed.us/r4/rivers. Classification is tentative until designation. See the Record of Decision (ROD) for the rationale for the choice of rivers and the selected alternative.

E10. Little Provo Deer Creek should not be classified as Recreational. [3-81].

Response: During eligibility the forest identified the free flowing nature of the segment and that is has an ORV. The river was given a tentative classification of Recreational based on the level of development in the river corridor, not the type of recreation that occurs on the river. A parallel road which fjords the stream several times is compatible with a Recreational classification.

E11. The Forest Service should designate Beaver Creek as Recreational. [3-115].

Response: The Forest Service does not have the ability to designate river segments, only Congress can confer on them Wild and Scenic River designation status. A suitable determination for Beaver Creek (9 miles) is being recommended as Recreational in Alternatives 3 and 6. Appendix A – Suitability Evaluation Reports contains a description of Beaver Creek on pages A-524 and A-579.

E12. The Forest Service should not designate the Green River because existing built elements make the segment ineligible or the Green River should be designated as Recreational. [3-27, 3-28].

Response: The Green River meets the requirements for a Scenic classification as identified in the Forest Service Handbook 1909.12_80, Sec. 82.3 – Classification, because the stream and stream corridor is or has the following:

- Free of impoundments.
- Accessible in places by roads.
- Roads may occasionally reach or bridge the river. The existence of short stretches of conspicuous or longer stretches of inconspicuous roads.
- Water quality and flow sufficient to maintain ORVs.

For all Forest Service identified study rivers, classification must be maintained as inventoried unless a suitability study (decision) is completed that recommends management at a less restrictive classification (such as from Wild to Scenic or Scenic to Recreational).

E13. The Forest Service should not designate Middle Beaver Creek or West Beaver Creek because they do not qualify as Scenic segments. [2-110].

Response: The lower parts of Middle Fork Beaver and West Fork Beaver are classified as Scenic as identified in the Forest Service Handbook 1909.12_80, Sec. 82.3 – Classification, because the stream and stream corridor is or has the following:

- Free of impoundment.
- Largely primitive and undeveloped. No substantial evidence of human activity.
- Presence of small communities or dispersed dwellings or farm structures is acceptable.
- The presence of grazing, hay production or row crops is acceptable.
- Evidence of past logging or ongoing timber harvest is acceptable provided the forest appears natural from the river bank.
- Accessible in places by road.
- Roads may occasionally reach or bridge the river. The existence of short stretches of conspicuous road or longer stretches of inconspicuous roads or railroads is acceptable.

For all Forest Service identified study rivers, classification must be maintained as inventoried unless a suitability study (decision) is completed that recommends management at a less restrictive classification (such as from Wild to Scenic or Scenic to Recreational).

E14. The Forest Service should not designate West Fork Whiterocks River because the eligibility for this segment was not properly analyzed and it does not meet suitability criteria. [3-19].

Response: See response to E3. The Scenic classification given to West Fork Whiterocks River relates not to its ORV, but to the level of development in the river corridor. A road crosses the segment but does not parallel it significantly.

Mileage Adjustments

E15. The Forest Service should designate Temple Fork and change the segment to "source to confluence with Spawn Creek." [3-122].

Response: The Temple Fork Segment was found eligible from it's source to it's confluence with the Logan River based on the fact that its ORV, Fish could be found in that stretch and protecting the whole segment would be important to protect the ORV, as is related in the SER (see DEIS, Appendix A – Suitability Evaluation Reports, page 539). A suitable determination for Temple Fork is being recommended in Alternatives 3 and 6. Appendix A – Suitability Evaluation Reports contains a description of the Temple Fork on pages A-538 to A-544. Final determination of suitability of the segment as well as length and classification will be found in the ROD.

E16. The Forest Service should combine South Fork, North Fork, and Ashley Gorge Creeks and designate the entire 24-mile segment. [3-10].

Response: The Forest Supervisors will determine which segments are suitable for designation. See the ROD for the rationale for the choice of rivers and the selected alternative.

E17. The Forest Service should reconsider for designation only the Wild class segment of High Creek on the Logan Ranger District. [3-119].

Response: Neither section of High Creek met the criteria of Alternatives 3, 4, 5, 6, or 7. Appendix A – Suitability Evaluation Reports contains a description of it on page A-86. See the ROD for the rationale for the choice of rivers and the selected alternative.

Determination of Suitability

E18. The Forest Service should submit the full array of eligible segments for Congressional review. [2-3].

Response: The analysis and descriptions of all river segments will be sent to Congress for review along with a recommendation from the Forest Service. It is possible that Congress could choose segments that aren't in the list of segments recommended by the Forest Service for suitability. See also response to comment C15.

E19. The Forest Service should reconsider which rivers have been determined to be suitable because many of the evaluated rivers do not meet the criteria established by Congress. [2-5].

Response: The Forest Service feels these river segments do meet eligibility criteria. To be determined eligible, a river must be free-flowing and, with its adjacent land area, possess one or more outstandingly remarkable values (ORVs). Please refer to individual forest eligibility reports found at: <u>www.fs.fed.us/r4/rivers/</u>. See response to comment C80 regarding length and comment D24 regarding roadless, wilderness, and other protections.

E20. The Forest Service should not recommend any segments in Garfield County because the DEIS does not provide a valid basis for recommendation. [2-103].

Response: The DEIS provides a comparative analysis of the effects of implementing alternatives that would or would not recommend segments as suitable. Eligibility is discussed in various forest documents and is available on the web under "eligibility Reports" at: http://www.fs.fed.us/r4/rivers/index.shtml.

E21. The Forest Service should retain the same classifications for rivers across all alternatives because potential development should not affect classification. [4-14].

Response: Classification is determined by the development and access that currently exist on a river segment. In a suitability study classification as Wild, Scenic, or Recreational could change from one alternative to the other to account for future projects that could be accommodated by a classification change. In this study classification did not change among any of the alternatives. However, in some cases, errors in classification were discovered between eligibility and suitability. Classification was changed and rationale noted in the DEIS on North Fork Virgin River (page 3-6), The Gulch (page 3-6), West Fork Smiths Fork (page 3-10), and High Creek (page 3-10).

E22. The Forest Service should take a systems approach to suitability determinations because protection of larger river systems often contributes more to overall river system integrity. [2-14].

Response: One of the suitability factors the Forest Service is considering is contribution to river system or basin integrity. This was described by river segment in the DEIS in Appendix A – Suitability Evaluation Reports.

E23. The Forest Service should weigh whether a river is in an inventoried roadless area and the presence of connected eligible rivers in the determination of suitability because these factors enhance a river's core values. [2-22].

Response: The information regarding inventoried roadless area was described in the DEIS in Appendix A – Suitability Evaluation Reports under the "Suitability Report" section under "special designations" by

river segment. One of the suitability factors the Forest Service is considering is contribution to river system or basin integrity. This was described by river in the DEIS in Appendix A. See response to comment D24 regarding roadless.

E24. The Forest Service should not use support or opposition to designation as a factor for suitability because adequate participation by both local and national citizens may not be possible. [2-26].

Response: All public comments submitted during scoping and the DEIS were considered equally, whether from individuals or from groups both locally and nationally. The content of comments is what matters. User groups and their State, local, and Congressional representatives have all engaged the Forest Service during the scoping and DEIS process. Throughout the process, the Forest Service has sought the broadest possible public involvement. Responses to the DEIS were received from 35 states. See response to comment B3.

During development of the scoping and DEIS no interest group's views or comments were given preferential treatment or consideration, nor did any interest group monopolize the environmental analysis processes, as described in response to comment B1.

The Forest Supervisors decided to document as a basis for suitability, support or opposition to designation as described in the FSH 1909.12, Sec. 82.41. This basis for suitability is also recommended as a possible consideration in The Wild and Scenic River Study Process (December 1999; page 18). Support or opposition has been described in Appendix A – Suitability Evaluation Reports by river segment.

E25. The Forest Service should use a conservative approach to recommending rivers as Wild and Scenic to comply with the original intent of Congress. [2-12].

Response: Comment noted.

E26. The Forest Service should use consistent and clear criteria for determining suitability of rivers to clarify the reasoning behind decisions related to the West Fork Blacks Fork. [2-16a].

Response: A suitable determination for West Fork Blacks Fork is being recommended in Alternatives 3 and 5. Appendix A – Suitability Evaluation Reports contains a description of West Fork Blacks Fork on pages A-415 through A-421. See the ROD for the rationale for the choice of rivers and the selected alternative.

There are 11.9 miles of the West Fork Blacks Fork being recommended as suitable because it met the criteria for Alternatives 3 and 5. This segment begins at the source and ends at the National Forest System lands before traveling through sections of private land. During eligibility, the forest determined the river segment was eligible with a logical terminus at the private land for a total of 11.9 miles.

E27. The Forest Service should use consistent and clear criteria used by other federal agencies for determining suitability of rivers to ensure support from the State of Utah. [2-16b].

Response: See response to comment B15.

E28. The Forest Service should give equal weight to each of the suitability factors to determine the highest and best use of each segment. [2-21].

Response: Suitability is inherently subjective. The Forest Supervisors are not required to give equal

weight to all the suitability factors. The preference and application of factors can vary river by river, segment by segment. See the ROD for the rationale for the choice of rivers and the selected alternative.

E29. The Forest Service should use ORVs as the primary criterion for suitability and only use extremely important potential development activities as a secondary criterion to respect the intent of the Wild and Scenic Rivers Act. [2-24].

Response: See response to comment E28. The Forest Supervisor used the ORVs as key criteria for making their suitability determinations. For a description of ORVs, see DEIS, Appendix A – Suitability Evaluation Reports.

E30. The Forest Service should clarify methods used to determine which rivers are suitable to eliminate the appearance of bias and illogic. [2-4].

Response: See the ROD for the rationale for the choice of rivers and the selected alternative.

E31. The Forest Service should explain its reasons for excluding segments of eligible rivers in the Uinta Mountains from suitability status. [4-4].

Response: See the ROD for the rationale for the choice of rivers and the selected alternative.

F. Scenery _____

This section is divided into the following subsections: Scenic ORV eligibility considerations, comments concerned with protecting scenic ORVs for certain river segments as well as errata corrections.

Scenic ORV Eligibility Considerations

F1. Some of the Scenic outstandingly remarkable value (ORV) eligibility determinations were based on vistas seen from the river, as opposed to river-related vistas.

Response: The commenter is correct that ORVs must be river related. This has been further clarified in the FEIS, Appendix A – Suitability Evaluation Reports. The Forest Service Handbook (FSH 1909.15_80, Sec. 82.14 – Outstandingly Remarkable Values) describes Scenic ORVs "should be directly river-related. That is, they should:

- 1. Be located in the river or on its immediate shorelands (within 1/4 mile on either side of the river);
- 2. Contribute substantially to the functioning of the river ecosystem; and/or
- 3. Owe their location or existence to the presence of the river.

Designate Segments in Order to Protect Scenery

F2. The Forest Service should designate East Fork Blacks Fork and Dark Canyon because of their scenic values. [3-85, 6-35].

Response: Many rivers are scenic, but not outstandingly remarkable for the region of comparison. These determinations were made by the Forests during the eligibility stage of the Wild and Scenic River designation process. The ORV identified for East Fork Blacks Fork is Ecology specifically for the diversity of riparian communities including broad meadows and narrow conifer communities with a variety of associated under story species (DEIS, Appendix A – Suitability Evaluation Reports, page A-423). The ORVs for Upper and Lower Dark Canyon Rivers are geologic and cultural and are described in

the DEIS, Appendix A – Suitability Evaluation Reports, page A-351 and A-357.

F3. The Forest Service should designate Roc Creek, Green River, and Death Hollow to protect their scenic ORVS. [3-29, 6-35].

Response: Roc Creek is determined suitable in Alternatives 3 and 5 and its Scenic ORV was identified at eligibility. Please refer to the Appendix A – Suitability Evaluation Reports, page 112.

Green River is determined suitable in Alternatives 3, 5, 6, and 7 and its Scenic ORV was identified at eligibility. Please refer to the Appendix A – Suitability Evaluation Reports, page 31.

Death Hollow Creek is determined suitable in Alternatives 3, 5 and 7 and its Scenic ORV was identified at eligibility. Please refer to the Appendix A – Suitability Evaluation Reports, page 199. The scenic values of these areas will continue to be protected through the forest plan.

See the ROD for the rationale for the choice of rivers and the selected alternative.

<u>Errata</u>

F4. The Forest Service should correct page 3-17 to reflect 27 segments in Alternative 6, not 17 and modify Table 3.3a.1 to correctly show whether the South Fork of Ashley Creek is recommended under any action alternative. [5-61, 5-68].

Response: Thank you, comment noted and document corrected.

G. Recreation

This section considers comments related to recreation.

Recreation

G1. The Forest Service should move forward with Wild and Scenic River recommendations to preserve rivers and riparian areas from off-road vehicle use. [2-33].

Response: The Forest Service is moving forward with recommendations. As described in FSH 1909.2 82.51 – Management Guidelines for Eligible or Suitable Rivers: motorized travel on land may be permitted, but is generally not compatible with a Wild classification. However, limited motorized uses that are compatible with identified values and unobtrusive trail bridges may be allowed. With a Scenic or Recreational classification, motorized travel on land or water may be permitted, prohibited, or restricted to protect the river values.

Following designation of a river by Congress, motors are allowed on designated wild and scenic rivers subject to congressional intent and river management objectives defined in legislation and through the river planning process. Generally, access routes within the river corridors would continue to be available for public use. However, if that type of use adversely impacted the ORVs identified for the river area, the route could be closed or regulated. (A Compendium of Questions & Answers Relating to Wild & Scenic Rivers 2006).

Acceptability may be determined by historical or valid rights involved, or subject to, specific legislative language, if provided, for motorized vehicles. Motorized use on land or water is best determined by the

river management planning process and considers factors such as impacts (positive or negative) on river values, user demand for such motorized recreation, health and safety to users, and acceptability with desired experiences and other values for which the river was designated. (A Compendium of Questions & Answers Relating to Wild & Scenic Rivers 2006).

G2. The Forest Service should give all rivers in its proposal Wild and Scenic Status to preserve outdoor opportunities and fly fishing opportunities. [2-42a, 2-42b].

Response: A "Find suitable all river segments that were determined to be eligible" alternative was considered, but dismissed from detailed study. The reason it was dismissed is displayed in the DEIS, Section 2.3 – Alternatives Considered but Dismissed from Detailed Study on pages 2-15 to 2-16.

Statewide the recreation activity most common to the segments rated high for the recreation outstanding remarkable value (ORV), is fishing. With close proximity to the urban areas fishing and other outdoor recreation activities are recognized as ORVs. However, not all rivers are suitable for Wild and Scenic status due to development projects and other mitigation. See the ROD for the rationale for the choice of rivers and the selected alternative.

G3. The Forest Service should designate more miles of Utah's rivers for Wild and Scenic status and should designate Whiterocks Canyon to protect its recreational value. [2-43, 3-16].

Response: While it is important to protect the recreational value of our forests, it is also important to maintain the recreational value for the miles proposed to be designated as Wild and Scenic. The Forest Service has selected the rivers that have ORVs (including the Recreational ORV) and that meet the criteria listed in the Wild and Scenic Rivers Act. Each river has its own ORVs to the communities and it is not possible to select and maintain every river as wild and scenic.

A suitable determination for Upper, East Fork, and West Fork Whiterocks River is being recommended in Alternatives 5 and 6 and Middle Whiterocks River is being recommended in Alternative 6. Appendix A – Suitability Evaluation Reports contains a description of Whiterocks River segments on pages A-54 through A-77. See the Record of Decision (ROD) for the rationale for the choice of rivers and the selected alternative.

G4. The Forest Service should designate the Green River as Scenic for the following reasons: to protect it as a trout fishery and endangered species; because it is a Blue Ribbon Fishery; and because it provides high-quality recreation opportunities. [3-25, 3-26].

Response: Comment G4 is just one example of the many comments expressing the importance of maintaining the free-flowing river recreation opportunities of the river being considered for designation. The point made by these comments is one of the key purposes of the Wild and Scenic River Act. This study/FEIS recognizes the importance of these values and is carefully considering them, along with other values, in making a final recommendation.

A suitable determination for the Green River (classified as Scenic) is being recommended in Alternatives 3, 5, 6, and 7. Appendix A – Suitability Evaluation Reports contains a description of ORVs beginning on page A-31. See the ROD for the rationale for the choice of rivers and the selected alternative.

G5. The Forest Service should find the North Fork Virgin River suitable because it provides high quality recreation. [3-41].

Response: The North Fork Virgin River area is a popular and unique recreation destination. People's

enjoyment of free-flowing rivers is one of the reasons for the Wild and Scenic River Act. This interest in free-flowing rivers and the recreational opportunities it provides are important factors the forest supervisors consider, among others, in determining which rivers to recommend for designation.

A suitable determination for North Fork Virgin River is being recommended in Alternatives 3, 5, 6, and 7. Appendix A – Suitability Evaluation Reports contains a description of North Fork Virgin River on pages A-166 through A-173. See the ROD for the rationale for the choice of rivers and the selected alternative.

G6. The Forest Service should not designate Pine Creek, Mamie Creek, Death Hollow Creek, Slickrock Canyon and the Gulch because recreation use is low. Designation would increase traffic to the area increasing stream and stream band degradation and adversely affect wildlife. [3-46, 3-47, 3-48, 3-49, 3-51, 3-94].

Response: The quality of recreation resources is not necessarily always correlated with the quantity of recreation users. The areas noted in this comment are for the most part very remote and rugged, but nonetheless offer an opportunity to explore and enjoy a unique setting and have a world-class recreation experience.

National designation would create more public interest thereby initially increasing use. Recreation use may increase for a few years but will then taper down and gradually level off to pre-designation conditions (DEIS, Section 3.8 – Recreation, page 3-93).

Pine Creek, Mamie Creek, Death Hollow Creek, Slickrock Canyon and the Gulch would be determined "not suitable" for designation as follows: Pine Creek in Alternatives 2, 4, 6, and 7; Mamie Creek in Alternatives 2, 4, and 6; Death Hollow Creek in Alternatives 2 and 4; Slickrock Canyon in Alternatives 2, 3, 4, 5, 6, and 7; and The Gulch in Alternatives 2, 4, 6, and 7. See the ROD for the rationale for the choice of rivers and the selected alternative.

G7. The Forest Service should designate Fish and Gooseberry Creeks to protect their recreational value and to make the wildlife, the fishermen, and the people of Carbon County happy. [3-66].

Response: Many people commented that the quality of the local creeks was an important aspect of their life and that free-flowing creeks improve their quality of life and recreational value. People's enjoyment of free-flowing rivers and creeks is one of the reasons for the Wild and Scenic River Act. The interest of the community in free-flowing rivers and the quality of life they provide is one of the important factors the forest supervisors consider, among others, in determining which rivers to recommend for designation.

A suitable determination for Fish and Gooseberry Creeks is being recommended in Alternatives 4 and 6. Appendix A – Suitability Evaluation Reports contains a description of Fish and Gooseberry Creeks beginning on page A-309. See the ROD for the rationale for the choice of rivers and the selected alternative.

G8. The Forest Service should not designate Fish and Gooseberry Creeks because designation would allow less management flexibility and more responsibility. [3-68].

Response: We are not proposing to put more responsibility on the community or decline flexibility in our management of these areas. Fish and Gooseberry Creeks would be determined "not suitable" for designation in Alternatives 2, 3, 5, and 7. See the ROD for the rationale for the choice of rivers and the selected alternative.

G9. The Forest Service should designate proposed segments of the Logan River for the following

reasons:

- Because it has been designated as a Blue Ribbon Fishery.
- To preserve its scenery and recreational fishing value.
- To preserve the economic value of the river system to the region.
- Because the recreational values should trump water development projects.
- Because it offers superb kayaking opportunities.
- Because it offers high quality recreation.
- To preserve opportunities for solitude and contemplation. [3-105, 3-106, 3-107].

Response: Comment G9 gives a few examples of many comments expressing the importance of maintaining the free-flowing river recreation opportunities of the rivers being considered for designation. The points made show many key purposes of the Wild and Scenic River Act. This study/FEIS recognizes the importance of these values and is carefully considering them, along with other values, in making a final recommendation.

A suitable determination for Logan River is being recommended in Alternatives 3 and 6. Appendix A – Suitability Evaluation Reports contains a description of Logan River on pages A-508 through A-523. See the ROD for the rationale for the choice of rivers and the selected alternative.

G10. The Forest Service should not designate White Pine Creek, source to mouth to preserve the feasibility of an off-highway vehicle trail. [3-130].

Response: See response to comment G1. White Pine Creek has been tentatively classified as Scenic. As described in FSH 1909.2 82.51 – Management Guidelines for Eligible or Suitable Rivers: New roads are permitted to parallel the river for short segments or bridge the river if such construction fully protects the river values (including river's free-flowing character). Bridge crossings and river access are allowed. New trail construction must be compatible with and fully protect identified values. Any proposed off-highway vehicle trails proposed on Federal land adjacent to the eligible river segment would be analyzed in a separate NEPA document, outside of this process.

White Pine Creek would be determined "not suitable" for designation in Alternatives 2, 4, 5, and 7. See the ROD for the rationale for the choice of rivers and the selected alternative.

G11. The Forest Service should recommend Stillwater Fork for designation because of its scenic and recreational values. [3-140].

Response: A suitable determination for Stillwater Fork is being recommended in Alternatives 3, 6, and 7. Appendix A – Suitability Evaluation Reports contains a description of Stillwater Fork on page A-466. See the ROD for the rationale for the choice of rivers and the selected alternative.

The trail and river segments are very popular for photography, painting, horseback riding, fishing, and hiking. Many of the other rivers provide some of the same opportunities but these segments were considered the ones that would make the most significant contribution to the National System of Wild and Scenic Rivers.

G12. The Forest Service should designate headwaters of the Bear River because it provides highquality recreation. [3-141].

Response: The above comment is just one example of the many comments expressing the importance of maintaining the free-flowing river recreation opportunities of the rivers being considered for designation.

The Study/FEIS recognizes the importance of recreation on these segments and is carefully considering them, along with other values, in making a final recommendation. While each segment provides outstanding remarkable recreation opportunities we understand that kayaking, fishing, and hiking activities in this area are unique. Many of the other rivers are being considered but these segments were the ones that would make a significant contribution to the National System of Wild and Scenic Rivers.

A suitable determination for the Left, Right, and East Forks Bear River is being recommended in Alternatives 3 and 6. Appendix A – Suitability Evaluation Reports contains a description on page A-480. See the ROD for the rationale for the choice of rivers and the selected alternative.

G13. The Forest Service should consider the study prepared by the State of Utah and Utah State University on Wild and Scenic Rivers. [5-6].

Response: The Forest Service is working in conjunction with the State of Utah on Wild and Scenic Rivers. At the time of the DEIS the study was not complete therefore we were not able to include it, however the Utah State University *Final Report: Wild and Scenic River Study* (Keith et al. 2007) will be included in the Final EIS.

G14. The Forest Service should provide information supporting the assertion that river segments below Highway 12 are regularly used by residents of Wayne County. [5-60].

Response: The river segments and areas below Highway 12 are not recreation "hot spots" and we have no specific recreation numbers for this area. Quality of recreation opportunities is not always correlated with quantity of users, particularly in remote areas like these. We are not recommending these river segments based on recreation numbers, these segments are adjacent to segments that have already been recommended for designation by the Grand Staircase Escalante National Monument. Additionally, vast numbers (quantifiable) of people are visiting the adjacent areas to these river segments that have been highlighted by the recognition of the GSENM. By including the segments on National Forest System land we are strengthening the river systems that are being recommended.

G15. The Forest Service should modify page 3-92 to reflect the period over which the referenced 11 million visits to National Forests occurred. [5-63].

Response: The 11 million visits was an average number of annual visits from 2002- 2004. These numbers were collected from the National Visitor Use Monitoring survey that occurred on each forest between 2002 and 2004. These surveys take place every five years.

G16. The Forest Service should correct the DEIS to reflect that Posey Trail is No. 166 not No. 116. [5-75].

Response: This information has been updated in the Final EIS.

G17. The Forest Service should not designate Henry's Fork because designation could impede access to King's Peak. [3-135, 3-69d].

Response: As described in the DEIS, Appendix A – Suitability Evaluation Reports on page A-387, this river segment extends 8 miles from Henrys Fork Trailhead to Henry's Fork Lake and is located in the High Uintas Wilderness. Recreation is one of the ORVs found on the Henry's Fork segment and is described as "the shortest and probably the easiest access to Kings Peak" with the existing trail system (page A-388).

Henry's Fork has been tentatively classified as Wild. With a Wild classification, new trail construction should generally be designed for nonmotorized uses and unobtrusive trail bridges may be allowed as long as they are compatible with identified values. If improvements to access are needed, it would have to be compatible with the existing designation of Wilderness or the Wild and Scenic Rivers Act and would be analyzed in a separate NEPA process.

H. Fish and Other Aquatic Species/Habitat _____

This section is divided into the following subsections: Fish and Aquatic Habitat Outstandingly Remarkable Values (ORVs) and Fish Species/Habitat.

Fish and Aquatic Habitat Outstandingly Remarkable Values (ORVs)

H1. The Forest Service should differentiate by cutthroat trout species in the DEIS because some species have special status. [5-32].

Response: Table 3.5.1 will be updated to reflect the appropriate subspecies where known. Much of this information is already found in Table 3.3c.1

Fish Species/Habitat

H2. The Forest Service should not designate river segments with endangered aquatic species because they are already adequately protected. [2-58].

Response: Aquatic species can be added or removed from the United States Department of Interior's "Endangered" or "Threatened" species list. Merely having an "Endangered" species in a river segment will not preclude the river segment from being altered. Having a river segment identified as Wild, or Scenic, or Recreational may help prevent a species from being listed or may provide sufficient protection to cause a species to be delisted. Existing laws (including the Endangered Species Act), policy and directives would protect endangered aquatic species. River segments would be determined "not suitable" for designation in Alternative 2.

H3. The Forest Service should ensure that designation would not affect agreements already in place for the Endangered Fishes Recovery Program [2-75].

Response: We agree. This should occur prior to making the final decision on which rivers are to be recommended under the Wild and Scenic Rivers Act.

H4. The Forest Service should implement a charge on fishing licenses for river protection and conservation. [2-80].

Response: This comment is outside the scope of the analysis. See the purpose and need for the project in DEIS, page 1-4 to 1-5. License fees are approved by State governments.

H5. The Forest Service should designate Reader Creek because of its role in cutthroat trout recovery. [3-14].

Response: A suitable determination for Reader Creek is being recommended in Alternatives 3, 5, and 6. Appendix A – Suitability Evaluation Reports contains a description of Reader Creek on pages A-47 through A-53. See the Record of Decision (ROD) for the rationale for the choice of rivers and the

selected alternative.

H6. The Forest Service should designate the Green River to protect endangered species. [3-25].

Response: A suitable determination for the Green River is being recommended in Alternatives 3, 5, 6, and 7. Appendix A – Suitability Evaluation Reports contains a description of ORVs beginning on page A-31. See the ROD for the rationale for the choice of rivers and the selected alternative.

H7. The Forest Service should designate the Green River as Scenic because it supports trout fishing and endangered species. [3-26].

Response: See response to comment H6.

H8. The Forest Service should designate Moody Wash to protect the potential habitat for special-status fish species. [3-42].

Response: A suitable determination for the Moody Wash is being recommended in Alternatives 3, 5, and 6. Appendix A – Suitability Evaluation Reports contains a description beginning on page A-206. See the ROD for the rationale for the choice of rivers and the selected alternative.

H9. The Forest Service should designate East Fork Boulder Creek because the segment contains a viable population of Colorado River cutthroat trout. [3-44].

Response: A suitable determination for the East Fork Boulder Creek is being recommended in Alternative 5. Appendix A – Suitability Evaluation Reports contains a description beginning on page A-174. See the ROD for the rationale for the choice of rivers and the selected alternative.

H10. The Forest Service should designate Fish and Gooseberry Creeks to protect the fishery of Scofield. [3-63].

Response: A suitable determination for Fish and Gooseberry Creeks is being recommended in Alternatives 4 and 6. Appendix A – Suitability Evaluation Reports contains a description of Fish and Gooseberry Creeks beginning on page A-309. See the ROD for the rationale for the choice of rivers and the selected alternative.

H11. The Forest Service should designate proposed segments of the Logan River for the following reasons: to protect habitat for wildlife and special-status species; to protect Bonneville cutthroat trout; and to protect Bonneville cutthroat trout from grazing impacts. [3-105].

Response: A suitable determination for Logan River is being recommended in Alternatives 3 and 6. Appendix A – Suitability Evaluation Reports contains a description of Logan River on pages A-508 through A-523. See the ROD for the rationale for the choice of rivers and the selected alternative.

H12. The Forest Service should designate proposed segments of the Logan River to preserve its Bonneville cutthroat trout population. [3-106].

Response: See response to comment H11.

H13. The Forest Service should not designate proposed segments of the Logan River because designation is unnecessary to protect Bonneville cutthroat trout and may interfere with their future management. [3-111].

Response: The Logan River would be determined "not suitable" for designation in Alternatives 2, 4, 5, and 7. See the ROD for the rationale for the choice of rivers and the selected alternative. Designation of the segments of Logan River as "Scenic" or "Recreational" is not the only way to provide protection of the native Bonneville cutthroat trout. Forest plans and other documents also provide varying ranges of protection.

H14. The Forest Service should not designate White Pine or Spawn Creek because they do not house Bonneville cutthroat trout. [3-131].

Response: White Pine Creek and Spawn Creek would be determined "not suitable" for designation in Alternatives 2, 4, and 5 (White Pine Creek) and Alternatives 2, 4, and 5 (Spawn Creek). See the ROD for the rationale for the choice of rivers and the selected alternative.

Bonneville cutthroat trout are found in Spawn Creek. The cutthroat trout in White Pine Creek are suspected to be of the Bonneville subspecies.

See:

Lentsch, L; Y. Converse and J. Perkins. 1997. Conservation Agreement and strategy for Bonneville cutthroat trout (Oncorhynchus clarki utah). Utah Division of Wildlife Resources. Salt Lake City, Utah Pub. 97-19. Page 43.

Cowley, P. 2000. Fish surveys conducted in the Logan River Drainage by the Wasatch-Cache National Forest during 1999. Wasatch-Cache National Forest, Salt Lake City, Utah. Pages 11 and 14.

H15. The Forest Service should designate headwaters of the Bear River because of its importance to fish. [3-141].

Response: A number of headwater Bear River tributaries are considered for and recommended as suitable for designation. These include the Hayden Fork, Ostler Fork, Stillwater Fork and Left and Right Forks of the East Fork Bear River in Alternatives 3 and 6, and Ostler Fork and Stillwater Fork in Alternative 7. And an additional stream considered under Alternative 6 includes Boundary Creek which are all headwaters of the Bear River.

H16. The Forest Service should recommend West Fork Smiths Fork as suitable. [3-155].

Response: A suitable determination for West Fork Smiths Fork is being recommended in Alternative 3. Appendix A – Suitability Evaluation Reports contains a description on pages A-442 through A-449. See the ROD for the rationale for the choice of rivers and the selected alternative.

H17. The Forest Service should protect the Logan River because it is one of the last intact river systems in Utah and it supports and protects Bonneville cutthroat trout and other species. [6-45].

Response: Designation of the Logan River segments is considered under Alternatives 3 and 6.

I. Wildlife (Terrestrial) Species/Habitat _

This section considers comments related to wildlife species and their habitat.

Wildlife Species/Habitat

I1. The Forest Service should value the interests of wildlife and the public over the interests of profiteers and politicians. [1-2].

Response: See response to comment B1. In the process of recommending streams or stream segments for designation under the Wild and Scenic Rivers Act the first step is to determine eligibility by looking at the stream for outstandingly remarkable values (ORVs) including fish and wildlife, among others. The second step that we are evaluating at this time is suitability that pulls in the social, economic and political aspects of designation. As the decision makers consider which streams or stream segments to recommend as suitable, they weigh both the eligibility and suitability in the proposal that will be sent to Congress.

12. The Forest Service should give all rivers in its proposal Wild and Scenic status to protect aquatic animals and plants and to provide sanctuary for endangered and threatened animals. [2-40].

Response: The Forest Service does not have the ability to designate river segments, only Congress can confer on them Wild and Scenic River designation status. A "Find suitable all river segments that were determined to be eligible" alternative was considered, but dismissed from detailed study. The reason it was dismissed is displayed in the DEIS, Section 2.3 – Alternatives Considered but Dismissed from Detailed Study on pages 2-15 to 2-16.

Aquatic animals and plants, and all species, in river systems are protected through several different means such as wilderness designation, roadless areas, and goals, objectives, standards and guidelines in forest plans. The Forest Service is required to provide habitat for all native and desired non native species and this is considered in all management decisions.

13. The Forest Service should not designate river segments for the protection of special-status species wildlife habitat because these areas are already protected by existing laws and regulations and standards provided in forest plans. [2-59].

Response: We agree and have attempted not to recommend suitable segments based on protection of special status species habitat. Rivers that are selected to be recommended as suitable will meet some or all of the criteria of the selected alternative. See the ROD for the rationale for the choice of rivers and the selected alternative.

I4. The Forest Service should ensure that designation would not restrict future wildlife habitat improvements because riparian habitats are important for wildlife. [2-60].

Response: The Act requires that ORVs of a designated stream or stream segment be protected. Any proposed work within a designated stream would have to maintain protection of the values that made the stream eligible and free flow.

Fish and wildlife habitat structures can generally be constructed and placed in wild and scenic rivers. Construction and maintenance of minor structures for the protection, conservation, rehabilitation, or enhancement of fish and wildlife habitat is acceptable, provided they do not have a direct and adverse effect on the values of the river, including its free-flowing nature. Structures should be compatible with the river's classification, allow the area to remain natural in appearance, and harmonize with the surrounding environment. An analysis should be conducted to assess the effect on river values. (A Compendium of Questions & Answers Relating to Wild & Scenic Rivers - Revised 2006) In "A Compendium of Questions & Answers Relating to Wild & Scenic Rivers (Revised 2006)," it states that the following types of structures may be permitted, even though they may affect the free-flowing nature of the river, if:

- 1. They mimic normal, naturally occurring events (as opposed to catastrophic) such as trees falling in and across the river, boulders falling in or moving down the river course, minor bank sloughing or undercutting, island building, and the opening or closing of existing secondary channels.
- 2. They do not create unusual hazards or substantially interfere with existing or reasonably anticipated recreation use of the river such as fishing, kayaking, canoeing, rafting, tubing and swimming.
- 3. They do not prevent naturally occurring events such as bank erosion, channel shifting, island building, and bed load or debris movement.

In addition, the following types of structures may be considered to harmonize with the river environment if:

- 1. They are made of native materials, e.g., logs, boulders, rocks (not rip-rapping), vegetation, and so forth.
- 2. Construction materials are kept natural in appearance, e.g., logs with bark as opposed to being peeled.
- 3. Materials are placed in locations, positions, and quantities which mimic natural conditions.
- 4. Anchoring materials, cables, rebar, etc., are installed in such a manner as to be visually acceptable.

I5. The Forest Service should designate Lower Dark Canyon as Wild to protect Mexican spotted owls. [3-57].

Response: A suitable determination for Lower Dark Canyon including Poison Canyon, Deadman Canyon, and Woodenshoe and Cherry Canyons is being recommended in Alternatives 5 and 6. Appendix A – Suitability Evaluation Reports contains a description of Lower Dark Canyon on pages A-349 to A-359. See the ROD for the rationale for the choice of rivers and the selected alternative. All species on National Forest system lands are protected through several different means such as wilderness designation, roadless areas, and goals, objectives, standards and guidelines in forest plans. The Forest Service is required to provide habitat for all native and desired non native species and this is considered in all management decisions.

I6. The Forest Service should designate Hammond Canyon as Wild because it is habitat for Mexican spotted owls. [3-61].

Response: A suitable determination for Hammond Canyon classified as Scenic is being recommended in Alternatives 3 and 6. Hammond Canyon met criteria for a Scenic classification. Appendix A – Suitability Evaluation Reports contains a description of Hammond Canyon beginning on page A-336. See the ROD for the rationale for the choice of rivers and the selected alternative.

Criteria that was used to distinguish between wild and scenic are listed on page 1-3 of the DEIS under the heading of "Tentative Classification." All species on National Forest System lands are protected through several different means such as wilderness designation, roadless areas, and goals, objectives, standards and guidelines in forest plans. The Forest Service is required to provide habitat for all native and desired non native species and this is considered in all management decisions.

17. The Forest Service should designate Fish and Gooseberry Creeks for the following reasons: to protect them for wildlife, plants and the people of Utah; to preserve the freedom of the wildlife; and to preserve southwestern willow flycatcher habitat. [3-63].

Response: A suitable determination for Fish and Gooseberry Creeks is being recommended in Alternatives 4 and 6. Appendix A – Suitability Evaluation Reports contains a description of Fish and Gooseberry Creeks beginning on page A-309. See the ROD for the rationale for the choice of rivers and the selected alternative. All species on National Forest system lands are protected through several different means such as wilderness designation, roadless areas, and goals, objectives, standards and guidelines in forest plans. The Forest Service is required to provide habitat for all native and desired non native species and this is considered in all management decisions.

The 1998 report, "Southwest Willow Flycatchers Surveys on U.S. Forest Service Lands in Utah," did say that Fish and Gooseberry Creeks were "an outstanding example of good riparian habitat," the surveys did not find any southwest willow flycatchers on these streams. Where willow fly catchers are found on these streams, they were not the southwestern willow fly catcher. The U.S Fish and Wildlife Service's, "Endangered, Threatened, Proposed and Candidate Species, Utah Counties," (November 2007) list shows the southwestern willow fly catcher in Emery, Garfield, Grand, Iron, Kane, San Juan, Washington, and Wayne Counties. This will be clarified in the Final EIS, Appendix A – Suitability Evaluation Reports.

18. The Forest Service should designate proposed segments of the Logan River to protect habitat for moose and elk. [3-105e].

Response: A suitable determination for Logan River is being recommended in Alternatives 3 and 6. Appendix A – Suitability Evaluation Reports contains a description of Logan River on pages A-508 through A-523. See the ROD for the rationale for the choice of rivers and the selected alternative. All species on National Forest System lands are protected through several different means such as wilderness designation, roadless areas, and goals, objectives, standards and guidelines in forest plans. The Forest Service is required to provide habitat for all native and desired non native species and this is considered in all management decisions.

19. The Forest Service should designate Whiterocks River because it is home to Rocky Mountain goats. [3-12].

Response: A suitable determination for Whiterocks River is being recommended in Alternatives 5 and 6. Appendix A – Suitability Evaluation Reports contains a description on pages A-54 through A-77. See the ROD for the rationale for the choice of rivers and the selected alternative. All species on National Forest System lands are protected through several different means such as wilderness designation, roadless areas, and goals, objectives, standards and guidelines in forest plans. The Forest Service is required to provide habitat for all native and desired non native species and this is considered in all management decisions.

I10. The Forest Service should designate Left Hand Fork Blacksmiths Fork because it provides wildlife habitat. [3-137].

Response: Left Hand Fork Blacksmiths Fork did not meet the criteria of Alternatives 3, 4, 5, 6, or 7. Appendix A – Suitability Evaluation Reports contains a description of Left Hand Fork Blacksmiths Fork on page A-501. See the ROD for the rationale for the choice of rivers and the selected alternative. All species on National Forest system lands are protected through several different means such as wilderness designation, roadless areas, and goals, objectives, standards and guidelines in forest plans. The Forest Service is required to provide habitat for all native and desired non native species and this is considered in all management decisions.

111. The Forest Service should designate headwaters of the Bear River because of this segment's

importance to migratory birds and other wildlife. [3-141].

Response: A number of headwater Bear River tributaries are considered for and recommended as suitable for designation. These include the Hayden Fork, Ostler Fork, Stillwater Fork and Left and Right Forks of the East Fork Bear River in Alternatives 3 and 6, and Ostler Fork and Stillwater Fork in Alternative 7, and an additional stream considered under Alternative 6 includes Boundary Creek which are all headwaters of the Bear River.

It is true that the Bear River is very important to migratory birds that use the Bear River Bird Refuge at its mouth into the Great Salt Lake. Protection of these headwaters under the Wild and Scenic Rivers Act will add little to the protection already provided by the Wilderness Act.

The headwaters of the Bear are important to many species of wildlife but not any more important than the headwaters of most other drainages on the Uinta Mountains.

I12. The Forest Service should modify Section 3.3d – Wildlife Values, to clarify whether any eligible segments overlap designated habitat for threatened and endangered species. [5-56].

Response: Some stream segments on National Forests in the southern part of the state are within designated critical habitat for federally listed species. Just because an area is designated as critical habitat for a species does not mean that everything within the area is critical habitat. Habitat is only critical if it has all the elements listed in the Federal Register by the Fish and Wildlife Service. No overlay was completed to show overlap because protection as critical habitat is sufficient to protect an area that meets the Federal Register elements for a particular species.

I13. The Forest Service should modify Table 3.13.1 to clarify the meaning of the footnotes and to which table they refer. [5-72].

Response: This chart was copied directly from that provided by the Fish and Wildlife Service. Footnotes A and B define the acronyms "PIF" as Partners in Flight and "BCC" as Birds of Conservation Concern. Footnote C explains that species listed in bold type are PIF species, those in regular type are BCC species and an * indicates they are on both lists. We feel that no changes in the table are needed.

I14. The Forest Service should protect wildlife. [6-3].

Response: Wildlife species in river systems are protected through several different means such as existing laws, wilderness designation, roadless areas, and goals, objectives, standards and guidelines in forest plans. The Forest Service is required to provide habitat for all native and desired non native species and this is considered in all management decisions. Wild or scenic river designation is another method of providing protection.

I15. The Forest Service should preserve the roadless condition of areas surrounding Fish and Goose Creeks to protect elk calving habitat. [6-38].

Response: These areas are presently being managed as "Semi primitive recreation, non motorized" by the Manti-La Sal National Forest. In planning that is now in progress on the Forest that designation would not change.

I16. The Forest Service should protect Fish and Gooseberry Creeks because wild species depend on these ecosystems. [6-36].

Response: See response to comment I7. A suitable determination for Fish and Gooseberry Creeks is being recommended in Alternatives 4 and 6. All species on National Forest System lands are protected through several different means such as existing laws, wilderness designation, roadless areas, and goals, objectives, standards and guidelines in forest plans. The Forest Service is required to provide habitat for all native and desired non native species and this is considered in all management decisions.

J. Cultural Resources _____

This section contains response to comments related to cultural resources.

Cultural Resources

J1. The Forest Service should designate Whiterocks River because of its historical significance and its significance for Native Americans. [3-12].

Response: A suitable determination for the Upper Whiterocks River and the East Fork of the Whiterocks River is being recommended in Alternatives 5 and 6. Appendix A – Suitability Evaluation Reports contains a description on pages A-60 to A-69. See the Record of Decision (ROD) for the rationale for the choice of rivers and the selected alternative.

J2. The Forest Service should designate the Green River as Scenic because of its historical significance. [3-26].

Response: A suitable determination for the Green River with a classification of Scenic is being recommended in Alternatives 3, 5, 6, and 7. Appendix A – Suitability Evaluation Reports contains a description on pages A-30 to A-40. See the ROD for the rationale for the choice of rivers and the selected alternative.

J3. The Forest Service should not designate Pipe Creek. [3-36].

Response: The Pipe Creek segment would be determined "not suitable" for designation in Alternatives 2, 3, 4, 6, and 7. Appendix A – Suitability Evaluation Reports contains a description on pages A-41 to A-46. See the ROD for the rationale for the choice of rivers and the selected alternative.

J4. The Forest Service should designate East Fork Blacks Fork and Blacks Fork. [3-86].

Response: A suitable determination for East Fork Blacks Fork is being recommended in Alternative 5 and West Fork Blacks Fork in Alternatives 3 and 5. Appendix A – Suitability Evaluation Reports contains a description of East Fork Blacks Fork on pages A-422 to A-427 and Blacks Fork on pages A-435 to 441. See the ROD for the rationale for the choice of rivers and the selected alternative.

J5. The Forest Service should designate Left Hand Fork Blacksmiths Fork because of its cultural resources. [3-137].

Response: During eligibility, the Wasatch-Cache National Forest did not find any outstandingly remarkable cultural values for Left Hand Fork Blacksmiths Fork. Left Hand Fork Blacksmiths Fork did not meet the criteria of Alternatives 3, 4, 5, 6, or 7. Appendix A – Suitability Evaluation Reports contains a description of it on pages A-501 to A-507. See the ROD for the rationale for the choice of rivers and the selected alternative.

J6. The Forest Service should revise the description of cultural resources at Hammond Canyon to clarify where the sites are located and whether the sites are river related [5-39a] and to include information that should have been gathered during consultation with Native American Tribes. [3-39].

Response: The eligibility description of cultural resources was reevaluated and updated in the DEIS prior to its release in 2007. See Appendix A – Suitability Evaluation Reports on page A-338 which contained the correct information. See response to comment B10 regarding consultation.

K. Geologic and Hydrologic Values _____

This section contains response to comments related to Geologic Outstanding Remarkable Values (ORVs)/Features. Hydrologic values are addressed in the water section "S. Water Resources and Other Developments."

Geologic ORVS

K1. The Forest Service should designate proposed segments of the Logan River to preserve its unique geologic features. [3-105].

Response: The respondent desires that the Logan River be designated to preserve it unique geologic features. The Forest Service has recognized these unique geologic features as an ORV in the DEIS, Table 3.2.1 on page 3-9, recognizes the Geologic ORV for the Logan River (lower segment), Appendix A – Suitability Evaluation Reports on pages 517 to 518 describes the Geology as an "unparalled cross section of the geologic structure and middle and lower Paleozoic carbonate stratigraphy...".

A suitable determination for the Logan River is being recommended in Alternatives 3 and 6. Appendix A – Suitability Evaluation Reports contains a description of Logan River on pages A-508 through A-523. See the Record of Decision (ROD) for the rationale for the choice of rivers and the selected alternative.

K2. The Forest Service should designate proposed segments of the Logan River because it is one of two unique canyons in the Western United States. [3-105b].

Response: The respondent does not specify why this river is one of two unique canyons in the Western United States. In order to be assessed as outstandingly remarkable, a river-related value must be a unique, rare or exemplary feature that is significant at a comparative regional or national scale (The Wild and Scenic River Study Process –Eligibility, page 12). Therefore, inherent to this study, the Forest Service has recognized these unique values as ORVs for all of the segments. The ORVs specific to the Logan River are described in Appendix A – Suitability Evaluation Reports as Geologic, Fish, Scenery, and Recreation ORVs, page A-509 describes the Logan River as having a unique fishery, page A-512 unique habitat for fish is recognized by the Forest Service and the State of Utah. Appendix A – Suitability Evaluation Reports on pages A-517 to 518 describes the Geology as an "unparalled cross section of the geologic structure and middle and lower Paleozoic carbonate stratigraphy..."

A suitable determination for the Logan River is being recommended in Alternatives 3 and 6. Appendix A – Suitability Evaluation Reports contains a description of Logan River on pages A-508 through A-523. See the ROD for the rationale for the choice of rivers and the selected alternative.

Hydrologic (For Water Comments See "Water Resources and Other Developments")

L. Ecology ____

This section is divided into the following subsections: General, Designate Segments to Protect Ecological Values, and Errata

<u>General</u>

L1. The Forest Service should give all rivers in its proposal Wild and Scenic status to avoid a patchwork of protection and protect complete ecosystems. [2-40, 2-43].

Response: A "Find suitable all river segments that were determined to be eligible" alternative was considered, but dismissed from detailed study. The reason it was dismissed is displayed in the DEIS, Section 2.3 – Alternatives Considered but Dismissed from Detailed Study on pages 2-15 to 2-16. The nature of the Wild and Scenic legislation is to protect some rivers over others, leading to an inevitable patchwork if we are lucky, but most likely an island effect. The alternative is to provide all rivers the same protection offered through the goals, objectives, standards and guidelines in forest plans without the limited additional protection of Wild and Scenic designation.

L2. The Forest Service should give special emphasis to the High Uinta ecosystem. [2-106].

Response: The Forest Service, as required by the Wild and Scenic Rivers Act and Forest Service policy, is responsible to evaluate potential additions to the National Wild and Scenic River System, including some river areas located in wilderness areas. The Wilderness Act and the Wild and Scenic Rivers Act, though similar, have different protective provisions. The Wilderness protection already provided to the High Uinta ecosystem provides an additional layer of protection for aquatic animals and plants, and all species, in river systems in addition to the goals, objectives, standards and guidelines in forest plans. The Forest Service is required to provide habitat for all native and desired non native species and this is considered in all management decisions. See the Record of Decision (ROD) for the rationale for the choice of rivers and the selected alternative.

Designate Segments to Protect Ecological Values

L3. The Forest Service should designate South Fork Ashley Creek because it spans more life zones and East Fork of Blacks Fork to preserve its near –perfect physiognomy. [3-9, 3-97].

Response: The sensitive plant species in these areas have a degree of legal protection from direct and indirect impacts. Many criteria including botanical resources are considered in recommending rivers for Wild and Scenic River designation. The South Fork Ashley Creek did not meet the criteria of Alternatives 3, 4, 5, 6, or 7. Appendix A – Suitability Evaluation Reports contains a description of it on page A-86.

A suitable determination for East Fork Blacks Fork is being recommended in Alternative 5 and West Fork Blacks Fork is being recommended in Alternatives 3 and 5. Appendix A – Suitability Evaluation Reports contains a description of ORVs on pages A-415 to A-428. See the ROD for the rationale for the choice of rivers and the selected alternative.

L4. The Forest Service should designate Dark Canyon, Hammond Canyon, Shale Creek, Fish and Gooseberry because of their contribution to river system/basin integrity. [3-9, 3-53, 3-60, 3-62, 3-97,

4-32, 6-36].

Response: Protection of riparian areas and riverine ecosystems were part of the considerations in determining which rivers to recommend. These same values are also protected by several standards and guidelines in the forest plans. Contribution to river system or basin integrity is described in the DEIS, Appendix A – Suitability Evaluation Reports.

<u>Errata</u>

L5. The Forest Service should correct page 3-58 to reflect 93 miles in Alternative 5, not 97 miles. [5-62].

Response: Thank you, comment noted and FEIS corrected.

M. Botanical Resources _

This section contains response to comments related to botanical resources.

Botanical Resources

M1. The Forest Service should not designate river segments with outstanding botanical resources because they are already adequately protected. [2-57].

Response: Botanical species in river systems are protected through several different means such as existing laws such as the Endangered Species Act, wilderness designation, roadless areas, and goals, objectives, standards and guidelines in forest plans. Wild or scenic river designation is another method of providing protection.

M2. The Forest Service should designate proposed segments of the Logan River to protect habitat for special-status, endangered, and candidate species. [3-105e].

Response: See response to comment I2. The Forest Service does not have the ability to designate river segments, only Congress can confer on them Wild and Scenic River designation status. Plants (including endangered and candidate species) in river systems are protected through several different means such as the Endangered Species Act, wilderness designation, roadless areas, and goals, objectives, standards and guidelines in forest plans. The Forest Service is required to provide habitat for all native and desired non native species and this is considered in all management decisions.

M3. The Forest Service should present the botanical impacts of the alternatives in comparative form to provide a clear choice among options. [5-31].

Response: As outlined in the DEIS, Section 3.4 – Botanical Resources on page 3-63 "Rare Plants The viability of rare plant species and their respective habitats will be promoted with implementation of standards and guidelines, inventory and monitoring, and adherence to Forest Service directives for threatened, endangered, proposed, and sensitive plant species and the Endangered Species Act (ESA). Consistent implementation of standards and guidelines and adherence to Forest Service Management Policy across all National Forest System lands for all alternatives is mandatory for Threatened, endangered, or sensitive (TES) plant species conservation."

The DEIS on page 3-63 describes in the Evaluation of Risk and Uncertainty section that the DEIS does

not directly authorize any "potentially ground disturbing, or habitat altering projects" and should a project be proposed it would have to undergo additional analysis under Forest Services management policy and NEPA and ESA and that "This Forest Service management policy will be employed at a species level in all alternatives to ensure its mandates are achieved and that sensitive species are conserved."

In addition, the DEIS displayed Table 2.4.2 which is a "Comparison of Environmental Effects by Alternative."

N. Mineral Resources _____

This section is divided into the following subsections: Effects of designation on Extractive Industries and Errata.

Effects of Designation on Extractive Industries

N1. The Forest Service should protect resources from extractive industries. [6-7].

Response: Mining, logging, and grazing are all multiple-use activities considered to be appropriate land uses on most areas of National Forest System lands. Grazing is discussed in response to comment O1 and timber management is discussed in response to comment R1.

Designating rivers to specifically curtail mining would be inappropriate in most cases and would be misleading. A Wild designation, when appropriate, would not preclude the continuance of existing valid mining claims. Existing and future mining claims would continue. The primary purpose of the Wild and Scenic River Act is to designate rivers to maintain their free flowing character and protect or enhance the outstandingly remarkable values (ORVs) identified for each river. Other existing multiple- use activities should complement these goals. In some cases practices may have to be modified to protect or enhance ORVs, but in most cases designation of a river will have more to do with maintaining the existing environment rather than requiring a dramatic curtailment of existing activities.

N2. Designation would limit mining and oil and gas exploration because designation creates difficulties in meeting the nation's energy needs. [2-46, 2-51, 2-52].

Response: We agree that oil, gas, and mining activities are important for the local economies of some towns in Utah as well as the energy future of the U.S. Designation will not cause a significant impact on mining activities because no mining will be shut down and there will not be any significant new constraints on the mining activities presently being conducted. Therefore, there will not be any impact on the local economies. See response to comment N1.

N3. Concern the Forest Service should not designate Fish Creek, Bunchgrass, White Pine Creeks because designation would negatively impact current and future oil, gas, and mineral development. [2-53, 3-69, 3-124, 3-130].

Response: Huntington Creek and part of Fish Creek are classified as Recreational. Bunchgrass and White Pine, and the other part of Fish Creek segments are classified as Scenic. Federal lands within the boundaries of river segments, designated and classified as Scenic, or Recreational, are not withdrawn from the mining and mineral leasing laws under the Wild and Scenic Rivers Act. Future Mining claims in designated corridors can be patented only as to the mineral estate and not the surface estate, subject to proof of discovery prior to the effective date of designation. Where the State and Institutional Trust Lands Administration (SITLA) owns both the surface and subsurface there is no limit as private land is

not affected by Wild and Scenic designation.

Federal lands within the boundaries of river segments (generally one-quarter mile from the ordinary high water mark on both sides of the river), designated and classified as Wild, are withdrawn from appropriation under the mining and mineral leasing laws (Section 9 of the Wild and Scenic Rivers Act). No new mining claims or mineral leases can be filed. However, if mines exist with in the boundaries of the eligible river segments they would continue to operate, subject to valid and existing rights and would be encouraged to incorporate standards which protect the ORVs.

N4. The Forest Service should not designate Fish Creek to preserve its viability for gold prospecting. [3-70].

Response: Individuals can pan or suction dredge for gold in designated wild and scenic rivers depending on whether the collecting activity is commercial or non-commercial in nature and subject to riveradministering agency regulation. Mining under the 1872 mining law is a commercial and business activity tied to valid existing rights of claims and is regulated as such (36 CFR 228, 43 CFR 3809, 8365, et al.). Non-commercial locatable mineral collecting for recreational purposes (e.g., hobby collecting, rock-hounding, gold panning, sluicing, or dredging) may be authorized by the BLM or the Forest Service depending on the amounts collected, size and scale of activity, resource values impacted, and river management objectives. This collecting is subject to state, local and other federal regulations and would be analyzed in a separate process.

N5. The Forest Service should not designate Huntington Creek because coal mining operations require crossing Huntington Creek. [3-76b].

Response: Huntington Canyon is currently classified as a Recreational river. Existing and future mining would operate in the corridor, as described in the DEIS on pages 3-81 to 3-82. Holders of mining claims with valid existing rights are allowed to conduct operations necessary for the development, production, and processing of the mineral resource. Mechanical transport, motorized equipment and access to utility corridors may be used after a determination that they are the minimum necessary. However, these activities and the reclamation of all disturbed lands must minimize the effect on the surrounding character of the river. The state highway would continue to be maintained and upgraded with additional river crossings built utilizing construction techniques which protect the river values and free flow (DEIS p 3-95).

<u>Errata</u>

N6. The Forest Service should modify Table 3.6.1 to correctly show whether Carter Creek is recommended under Alternative 5. [5-69].

Response: Thank you. The FEIS has been updated.

O. Range/Grazing

This section contains response to comments related to Range/Grazing.

Range/Grazing

O1. The Forest Service should recognize that grazing is incompatible with Wild and Scenic designation. [2-76]. The Forest Service should not designate the Blacks Fork watershed, East Fork

Boulder Creek, Fish Creek, West Fork Blacks Fork, Hammond Canyon, Upper Dark Canyon, or Mill Creek because designation could reduce, limit, and negatively affect grazing. [2-78, 3-45b, 3-45d, 3-70h, 3-92b, 6-15, 6-16, 6-17].

Response: In most cases, this is not true. As described in the DEIS, Section 3.7 – Range, on pages 3-84 to 3-91, during the eligibility determination, the National Forests in Utah used classification criteria to determine classification as Wild, Scenic, or Recreational rivers. One attribute, among many, was to look at shoreline development and past or ongoing grazing and agricultural production. In general, for a Wild classification a limited amount of domestic livestock grazing or hay production is acceptable. For a Scenic classification, the presence of grazing, hay production, or row crops is acceptable. For a Recreational classification, lands may have been developed for the full range of agricultural and forestry uses. (FSH 1909.12, Sec. 82.3 – Exhibit 01). Therefore, river segments with grazing may be found eligible and recommended as suitable.

It is not the intent of this process to directly address the management of grazing on National Forest System lands; see the purpose and need for the project in DEIS, pages 1-4 to 1-5. Generally, existing agricultural practices (e.g., livestock grazing activities) and related structures would not be affected by designation. However, if a river segment is designated by Congress, grazing is subject to evaluation during the development of the Comprehensive River Management Plan by the river-administering agencies in order to determine whether such uses and activities are consistent with protecting and enhancing the ORVs. Grazing and other uses can continue if and when consistent with protecting and enhancing river values. If these grazing activities or uses are determined inconsistent, then changes in livestock and/or grazing practices may be required. (Refer to DEIS, Section 3.7 – Range, pages 3-84 to 3-91).

O2. The Forest Service should designate Whiterocks Canyon and Logan River from its confluence with Beaver Creek to the Idaho state line as Scenic to protect it from damage caused by grazing. [3-16c, 3-100].

Response: See response to comment O1.

O3. The Forest Service should not designate river segments where the environmental impacts of livestock grazing are of concern because grazing is already regulated by forest plan standards and guidelines. [2-77].

Response: See response to comment O1. Livestock grazing is managed in accordance with existing laws and regulations, each forest's land and resource management plan's standards and guidelines, individual allotment management plans, and annual operating instructions or plans. The Forest Service, as required by the Wild and Scenic Rivers Act and Forest Service policy, is responsible to evaluate potential additions to the National Wild and Scenic River System.

O4. Designation of a river segment should not directly conflict with preferred management practices in allotment management plans in Alternative 3 because current drought conditions (seven years) and implementation of best management practices have temporarily reduced current livestock numbers which could result in a long-term reduction to livestock numbers. [4-8].

Response: See response to comment O1.

O5. The Forest Service should include measures and discussion of potential grazing conflicts. [5-40].

Response: See response to comment O1. Currently, there are no grazing activities or uses that have been determined inconsistent with a suitability recommendation that would require changes in livestock numbers and/or grazing practices on the Ashley, Dixie, Fishlake, Manti-La Sal, or Uinta-Wasatch-Cache National Forest. Currently grazing is not impacting ORVs, classification, or "Free-flowing" character and with proper management of grazing these values can be protected. (Refer to DEIS, Section 3.7 – Range, pages 3-84 to 3-91).

O6. The Forest Service should modify Table 3.3a.1 to correctly show whether the South Fork of Ashley Creek is recommended under any action alternative. [5-68].

Response: Table 3.3a.1 has been corrected.

O7. The Forest Service should support grazing activities. [6-14].

Response: This comment is outside the scope of the analysis. See the purpose and need for the project in DEIS, page 1-4 to 1-5.

O8. The Forest Service should consider banning grazing along the Logan River if it degrades stream banks and fisheries. [6-18].

Response: This comment is outside the scope of the analysis. It is not the intent of this process to directly address the management of grazing on National Forest System lands; see the purpose and need for the project in DEIS, Section 1.4 – Purpose of and Need for Action on pages 1-4 to 1-5.

P. Roads / Rights of Way / Access / Easements ____

This section is divided into the following subsections: Roads/Right of Way, Access, and Easements - Utility.

Roads/Right of Way

P1. The Forest Service should ensure that designation would not impede the state's ability to meet transportation needs. Accordingly, the state is concerned that designating Little Cottonwood Creek, Huntington Creek, Logan River, Lower Logan River, Provo River, Hayden Fork, Beaver Creek, Green River and Lower Main Sheep Creek may impact a state road or U.S. Highway. The state is opposed to any designation that may hinder, delay, or unduly burden the state's ability to maintain and expand the roadway corridor. [2-55, 3-111].

Response: As indicated on page 3-95 of the DEIS existing roads will continue to receive maintenance and bridges, and be replaced and upgraded as necessary. Future state and federal highways or existing state highways within designated corridors may need to modify their construction approach. In the case that one of these rivers were designated the consulting requirements with the Federal Highway Administration (FHWA) for proposed projects involving construction, modification, maintenance, or improvement of roads, bridges, or transportation corridor actions include the following: Federal wild and scenic river-administering agencies need to work with the FHWA pursuant to Section 4(f) of the Department of Transportation Act of 1966 in protecting the values for which the river was designated and in accordance with the river management plan. Any FHWA projects which may affect free flow (i.e., bridges, roadway improvements, etc.) are also subject to evaluation by the river-administering agency under Section 7 of the Act (or in the case of Section 2(a)(ii) rivers, the NPS will evaluate for non-federal

lands).

In some cases the requirements will not change because there are already special requirements. Highway 89 along the Logan River is a good example because it is already designated a National scenic byway, state scenic highway and Forest Service Scenic byway. The net impact of potential constraints has not been quantified. The FEIS will address this issue in descriptive terms because there are so many variables. The FEIS will also address Utah Department of Transportation (UDOT) maintenance activities as well. Generally, the biggest impact with State highway improvements is associated with river crossings. When bridge designs include significant retaining structures of rip-rap upstream of a bridge to protect the under footings, the impact to the free flowing character of the river becomes an issue under Section 7 of the Act. In some cases a Section 7 analysis will preclude or modify a proposed bridge crossing.

P2. The Forest Service should designate proposed segments of the Logan River to protect Logan River from the effects of auto and truck accidents, to protect the river from careless road maintenance, and to complement the National Scenic Byway status of Highway 89. [3-104, 3-107].

Response: The lower section of the Logan River is classified as a Recreational river due to the fact that Highway 89, a national scenic byway parallels the segment in its entirety and crosses the river several times. Designation of the segment would not change the use of the road nor the ability of UDOT to maintain and improve the road. UDOT may need to modify construction approaches to meet new standards. See response to comment P1.

P3. The Forest Service should correct the description of the Provo River in Table 3.9.1 to reflect the presence of roads and rights-of-way in the river corridor. [5-66].

Response: Table 3.9.1 only lists existing rights of way. Many roads exist without rights of way on file with the Bureau of Land Management. All roads are covered in more detail in the SERs under transportation.

P4. The Forest Service should correct erroneous information in the EIS concerning Hammond Canyon related to roads and recognize the longstanding tribal vehicle access route in Hammond Canyon. [5-87, 5-88].

Response: The Manti-La Sal Travel Plan shows no authorized public use road exists within this drainage. Several trails exist. Private land adjacent to the segment may have roads which are not accounted for in the Suitability Evaluation Reports as the Forest Service has no authority to regulate private land. As new information emerges classification of segment can be modified prior to designation as warranted.

P5. The Forest Service should not designate Bunchgrass Creek, source to mouth because Cache County holds an unresolved right-of-way assertion. [3-124].

Response: No evidence of an unresolved right-of-way assertion was found in the land use records held by the Bureau of Land Management. As new information emerges classification of segment can be modified prior to designation if warranted.

P6. Designation would affect access to one or two track roads used for maintenance of existing dams, and diversion structures including the embankments, outlet works, spillways, toe drains, etc and the right to store and release the water for irrigation purposes may be affected by designation into the Wild and Scenic Rivers Act. [3-34, 5-75, 6-9].

Response: Previously established rights will not be foreclosed. Special access for permit administration would not be affected as river designation will not affect valid existing rights.

P7. The Forest Service should correct the descriptions of FDR098 and FDR378 to reflect studies showing that they are not causing erosion. [5-59].

Response: No reference to these forest roads causing erosion was found in the DEIS.

<u>Access</u>

P8. The Forest Service should not designate Utah's rivers as Wild and Scenic because designation would convert lands to Wilderness eliminating motorized access. [2-47, 6-8].

Response: Designation as a Wild and Scenic River is not the same as Wilderness Designation. As stated on page 3-98 of the DEIS neither a finding of suitability nor designation as Wild and Scenic would in itself restrict or eliminate motorized access. Congressional action to designate would require a comprehensive river management plan be developed within three years of designation. Trails and vehicles could be used or built contingent on congressional intent and river management objectives defined in legislation and through the river planning process. Generally, access routes within the river corridors would continue to be available for public use. However, if that type of use adversely affected the ORVs identified for the river area, the route could be closed or regulated. Acceptability may be determined by historical or valid rights involved, or subject to, specific legislative language, if provided, for motorized use (vehicles or watercraft powered by motors). Motorized use on land or water is best determined by the comprehensive river management planning process and considers factors such as effects (positive or negative) on river values, user demand for such motorized recreation, health and safety to users, and acceptability with desired experiences and other values for which the river was designated (Interagency Wild and Scenic Rivers Coordinating Council Q & A Compendium, 2006).

P9. The Forest Service should acknowledge that any recommended roadless designation takes into account the need to access lakes and reservoirs to perform annual maintenance and necessary repairs. [2-54]

Response: This comment is outside the scope of the analysis and the decision framework. Designation of roadless areas is not being analyzed in this study nor is a decision being considered. The roadless areas were used in this analysis to analyze the suitability factor involving current management mechanisms already in place, this information is not new to this study.

Easements - Utility

P10. The Forest Service should not designate Fifth Water Creek to ensure continued access to an existing power line and because a new utility corridor is planned that may need to cross this segment. [3-69c, 3-83, 6-43].

Response: Fifth Water Creek did not meet the criteria for Alternatives 3 through 7. See the ROD for the rationale for the choice or rivers and the selected alternative. As explained on page 3-98 of the DEIS, existing rights of way, as in the utility corridor for the transmission lines over Fifth Water Creek, would continue without modification and future rights of ways on designated segments are possible, however location and construction techniques will be selected to minimize adverse effects on outstanding remarkable values (ORVs).

Q. Social and Economic Resources

This section is divided into the following subsections: Social/Economic General and Costs/Administration.

Social/Economic General

Q1. Designation could impact local economies. [2-33d, 2-34c, 2-41a, 2-46f, 3-5, 3-55c, 3-58, 3-62g, 3-77c, 3-116, 4-24b, 6-4a, 2-34c].

Response: A number of respondents raised concerns about general economic impacts of proposed designations. While some believe that impacts will have positive effects based on support of or increases to local businesses (primarily focused on the direct, indirect, and induced impacts of tourism), others believe that negative effects will result from restrictions placed on water use (primarily focused on project development and agricultural use). A number of respondents raised concerns about the social and economic impact of 1) designation of specific segments, and/or 2) to specific communities. Specific concerns were related to the economic impact of potential restrictions on water sources, rights, flows, and diversions; restrictions on grazing; and restrictions on mining and oil exploration. Social and economic impacts were analyzed in the DEIS, Chapter 3, Section 3.10 – Social and Economic Resources on pages 3-100 to 3-147.

As described in the recently available Utah State University *Final Report: Wild and Scenic River Study* (Keith et al. 2007), while a 'designation effect' has yet to be clearly and scientifically demonstrated, a review of the available literature suggests that designation may be a factor that positively influences recreation demand and associated economic benefits. However, no statistically significant recreational effects of designation currently exist; while some studies indicate the presence of a 'designation effect', others may reflect general long-term trends or the effects of designation in conjunction with other regulations (e.g., the Endangered Species Act (ESA), National Environmental Policy Act (NEPA)) and area factors such as access and publicity.

Economic benefits, costs, and impacts of designation include the *use benefits* of recreation, tourism, and increased property values; the *non-use benefits* of existence values, vicarious use values, option values, and quasi-option (i.e., preservation or bequest) values; *out-of-pocket costs*, such as increased costs to firms or individuals for a variety of goods and services or reduced property values, and *opportunity* costs, including foregone agricultural, timber, mineral, industrial, or residential development (Keith et al. 2007)

Quantifying the positive and negative impacts to local communities requires consideration of the direct, indirect, and induced (or indirect) effects of potential expenditures in different sections of the economy. However, measuring the benefits, costs and economic impacts of Wild and Scenic River designation is not straightforward. Keith et al. (2007) concluded that river recreation appears to generate significant economic impact (benefits) in most cases. One study of the economic value of designating 11 Wild and Scenic rivers in Colorado concluded that the economic benefits were greater than the projected costs (including estimated losses to timber production, grazing, mining, and water development). Previous studies have shown positive economic impact (e.g. direct recreation expenditures associated with the designation of the Farmington River were estimated to have an economic impact of \$4.2 million (in 2007 dollars and 63 jobs) (in Keith et al. 2007).

The Wild and Scenic Rivers Act requires the protection of water flows, water quality, and outstandingly remarkable values (ORVs) in designated rivers. Existing, valid water rights are not affected by designation. For comments and responses specific to water flows, uses, rights, and restrictions please see response to comments under "S. Water Resources and Other Developments."

Generally, existing agricultural policies and related structures would not be affected by designation. Activities and practices inside the corridor are dependent on the type of classification (Wild, Scenic, and/or Recreational), the values for which the river was designated, and the land management objectives. Livestock grazing and agricultural activities may, but do not necessarily, continue at levels practiced at the time of river designation. Grazing and other agricultural uses can continue when consistent with protecting and enhancing river values. (Interagency Wild and Scenic Rivers Coordinating Council Q & A Compendium, 2006). According to Keith et al. (2007), wild and scenic river designation has had some effect on public land grazing. These reported effects were varied (including fencing requirements, development of alternative water sources, or reduction in grazing permits), and wild and scenic river designation may be only one of several factors (including management plans, the ESA, and NEPA). For comments and responses specific to agriculture and grazing please see response to comments under "P. Range/Grazing."

Lands within the boundaries and classified as *scenic* or *recreational* are not withdrawn under the Act from the mining and mineral leasing laws. Federal lands within the boundaries of river areas (in Utah one-quarter mile from the bank on each side of the river) classified as wild are withdrawn from appropriation. Existing valid claims or leases within the river boundary remain in effect, and activities may be allowed subject to regulations that minimize surface disturbance, water sedimentation, pollution, and visual impairment. Reasonable access to mining claims and mineral leases will be permitted. For rivers designated as *wild*, no new mining claims or mineral leases can be granted; however, existing valid claims or leases within the river boundary remain in effect, and activities may be allowed subject to regulations that minimize surface disturbance, water sedimentation, pollution, and visual impairment. For rivers designated as *scenic* or *recreational*, filing of new mining claims or mineral leases is allowed but is subject to reasonable access and regulations that minimize surface disturbance, water sedimentation, pollution, and visual impairment. (Interagency Wild and Scenic Rivers Coordinating Council Q & A Compendium, 2006). Keith et al. (2007) determined that, while large-scale mining has not been permitted within corridors, some existing mining leases have continued to operate. However, consideration must be given to the impact of other regulations (such as the Clean Water Act and NEPA). which may have impacts similar or complementary to wild and scenic river designation. For comments and responses specific to mining and oil exploration, please see response to comments under "N. Mineral Resources."

Q2. The Forest Service should designate rivers in the spirit of the legislation (to protect local economies, heritage, and lifestyle). [2-35].

Response: The purpose of the Wild and Scenic Rivers Act is to complement the established national policy of dam and other construction at appropriate sections of the rivers of the United States through a policy (the Act) to preserve certain rivers and their immediate environments, to maintain free-flowing condition, to protect water quality, to fulfill other vital national conservation purposes, and to complement the national policy of dams and other natural resource development projects (Interagency Wild and Scenic Rivers Coordinating Council Q & A Compendium, 2006). Alternative 3 recommends a suitable determination be made for 24 river segments including 132 miles classified as Wild, 56 miles classified as Scenic, and 24 miles classified as Recreational, that best represent Utah ORVs while having the least impact to future planned development.

Q3. The Forest Service should analyze the social, economic, and cultural impacts of designation to adjacent (non-Utah) counties. [5-47, 5-48].

Response: Effects to counties outside Utah are expected to be similar to those described in response to comment Q1. Specific effects are difficult to quantify without actual designations. See DEIS, Chapter 3, Section 3.10 – Social and Economic Resources on pages 3-100 to 3-147.

Q4. Designation should take place to support local businesses (local economies) and natural resources. [6-34, 3-25g, 3-106c].

Response: As described in response to comment Q1, designation may result in positive direct, indirect, and induced economic impacts to local communities. Section 1(b) of the Wild and Scenic Rivers Act expresses Congressional policy towards the protection of natural resources such that ...*certain selected rivers of the Nation which, with their immediate environments, possess outstandingly remarkable scenic, recreational, geologic, fish and wildlife, historic, cultural, or other similar values, shall be preserved in free-flowing condition, and that they and their immediate environments shall be protected for the benefit and enjoyment of present and future generations. Designations will protect and enhance values which will provide positive economic benefits as described on page 3-107 of the DEIS.*

Q5. Designation would protect taxpayer owners from exploitive development. [3-18].

Response: Local government entities are encouraged by federal management agencies to provide for the protection of wild and scenic river values in their land use plans, including the use of zoning and other land use control limitations. The federal government does not have authority to control or restrict private land activities under the Act; management restrictions would apply only to National Forest System lands. People living within a river corridor would be able to use their property as they had before designation. The federal government has no power to regulate or zone private lands under the Act. While administering agencies may highlight the need for amendment to local zoning (where state and local zoning occurs), most counties do not support designation, as described in the DEIS on pages 3-143 to 3-147. In the case of proposed development on private land that is clearly incompatible with wild and scenic river designation, classification, or management objectives, the government typically provides technical assistance to find ways to alleviate or mitigate the actual or potential threat(s). (Interagency Wild and Scenic Rivers Coordinating Council Q & A Compendium, 2006).

Q6. Designation is inconsistent with County General Management Plan(s). [3-45e, 3-47b, 3-48a, 3-49a].

Response: Respondents from Garfield County raised concerns that designation is inconsistent with county plans. The Forest Service considers local plans in their planning processes; however, county plans are not the sole influence on Forest Service planning decisions. See response to comment B26. These comments are noted in the DEIS, Appendix A – Suitability Evaluation Reports and FEIS, Chapter 3, Section 3.10 – Social and Economic Resources.

Q7. Designation will not negatively affect jobs or sales tax revenues. [3-107e].

Response: Comment noted. See response to comment Q1 for further discussion of general economic impacts of designation.

Q8. There is a need to acknowledge the regional social and economic implications of water use, needs, and future development. [5-43].

Response: The response to comment Q1 (in this section) describes the current knowledge of social and economic implications of designation to communities.

Existing, valid water rights are not affected by designation. The Act requires the protection of water flows, water quality, and ORVs in designated rivers. Section 13(c) states: "Designation of any stream or portion thereof as a national wild, scenic, or recreational river area shall not be construed as a reservation

of the waters of such streams for purposes other than those specified in this Act, or in quantities greater than necessary to accomplish these purposes." Interstate compacts (Section 13(e)) are protected and are not affected by legislation. (Interagency Wild and Scenic Rivers Coordinating Council Q & A Compendium, 2006). For comments and responses specific to water flows, uses, rights, and restrictions please see response to comments under "S. Water Resources and Other Developments."

Q9. Acquisition of private land and effects on County tax base. [3-70e].

Response: Wild and scenic river designation allows for acquisition, however, there are no plans to purchase private land in conjunction with the designation process. Therefore, there will be no effect on the County tax base. The federal government does not have authority to control or restrict private land activities under the Act; management restrictions would apply only to public lands. People living within a river corridor would be able to use their property as they had before designation. See response to comment Q5.

Q10. The Forest Service should fully address economic and property rights issues related to suitability determinations (including water projects on connected segments, private property rights, and conflict with local county policies). [5-42].

Response: The response to comment Q1 (in this section) describes the current knowledge of social and economic implications of designation to communities. See also responses to comments Q5 and Q9.

The Wild and Scenic Rivers Act requires the protection of water flows, water quality, and ORVs in designated rivers. Existing, valid water rights are not affected by designation. For comments and responses specific to water flows, uses, rights, and restrictions please see response to comments under "S. Water Resources and Other Developments".

There are no plans to purchase private land in conjunction with the designation process. The federal government does not have authority to control or restrict private land activities under the Act; management restrictions would apply only to public lands. People living within a river corridor would be able to use their property as they had before designation. Described in the DEIS on pages 1-15 to 1-16.

The FEIS, Section 3.10 – Social and Economic Resources, Table 3.10.45 - Consistency or inconsistency with social/economic aspects of county plan and or goals will be updated and Appendix A – Suitability Evaluation Reports will be updated in the FEIS.

Q11. Inadequacy of analysis regarding the significance of agriculture (and related water uses), social and political factors, and impacts to health, safety, and welfare of citizens. [5-44, 2-99, 3-142b].

Response: Controversy exists in wild and scenic river studies. The management of public lands generally takes place within a context of competing interests and values related to their use. The final recommendation as to whether a particular segment should or should not be recommended is determined only after a complete evaluation, public review, and impact analysis. The Forest Service has conducted scoping, public meetings, and sought comments from the public regarding the proposed alternatives as described in the DEIS on pages 1-11 and response to comments B3 and B7.

The FEIS, Section 3.10 – Social and Economic Resources, Table 3.10.45 - Consistency or inconsistency with social/economic aspects of county plan and or goals will be updated and Appendix A – Suitability Evaluation Reports will be updated in the FEIS.

For general social and economic impacts, see response to comment Q1 (this section). For comments and responses specific to agriculture and water, see response to comments under "S. Water Resources and Other Developments" and "O. Range/Grazing."

Q12. The Forest Service should re-evaluate socioeconomic impacts to reflect different values for front- and back-county visitation. [5-41].

Response: The county description has been modified to reflect additional information provided in the FEIS.

Q13. The Forest Service should amend the Social and Economic Resources section to discuss Fall and Oweep Creeks. [5-49].

Response: The DEIS reflects the suitability evaluation reports that combined analysis and discussion of Upper Rock Creek with Fall Creek and of the combined Upper Lake Fork River, including Ottoson and East Basin Creeks and Oweep Creek. Fall Creek was analyzed in the DEIS on pages 3-144, and 3-122 to 3-124 and in Appendix A – Suitability Evaluation Reports on pages A-110 to A-118. Oweep Creek was analyzed in the DEIS on pages 3-114 and 3-122 to 3-124, and in Appendix A on pages 3-114 and 3-122 to 3-124, and in Appendix A on pages A-127 to A-135.

Q14. The Forest Service should modify the description of Sanpete County. [5-85].

Response: The county description has been modified to reflect additional information provided in the FEIS.

Costs/Administration

Q15. Cost of designation. [2-25, 2-47, 2-81, 2-83].

Response: A number of respondents raised concerns about the costs of designation. While some believe that federal funds should not be spent on suitability studies, wild and scenic river designation, or associated plans; others believe that cost considerations should not be part of the designation criteria.

Some respondents were concerned with the cost of acquiring private land; there are no plans to purchase private land as part of the designation process.

It is understandable that some people would not find the Wild and Scenic River program a priority for their tax dollars. However, other people do find it important, and as a federal land management agency, we are directed to address the land use question of whether any rivers under our jurisdiction are eligible, and, if so, if they are suitable for recommendation to Congress.

Q16. The Forest Service should not spend tax dollars on unnecessary regulations because the national debt is already too great. [2-82].

Response: It is understandable that some people would not find the Wild and Scenic River program a priority for their tax dollars. However, other people do find it important, and as a federal land management agency, we are directed to address the land use question of whether any rivers under our jurisdiction are eligible, and, if so, if they are suitable for recommendation to Congress. The Forest Service does not regulate private land use.

Q17. Sharing of funding/administration costs and responsibility. [2-84a, 2-86, 2-87, 2-88, 2-89, 3-45h, 3-46c, 3-47a, 3-47d, 3-48d, 3-49d, 3-50c, 3-51d, 3-52c, 2-90, 2-91, 2-92, 2-93, 2-94, 2-95, 2-96, 2-

97, 3-68f, 3-107c, 3-108].

Response: The extent to which the administration of the river, including the costs thereof, can be shared by state, local, or other agencies and/or individuals is one of the suitability factors to be considered in the evaluation and determination process. Some respondents (Table Q17a) indicated that they would not be willing or able to share in the administrative costs and/or responsibilities, should the listed segments be designated. Other respondents indicated willingness to and interest in partnerships for sharing management responsibilities and costs (Table Q17b). Still other counties/entities have expressed support for designation but have not indicated the extent to which they might participate in funding/administration costs and other responsibilities.

As a Federal land management agency, the Forest Service is directed to address the land-use question of whether the rivers under our jurisdiction are eligible and, if so, if they are suitable for recommendation to Congress as part of the wild and scenic river system. While initial planning costs may be high, they are a one-time investment. Much of the costs of ongoing management will be already budgeted under existing operating conditions.

County/Entity	Segment
Emery	Any
Garfield	East Fork Boulder Creek
	Pine Creek
	Mamie Creek
	Death Hollow Creek
	Slickrock Canyon
	Cottonwood Canyon
	The Gulch
	Steep Creek
San Juan	Mill Creek
	Hammond Canyon
Sanpete	Fish and Gooseberry Creeks
Wasatch	Provo River Little Deer Creek

Table Q17a. The following counties will not share in administration costs or responsibilities.

Table Q17b. The following organizations may potentially share in funding/administration costs or responsibilities.

County/Entity	Segment
Trout Unlimited	Logan River System
Cache Valley Anglers	
Utah Rivers Council	
Utah Rivers Council	Fish Creek and
	Gooseberry Creek

Q18. The Forest Service should not select Alternative 5 because the potential implementation/associated costs are too high. [2-34d, 4-53b]. The Forest Service should select Alternative 2 to avoid the costs of preparing comprehensive river management plans and other administrative costs. [4-24d]. More specifically, the Forest Service should not designate Gooseberry Creek, Huntington Creek, Logan River, Hammond Canyon because this is not the best use of limited agency funds [3-71a]; because funding sources for implementation are uncertain [3-76d], because it would be costly and unnecessary [3-110], and because the lack of financing could result in protection of cultural resources being compromised [2-84b].

Response: It is understandable that some people would not find the Wild and Scenic River program a priority for their tax dollars. However, other people do find it important, and as a federal land management agency, the Forest Service is directed to address the land use question of whether any rivers under our jurisdiction are eligible, and, if so, if they are suitable for recommendation to Congress.

Congress has frequently added wild and scenic river status to rivers flowing through national parks, national wildlife refuges, and designated wilderness. Each designation recognizes distinct values for protection and generally do not conflict. (Interagency Wild and Scenic Rivers Coordinating Council Q & A Compendium, 2006).

The Forest Service recognizes that there is an investment in the development of river management plans and in the ongoing management of Wild and Scenic Rivers in Utah. However, the planning costs are a one-time investment, and commensurate with the resource values to be protected for the long term. Further, current management of the areas proposed for wild and scenic river designation is already budgeted to some degree under existing operations and management. As federal land managers, the Forest Service has a responsibility to evaluate potential eligibility and suitability of these rivers, and to manage them in accordance with the Act, should designation take place.

Q19. The Forest Service should include evaluating potential cost savings from developing management plans that would address multiple rivers in the same wilderness or roadless area. [5-45].

Response: Congress has frequently added wild and scenic river status to rivers flowing through national parks, national wildlife refuges, and designated wilderness. Each designation recognizes distinct values for protection and generally do not conflict. Thus, in many cases there may be no practical effect. However, laws like the Wilderness Act do allow certain activities in designated wilderness which may be incompatible on a wild and scenic river. Agencies are required by policy and law to evaluate potential additions to the National System located in wilderness. Section 10(b) of the Act addresses potential conflicts between the Wilderness Act and the Wild and Scenic Rivers Act and states, in cases, where this occurs, the more restrictive provisions would apply (Interagency Wild and Scenic Rivers Coordinating Council Q & A Compendium, 2006).

The development of management plans will reflect consideration of cost savings possible in addressing multiple rivers where appropriate. Section 3.10 – Social and Economic Resources of the DEIS presents examples of this consideration in pages 3-108 through 3-111, where estimated costs for each Alternative reflect savings of 20-40% from stand-alone costs are projected, due to economies of scale resulting from combined planning and administration processes.

Q20. The Forest Service should not designate Gooseberry Creek because acquiring the land would be costly. [3-71b].

Response: There are no plans at this time to acquire privately held land.

R. Timber Harvest

This section contains responses to comments related to timber harvest.

Timber Harvest

R1. The Forest Service should not designate Utah's rivers as Wild and Scenic because timber should be actively managed to protect the base of timber that should be harvested to control the pine beetle epidemic [2-45b] and to preserve the Wasatch-Cache National forest by conserving the timber industry [2-45a]. More specifically, the Forest Service should not designate West Fork Blacks Fork because the timber in the area should be actively managed. [3-92a].

Response: As described in the DEIS, Section 3.11 – Timber Harvest on pages 3-150 to 3-151, if timber harvesting activities are proposed on Federal land adjacent to the eligible river segment, it would be analyzed in a separate NEPA document, outside of this process. Federal and state regulations which protect wildlife, visual values, water quality, etc., may prohibit timber harvesting from streamside areas regardless of whether or not a river is designated.

Following designation of a river segment, timber management practices would be evaluated during comprehensive river management plan by the river administering agency. Harvesting practices on federal lands located within wild and scenic river corridors must be designed to help achieve land-management objectives consistent with the protection and enhancement of the values which caused the river to be added to the National System. Federal timber management activities outside the wild and scenic river corridor will be designed to not adversely affect the values which caused the river to be designated. Values such as water quality, scenery, and riparian-dependent resources would be considered. Wild and Scenic River designation is not likely to significantly affect timber harvesting or logging practices beyond existing limitations to protect riparian zones and wetlands which are guided by other legal mandates and planning direction.

R2. The Forest Service should allow for removal of conifers and aspen rejuvenation within designated segments to reduce the risk of catastrophic fires and improve the outstandingly remarkable values (ORVs) and the quality and quantity of water flows. [6-13].

Response: See response to comment R1. If timber harvesting activities are proposed on Federal land adjacent to the eligible river segment, it would be analyzed in a separate NEPA document, outside of this process. Following designation of a river segment, timber management practices would be evaluated during comprehensive river management plan by the river administering agency.

R3. The Forest Service should not designate river segments where the environmental impacts of timber harvesting are of concern because timber harvesting is already otherwise regulated. [2-79].

Response: See response to comment R1.

R4. The Forest Service should actively manage the Wasatch National Forest because it is infested with beetles and needs thinning. [6-12].

Response: Thinning/timber harvesting projects are outside the scope of this analysis. See the purpose and need for the project in DEIS, page 1-4 to 1-5.

S. Water Resources and Other Developments ____

This section contains responses to comments related to water including Water Quality/General, Flow, Water Developments, and Water Rights.

Water Quality/General

S1. The Forest Service should move forward with Wild and Scenic River recommendations to protect water quality, quantity, and water resources. [2-33a, 5-27, 6-27].

Response: Congress declared its intent to protect the water quality of rivers added to the National System in Section 1(b) of the Wild and Scenic Rivers Act. Congress further specified that the river-administering agencies cooperate with the EPA and state water pollution control agencies to eliminate or diminish water pollution (Section 12(c)).

As noted in the DEIS, Section 3.12 – Water Resources and Development environmental consequences section, implementation of any alternative would not have a negative impact on water quality or Drinking Water Source Protection Zones (DWSPZs) because there would be no change to current management in accordance with the Clean Water Act; Environmental Protection Agency (EPA) standards; Utah Water Quality Act and Utah Code R309-605-7/8; Colorado law, Title 25-8 and The Colorado Water Quality Act; Wyoming law, Title 35-11, The Wyoming Environmental Quality Act and Wyoming Water Quality Rules and Regulations. The DEIS analysis identified streams that have water quality impairments and stream segment corridors that are within DWSPZs to track areas that need to be managed for water quality in the long-term comprehensive river management plan for the segment if found suitable (DEIS, pages 3-157 to 158).

The Forest Service's obligation to protect water quality in Wild and Scenic Rivers requires compliance with the Clean Water Act or nondegradation of existing quality, whichever is more protective. The obligation is to develop and implement management actions that protect and enhance water quality. Such actions may include partnerships with local and state agencies and water conservation districts. Further, the administering agencies should develop an appropriate level of water quality monitoring.

S2. The Forest Service should move forward with Wild and Scenic River recommendations to protect forests and water quality from development interests such as mining and timber harvest. [2-65].

Response: This comment refers to the restrictions on development inherent to the Wild and Scenic Rivers Act that could be used as an additional layer of protection for water quality and preserving the surrounding watershed from development such as mining and timber harvest. Water quality is discussed in response to comment S1, Mining is discussed in response to comment N3, and timber management is discussed in response to comment R1.

S3. The Forest Service should not designate river segments where environmental impacts of existing water resource development are a concern because they are already adequately protected by the by the Utah Water Quality Act and EPA standards. [2-62].

Response: See response to comment S1.

S4. The Forest Service should move forward with Wild and Scenic River recommendations to manage watersheds adjacent to and upstream of each designated river. [2-69].

Response: This comment relates to how river segments on the Manti-La Sal National Forest should be managed once designated. The respondent desires that the future management of the designated stream include the watershed upstream of and the adjacent watersheds for best protection of designated river values. Alternatives 3 through 6 include the recommendation of suitability of streams from the Manti-La Sal National Forest, the future management of watershed areas of designated streams is not within the scope of this study or decision framework, but is described on page 2-14 in the section titled Future Actions Associated with Designation (Alternatives 3 through 7). See the Record of Decision (ROD) for the rationale for the choice of rivers and the selected alternative.

Flow

S5. The Forest Service should analyze the effects on stream flow, water yields, and timing. [5-27].

Response: The respondent is concerned that the Forest Service is not consistent with the State of Utah's prerequisite outlined in Section 63-38d-401 (5)(c.)(b.) of the Utah Code Annotated that requires that any proposed action or non-action that results in a decrease in water quality, quantity, or flow, or changes the timing of flows in a way that negatively affects water rights, shall be opposed. See response to comment B18. Water quality is discussed in response to comment S1.

There have been several comments regarding the definition of flow, the effects of designation on flow of water within the segment and how regulation of flows through a segment would affect the suitability of the segment. For a stream to be considered in this suitability study, it first had to be considered by the National Forest as eligible. To be eligible, a stream must be free-flowing and have an associated outstandingly remarkable value (ORV). All of the streams in this suitability study are considered to be free-flowing as evaluated by their respective Forests. As directed by the Forest Service Handbook (FSH 1909.12 Chapter 82.13), there are no Forest Service requirements concerning minimum flows for an eligible segment. In the DEIS, flows are considered sufficient for eligibility if they sustain or complement the ORVs for which the river would be designated. The list of these streams by Alternative is found on in the DEIS on pages 3-176, 3-180, 3-182, 3-184, 3-187. For more details about the rationale for recommending or not recommending certain segments as suitable, please refer to the ROD. Responses to comments concerning the Forest Service's direction and authority to evaluate flow and the fact that this direction and authority is different than the State of Utah's evaluation requirements see response to comment S6.

The effects of designation on flow of water through the segment, water yield and timing are discussed in the water rights section of the DEIS in Appendix E – Valid Existing Water Rights, page i. The Wild and Scenic Rivers Act creates a federal reserved water right for a quantity of water sufficient to meet the purposes of the Act on designated river segments. The Forest Service would have the responsibility of preserving each designated segment in its free-flowing condition to protect its ORVs. The quantity of water necessary to fulfill that responsibility would be determined through assessments of instream flow needs.

A federal reserved water right for a Wild and Scenic river would be a non-consumptive water right. As such it would not impair future downstream appropriations, and arguably would protect and enhance them. Designation as a Wild, Scenic, and/or Recreational river would not affect existing, valid water rights. A new federal reserved water right asserted by a Wild and Scenic River designation would be junior to all valid existing rights. This action would have no impact on existing water rights whether upstream or downstream because it would be junior to any existing right. Appendix E contains maps identifying current valid existing water rights in the proposed Wild and Scenic River segments were created using the Utah Division of Water Rights (UDWRT) Water Right Points of Diversion GIS data available for download from the UDWRT website. This information has been provided for this analysis by the UDWRT and in cooperation with this study; the UDWRT has provided an online mapserver to easily view and access all of the water right information that is related to this study. It is available at: http://utstnrwrt6.waterrights.utah.gov/mapserver/wildscenic/startup.htm. For more information specific to water rights concerns, see the responses to water rights concerns at the end of this section.

S6. The Forest Service should modify page 3-184 to correct the apparent inconsistency regarding whether Alternative 5 includes rivers that do not meet the State of Utah's prerequisite of having water present and flowing. [5-65].

Response: The respondent is concerned that the Forest Service is not consistent with the State of Utah's

prerequisite outlined in Section 63-38d-401 of the Utah Code Annotated that requires that water be present and flowing at all times. The DEIS documents this inconsistency in evaluation requirements for flow because of the difference between the State's and Forest Service's direction on this issue. This difference in direction stems from the fact that the Forest Service is following the Wild and Scenic Rivers Act and Forest Service direction for evaluation of rivers, and the State of Utah is following its own direction on flow and evaluation of rivers, not the Federal direction for flow. Under FSH 1909.12 Chapter 82.13, there are no specific requirements concerning minimum flows for an eligible segment. Flows are considered sufficient for eligibility if they sustain or complement the ORVs for which the river would be designated. The discussion of flow characteristics of studied river segments on page 3-152 will be updated to clarify how the Forest Service evaluated flow as directed by the Forest Service Handbook. See response to comment B18.

Discussion in the DEIS, Chapter 3 – Affected Environment and Environmental Consequences section describes the known differences between the Forest Service's evaluation process as directed by the Wild and Scenic River Act and the State of Utah's process for evaluation of rivers under Section 63-38d-401 of the Utah Code Annotated and is specifically identified as Issue 6—Conflicts with state, county, and local government plans. The information used in this analysis is from Appendix A – Suitability Evaluation Reports, suitability factor 4, and the physical description of river segment section and is compiled in Table 3.12.1, flow regimes of Wild and Scenic River segments (perennial, intermittent, or ephemeral). The measurement indicator for consistency with Section 63-38d-401 of the Utah Code Annotated is miles of stream by Alternative that do not meet the Utah Code criteria for having water present and flowing at all times. The list of these streams by Alternative is found on pages 3-176, 3-180, 3-182, 3-184, 3-187. For more details about the rationale for recommending or not recommending certain segments as suitable, please refer to the ROD.

S7. The Forest Service should not designate certain rivers because water is not present and flowing at all times. The Forest Service should add river segments to the Wild and Scenic River system only when it is clearly demonstrated that water is present and flowing at all times of the year. [2-66]. More specifically, the Forest Service should not designate Ashley Gorge Creek, Black Canyon, Mamie Creek, Moody Wash, Cottonwood Canyon, Slickrock Canyon, Chippean and Allen Canyons, Hammond Canyon, Death Hollow Creek, Lower Dark Canyon, Upper Dark Canyon, Miners Basin, Henry's Fork, Lower Dry Fork Creek, East Fork Boulder Creek, Pine Creek, or White Pine Creek because a clear showing that water is present and flowing at all times has not been made for these rivers or the segments have limited flow. [3-8, 3-38b, 3-46a, 3-48b, 3-49b, 3-50b, 3-62e, 3-143, 3-130, 3-135a, 3-32b, 3-45f].

Response: This concern is related to S5, and a clarification of the flow requirements used in this study will be added to the FEIS. Under FSH 1909.12 Chapter 82.13, there are no Forest Service requirements concerning minimum flows for an eligible segment as directed by the Forest Service Handbook. In the DEIS, flows are considered sufficient for eligibility if they sustain or complement the ORVs for which the river would be designated. The list of these streams by Alternative is found on pages 3-176, 3-180, 3-182, 3-184, 3-187. For more details about the rationale for recommending or not recommending certain segments as suitable, please refer to the ROD.

S8. The Forest Service should not designate stream segments because they are not free-flowing. The Forest Service should not designate Lower Main Sheep Creek [3-4], Whiterocks Canyon [3-19c], Upper Whiterocks River [3-20c], East Fork Whiterocks River [3-22c], Green River [3-28b], Shale Creek [3-35], Little Provo Deer Creek [3-80c], Garfield Creek [3-37], Moody Wash [3-43d], or Dark Canyon [3-54a] because these segments are not free flowing. The Forest Service should reconsider suitability for Lower Dry Fork Creek because it is not free flowing, provides municipal and industrial water. [3-32a].

Response: These comments indicate an opposition to certain rivers being studied and potentially found suitable because they disagree with the Forest Service's characterization of certain streams as being free-flowing streams. As defined in the DEIS, Chapter 5 – Glossary, page 5-9, the term free-flowing, as applied to any river or section of a river, means existing or flowing in natural condition without impoundment, diversion, straightening, rip-rapping, or other modification of the waterway. The existence, however, of low dams, diversion works, and other minor structures at the time any river is proposed for inclusion in the national wild and scenic rivers system shall not automatically bar its consideration for such inclusion: Provided, That this shall not be construed to authorize, intend, or encourage future construction of such structures within components of the national wild and scenic rivers system (WSR Act, Section 16(b)). A river can be considered free-flowing when the flow is dependent on releases from a dam. Congress and the Secretary of the Interior have designated many river segments which are above or below dams.

Many of these comments relate to the presence of small diversions or low dams, or to the lack of perennial flow in the stream. The Forest Service recognizes that these cases exist and has analyzed the effects of these cases as shown in the discussion of flow characteristics, DEIS pages 3-152 to 3-155, and the discussion of existing water developments pages 3-158 to 3-167. For more details about the rationale for recommending or not recommending certain segments as suitable, please refer to the ROD.

S9. The Forest Service should designate Fish and Gooseberry Creeks to maintain their free-flowing condition. [3-65].

Response: This comment relates to how designation under the Wild and Scenic River Act could maintain flow in Fish and Gooseberry Creek by precluding further water development in the drainage with the proposed the Gooseberry Narrows project, which is proposed to remove water from Gooseberry Creek above Lower Gooseberry Reservoir and reduce flows within the segments identified in this DEIS. Fish and Gooseberry Creeks are found suitable in Alternatives 4 and 6 (See DEIS, Table 3.12.4, page 3-170 and Appendix A – Suitability Evaluation Reports on pages A-309 to 322). See the ROD for the rationale for the choice of rivers and the selected alternative.

S10. The Forest Service should designate proposed segments of the Logan River because designation is the only protection that specifically ensures that the river will remain free flowing permanently. [3-104d].

Response: A suitable determination for Logan River is being recommended in Alternatives 3 and 6. Appendix A – Suitability Evaluation Reports contains a description of Logan River on pages A-508 through A-523. See the ROD for the rationale for the choice of rivers and the selected alternative.

Water Developments - General

S11. The Forest Service should consider that some of the proposed water developments listed in the DEIS, Table 3.12.4 are not reasonably foreseeable projects and should revise its definition of reasonably foreseeable to properly reflect what projects are in fact reasonable and foreseeable. [2-8, 5-4, 2-63]. More specifically, the Forest Service should find all eligible rivers in the Uinta Mountains suitable for designation because there are no reasonably foreseeable development projects on these rivers. [3-78].

Response: This comment takes issue with the definition of reasonably foreseeable as used in the DEIS as it relates to water development projects. As noted in the FEIS, reasonably foreseeable future projects are those Federal or Non-Federal projects not yet undertaken that are based on information presented to the

Wild and Scenic Rivers Interdisciplinary Team which includes: completed and approved plans, project documents that are in the final stages of the NEPA process (e.g., final or draft environmental impact statement or an environmental assessment), or projects that are documented as ready to implement. Where no scoping or DEIS comments were received during the comment periods by the Wild and Scenic Rivers Interdisciplinary Team related to specific water development projects the decision makers concluded that projects were not reasonably foreseeable. Chapter 3, Section 3.12 – Water Resources and Water Developments, Table 3.12.5 provides a list of reasonably foreseeable water development projects and has been updated in the FEIS. For more details about the rationale for recommending the rivers and why others were not recommended, please refer to the Record of Decision.

S12. The Forest Service should recommend segments that are in conflict with water developments; because too many rivers in Utah have already been compromised by water development projects; and to provide permanent protection to the rivers and waters themselves. [2-37, 2-67, 2-40i] The Forest Service should not use potential future water development projects as a criterion for excluding rivers from protection because: potential for development is an inappropriate decision premise; these rivers should be protected; and not all development projects should be built. [2-68a, 2-68b, 2-68c].

Response: As noted in the DEIS, existing and reasonably foreseeable future water developments were analyzed and were a driving issue for creating Alternative 3 and 4. The DEIS has identified stream segments with existing and potential water developments, has analyzed the possible effects of water developments of these segments if found suitable and has also analyzed the possible effects of designation on the water developments (see DEIS pages 3-158-187). Stream segments that may be in conflict with existing or potential water developments are identified in Tables 3.12.3-3.12.9. This issue has been a major issue in this analysis and these stream segments are specifically identified and analyzed in Alternative 4.

S13. The Forest Service should not recommend segments that are in conflict with water developments. More specifically, the Forest Service should select Alternative 2 because Alternative 1 would postpone decisions and Alternatives 3, 5, and 6 would hamper water development projects. [4-24e]. The Forest Service should analyze the impacts on water resource management facilities downstream from the proposal. [5-28].

Response: This comment is related to a concern that the Forest Service, by recommending rivers as Wild, Scenic, or Recreational as suitable, the Forest Service would negatively impact existing and potential water resource developments. As noted in the DEIS, existing and reasonably foreseeable future water developments were analyzed and were a driving issue for creating Alternatives 3 and 4. The DEIS has identified stream segments with existing and potential water developments, has analyzed the possible effects of water developments of these segments if found suitable and has also analyzed the possible effects of designation on the water developments (see DEIS pages 3-158-187). Stream segments that may be in conflict with existing or potential water developments are identified in Tables 3.12.3-3.12.9. This issue has been a major issue in this analysis and these stream segments are specifically identified and analyzed in Chapter 3 and Alternative 4. See response to comments regarding reasonably foreseeable future water developments in response to comment S11. For more details about the rationale for recommending the rivers and why others were not recommended, please refer to the Record of Decision.

S14. The Forest Service should disclose in the EIS which segments have existing and potential water development projects and the management challenges associated with each because the lack of this information precludes readers from weighing the costs and benefits of designation. [2-64, 5-30].

Response: This comment is related to a concern that the Forest Service has not recognized existing and potential water resource developments and that they should do so during the suitability evaluation process. This information was disclosed in Chapter 3 of the DEIS, Section 3.12 – Water Resources and Water Developments. The Water Developments section listed all of the known existing and potential water developments related to the study segments. One purpose of the suitability study is to analyze the role that these eligible streams have in context with the existing and potential water development projects. This EIS analysis helps the decision makers determine where there are critical conflicts of interest for management of streams if determined suitable. There are streams in this study that have reasonably foreseeable water developments that would, if the segment was found suitable preclude the project, or if not found suitable, the project may jeopardize the outstandingly remarkable value of that stream. The decision makers must evaluate these trade-offs between managing a stream to fully protect its intrinsic outstandingly remarkable value as a national resource, or to allow the possibility of future development of the water resource value.

Analysis in the DEIS was based on the location of water projects as described using different sources of information which include: the individual Forest's eligibility studies (this information was the basis for Appendix A – Suitability Evaluation Reports), initial scoping letters from June 2007, topographic maps, the Narrows Project EIS, withdrawal reports from the CUWCD, existing withdrawal GIS data from the Bureau of Reclamation (Provo Office), existing withdrawal GIS data from the Ashley National Forest (produced by the Bureau of Reclamation for their Wild and Scenic Rivers eligibility study), the Utah, Wyoming, and Colorado State Water Plans for related drainage basins. The analysis for water developments in the DEIS was limited by available information that was provided to the Wild and Scenic Rivers Interdisciplinary Team during scoping and prior to the DEIS release in November 2007.

Water developments, both existing and potential, that are located on the segment, upstream, downstream, or a combination of where there are multiple projects in the drainage basin are identified in Tables 3.12.3 and 3.12.4 of the DEIS and were analyzed using information related to location of the projects and the proximity to the studied stream segments. The potential effects of suitability on existing and potential water developments include maintenance of flow through the suitable WSR segment to protect the river related ORV. Therefore, for segments with water developments on the segment and upstream of the segment that divert water away from the segment or that control the release of flow through the segment may not be able to further lower flows that would result in a negative impact to river related ORVs. Water developments that import water into or upstream of the segment may not be able to further lower flow in negative effects to the ORVs. Water developments downstream of a segment that the segment may flow into which may include dams and reservoirs may not further inundate the stream segment that would result in negative effects to the ORVs. Tables 3.12.6 through 3.12.9 discuss the possible effects to WSR segment ORVs if segments with water developments are not found suitable and there are no WSR specific regulations to potential water development by alternative.

The reality of how each water development described in this section affects the stream segment is unique and is specific to the location, the stream, the flow, and the time of year, and the operation of the water development. Therefore this discussion is general in that it shows the stream segments and the general location of the water developments within the drainage.

New information received during the 2008 DEIS comment period will be added to the water developments analysis in the FEIS, where it applies to describe specific impacts of existing and potential water developments on WSR Study Rivers or impacts of designation on existing and potential water developments. This new information may result in changes to Table 3.12.3 which lists streams with existing water developments and Table 3.12.4 which lists streams with potential water developments.

As noted in the FEIS, reasonably foreseeable future projects are those Federal or Non-Federal projects not yet undertaken that are based on information presented to the Wild and Scenic Rivers Interdisciplinary Team which includes: completed and approved plans, project documents that are in the final stages of the NEPA process (e.g., final or draft environmental impact statement or an environmental assessment), or projects that are documented as ready to implement. Potential water developments were reviewed and a determination of whether a potential water development was reasonably foreseeable according to the definition is provided in the FEIS, Chapter 3, Section 3.12 – Water Resources and Water Developments, Table 3.12.5.

S15. The Forest Service should reconsider the potential impacts of designation to valid existing water rights and to existing and potential water developments. [5-21].

Response: Water rights are discussed under response to comments S73 and S75. Existing and potential water developments are analyzed in the DEIS, Chapter 3, Section 3.12 – Water Resources and Other Water Developments and response to comment S14.

S16. The Forest Service should not limit its consideration of impacts on water development projects to those immediately upstream or downstream of an eligible segment because impacts are likely to be more far reaching. [5-28, 5-29]

Response: Existing and potential water development projects, both upstream and downstream that are within the WSR segment's drainage and that were relevant to evaluating the effects of a suitable recommendation were analyzed in the DEIS in Section 3.12 – Water Resources and Water Developments and response to comment S14. Examining other water development projects outside the Forest Service's boundary and authority is not within the scope of this analysis.

S17. The Forest Service should require agencies to defend proposed water projects because it would allow for fair valuation of ORVs compared to development. [6-26].

Response: During the scoping process some agencies that manage existing and have plans for future water development projects produced new information that will help determine which are to be further considered reasonably foreseeable projects. The State of Utah, Division of Water Resources has re-evaluated its list of potential water developments and has removed the potential water developments related to the Logan River, Beaver Creek (Cache County), and East Fork Bear River.

S18. The Forest Service should not recommend a segment for designation if the State of Utah has identified reasonably foreseeable development of water resources to comply with the Forest Service Handbook. [2-7].

Response: The Forest Service Handbook recognizes that a suitability recommendation involves an assessment of and decision regarding alternatives foregone because of designation. In particular, the suitability determination should consider whether one or more alternative uses are important enough to override the need for designation. Part of this assessment considers the existence of a "demonstrated commitment to protect the river by any nonfederal entity that may be partially responsible for implementing protective management" (FSH 1909.12, Sec. 82.4).

The DEIS has identified stream segments that may be in conflict with alternative uses. Stream segments that may be in conflict with existing or potential water developments are identified in the DEIS, Tables 3.12.3 to 3.12.9. This issue has been a major issue in this analysis and these stream segments are specifically identified and analyzed in Alternative 4.

The Forest Service reviewed information submitted by the State and other agencies and determined if these projects were reasonably foreseeable. For a definition of reasonably foreseeable, see response to comment S11. The State of Utah submitted a letter during the DEIS comment period that included a list of proposed reservoirs in conflict with designation. This letter removed segments from the original list sent during scoping (Beaver Creek (Logan) and Logan River segments). These have been updated in the FEIS.

S19. The Forest Service should include in the DEIS discussion of whether any of the specified upstream potential projects would "unreasonably diminish" river values. [4-7].

Response: Stream segments that may be in conflict with existing or potential water developments are identified in Tables 3.12.3-3.12.9. This issue has been a major issue in this analysis and these stream segments are specifically identified and analyzed in Chapter 3 and Alternative 4.

S20. The Forest Service should correct the DEIS to reflect that the locations of withdrawn land were provided to the Forest Service in 2007. [5-57]

Response: Information provided during the scoping comment period describing existing and potential water developments was provided by the Bureau of Reclamation (BOR), Central Utah Project (CUP), Provo River Water User's, Central Utah Water Conservancy District (CUWCD). This information was general in nature and did not describe the locations of these water developments in relation to the segments, and most of the projects were located off National Forest System Lands. Some members of the Wild and Scenic Rivers Interdisciplinary Team met with the BOR to get more information on water development projects and information July 2007, February 2008, and July 2008.

The only information that was provided by the Bureau of Reclamation (BOR) at the July 2007 meeting consisted of maps of the Moon Lake project and Hades Tunnel. Detailed location information for potential water projects was not produced at this meeting, but was requested by the Wild and Scenic Rivers Team after the meeting in July 2007. GIS information of existing BOR water developments was provided following the July 2007 meeting by Troy Ethington, Bureau Geographer, Provo Office. The GIS locations were used to describe the existing water developments in the DEIS in Table 3.12.3. Upon request by the WSR Team in August 2007, Susan Sutherland from the CUWCD sent a packet containing withdrawal location information (legal descriptions). The information that was provided, but after review none of these projects appeared to be on any of the proposed WSR segments. This withdrawal information was used in the production of Tables 3.12.3 and 3.12.4 and used in the analysis and is denoted in the DEIS by references to the BOR and Central Utah Project (CUWCD) in Table 3.12.3 (pages 3-162 to 3-166) in the Existing Water Developments columns and also in Table 3.12.4 (pages 3-169 to 3-172) in the Potential Water Developments columns. The role of land withdrawals and authorities are discussed on page 3-168 (this information was supplied by the BOR after the July 2007 meeting by Beverly Heffernan).

As a result of the February 2008 meeting, the BOR sent the WSR Team a packet of withdrawn land information dated April 2, 2008 that contained photocopies of withdrawal descriptions but did not identify which withdrawals were related to which segments. Another meeting with the BOR occurred July 22, 2008, to discuss which of the BOR's proposed projects were consistent with the Forest Service's definition of reasonably foreseeable future water developments (see response to comment S11). A letter dated August 8, 2008 was received following that meeting. The Team reviewed the information that was provided to determine if the projects are reasonably foreseeable and updated the FEIS.

For more details about the rationale for recommending the rivers and why others were not recommended, please refer to the Record of Decision.

S21. The Forest Service should ensure that designation would not limit the ability of communities to develop water for future growth. [2-74].

Response: This comment does not address specific, reasonably foreseeable water development projects. Chapter 3 of the DEIS discussed general and site-specific impacts of designation on water development and the impacts on communities (see DEIS, Chapter 3, Sections 3.10 - Social and Economic Resources and 3.12 - Water Resources and Water Developments). See the ROD for the rationale for the choice of rivers and the selected alternative.

S22. The Forest Service should realize that all areas are threatened by development. [4-58].

Response: Comment noted.

S23. The Forest Service should use recent materials in the planning process to accurately assess present conditions in light of changing economic conditions and unprecedented population growth. [5-3].

Response: References provided to the Wild and Scenic Rivers Team were reviewed and the FEIS was updated with those water development projects that are reasonably foreseeable. For a definition of reasonably foreseeable, see response to comment S11.

S24. The Forest Service should explain why the DEIS mentions a water development prospectus and map submitted by the Central Utah Water Conservancy District when these documents do not exist. [1-19].

Response: The DEIS mentions information that was requested by the WSR Team after receiving the Central Utah Water Conservancy District's (CUWCD) scoping letter. The CUWCD did not send a map, but sent a complete packet of lands (legal descriptions of boundaries) that have been withdrawn by the Bureau of Reclamation or the Department of Interior in areas of the Ashley National Forest that was submitted to Kevin Elliot, Ashley NF Supervisor, as part of their comments on the Evaluation of Potential Wilderness Areas study. This letter was sent by Sarah Sutherland, NEPA/Environmental Compliance Coordinator, dated August 23, 2007. All of the information from this letter was incorporated into the DEIS in the water development Tables 3.12.3 and 3.12.4 and the related Suitable Evaluation Reports in Appendix A.

S25. The Forest Service should not designate Utah's rivers as Wild and Scenic for the following reasons:

- Because designation of segments would be in conflict with existing and potential water developments.
- Because limitations imposed by designation conflict with growing water demand in Utah. [2-46a].
- Because designation could impact the ability of the Central Utah Water Conservancy District to operate and maintain facilities. [2-46b].
- Because designation could impact the potential of federally assisted water projects and the ability of some electrical plants to generate electricity. [2-46c].
- To preserve adequate local water supplies. [2-46e].
- Because Little Provo Deer Creek should be preserved for downstream irrigation and culinary use. [3-80e].
- To protect existing and future water projects and diversions in the Uintah Mountains North

Slope river segments in Ashley and Wasatch National Forests. [3-142a].

Response: Designation of a Wild and Scenic, and/or Recreational river would establish a water right that is non-consumptive. It would not affect existing, valid water rights. There would be no affect on existing downstream uses or future appropriations downstream because the water would remain in stream through the designated segment and would arguably protect and enhance those uses.

Allocation of water rests upon the fundamental principle of "first in time, first in right." The first person to use water (a "senior appropriator") acquires the right (called a "priority") to its future use as against later users ("junior appropriators"). In order to assure protection of senior water right priorities and to maximize the use of this scarce and valuable resource, states have adopted rules for the determination and administration of water rights.

A federal reserved water right for a Wild and Scenic, and/or Recreational river will have a priority date consistent with the date of designation. That water right will be junior to all existing water rights. Many systems appear to be over allocated according to documented water rights. However, the doctrine of prior appropriation accommodates such over appropriation. When the system cannot support all of the water uses the State of Utah will administer the water rights according to priority date and shut off junior appropriators in accordance with State law.

S26. The Forest Service should correct page 3-178 to show the correct number of miles of Wild and Scenic Rivers. [5-64].

Response: This information will be updated into the FEIS.

S27. The Forest Service should facilitate sharing of water from development projects with both wildlife and civilization. [6-28].

Response: This comment is outside the scope of this analysis. See the purpose and need for the project in DEIS, page 1-4 to 1-5.

S28. The Forest Service should not enable large-scale water pumping to prevent negative environmental effects in areas proximate to Wild and Scenic Rivers. [6-29].

Response: This comment is related to the Snake River Valley water pumping project that will export water to Nevada, and is outside the scope of this analysis. See the purpose and need for the project in DEIS, page 1-4 to 1-5.

S29. The Forest Service should support conservation of resources and not keep all dam options open because dams are ecologically damaging. [6-30].

Response: This comment discusses the option for conservation of water resources through personal behavior modification as a way to reduce the need for future dam projects that are ecologically damaging; and views this DEIS as lending to this irresponsible behavior by keeping all of the future water development open and that using wild and scenic river designation as a way to preclude dams projects that promote the further over usage of Utah's water resources.

The conflict of development and conservation of water resources is explored through the analysis of Alternatives 3 and 4. Alternative 3 was developed to recommend rivers that best represent Utah ORVs while having the least affect on existing or reasonably foreseeable future water resources projects and other developmental activities. Alternative 4 was developed to recommend rivers that best represent Utah

ORVs that could be adversely affected by existing or reasonably foreseeable future water resources projects and other developmental activities.

S30. The Forest Service should ensure that designation would not reduce funding to the Colorado River Salinity Control Program. [2-73].

Response: Section 13(e) of the Wild and Scenic Rivers Act states: Nothing contained in this Act shall be construed to alter, amend, repeal, interpret, modify, or be in conflict with any interstate compact made by any states which contain any portion of the national wild and scenic rivers system.

S31. The Forest Service should not support damming of the Bear River because of the potential impacts to migratory birds. [6-48]. The Forest Service should not support damming of the Provo River because of the wildlife it supports. [6-49]. The Forest Service should not support future dam projects on the Logan River because such development would meet with widespread opposition and there is no need for a dam. [6-45a, 6-45b]. The Forest Service should not support dam construction on Ashley Gorge Creek because it is unlikely to make a good dam site and to protect its scenic values. [6-33].

Response: These comments are outside the scope of this decision and analysis. See the purpose and need for the project in DEIS, pages 1-4 to 1-5. This study is focused on the suitability of a segment within the National Wild and Scenic River system, not the validity of specific dam projects. River damming projects would be considered in a separate NEPA process.

Water Developments - Alternatives

S32. The Forest Service should revise Alternative 3 in the following ways:

- By adding Stillwater Creek, Hayden Fork, East Fork Whiterocks, Upper Whiterocks River, Left Fork, Right Fork, and East Forks Bear River to Alternative 3 because there are no reasonably foreseeable water projects on these segments. [4-34, 4-35, 4-36, 4-37].
- By adding the Bear River headwaters to Alternative 3 because the development projects proposed for this segment are unlikely to occur and should not be used as a reason to exclude this river from designation. [4-38].
- By adding the rivers of the North Slope of the High Uintas Wilderness Area to Alternative 3 because they have outstandingly remarkable values, public support, and no impact on reasonably foreseeable water projects. [4-41].
- By adding Logan River to Alternative 3 because viable water projects are proposed for this river. [4-42].

Response: After reviewing reasonably foreseeable water development, Alternative 3 was revised to include: Stillwater Fork, Hayden Fork, Left Fork, Right Fork, and East Forks Bear, Logan River, and some rivers of the North Slope of the High Uintas Wilderness Area. East Fork Whiterocks and Upper Whiterocks River did not meet the criteria for Alternative 3.

S33. The Forest Service should not implement Alternative 3 because it would adversely affect future water resource projects. [4-27d].

Response: Comment noted. One of the criteria for Alternative 3 is that it would have the least effect on existing or reasonably foreseeable future water resources projects as described in the DEIS on page 2-2. See the ROD for the rationale for the choice of rivers and the selected alternative.

S34. The Forest Service should modify Table 3.12.1 to correctly show whether Upper Rock Creek,

Slickrock Canyon, and Red Butte Creek are recommended under Alternatives 4 and 5. [5-70].

Response: This information will be updated into the FEIS.

S35. The Forest Service should modify Table 3.12.2 to correctly show whether Middle Fork Weber River is included in Alternative 5. [5-71].

Response: This information will be updated into the FEIS.

S36. The Forest Service should revise the DEIS to correct inconsistencies relating to water projects on segments in Alternative 5. [5-76].

Response: The Ashley National Forest had determined that these projects were not reasonably foreseeable. Any new information regarding these indicators of reasonable foreseeable projects will be updated in the FEIS. See response to comment S11 regarding a definition of reasonably foreseeable water developments.

S37. The Forest Service should not select Alternative 6 because of the impacts on necessary water projects. [4-56a].

Response: Comment noted. See the ROD for the rationale for the choice of rivers and the selected alternative.

Water Developments – Ashley National Forest

S38. The Forest Service should take no actions that would jeopardize the operational viability of the Moon Lake Water Users Association. [2-56].

Response: Storage facilities that are currently upstream will continue to exercise existing water rights for those facilities and will release water to satisfy existing downstream water rights. If the storage facilities are below the segment then the non-consumptive nature of the Wild and Scenic River would deliver water through the eligible or suitable segment to the storage facilities unimpeded and perhaps enhance the ability to capture storage water downstream.

S39. The Forest Service should consider the Bureau of Reclamation's facilities when determining suitability, particularly of Flaming Gorge Reservoir. [3-3]. More specifically, the Forest Service should address its ability to control flow to maintain ORVs on the Green River. [2-100]. The Forest Service should ensure that designation of Green River will not restrict operation, maintenance, or construction activities at Flaming Gorge Dam. [5-35].

Response: Storage facilities that are currently upstream of river segments will continue to exercise existing water rights for those facilities and will release water to satisfy existing downstream water rights. This includes the Flaming Gorge Reservoir which is a storage facility for the Colorado River Storage Project that is upstream of the Green River (described in the DEIS, Table 3.12.3, page 3-162). The Forest Service acknowledges that the Bureau of Reclamation has the sole responsibility of managing the Flaming Gorge Dam, and understands that the Bureau of Reclamation's management priorities are first, dam safety, and second, meeting project purposes in compliance with the Endangered Species Act.

The Forest Service decision will recommend certain rivers to Congress for designation. The river management plans developed after designation will recognize the current uses and authorizations while

protecting the Outstanding Remarkable Values and free flow of the river. Operation and maintenance needs of existing water developments above or below segments is recognized.

S40. The Forest Service should disclose that the Bureau of Reclamation is authorized to market water out of Flaming Gorge Reservoir on the Green River because water marketing could affect flows. [5-34].

Response: The DEIS, Appendix A – Suitability Evaluation Reports, page 36 does discuss the Flaming Gorge Dam and withdrawn lands on the segment. Additional information regarding the authority of the BOR to market water out of Flaming Gorge Reservoir will be added to this discussion in Appendix A to describe that periodically, it is necessary for the BOR to release high volumes of water, either to support endangered species or for hydrologic reasons. Such releases may damage downstream recreation improvements made by the Forest Service, e.g., trails or channel improvements to benefit rafting. Consistent with historic practice, Reclamation will continue to notify the Forest Service of such releases but will not have responsibility for repairs.

Designation as a Scenic river segment will not change this practice of releasing high flows from the reservoir. This practice does not preclude designation of the segment. A river can be considered free-flowing when the flow is dependent on releases from a dam. Congress and the Secretary of the Interior have designated many river segments which are above or below dams.

S41. The Forest Service should revise the maps of the Green River segment to identify the Flaming Gorge Dam and Reservoir immediately upstream. [5-80].

Response: This information will be updated into the FEIS.

S42. The Forest Service should consider the 2007 study of the Uinta and Green Rivers in evaluation of the rivers' suitability because they are up to date and document the critical needs of Uintah Basin residents. [5-8].

Response: The draft of this study was available before the DEIS was released and was considered and was noted in DEIS, Chapter 3, Section 3.12 – Water Resources and Other Water Developments, in the potential developments section on page 3-170. However, more details of this project have been released since this DEIS was released in November 2007. The FEIS will reflect the more detailed information regarding this study.

S43. The Forest Service should review the Final Environmental Assessment on the Uinta Basin Replacement Project to determine whether designation will conflict with the proposed action. [2-108]. The Forest Service should not designate the Upper Uinta River because it is not free of impoundments and to allow for future water development. [3-33a, 3-33b]. The Forest Service should take into consideration potential water development projects on the Upper Uinta River segment. [5-36].

Response: One purpose of the suitability study is to analyze the role that these eligible streams have in context with the existing and potential water development projects. This EIS analysis helps the decision makers determine where there are critical conflicts of interest for management of streams if found suitable. There are streams in this study that have reasonably foreseeable water developments that would, if the segment was recommended as suitable preclude the project, or if not found suitable, the project may jeopardize the outstandingly remarkable value of that stream. The decision makers must evaluate these trade-offs between managing a stream to fully protect its intrinsic outstandingly remarkable value as a

national resource, or to develop the water resource value for the benefit of the surrounding local communities.

The Upper Uinta River system is one of these segments where several local entities are managing water rights and existing developments, and are also planning for future water. The Forest Service has taken the potential water developments into consideration in the DEIS, Chapter 3, Section 3.12 – Water Resources and Other Water Developments. Currently work is being done in this drainage to implement the project proposed in the Environmental Assessment for the High Lake Stabilization portion of the Uinta Basin Replacement Project, which is located at the headwaters of the Uinta River, immediately above the WSR segment. There are also initial plans proposed for new water developments in this drainage below the Wild and Scenic River segment at the Forest Service boundary.

The Central Utah Water Conservancy District, Duchesne County Water Conservancy District, Moon Lake Water Users, Dry Gulch Irrigation Company, and Duchesne County are concerned with a suitability finding for as included in the DEIS under Alternatives 3, 5, and 6 because of the possible conflicts between a suitability finding and potential designation and a possible reservoir below the High Uinta Wilderness boundary as included in the Uinta River Basin/Green River Water Development Project.

This proposed reservoir site does have withdrawn land (non-Bureau of Reclamation) and has been identified in a Feasibility Study titled, Conceptual Analysis of Uinta and Green River Water Development Projects Technical Memoranda 1-5, prepared by Franson and CH₂MHill. The information in this study was provided by the entities listed above and will be added to the FEIS, Chapter 3, Section 3.12 – Water Resources and Other Water Developments section to more accurately describe the potential water development projects being considered as part of the Uinta River Basin/Green River Water Development Project includes a possible reservoir below the Forest Boundary.

There are no specific plans or proposals developed specifically for the Upper Uinta Reservoir that would categorize it as a reasonably foreseeable future project. Refer to response to comment S11 regarding the definition of reasonably foreseeable water projects.

S44. The Forest Service should not designate Shale Creek to protect existing water development. [3-35].

Response: Existing and potential water development projects were analyzed in the DEIS in Section 3.12 – Water Resources and Water Developments. A description of the existing water development was provided in the DEIS, Table 3.12.3 on page 3-163. Shale Creek and Tributaries is determined "not suitable" in Alternatives 2, 3, 4, and 7. Please refer to the Appendix A – Suitability Evaluation Reports, page A-159 for a description of Water Resources Development.

S45. The Forest Service should not designate Rock Creek at any river elevation below 8,182 feet to protect the ability of the Central Utah Water Conservancy District to maintain existing flow operations on the Upper Stillwater Reservoir. [3-30].

Response: Existing and potential water development projects were analyzed in the DEIS in Section 3.12 – Water Resources and Water Developments. A description of the Upper Stillwater Reservoir was provided in the DEIS, Table 3.12.3 on pages 3-162 to 3-163. Upper Rock Creek is determined "not suitable" in Alternatives 2, 3, 4, 6, and 7. Please refer to the Appendix A – Suitability Evaluation Reports, page 110 for a description of Water Resources Development.

S46. The Forest Service should find the Upper Yellowstone River suitable because it does not have any reasonably foreseeable water projects [3-31].

Response: Refer to response to comment S11 regarding the definition of reasonably foreseeable water projects. Existing and potential water development projects were analyzed in the DEIS in Section 3.12 – Water Resources and Water Developments. A description of potential water development projects on the Upper Yellowstone River was provided in the DEIS on page 3-170. A suitable determination for Upper Yellowstone Creek is being recommended in Alternatives 5 and 6. Appendix A – Suitability Evaluation Reports contains a description of Upper Yellowstone Creek and a description of Water Resources Development on pages A-136 to A-143.

S47. The Forest Service should not designate Ashley Creek until spring runoff problems have been addressed. [3-7].

Response: Several respondents were concerned that Wild and Scenic designation would foreclose options for flood control measures, especially for Ashley Creek, located on the Vernal District of the Ashley National Forest. The DEIS, Appendix A – Suitability Evaluation Reports, page A-89, describes the flood frequency within the Ashley Creek drainage.

There are no dedicated flood control measures currently in the Ashley Creek drainage on National Forest System lands. However, as noted in the DEIS, Table 3.12.4 on page 3-169, Appendix A – Suitability Evaluation Reports, page A-89, there is a potential water development upstream of the proposed segment to alleviate impacts of spring flooding downstream. This potential water development was identified in scoping comments from the Utah Division of Water Resources. The proposed Trout Creek Reservoir (T01S R19E Section 13, 116 ft. high, 14,400 ac-ft) is on the South Fork Ashley Creek Wild and Scenic River segment. Proposed in a 1975 study and revisited in 1988 by Bingham Engineering for the Dry Fork/Ashley Creek Flood Control Project, this reservoir would attenuate springtime flooding by storing high flows from Trout Creek and the North Fork of Ashley Creek. The reservoir would also retain water for the late summer irrigation demands for a portion of 17,000 acres of cropland. Located 25 miles northwest of Vernal at the confluence of the two creeks, the reservoir was originally proposed at a 25,000 acre-foot capacity by the Soil Conservation Service.

A recommendation of suitability for South Fork Ashley Creek and subsequent designation would preclude the construction of dams and alternation of the stream channel and banks within the designated section of river. The proposed upstream dam on the South Fork Ashley Creek for flood control would not be precluded solely on designation because the planned project is not on the segment; however flows through the segment would need to remain adequate to support the ORVs. The South Fork Ashley Creek segment did not meet the criteria for Alternatives 3 through 7. See the ROD for the rationale for the choice of rivers and the selected alternative.

S48. The Forest Service should study the effects of development on Ashley Gorge Creek's ORVs to determine whether development of Trout Creek Dam and other projects would diminish river values [2-98a] and to protect their futures [2-98b].

Response: This comment relates to the possible impacts of the proposed Trout Creek flood control project located upstream of the South Fork Ashley Creek segment, which is located upstream of the Ashley Creek Gorge segment. The DEIS, Appendix A – Suitability Evaluation Reports, page A-89, describes the flood frequency within the Ashley Creek drainage, and Table 3.12.4 page 3-169 describes the Trout Creek project on the South Fork Ashley Creek. The proposed project is far upstream of the Ashley Creek Gorge segment; therefore there are no impacts anticipated to negatively impact the flows necessary for supporting the Scenic, Geologic/Hydrologic, Wildlife, Historic, and Other Similar Values ORVs.

S49. The Forest Service should manage rivers and creeks to avoid flooding. [6-5a].

Response: Several respondents were concerned that Wild and Scenic designation would foreclose options for flood control measures, especially for Dry Creek, located on the Vernal District of the Ashley National Forest. The DEIS, Appendix A – Suitability Evaluation Reports, pages 78-80, describes the flood frequency within the Dry Fork drainage.

There are no dedicated flood control measures currently in the Dry Fork drainage on National Forest System lands. However, as noted in the DEIS, Table 3.12.4 on page 3-169, Appendix A – Suitability Evaluation Reports, page 81, there are two potential water developments upstream of the eligible segments. These potential water developments were identified in scoping comments from the Utah Division of Water Resources: Blanchett Park Reservoir (T01S R18E Section 28, 72 ft height, 4,600 acrefoot capacity). This reservoir site is located on the main stem of Dry Fork Creek approximately 5 miles upstream of the eligible Wild and Scenic river section. Although a larger reservoir could be filled, topography limits the practical size of the reservoir. The second is East Cottonwood Blanchett Park Reservoir (T02S R19E Section 26, 70 ft high, 3,000 acre-foot capacity). This reservoir would be located on Dry Fork Creek at the south end of Brownie Canyon, east of Charley's Park. The reservoir would be used for flood control and summer irrigation storage.

A recommendation of suitability for Lower Dry Fork and subsequent designation would preclude the construction of dams and alternation of the stream channel and banks within the designated section of river. The proposed upstream dam on Lower Dry Fork for flood control would not be precluded solely on designation because the planned project is not on the segment; however flows through the segment would need to remain adequate to support the ORVs. The Lower Dry Fork segment is recommended for suitability in Alternative 3, and is not found suitable in Alternative 4. See the ROD for the rationale for the choice of rivers and the selected alternative.

Water Developments – Manti-La Sal National Forest

S50. The Forest Service should not designate Hammond Canyon because it would negatively affect water use by the White Mesa Ute Indians. [3-62f].

Response: This comment is related to a concern that Forest Service, by recommending rivers as Wild, Scenic, or Recreational as suitable, would affect water use by the White Mesa Ute Indians. As noted in the DEIS, reasonably foreseeable future water developments were analyzed and were a driving issue for creating Alternatives 3 and 4. Hammond Canyon is would be determined "not suitable" for designation in Alternatives 2, 3, 5, and 7. For more details about the rationale for recommending the rivers listed in Alternatives 3 through 7 and why others were not recommended, please refer to the ROD.

Please see DEIS, Table 3.12.3, page 3-164, which lists the White Mesa Ute Tribes existing water development on the Hammond Canyon segment and DEIS, Table 3.12.4, page 3-171, which lists the potential water developments in the Hammond Canyon drainage.

The effects of designation on flow of water through the segment, water yield and timing are discussed in the water rights section of the DEIS in Appendix E – Valid Existing Water Rights, page i. The Wild and Scenic Rivers Act creates a federal reserved water right for a quantity of water sufficient to meet the purposes of the Act on designated river segments. The Forest Service would have the responsibility of preserving each designated segment in its free-flowing condition to protect its ORVs. The quantity of water necessary to fulfill that responsibility would be determined through assessments of instream flow needs.

A federal reserved water right for a Wild and Scenic river would be a non-consumptive water right. As such it would not impair future downstream appropriations, and arguably would protect and enhance them. Designation as a Wild, Scenic, and/or Recreational river would not affect existing, valid water rights. A new federal reserved water right asserted by a Wild and Scenic River designation would be junior to all valid existing rights. This action would have no impact on existing water rights whether upstream or downstream because it would be junior to any existing right. Appendix E contains maps identifying current valid existing water rights in the proposed Wild and Scenic River segments were created using the Utah Division of Water Rights (UDWRT) Water Right Points of Diversion GIS data available for download from the UDWRT website. This information has been provided for this analysis by the UDWRT and in cooperation with this study; the UDWRT has provided an online mapserver to easily view and access all of the water right information that is related to this study. It is available at: http://utstnrwrt6.waterrights.utah.gov/mapserver/wildscenic/startup.htm. For more information specific to water rights concerns, see the responses to water rights concerns at the end of this section.

S51. The Forest Service should not designate Fish or Gooseberry Creek for the following reasons:

- Because of the 1989 agreement allowing for construction of the Gooseberry Narrows Reservoir. [3-69a].
- Because the segment is located on lands withdrawn by the Bureau of Reclamation. [3-69b].
- Because designation would prevent the Gooseberry Narrows Project, but the Gooseberry Narrows Project would not impact the willow flycatchers [3-69e].
- Because designation could preclude implementation of mitigation associated with the Gooseberry Narrows Project. [3-69f].
- To avoid further adverse effects and conflicts with the Gooseberry Narrows Project and the Scofield Project and because the Gooseberry Narrows Project would provide water necessary for agriculture. [3-67a, 3-67b, 3-67d, 3-71e, 3-72].
- Because designation of Fish Creek is inconsistent with proposed uses of Scofield Reservoir. [3-70b].
- Because designation of Fish Creek is inconsistent with other agency plans. [3-70c].
- Because managing Fish Creek as a Wild and Scenic River is not practical. [3-70g].
- Because in this time of drought the water is needed from Gooseberry Creek. [3-71d].
- The Forest Service should not preclude use of the water from Fish and Gooseberry Creeks because they are critical to Carbon County's water supply. [6-37].

Response: Existing and potential water development projects were analyzed in the DEIS in Section 3.12 – Water Resources and Water Developments. A description of the Fish Creek and Gooseberry Creek potential projects was provided in the DEIS on page 3-170. The Scofield Reservoir is part of the Bureau of Reclamation's Emery Project as listed in the DEIS on page 3-164. There are existing water developments downstream of the studied segments. Fish and Gooseberry Creeks would be determined "not suitable" for designation in Alternatives 2, 3, 5, and 7. Appendix A – Suitability Evaluation Reports contains a description of Fish and Gooseberry Creeks and a description of Water Resources Development beginning on page A-309. See the ROD for the rationale for the choice of rivers and the selected alternative.

S52. The Forest Service should implement the Alternative 3 because it would not preclude development of the Gooseberry Narrows Project. [4-26c].

Response: See response to comment S51.

S53. The Forest Service should designate Fish and Gooseberry Creeks because designation should have the least effect on water resource projects and because construction of Gooseberry Narrows Dam is extremely unlikely to pose an obstacle. [3-65d, 3-65c].

Response: Existing and potential water development projects were analyzed in the DEIS in Section 3.12 – Water Resources and Water Developments. A description of the Fish Creek and Gooseberry Creek potential projects was provided in the DEIS on page 3-170. The proposed dam would store and divert water above the Fish and Gooseberry segment, thus reducing flows into the Gooseberry Creek system including the Lower Gooseberry Reservoir which is above the segment and Scofield Reservoir, which is below the segment. A suitable determination for Fish and Gooseberry Creeks is being recommended in Alternatives 4 and 6. Appendix A – Suitability Evaluation Reports contains a description of Fish and Gooseberry Creeks and a description of Water Resources Development beginning on page A-309. See the ROD for the rationale for the choice of rivers and the selected alternative.

S54. The Forest Service should not designate Huntington Creek and the Lower Left Fork of Huntington Creek for the following reasons:

- Because designation could affect existing and potential water projects, water rights, power generation, and mining. [3-72, 3-74b, 3-76c].
- Because the Pacificorp relies exclusively on these segments for water delivery to Huntington Power plant. [3-74d].
- Because flows are artificially regulated to combat water loss and drought issues. [3-74e].
- To preserve the water supply from the Lower Left Fork of Huntington Creek to Emery County. [3-75]
- Because designation would preclude future hydroelectric generation on Huntington Creek. [6-41].
- Because Emery County communities are dependent on those water resources and the Forest Service should not make irreversible commitments or restrictions on water use from Huntington Creek. [6-40].

Response: Existing and potential water development projects were analyzed in the DEIS in Section 3.12 – Water Resources and Water Developments. A description of existing water developments on Huntington Creek and Lower Left Fork of Huntington Creek was provided in the DEIS in Table 3.12.3 on page 3-164 and potential water development projects in Table 3.12.4 on page 3-171. Huntington Creek and the Lower Left Fork of Huntington Creek would be determined "not suitable" for designation in Alternatives 2, 3, 5, and 7. Appendix A – Suitability Evaluation Reports contains a description of Water Resources Development for Huntington Creek on page A-283 and for Lower Left Fork of Huntington Creek on page A-323. See the ROD for the rationale for the choice of rivers and the selected alternative.

S56. The Forest Service should not evaluate Huntington Creek as an isolated system because it is part of a larger system that supports a variety of important water uses. [6-39].

Response: The entire Huntington Creek and Left Hand Fork Huntington Creek drainages on National Forest System lands were determined eligible. The subject of water resource development is a key issue in this analysis. Existing upstream and downstream water developments were considered in the DEIS in Section 3.12 – Water Resources and Water Developments.

S57. The Forest Service should consider the impact of designation of Huntington Creek on future salinity projects. [5-38].

Response: The comments state that suitability of Huntington Creek would prevent federal funding for improvements to irrigation practices downstream from the Forest Service boundary. This is a possible indirect effect of finding Huntington Creek suitable. One purpose of the suitability study is to analyze the role that these eligible streams have in context with the existing and potential water development projects. This EIS analysis helps the decision makers determine where there are critical conflicts of interest for management of streams if found suitable. There are streams in this study that have reasonably foreseeable water developments that would, if the segment was found suitable preclude the project, or if not found suitable, the project may jeopardize the outstandingly remarkable value of that stream. The decision makers must evaluate these trade-offs between managing a stream to fully protect its intrinsic outstandingly remarkable value as a national resource, or to develop the water resource value for the benefit of the surrounding local communities.

This comment did not refer to any site-specific projects. Since it is not known at this point what projects within Huntington Creek may be needed to support any salinity projects, the Forest Service did not consider the possible salinity projects as reasonably foreseeable. For a definition of reasonably foreseeable, refer to response to comment S11.

Existing and potential water development projects for Huntington Creek were analyzed in the DEIS in Section 3.12 – Water Resources and Water Developments. A description of existing water developments on Huntington Creek and Lower Left Fork of Huntington Creek was provided in the DEIS in Table 3.12.3 on page 3-164 and potential water development projects in Table 3.12.4 on page 3-171.

The opposition to suitability of Huntington will be added to the Appendix A – Suitability Evaluation Report for Huntington Creek will be noted. Huntington Creek and the Lower Left Fork of Huntington Creek would be determined "not suitable" for designation in Alternatives 2, 3, 5, and 7. Appendix A – Suitability Evaluation Reports contains a description of Water Resources Development for Huntington Creek on page A-283 and for Lower Left Fork of Huntington Creek on page A-323. See the ROD for the rationale for the choice of rivers and the selected alternative.

Water Developments – Uinta-Wasatch-Cache National Forest

S58. The Forest Service should create no designations limiting optimal water resource management decisions by Cache Valley residents. [3-1].

Response: This comment is related to a concern that Forest Service, by recommending rivers as Wild, Scenic, or Recreational as suitable, would limit optimal water resource management in Cache Valley. As noted in the DEIS, reasonably foreseeable future water developments were analyzed and were a driving issue for creating Alternatives 3 and 4. For more details about the rationale for recommending the rivers listed in Alternatives 3 through 7 and why others were not recommended, please refer to the ROD.

Please see Table 3.12.3 which contains the existing water developments on the segments and Table 3.12.4 which lists the potential water developments in the Logan River drainage. This table will be updated in the FEIS to reflect the State's decision to remove the Beaver Creek and the Logan River potential projects from this list. These changes will be updated in the FEIS.

Designation of a Wild and Scenic river for any of these segments would establish a water right that is non-consumptive. It would guarantee that water would flow through the segment downstream. As such, that water would reach downstream users and would continue to satisfy existing water rights that may be held in Cache Valley.

S59. Changes in the State of Utah's potential water development list will be made to Table 3.12.4 and resulting analysis in the FEIS updated to show that potential reservoir sites on Left, Right, and East Fork Bear River, Logan River, and Beaver Creek have been eliminated from consideration and are no longer recommended by the Utah Division of Water. [5-53, 5-54].

Response: This information will be updated in Table 3.12.4 and changes will be made to the resulting analysis to reflect that the Utah Division of Water Resources has removed these sites from its potential water development list and how this change affects the analysis.

S60. The Forest Service should not designate the North Fork, Provo River because designation will impair utility of the Timpanogos Spring. [3-82b].

Response: Existing and potential water development projects were analyzed in the DEIS in Section 3.12 – Water Resources and Water Developments. A description of existing water developments was provided in the DEIS on page 3-165.DEIS comments were received from the North Fork Special Service District, who manage a spring water collection and distribution system on the Forest, who are concerned with WSR Act limiting their ability to access and maintain their facility. This water development will be added to the list of existing water development section in the FEIS. The North Fork Provo River was identified by the Bureau of Reclamation to be part of the Provo River Project, the Central Utah Project—Bonneville Unit, however, no information regarding any existing water developments or plans for new development were identified during the DEIS comment period.

The North Fork Provo River would be determined "not suitable" for designation in Alternatives 2, 4, 5, and 7. Appendix A – Suitability Evaluation Reports contains a description of North Fork Provo River on page A-360 for a description of Water Resources Development.

S61. The Forest Service should designate Blacks Fork because the proposed dam projects are not reasonably foreseeable. [3-84b].

Response: Refer to response to comment S11 for the definition of reasonably foreseeable water projects. Existing and potential water development projects were analyzed in the DEIS in Section 3.12 – Water Resources and Water Developments. A description of existing water development project was provided in the DEIS on page 3-165 and potential water development projects on page 3-171. A suitable determination for East Fork Blacks Fork is being recommended in Alternative 5 and West Fork Blacks Fork is being recommended in Alternative 5 and West Fork Blacks Fork is being recommended in Alternative 5 and 5. Appendix A – Suitability Evaluation Reports contains a description of ORVs on pages A-415 to A-428 for a description of Water Resources Development. See the ROD for the rationale for the choice of rivers and the selected alternative.

S62. The Forest Service should not designate Blacks Fork or Smiths Fork to avoid impacts on operation of early warning sites [3-91d] and to preserve the potential for reservoir construction in Blacks Fork in Wyoming [3-88].

Response: Existing and potential water development projects were analyzed in the DEIS in Section 3.12 – Water Resources and Water Developments. For Blacks Fork, a description of existing water development project was provided in the DEIS on page 3-165 and potential water development projects on page 3-171. For East Fork Smiths Fork a description of existing water developments was provided in the DEIS on page 3-165. Blacks Fork would be determined "not suitable" for designation in Alternative 2; East Fork Blacks Fork would be determined "not suitable" for designation in Alternatives 2, 3, 4, 6, and 7; West Fork Blacks Fork would be determined "not suitable" for designation in Alternatives 2, 4, 6, and 7; East Fork Smiths Fork would be determined "not suitable" for designation in Alternatives 2, 4, 6, and 7. See the ROD for the rationale for the choice of rivers and the selected alternative.

S63. The Forest Service should not designate West Fork Blacks Fork to preserve access to the early warning site. [3-92c].

Response: There were no existing or potential water development projects on the eligible portion of the West Fork Blacks Fork, however the early warning site sensor is located upstream of the Meeks Cabin Reservoir and is part of a system in place to warn residents downstream of the Meeks Cabin Reservoir of dam failure and flooding downstream. The WSR Act would not conflict with the operation of this early warning site. The West Fork Blacks Fork would be determined "not suitable" for designation in Alternatives 2, 4, 6, and 7; See the ROD for the rationale for the choice of rivers and the selected alternative.

S64. The Forest Service should not designate the Provo River to preserve the rights of the Provo River Project and to protect the interests of those who depend on the Provo River Water User Association. [3-96a, 3-96b].

Response: Existing and potential water development projects were analyzed in the DEIS in Section 3.12 – Water Resources and Water Developments. A description of existing water development was provided in the DEIS on page 3-166. Provo River would be determined "not suitable" for designation in Alternatives 2, 4, 5, and 7. Appendix A – Suitability Evaluation Reports contains a description of Provo River on page A-587 to A-595 for a description of Water Resources Development.

S65. The Forest Service should revise the DEIS to acknowledge the Provo River Water Users Association is an historic reclamation project and the need for the Provo River Project to continue without restrictions. [4-10].

Response: Existing water development projects managed by the Provo River Water Users were considered and analyzed in the DEIS in Section 3.12 – Water Resources and Water Developments. During the DEIS comment period, the Provo River Water Users submitted a letter with comprehensive and detailed information about all of the projects they manage on and off National Forest System lands. This information will be incorporated into the FEIS and will lend to a better understanding of the water developments along the entire Provo River drainage.

S66. The Forest Service should correct Table 3.12.3 to show the facilities and water rights for the Provo River and to correct information regarding diversions on Beaver Creek. [5-67].

Response: This information will be updated into the FEIS.

S67. The Forest Service should designate proposed segments of the Logan River for the following reasons:

- To preclude the possibility of dam construction. [3-109a].
- Because the citizens of Cache Valley would prevent construction of dams or impoundments that might preclude designation. [3-109b].
- Because there are no reasonably foreseeable water projects on the Logan River. [3-109c].
- Because dam projects proposed in the early 20th century should not be considered sufficiently viable to preclude designation. [3-109d].

Response: Existing and potential water development projects were analyzed in the DEIS in Section 3.12 – Water Resources and Water Developments. A description of potential water development projects was provided in the DEIS on page 3-172. However, during the DEIS comment period, the State of Utah

submitted a letter saying projects were no longer being considered. A suitable determination for Logan River is being recommended in Alternatives 3 and 6. Appendix A – Suitability Evaluation Reports contains a description of Logan River on pages A-508 through A-523 for a description of Water Resources Development. See the ROD for the rationale for the choice of rivers and the selected alternative.

S68. The Forest Service should not designate proposed segments of the Logan River to maintain the option of dam construction resulting in generation of hydroelectricity and reservoir recreation. [3-111b, 3-111c].

Response: Existing and potential water development projects were analyzed in the DEIS in Section 3.12 – Water Resources and Water Developments. A description of potential water development projects was provided in the DEIS on page 3-172. However, during the DEIS comment period, the State of Utah submitted a letter saying projects were no longer being considered. The Logan River would be determined "not suitable" for designation in Alternatives 2, 4, 5, and 7. See the ROD for the rationale for the choice of rivers and the selected alternative.

S69. The Forest Service should ensure that downstream water storage projects are not harmed by designation of the segment from the confluence of the Logan River with Beaver Creek to the Bridge at Guinavah-Malibu. [3-103].

Response: Designation of a Wild and Scenic, and/or Recreational river would establish a water right that is non-consumptive. It would not affect existing, valid water rights. There would be no affect on existing downstream uses or future appropriations downstream because the water would remain in stream through the designated segment and would arguably protect and enhance those uses.

S70. The Forest Service should not include Beaver Creek or its tributaries among the rivers found to be suitable because designation would adversely affect Beaver and Shingle Creek Irrigation Company and its shareholders. [3-117]

Response: Existing and potential water development projects were analyzed in the DEIS in Section 3.12 – Water Resources and Water Developments. A description of existing water development projects was provided in the DEIS on page 3-166 and potential water development projects on page 3-171. Middle Fork Beaver Creek and West Fork Beaver Creek would be determined "not suitable" in Alternatives 2, 4, and 7 and Beaver Creek (9 miles) in Alternatives 2, 4, 5, and 7. Appendix A – Suitability Evaluation Reports contains a description of Middle Fork Beaver Creek and West Fork Beaver Creek on and a description of Water Resources Development pages A-394 to A-407 and Beaver Creek on pages A-524 and A-579 and for a description of Water Resources Development. See the ROD for the rationale for the choice of rivers and the selected alternative.

S71. The Forest Service should recommend Stillwater Fork for designation because there are no reasonably foreseeable water projects on this segment [3-140a]

Response: Existing and potential water development projects were analyzed in the DEIS in Section 3.12 – Water Resources and Water Developments. A description of potential water development project was provided in the DEIS on page 3-172. However, during the DEIS comment period, there were no DEIS comments to substantiate proposed projects on this segment, therefore the decision makers determined that there are no reasonably foreseeable projects related to the Stillwater Fork. A suitable determination for Stillwater Fork is being recommended in Alternatives 3, 6, and 7. Appendix A – Suitability Evaluation Reports contains a description of Stillwater Fork on page A-466 and a description of Water

Resources Development. See the ROD for the rationale for the choice of rivers and the selected alternative.

S72. The Forest Service should not allow reservoir construction on Stillwater Creek because they must manage the creek to protect existing recreational homes. [6-47].

Response: See response to comment S71. Reservoir construction is outside the scope of the analysis. See the purpose and need for the project in the DEIS, pages 1-4 to 1-5.

Water Rights

S73. The Forest Service should work with local Wyoming governments to analyze adequately the implications of proposed designation on downstream water rights and existing water rights. [1-30]. The Forest Service should analyze the impact of Wild and Scenic designations on the water rights in Wyoming. [5-46].

Response: To the extent consistent with the laws governing the administration of National Forest System lands, the Forest Service has coordinated with the land use planning and management programs of other Federal departments and agencies, the States, and local governments. See response to comments B3 and B18.

The Forest Service sent Scoping and DEIS documents to the State of Wyoming and local government offices including: Governor Freudenthal, Wyoming Legislature, Congressional Senators and Representatives, Wyoming State Planning Coordinator, Wyoming State Clearinghouse, Capital City Coordinator, Office of Federal Land Policy, Wyoming State Engineer, Policy Analyst/Environmental Issues, FHA, WY-DOT, SHPO, Fish and Game, Sweetwater and Uinta County Commissioners.

As of July 2008, cooperating agency status was granted in a Memorandum of Understanding between the Forest Service and Lincoln County, Sweetwater County, and Uinta County Wyoming.

Following designation of a segment by Congress, the Federal agency charged with the administration of the river segment will prepare a Comprehensive River Management Plan. The plan shall be coordinated with and may be incorporated into resource management planning for affected adjacent Federal lands. The plan shall be prepared after consultation with State and local governments and the interested public. (Wild and Scenic Rivers Act, Sec. 3(d)(d)).

The streams on the Wasatch-Cache, where their segments end in Utah but the streams flow into Wyoming downstream, are Blacks Fork, West Fork Blacks, East Fork Smiths Fork, West and Middle Fork Beaver Creeks, Henrys Fork; East Fork Bear/Stillwater/Hayden Fork (all tributaries in Utah) that flow North into Bear River in Utah just north of Wyoming border. West Fork Smiths Fork also flows into Wyoming from Utah.

Designation of a Wild and Scenic river for any of these segments would establish a water right that is non-consumptive. It would guarantee that water would flow through the segment to the State border and into Wyoming. As such, that water would reach downstream users and would continue to satisfy existing water rights that may be held in the State of Wyoming.

S74. The Forest Service should consult with appropriate state water agencies to measure segment flows and compare them to existing water rights to identify impediments to designation. [1-39]. The Forest Service should analyze the amount of water required to maintain instream flow in segments proposed for designation and should quantify existing water rights because sufficient instream

flows may not be available. [5-20].

Response: The characteristics of these streams vary widely. All of the streams on the Ashley, Uinta, and Wasatch-Cache National Forests have perennial flow. The streams with intermittent flow are located on the Dixie and the Manti-La Sal National Forests and the majority of the segments with combinations of flow regimes including perennial, intermittent, and ephemeral flow are located on the Dixie, and the Manti-La Sal National Forests. Type of stream flow was described in the DEIS on pages 3-153 to 3-155. Rivers with intermittent or non-perennial flows exist within the National System and may be representative of rivers within particular physiographic regions. For the purposes of this suitability study, the volume of flow is sufficient if it can sustain or complement the ORVs identified within the segment.

The quantity of water necessary to preserve a designated segment in its free-flowing condition to protect its ORVs will be determined through assessments of instream flow needs when a designated Wild and Scenic river water right is quantified. This may take place during the development of a comprehensive management plan for the river segment or in an administrative or judicial proceeding once the federal reserved water rights are asserted. Existing water rights will be considered during that quantification analysis and affected parties will have an opportunity to participate in the administrative or judicial process.

S75. The Forest Service should fully disclose the potential for designation to restrict enlargement of existing water rights or allocation of new water rights. [5-24].

The Forest Service has identified these study segments as eligible segments to be protected under the Wild and Scenic River Act, with the intent to preserve the river related ORVs for future generations to experience and enjoy. As noted in the FEIS, reasonably foreseeable water development projects are those projects with completed and approved plans, project documents that are in the final stages of the NEPA process (e.g., final or draft environmental impact statement or an environmental assessment), or projects that are documented as ready to implement. The intent is not to restrict enlargement of existing water rights. The quantity of water necessary to preserve a designated segment in its free-flowing condition to protect its ORVs will be determined through assessments of instream flow needs when a designated Wild and Scenic river water right is quantified. This may take place during the development of a comprehensive management plan for the river segment or in an administrative or judicial proceeding once the federal reserved water rights are asserted. Existing water rights will be considered during that quantification analysis and affected parties will have an opportunity to participate in the administrative or judicial process.

S76. The Forest Service should ensure that designation would not limit water use for agriculture. [2-72].

Response: Designation of a Wild and Scenic, and/or Recreational river would establish a water right that is non-consumptive. It would not affect existing, valid water rights for agricultural purposes. There would be no affect on existing downstream uses or future appropriations downstream because the water would remain instream through the designated segment and would arguably protect and enhance those uses. Future upstream water uses would be determined by the State of Utah pursuant to availability and State water law.

The DEIS analyzed reasonably foreseeable future water developments. Future upstream development that is not listed in Tables 3.12.4 of the DEIS is too speculative in nature to reasonably analyze. However, if a development is proposed in the future, then those future upstream water uses would be determined by the State of Utah pursuant to availability and State water law.

S77. The Forest Service should consult the Utah State Division of Water Rights Regional Office in Vernal, Utah to correct clerical errors in the DEIS, Appendix 11 – Water Rights. [5-77].

Response: There is no Appendix 11 in the DEIS. We believe you are talking about Appendix E – Valid Existing Water Rights Maps. Appendix E contains maps identifying current valid existing water rights in the proposed Wild and Scenic River segments were created using the Utah Division of Water Rights (UDWRT) Water Right Points of Diversion GIS data available for download from the UDWRT website. This information was provided for this analysis by the UDWRT and in cooperation with this study; the UDWRT provided an online mapserver to easily view and access all of the water right information that is related to this study. It is available at:

http://utstnrwrt6.waterrights.utah.gov/mapserver/wildscenic/startup.htm.

S78. The Forest Service should analyze the Zion National Park Water Rights Settlement Agreement as part of the eligibility/suitability process. [2-101].

Response: The Zion National Park Water Rights Settlement Agreement was negotiated specifically for Zion National Park. The protections that the agreement provides to the Virgin River Basin can only enhance the free flowing condition of the system. The Agreement does not preclude the Forest Service from considering segments outside of Zion National Park for inclusion in the suitability study.

The Agreement states:

"Because of the unique nature of Zion National Park, nothing in this agreement shall constitute an admission, waiver or precedent as to any party for any other federal reserved water right claim in the State of Utah", Article III (G).

"Nothing in this Agreement shall be construed or interpreted to:

1. in any way affect the water rights of the United States in the Virgin River Basin for agencies and interests other than Zion National Park;

2. establish any standard to be used for the quantification of federal reserved water rights in any other judicial or administrative proceeding;

3. limit in any way the rights of the parties or any person to litigate any issue or question not resolved by this Agreement;

4. restrict the power of the United States to reserve water in the future, or to acquire additional rights to the use of water under the laws of the State of Utah; or

5. restrict the power of the State of Utah or the State Engineer in allocating, administering or distributing the waters of the State." Article III (H)(1-5)

S79. The Forest Service should not find suitable any of the proposed segments in San Juan County because the Wild and Scenic Rivers Act provides that existing water rights cannot be impinged and the Colorado River Compact provides for an existing water right. [3-2].

Response: Section 13(e) of the Wild and Scenic Rivers Act states: Nothing contained in this Act shall be construed to alter, amend, repeal, interpret, modify, or be in conflict with any interstate compact made by any states which contain any portion of the national wild and scenic rivers system.

S80. The Forest Service should not designate Whiterocks River and Reader Creek because designation would negatively affect existing water rights and storage facilities and they are not free flowing. [3-13].

Response: Storage facilities that are currently upstream will continue to exercise existing water rights for those facilities and will release water to satisfy existing downstream water rights. If the storage facilities

are below the segment then the non-consumptive nature of the Wild and Scenic river would deliver water to the storage facilities unimpeded and perhaps enhance the ability to capture storage water downstream.

S81. The Forest Service should not designate Reader Creek, West Fork Whiterocks River, Upper Whiterocks River, East Fork Whiterocks River, Middle Whiterocks River, Huntington Creek and Lower Left Fork of Huntington Creek; Uintah Mountains North Slope river segments in Ashley and Wasatch National Forests because they should honor existing water rights; reconsider the potential impacts of designation to valid existing water rights; and ensure that privately held water rights are protected. [3-15, 3-19, 3-20, 3-22, 3-23, 3-74, 3-142, 3-142a, 5-18, 5-22, 6-31 2-109c, 3-4].

- The Forest Service should not move forward with the proposed action because Utah water laws and water rights will prevail. [2-34b].
- The Forest Service should not designate the Upper Whiterocks River and East Fork Whiterocks River to avoid impacts to existing state and private water rights, and storage and delivery of irrigation water. [3-21].
- The Forest Service should not designate Beaver Creek or its tributaries to preserve existing water rights, access to existing facilities, and agricultural uses. [3-93].
- The Forest Service should not designate the private segment of Beaver Creek because designation would impede utility of private legal water rights. [3-94].
- The Forest Service should protect valid existing state water rights from infringement to protect storage and delivery of irrigation water. [5-19].
- The Forest Service should not create a new water right because many rivers are already over-allocated, it would be inconsistent with Utah State water law, and it would be an infringement on existing state and private water rights. [5-22].
- The Forest Service should acknowledge that most river segments are fully or overappropriated and therefore cannot be managed as free flowing. [2-71].
- The Forest Service should clarify whether they can control the water on the Blacks Fork because the water has been over-appropriated. [5-37].
- The Forest Service should work with Daggett County throughout the designation process to ensure that potential impacts to downstream projects and valid existing water rights are addressed. [1-37].

Response: The use of water in Utah is governed by the doctrine of prior appropriation. The essence of the doctrine of prior appropriation is that, while no one may own the water in a stream, all persons, governments, corporations, and municipalities have the right to use the water for beneficial purposes. Water rights are required to legally use water in the State of Utah including storage and irrigation water for agricultural uses.

Designation of a Wild and Scenic, and/or Recreational river would establish a water right that is nonconsumptive. It would not affect existing, valid water rights. There would be no affect on existing downstream uses or future appropriations downstream because the water would remain instream through the designated segment and would arguably protect and enhance those uses.

Allocation of water rests upon the fundamental principle of "first in time, first in right." The first person to use water (a "senior appropriator") acquires the right (called a "priority") to its future use as against later users ("junior appropriators"). In order to assure protection of senior water right priorities and to maximize the use of this scarce and valuable resource, states have adopted rules for the determination and administration of water rights.

A federal reserved water right for a Wild and Scenic, and/or Recreational river will have a priority date consistent with the date of designation. That water right will be junior to all existing water rights. Many

systems appear to be over allocated according to documented water rights. However, the doctrine of prior appropriation accommodates such over appropriation. When the system cannot support all of the water uses the State of Utah will administer the water rights according to priority date and shut off junior appropriators in accordance with State law.

S82. The Forest Service should not designate East Fork Boulder Creek to prevent environmental groups from initiating lawsuits for the reduction of associated water rights and grazing land. [3-45b].

Response: Existing water rights will be senior to a designated Wild and Scenic River water right and would not be reduced. State and Federal laws associated with these water rights will protect them in the event a lawsuit is initiated. Grazing is discussed in response to comment O1.

S83. The Forest Service should not designate East Fork Boulder Creek to protect Garkane Hydro plant and irrigation diversions from a junior water right granted to the Forest Service. [3-45c].

Response: Designation of a Wild and Scenic, and/or Recreational river would establish a water right that is non-consumptive. It would not affect existing, valid water rights. Water rights associated with the Garkane Hydro plant and existing irrigation diversions will be senior water rights to a designated Wild and Scenic river. As such, it will have priority and will be protected according to State law.

S84. The Forest Service should not designate Hammond Canyon because designation would restrict water rights - which would negatively impact San Juan County. [3-62].

Response: Designation of a Wild and Scenic, and/or Recreational river would establish a water right that is non-consumptive. It would not affect existing, valid water rights.

S85. The Forest Service should ensure that designation would not limit water use for agriculture. [2-72].

Response: The DEIS analyzed reasonably foreseeable future water developments. Future upstream development that isn't listed in Table 3.12.4 of the DEIS is too speculative in nature to reasonably analyze. However, if a development is proposed in the future, then those future upstream water uses would be determined by the State of Utah pursuant to availability and State water law.

Designation of a Wild and Scenic, and/or Recreational river would establish a water right that is nonconsumptive. It would not affect existing, valid water rights for agricultural purposes. There would be no affect on existing downstream uses or future appropriations downstream because the water would remain instream through the designated segment and would arguably protect and enhance those uses. Future upstream water uses would be determined by the State of Utah pursuant to availability and State water law.

S86. The Forest Service should reference information in the Utah Division of Water Rights 2005 study against information listed in DEIS Appendix 11. [5-5].

Response: There is no Appendix 11 in the DEIS, this comments probably relates to Appendix E – Valid Existing Water Rights Maps. The Utah Division of Water Rights provided the data for the maps found in the DEIS Appendix E. That data is current as of 2008 and is accessible especially for this study on the Utah Division of Water Rights website under the GIS data menu and the link to Maps. It is available at: http://utstnrwrt6.waterrights.utah.gov/mapserver/wildscenic/startup.htm.

S87. The Forest Service should correct Table 3.12.3 to show the facilities and water rights for the Provo River and to correct information regarding diversions on Beaver Creek. [5-67].

Response: As noted in the DEIS, Section 3.12 - Water Uses and Developments, pages 3-158 to 167, this new information provided during the DEIS comment period will be added to accurately disclose existing water developments. Table 3.12.3 will be updated in the FEIS to better describe facilities associated with the Provo River Project at the Provo River, Little Provo Deer Creek, and the North Fork of the Provo River. The discussion of water rights in Appendix E – Valid Existing Water Rights is general in nature therefore; the water rights related to the Provo River Project will also be added to the Suitability Evaluation Reports for these segments.

S88. The Forest Service should clarify whether they can control the water on the Blacks Fork because the water has been over-appropriated. [5-37].

Response: The use of water in Utah is governed by the doctrine of prior appropriation. The essence of the doctrine of prior appropriation is that, while no one may own the water in a stream, all persons, governments, corporations, and municipalities have the right to use the water for beneficial purposes. Water rights are required to legally use water in the State of Utah including storage and irrigation water for agricultural uses.

Designation of a Wild and Scenic, and/or Recreational river would establish a water right that is nonconsumptive. It would not affect existing, valid water rights. There would be no affect on existing downstream uses or future appropriations downstream because the water would remain instream through the designated segment and would arguably protect and enhance those uses.

Allocation of water rests upon the fundamental principle of "first in time, first in right." The first person to use water (a "senior appropriator") acquires the right (called a "priority") to its future use as against later users ("junior appropriators"). In order to assure protection of senior water right priorities and to maximize the use of this scarce and valuable resource, states have adopted rules for the determination and administration of water rights.

A federal reserved water right for a Wild and Scenic, and/or Recreational river will have a priority date consistent with the date of designation. That water right will be junior to all existing water rights. Many systems appear to be over allocated according to documented water rights. However, the doctrine of prior appropriation accommodates such over appropriation. When the system cannot support all of the water uses the State of Utah will administer the water rights according to priority date and shut off junior appropriators in accordance with State law.

S89. The Forest Service should remove any statement in the EIS that would prohibit impoundments, diversions, channelizations, and rip-rapping on any river segment in San Juan County to comply with State Water Rights. [5-23].

• To protect Garkane Hydro plant and irrigation diversions from a junior water right granted to the Forest Service [3-45c].

Response: Designation of a Wild and Scenic, and/or Recreational river would establish a water right that is non-consumptive. It would not affect existing, valid water rights. Water rights associated with the Garkane Hydro plant and existing irrigation diversions will be senior water rights to a designated Wild and Scenic river. As such, it will have priority and will be protected according to State law.

These specified channel modifications would be also addressed by the State of Utah through the Stream Alteration permitting process which is overseen by the Army Corps of Engineers. The river management

plans developed after designation will recognize the current uses and authorizations while protecting the Outstanding Remarkable Values and free flow of the river. Operation and maintenance needs of existing water developments above or below segments is recognized.

S90. The Forest Service should not designate Upper Dark Canyon because there is no federal reserved water right to support designation. [3-55b].

Response: Once a river segment is designated as a Wild and Scenic, and/or Recreational river, that designation provides the basis for a federal reserved water right.

S91. The Forest Service should not designate Fish and Gooseberry Creeks for the following reasons:

- Because the water rights are held by the Sanpete Water Conservancy District and designation could impede the Gooseberry Narrows Dam Project. The Forest Service relinquished these water rights to Sanpete in 1989. [3-67c].
- To preserve water development rights of Sanpete County. [3-67e].
- The Forest Service should not designate Gooseberry Creek because Sanpete County owns the water rights. It is important to reiterate that Sanpete Water Conservancy District not the federal government owns the water rights to Gooseberry rights that the Forest Service yielded to Sanpete in a 1989 agreement. [3-71c].

Response: The *Stipulation Between the United States of America and the Sanpete Water Conservancy District* ("Stipulation") dated July 13, 1989 is an agreement pertaining to federal reserved water rights claims in the Gooseberry Creek drainage for channel maintenance and fish and wildlife habitat pursuant to the Organic Act of 1897. These claims were filed by the Forest Service on or before June 24, 1986 In the Matter of the General Determination of all Rights to the Use of Water, Both Surface and Underground, Within the Drainage Area of the Price River and the Drainage Area of the Green River from the Confluence of the Price and Green Rivers to the Confluence of the Green and Colorado Rivers, Excluding the Drainage Area of the San Rafael River in Utah ("Adjudication").

The Stipulation pertains only to the claims that were filed in the Adjudication and provides that those water rights would be junior in priority to Sanpete Water Conservancy District ("Sanpete") Applications 14025 (91-130), a-9237; 14026 (91-131), a-9236; and 14477 (91-132), a-9238. These Applications were originally filed by the United States Bureau of Reclamation and then assigned to the Sanpete. An *Application for Extension of Time Within Which to Submit Proof* was approved and is extended to January 31, 2009.

Sanpete County does not own the federal reserved water rights asserted in the Adjudication by the Forest Service. The United States simply agreed that the Forest Service water rights would be subordinate and administrated as junior to those held by Sanpete.

Furthermore, the Stipulation does not preclude the Forest Service from seeking designation of Gooseberry Creek pursuant to the Wild and Scenic Rivers Act. Federal reserved water rights may be claimed by the United States consistent with enabling legislation. If Congress designates Gooseberry Creek as a Wild and Scenic and/or Recreational river it will establish a new basis for a federal reserved water right and will have a priority date equal to the date of designation.

T. Private Property _____

This section is divided into the following subsections: General, Private Property on Specific River Segments, Designation Effects on SITLA and Tribal Land, ORVs Exist on Privately Owned Land, Increased Trespass, Easements, and Acquisitions.

<u>General</u>

T1. The Forest Service should never consider private ground for designation and should protect private property rights. [2-11, 6-6].

Response: Some of the river segments have land within the potentially designated river corridor that is privately owned. The Forest Service does not have authority to regulate the use of private lands as described in the DEIS on pages 1-15 to 1-16. If those segments are designated, non federal lands would remain subject to state and county laws and regulations as they were prior to designation. The Forest Service is only involved in projects on private lands when the proposal is in the river's bed or its banks and it is assisted by another federal agency (e.g., technical assistance, funding, or permit). The Forest Service may also be involved in non-federally assisted project proposals in the river's bed or its banks or in upland activities if we are requested to provide advice to another agency. The role of the Forest Service on nonfederal lands is to monitor activities within the river corridor, and, for any proposed activity that is likely to have adverse impacts on the values of the river system, to work cooperatively with state and local agencies, and landowners to resolve. The Forest Service may provide technical assistance to find ways to alleviate or mitigate the potential threat. If state, county and local laws and regulations and or technical assistance fail to protect river values, the Forest Service has the authority for limited purchase of private lands from willing sellers in fee title or a scenic or access easement (Interagency Wild and Scenic Rivers Coordinating Council Q & A Compendium, 2006).

T2. The Forest Service has no regulatory jurisdiction over private land. [3-94, 2-109a, 6-5, 5-50].

Response: The respondent is correct that the Forest Service has no regulatory jurisdiction over private land as described in the DEIS on pages 1-15 to 1-16. Although private lands could be included in the boundaries of the designation, management restrictions would apply only to public lands. The Forest Service has no authority to regulate or zone private lands and would not seek authority to do so. Under the Wild and Scenic Rivers Act, designation neither gives nor implies government control of private lands within the river corridor. Although Congress could include private lands (in holdings) within the boundaries of the designated river area, management restrictions would apply only to public lands. People living within a river corridor would be able to use their property as they had before designation. Under the Act, the federal government has no authority to regulate or zone private lands. Land use controls on private lands are solely a matter of state and local zoning. The federal government has no power to regulate or zone private lands under the Act; however, administering agencies may highlight the need for amendment to local zoning (where state and local zoning occurs). Although the Act includes provisions encouraging the protection of river values through state and local governmental land use planning, there are no binding provisions on local governments. In the absence of state or local river protection provisions, the federal government may enter into agreements with landowners and/or purchase easements, exchange, or acquire private lands on a willing seller basis (Interagency Wild and Scenic Rivers Coordinating Council Q & A Compendium, 2006).

T3. What restrictions and procedures apply to construction, improvement, or maintenance of *private* roads within wild and scenic river corridors?

Response: Under the Wild and Scenic Rivers Act, designation neither gives nor implies government control of private lands within the river corridor; this includes private roads on private lands. In consultation with landowners involved through coordinated management planning, every effort would be

made to eliminate or reduce adverse impacts for any proposals for road improvement, realignment and/or new construction. If a proposed new road would have a negative impact on river values, the administering agency will work with the landowner(s) to mitigate the proposal. Should mitigation and/or consultation fail to reduce adverse impacts to an acceptable level, the administering agency could negotiate with the landowner to purchase the specific development rights necessary to remove the threat to the river on a willing seller basis (Interagency Wild and Scenic Rivers Coordinating Council Q & A Compendium, 2006).

T4. The Forest Service should designate the Logan River from the bridge at Guinavah-Malibu to the confluence with Beaver Creek as Recreational to protect it from ad hoc private development. [3-102].

Response: Local government entities are encouraged by federal management agencies to provide for the protection of wild and scenic river values in their land use plans, including the use of zoning and other land use control limitations. The federal government does not have authority to control or restrict private land activities under the Wild and Scenic Rivers Act; management restrictions would apply only to National Forest System lands. People living within a river corridor would be able to use their property as they had before designation. The federal government has no power to regulate or zone private lands under the Act. While administering agencies may highlight the need for amendment to local zoning (where state and local zoning occurs), most counties do not support designation, as described in the DEIS on p3-143 to 3-147. In the case of proposed development on private land that is clearly incompatible with wild and scenic river designation, classification, or management objectives, the government typically provides technical assistance to find ways to alleviate or mitigate the actual or potential threat (Interagency Wild and Scenic Rivers Coordinating Council Q & A Compendium, 2006).

Private Property on Specific River Segments

T5. The Forest Service should manage the Logan River in anyway necessary to protect the rights of private property owners. [3-112].

Response: See response to comment T2. Under the Wild and Scenic Rivers Act, designation neither gives nor implies government control of private lands within the river corridor. Private in holdings along the Logan River are identified in the Lower Logan River Suitability Evaluation Report. If designated private landowners would continue to be able to do with their properties what and how they feel with the proper permits. The Forest Service would be required to maintain wild and scenic standards on the sections of river they manage. See the Record of Decision (ROD) for the rationale for the choice of rivers and the selected alternative.

T6. As a property owner I support Logan River and White Pine Creek designation if designation doesn't affect private property rights. [3-113].

Response: See response to comment T2. Private in holdings along the Logan River are identified in the Logan River Suitability Evaluation Report (Appendix A, pages A-508 to 523) and White Pine on page A-531. See the ROD for the rationale for the choice of rivers and the selected alternative.

T7. The Forest Service should not designate White Pine Creek, source to mouth because the segment is short and is on private land. [3-130].

Response: See response to comment T2. The Suitability Evaluation Report identifies the private property on the segment. See the ROD for the rationale for the choice of rivers and the selected alternative.

T8. According to the map and tables, the scenic designation includes some private land on the North Slope of the Uinta Mountains. I am especially concerned about the segment on Middle Beaver. We are told that the private segments will not be included in the final designation. [2-109, 5-51].

Response: See response to comment T1 and T2. Under the Wild and Scenic Rivers Act, designation neither gives nor implies government control of private lands within the river corridor. Private land on the Middle Fork Beaver Creek is identified in the Suitability Evaluation Report on page A-401. The Forest Service has the authority to recommend as suitable only river segments on National Forest System land. See the ROD for the rationale for the choice of rivers and the selected alternative.

T9. The Forest Service should revise the Upper Provo River designation boundaries in Alternative 4. To protect historical development and grandfathered building rights at the end of the segment. [4-50].

Response: This concern is addressed in T1 and T2. Under the Wild and Scenic Rivers Act, designation neither gives nor implies government control of private lands within the river corridor. Private land on the Provo River segment is correctly identified in the DEIS, page A-587. The Forest Service has the authority to recommend as suitable only river segments on National Forest System land. The Forest Service would be required to maintain wild and scenic standards on the sections of river they manage. See the ROD for the rationale for the choice of rivers and the selected alternative.

T10. The Forest Service should reconsider suitability for Lower Dry Fork Creek because it was not recommended by BLM, and has private landowner issues. [3-32].

Response: The Forest Service does not have authority to regulate the use of private lands as described in the DEIS on pages 1-15 to 1-16. See response to comments T1 and T2. If those segments are designated, non federal lands would remain subject to state and county laws and regulations as they were prior to designation. The Forest Service can only recommend as suitable land that they manage. Although the BLM section was included in eligibility and the cumulative effects analysis, the question of suitability for that section will be left to the BLM. See response to comment B37. See the ROD for the rationale for the choice of rivers and the selected alternative.

Designations Effects on SITLA Land and Tribal Land

T11. The Forest Service should not designate Hammond Canyon because it has tribal land. [3-62].

Response: See response to comments B1 and T1. The Forest Service can only recommend as suitable land that they manage. The Forest Service has no jurisdiction over Tribal land. The Forest Service does not have authority to regulate the use of Tribal lands. The Forest Service is only involved in projects on these lands when the proposal is in the river's bed or its banks and it is assisted by another federal agency (e.g., technical assistance, funding, or permit). The Forest Service may also be involved in non-federally assisted project proposals in the river's bed or its banks or in upland activities if we are requested to provide advice to another agency. The role of the Forest Service on nonfederal lands is to monitor activities within the river corridor, and, for any proposed activity that is likely to have adverse impacts on the values of the river system, to work cooperatively with state and local agencies, and landowners to resolve. The Forest Service may provide technical assistance to find ways to alleviate or mitigate the potential threat. If state, county and local laws and regulations and or technical assistance fail to protect river values, the Forest Service has the authority for limited purchase lands from willing sellers in fee title or a scenic or access easement (Interagency Wild and Scenic Rivers Coordinating Council Q & A Compendium, 2006). The location of the Tribal land on the Hammond Canyon Segment has been

updated. See the ROD for the rationale for the choice of rivers and the selected alternative.

T12. The Forest Service should withdraw Beaver Creek and the Logan River as SITLA [State of Utah School and Institutional Trust Lands Administration] is concerned about potential impacts on the value and utility of its land by unknown or unanticipated consequences of designating these two proposed river segments as described in the DEIS. [3-114].

Response: See response to comment T11. The Forest Service can only recommend as suitable land that they manage. The Forest Service has no jurisdiction over State land. The Forest Service does not have authority to regulate the use of state lands. If a segment with state lands on it were designated, non federal lands would remain subject to state and county laws and regulations as they were prior to designation. See the ROD for the rationale for the choice of rivers and the selected alternative.

ORVS Exist on Privately Owned Land

T13. Historic ORVs are on private land on Lower Dry Fork Creek and Blacks Fork

Response: Forest archeologist found in the case of Lower Dry Fork Creek that the historic value described in the SER "old irrigation canals and remnants of a flume used in early timber harvesting activities. Historic gold mining activities and sheep use" are evident throughout the segment.

On the Blacks Fork River segment during the Eligibility study the Wasatch-Cache National Forest acknowledged the historic property as an ORV but that it remains the property of the landowner, wholly within his discretion to manage as he chooses. We recognized that while there may be private lands within the River corridor management restrictions apply to public lands only. This information has been updated in Appendix A – Suitability Evaluation Reports.

The respondent is correct that the Forest Service has no regulatory jurisdiction over private land as described in the DEIS on pages 1-15 to 1-16. Under the Wild and Scenic Rivers Act, designation neither gives nor implies government control of private lands within the river corridor. Although Congress could include private lands (in holdings) within the boundaries of the designated river area, management restrictions would apply only to public lands. People living within a river corridor would be able to use their property as they had before designation. Land use controls on private lands are solely a matter of state and local zoning.

The authorities provided to Federal land managers through the Wild and Scenic River Act would be insufficient to protect an ORV which exists exclusively on private land adjacent to the river segment.

Increased Trespass

T14. Designation would increase recreational use, trespass, and unauthorized uses on private land. [2-109c, 6-5b].

Response: Several of those that commented were concerned that designation would increase trespass on private property in the river corridor. It is true that many of the nation's rivers have received increased use in recent years. River use may increase slightly or not at all as a result of designation. Access is up to the owner to grant, and vandalism is handled by local law enforcement authorities. However, if a river segment were designated federal agencies should work closely with landowners to minimize problems through brochures and maps, signs, etc. Many landowners on rivers already designated feel they are better off with the agency taking some responsibility. Unauthorized uses should not increase since the managing agency will provide maps and signs to direct use to publicly owned access sites. No use of

private lands is allowed unless special arrangements are made with the landowner. Private landowners are still entitled to post their property with "No Trespassing" signs or require users to obtain landowner permission (Interagency Wild and Scenic Rivers Coordinating Council Q & A Compendium, 2006).

Easements

T15. Designation would preclude logging and reclamation work and constitute an uncompensated taking. Landowners would need to be compensated. [3-94].

Response: See DEIS, page 3-151 regarding private timber management practices. Private timber management practices are guided by state and local authorities, along with management agencies that may provide technical assistance to mitigate incompatible or inappropriate activities. Under the Act, the only way the federal government can restrict private timber harvesting is through purchase of timber rights (in easement or fee title) or under cooperative agreement. The federal government does not have authority to control or restrict private land activities under the Act; timber management restrictions would apply only to National Forest System lands. People living within a river corridor would be able to use their property as they had before designation. If a proposed project on private property would have a negative impact on river values, the administering agency will work with the landowner(s) to mitigate the proposal. Should mitigation and/or consultation fail to reduce adverse impacts to an acceptable level, the administering agency could negotiate with the landowner to purchase on a willing seller basis the specific development rights necessary to remove the threat to the river (Interagency Wild and Scenic Rivers Coordinating Council Q & A Compendium, 2006).

Acquisitions

T16. Acquiring private land would be costly and is not the best use of limited agency funds. [3-71].

Response: Section 6 of the Wild and Scenic Rivers Act discusses acquisition procedures and limitations for acquisition of lands and interests in lands by federal mangers on congressionally designated Wild and Scenic Rivers. The Forest Service currently manages more than 50 percent of all 86 eligible segments. Because over 50 percent of lands within a wild and scenic river boundary are in public ownership (federal/state/local government), no condemnation for fee title is allowed. The federal government may acquire, on a willing seller basis land, and interests in lands, for rivers designated via Congress with certain restrictions:

- No more than an average of 100 acres per mile may be acquired in fee.
- State lands may be acquired by donation/exchange only.
- Tribal or land in a political subdivision can be acquired by consent only, so long as it is being protected for purposes of wild and scenic river status.
- (b) Limitations on land condemnation.
- "50 percent rule" If over 50 percent of lands within a wild and scenic river boundary are in public ownership (federal/state/local government), no condemnation for fee title is allowed.
- The 50 percent rule does not apply when used to clear title, or to acquire conservation or use easements reasonably necessary to provide public access or resource protection.

Existing rights, privileges, or contracts may not be revoked without private party consent. There are no plans to purchase privately owned land. Also see response to comment Q18.

T17. The Forest Service should take into account the Duchesne County General Plan policies regarding land exchanges, acquisitions, and sales if any private land is proposed for acquisition within the county. [1-38].

Response: Wild and scenic river designation allows for acquisition, however, there are no plans to

purchase private land in conjunction with the designation process. Therefore, there will be no effect on the County tax base. The federal government does not have authority to control or restrict private land activities under the Wild and Scenic Rivers Act; management restrictions would apply only to public lands. People living within a river corridor would be able to use their property as they had before designation. See comment Q5.

U. Suitability Evaluation Reports _____

This section is divided into the following subsections: Suitability Evaluation Reports are Incomplete and Corrections to Suitability Evaluation Reports.

Suitability Evaluation Reports are Incomplete

U1. The Forest Service should update the Suitability Evaluation Reports based on information received during the scoping process and on the DEIS. [1-16].

Response: The Suitability Evaluation Reports have been updated using information received from scoping comments and comments on the DEIS.

U2. The Forest Service should acknowledge the nature and the quantity of comments received during the scoping process. Because this omission calls into question the integrity of the Suitability Evaluation Reports. [1-12].

Response: Suitability factor 3 "support of Opposition to Designation" has been updated in the FEIS, Appendix A – Suitability Evaluation Reports. The content analysis process is not a vote. In a vote the only thing that matters is the count, whereas in land and resource management, many other factors to be considered are determined by law and national policy. Regardless of the number of comments received or the affiliation of the submitter, content analysis ensures that every concern is identified for consideration by the project team. See response to comment B6 for further information.

U3. The Forest Service should identify suitable river segments in the Suitability Evaluation Reports. [5-78].

Response: The Suitability Evaluation Reports identify the specific circumstances of each segment and provide information to the Forest Supervisors who make the final determination of suitability. Suitability for each river is documented in the Record of Decision.

U4. The Forest Service should revise the Suitability Evaluation Reports for Mamie Creek, Death Hollow, Slick Rock Canyon, Cottonwood Canyon, the Gulch, Steep Creek, East Fork of Boulder Creek, Pine Creek because the summaries of outstandingly remarkable values (ORVs) does not meet Garfield County criteria and fails to comply with Forest Service process. [5-89, 5-91, 5-92, 5-93, 5-94, 5-95, 5-96].

Response: Each National Forest in Utah followed Forest Service process described in Forest Service Handbook. Garfield County's lack of support for designation of these was described in Appendix A – Suitability Evaluation Reports of the DEIS. The lack of support was also noted on in the DEIS, Section 3.10 – Social and Economic Resources. As noted in the DEIS, Garfield County was working on a Resource Management Plan for all lands in the County. The information regarding the inconsistency with the county plan will be updated in the FEIS and Suitability Evaluation Reports. Federal management,

however, is not dictated by county plans.

U5. The Forest Service should coordinate with Garfield County to comply with the Forest Service's own processes. [1-33].

Response: The Forest Service has coordinated with Garfield County. See response to comment B26 regarding coordinating with county plans.

Eligible river segments for the Dixie National Forest were compiled in two separate processes. River segments found eligible on the Escalante Ranger District were determined eligible during the Grand Staircase-Escalante National Monument planning process. This was an interagency process between the Bureau of Land Management, U.S. Forest Service, and National Park Service. Other river segments found eligible on the Dixie National Forest were determined eligible during forest planning. Eligibility determinations are not required to be done with NEPA analysis. However, cooperating agencies, including Garfield County, were consulted frequently throughout the process of determining eligibility. County governments were provided regular briefings, working meetings, review of draft documents, and even field trips to discuss and experience rivers segments under consideration. Upon completion of eligibility and initiation of the Statewide Suitability effort, Garfield County (and other local counties) were informed of forest decisions. Past comments and objections to river segments were discussed. Finally, the Dixie National Forest followed interagency guidelines for determining eligibility of river segments. Under the interagency guidelines and a statewide MOU (Utah) for wild and scenic rivers, the region of comparison for potential ORVs was identified. In most cases this region of comparison approximated the boundaries of the State of Utah. Therefore, the Dixie National Forest considered National Park Service and other public lands across the State of Utah as a region of comparison for eligibility determinations.

The Interagency Whitepaper, "Wild and Scenic River Review in the State of Utah - Process and Criteria for Interagency Use (July 1996)" was considered as described in the DEIS, Section 1.3 – Wild and Scenic Rivers Act, page 1-3.

Corrections to Suitability Evaluation Reports

U6. The Forest Service should correct erroneous information in the EIS concerning Hammond Canyon relating to land ownership. [3-62-a, 5-87].

Response: The respondent is correct that the area of tribal land on the Hammond Canyon segment was calculated incorrectly based on an earlier map of the property. This will be modified in the FEIS. Like private land the Forest Service has no regulatory authority concerning tribal land.

U7. The Forest Service should revise page 338 of Appendix A – Suitability Evaluation Reports to reflect that evidence of human activity is present in Hammond Canyon. [5-86].

Response: The SER will be amended to reflect that in the lower portion of this segment, on tribal land, there are small buildings, old farm machinery, evidence of old diversions, farmed land, and an access road that crosses the channel a number of times, as well as grazing allotment with its associated use. These uses are compatible with the Scenic classification.

U8. The Forest Service should reconsider suitability for Lower Dry Fork Creek.

- Because the Suitability Evaluation Report erroneously places the segment on Bureau of Land Management land
- Because the Suitability Evaluation Report erroneously claims that the segment supports fish

populations

- Because the Suitability Evaluation Report erroneously claims that canoeing and kayaking occur on the segment
- Because the Suitability Evaluation Report erroneously describes the flume as having been used for timber harvesting. [3-32].

Response: The SER for Lower Dry Fork Creek has been modified to show the correct location of the private land and BLM managed property. Above the sinks where flows are perennial, Colorado Cutthroat and Brook trout are present. Below the sinks, fisheries populations are most likely intermittent or transitory. Kayaking and canoeing are likely limited uses and will be removed from the SER. The presence of fish or Kayaking and canoeing is not relevant to the ORVs of the segment. In reference to the flume, the SER cites the eligibility report, which states "Historic Value – There are old irrigation canals and remnants of a flume used in early timber harvesting activities. Historic gold mining activities and sheep use are evident throughout the segment. Note: the Historic value does not extend beyond the National Forest boundary on to land administered by the BLM. The role of the Flume in timber harvest activities as well as irrigation has been confirmed by the Forest archaeologist.

U9. The Forest Service should correct its description of Anderson Creek. [5-58].

Response: Anderson Creek is not an eligible section and therefore is not analyzed in this study.

U10. The Forest Service should correct factual inaccuracies in the Suitability Evaluation Report regarding Moody Wash. [5-83].

Response: Although values may be similar to other tributaries in the sub-basin, the Moody Wash segment is exemplary in that it "is still a fully functioning semi-arid desert stream system" (Appendix A – Suitability Evaluation Reports, page 207).

U11. The Forest Service should correct the Suitability Evaluation Report for Ashley Gorge Creek to reflect that the creek is not used for canoeing or kayaking. [5-84].

Response: Kayaking and canoeing is very unlikely for this stretch of river. The reference will be removed from the Suitability Evaluation Report.

U12. The Forest Service should not designate Cottonwood Canyon, The Gulch, or Steep Creek because designation is inconsistent with the Garfield County General Management Plan. [3-50a, 3-51a, 3-52a].

Response: Garfield County's lack of support for designation was described on the following pages in Appendix A – Suitability Evaluation Reports of the DEIS: Cottonwood Canyon (page A-228), The Gulch (page A-236), and Steep Creek (page A-244). The lack of support for The Gulch and Steep Creek was also noted on in the DEIS, Section 3.10 – Social and Economic Resources on page 3-145. As noted in the DEIS, Garfield County was working on a Resource Management Plan for all lands in the County. The information regarding the inconsistency with the county plan will be updated in the FEIS and Suitability Evaluation Reports.

U13. The Forest Service should not designate the Little Provo Deer Creek segment because designation is inconsistent with the Wasatch County General Plan. [3-79].

Response: The inconsistency with the Wasatch County General Plan and designation of Little Provo Deer Creek was described on page A-378 in Appendix A – Suitability Evaluation Reports of the DEIS.

The inconsistency was also noted on in the DEIS, Section 3.10 – Social and Economic Resources on page 3-147.

U14. The Forest Service should not designate Upper Dark Canyon because designation is inconsistent with the San Juan County Master Plan. [3-55a].

Response: The inconsistency with the San Juan County Master Plan and designation of Upper Dark Canyon was described on page A-354 in Appendix A – Suitability Evaluation Reports of the DEIS. The inconsistency was also noted on in the DEIS, Section 3.10 – Social and Economic Resources on page 3-145.

V. Out of Scope _____

This section contains responses to comments that are outside the scope of analysis and the decision to be made.

Out of Scope

V1. The Forest Service should not move forward with the proposed action because the Constitution does not allow the federal government to own or control land. [2-34a].

Response: This comment is outside the scope of this analysis and decision to be made.

V2. The Forest Service should open more areas for off-highway vehicles. [6-10].

Response: This comment is outside the scope of this analysis and decision to be made.

V3. Concerns: The Forest Service should demonstrate that areas proposed for designation as Areas of Critical Environmental Concern contain unique or substantially significant historic, cultural, or scenic values; fish or wildlife resources; or natural processes. The Forest Service should justify designation of an area as an Area of Critical Environmental Concern rather than multiple-use management. The Forest Service should demonstrate that proposed designation as an Area of Critical Environmental Concern is not a substitute for Wilderness suitability recommendation. The Forest Service should analyze and disclose the effects of designation as an Area of Critical Environmental Concern on regional values, resources, processes, and hazards. [6-19, 6-20, 6-21, 6-22].

Response: These comments are outside the scope of this analysis and decision to be made. The Forest Service is not proposing to designate any Areas of Critical Environmental Concern.

V4. The Forest Service should close the road segment between Herd Hollow and the Danish Dugway. [6-11].

Response: These comments are outside the scope of this analysis and decision to be made.

6.2 Copies of Government Agency Letters

COUNTY MANAGER Michael K. Davis



COUN UIDS Ne. Construction Kipp Bangerter Kendall Crittenden Val Draper Steve Farrell Michael L. Kohler Jay Price

December 5, 2007

Utah NF Wild and Scenic River DEIS P.O. Box 162969 Sacramento, CA 95816-2969

To Whom It May Concern,

Wasatch County Public Lands Committee has reviewed the Pre-Draft for Cooperator Review Information of Wild and Scenic River Suitability Study for National Forests in Utah and would like to make comment to your draft environmental impact statement (DEIS). Wasatch County further requests that the U.S. Department of Agriculture, Forest Service **coordinate** all plans, studies and management activities regarding the recommendation of river segments in the Wild and Scenic River System in accordance with 42 U.S.C. 4331 (a) & (b).

Of the two stream segments found to be free flowing on the Uinta National Forest, the segment of most concern to Wasatch County is the one identified as Little Provo Deer Creek (2.6 miles) and classified as recreational. This segment has been evaluated in the Wasatch County General Plan as follows:

Special Designations

Special designations include: wilderness designations, **wild and scenic rivers**, Areas of Critical Environmental Concern (ACEC), critical habitat, primitive, semi-primitive and non-motorized travel areas, and other designations that may result in non-use, restricted use, or environmental impacts on public and private lands. Special designations dictate practices that restrict access or use of the land that impact other resources or their use. Such designations may result in resource waste, serious impacts to other important resources and actions, and are inconsistent with the principles of multiple use and sustained yield.

It is the position of Wasatch County that:

- a. The objectives of special designations can be met by well-planned and managed development and use of natural resources.
- b. Special designations shall not be proposed until the need has been determined and substantiated by verifiable scientific data available to the public. Furthermore, it must be demonstrated that protection cannot be provided by any other means and that the area in question is truly unique or essential compared to other area lands. The Uinta National Forest final inventory of rivers considered for inclusion into the National Wild and Scenic Rivers System identifies Little Provo Deer Creek as potentially eligible. The segment of river identified has no outstanding or

ASSESSOR	ATTORNEY	CLERK/AUDITOR	RECORDER	SHERIFF	SURVEYOR	TREASURER	JUSTICE COURT JUDGE
Glen C. Burgener	Thomas L. Low	Brent R. Titcomb	Elizabeth M. Palmier	Ken Van Wagoner	James Kaiserman	Karolyn Wall-Kelly	O. Lane McCotter

remarkable value other than Cascade Springs itself. Wasatch County opposes inclusion of this segment for consideration in the Wild and Scenic Rivers System.

- c. Special designations can be detrimental to the County's economy, life style, culture, and heritage. Therefore, special designations must be made in accordance with the spirit and direction of the laws and regulations that created them.
- d. Wasatch County support for the addition of a river segment to the Wild and Scenic Rivers System shall be withheld until:
 - (i) It is clearly demonstrated that water is present and flowing at all times;
 - (ii) It is clearly demonstrated that the required water-related value is considered outstandingly remarkable within a region of comparison consisting of one of the three physiographic provinces in the state. The rationale and justification for the conclusions shall be disclosed;
 - (iii) The effects of the addition on the local and state economies, private property rights, agricultural and industrial operations and interests, tourism, water rights, water quality, water resource planning, and access to and across river corridors in both upstream and downstream directions from the proposed river segment have been evaluated in detail by the relevant federal agency;
 - (iv) It is clearly demonstrated that the provisions and terms of the process for review of potential additions have been applied in a consistent manner by all federal agencies;
 - (v) The rationale and justification for the proposed addition, including a comparison with protections offered by other management tools, is clearly analyzed within the multiple-use mandate, and the results disclosed. All valid existing rights, including grazing leases and permits shall not be affected.
- e. Wasatch County support for the designation of an Area of Critical Environmental Concern shall be withheld until:
 - (i) It is clearly demonstrated that the proposed area contains historic, cultural or scenic values, fish or wildlife resources, or natural processes, which are unique or substantially significant;
 - (ii) The regional values, resources, processes, or hazards have been analyzed by the federal agency for impacts resulting from potential actions which are consistent with the multiple-use, sustained-yield principles, and that this analysis describes the rationale for any special management attention required to protect, or prevent irreparable damage to the values, resources, processes, or hazards;

- (iv) It is clearly demonstrated that the proposed designation is not a substitute for a wilderness suitability recommendation.
- (v) The conclusions of all studies are submitted to the county for review, and the results, in support of or in opposition to, are included in all planning documents.
- (vi) Any impacts on private property rights are evaluated and mitigated.

short and long-term horizons;

Assessment for Outstanding and Remarkable Values of the Little Provo Deer Creek segment indicates a preliminary evaluation which might posses outstanding value for geological/hydrological and for ecological classification. This segment is recommended as recreational, but the final inventory shows no outstanding or remarkable values for scenic, recreation, or white water which could lend support for recreational classification. While Cascade Springs is by its self a unique feature of this segment, the major portion is nothing more than a typical Wasatch Mountain creek. In fact, the entire segment below Cascade Springs has a constructed road that fjords the stream several times. This road is used by the public for recreation, camping, sightseeing, fishing and hunting and has been in place for many decades.

The upper reaches of this stream are located on the Wasatch Mountain State Park which has a diversion pipeline to irrigate their new golf course. This diversion could take 1.93 acre feet of water from the stream which would significantly reduce the flow in Little Provo Deer Creek and thus effect its classification for Wild and Scenic River inclusion. Should this diversion be fully enforced, the upper reaches of Little Provo Deer Creek would be completely lost. The "Free-Flowing" aspect of Little Provo Deer Creek is not free of major diversions and will significantly impair the natural flow of the creek. We realize that size of a river is not a criterion for eligibility, but are also concerned that past and current diversions along with existing and past developments would be lost or diminished should the segment be designated for Wild and Scenic River.

Local government support for designation of the Little Provo Deer Creek river segment to be included in the suitability study has been and continues to be negative. Mountain Land Association of Governments has gone on record in their opposition to this proposal for many of the same reasons Wasatch County has brought forward.

Cascade Springs was intensively developed in the 1980's to include boardwalks, bridges, paved paths, and interpretive signing which strongly detracts from the natural setting of the spring. The stream below Cascade Springs supports non-native brown trout and rainbow trout that are stocked by Utah Division of Wildlife Resources. Unhealed cut banks and stream crossings along the existing road is eroding and this impairment can be found in several places along the stream segment. The resulting sediment adversely affects the quality of water in the stream. In general, the corridor of this segment of stream is laced with numerous side roads and the stream above this segment is also heavily impacted by road incursions. The

number of fjords, culverts, road fills and footbridges significantly impairs the natural free flow of this stream segment.

As a result of Wasatch County's objective review of Little Provo Deer Creek for inclusion in the Wild and Scenic River System, we find that this segment does not meet criteria for potential classification as described on page V-43 of Uinta National Forest Inventory for Wild and Scenic Rivers Eligibility. We further find that the Little Provo Deer Creek segment does not meet Wasatch County Public Land Ordinance. Wasatch County recommends that Little Provo Deer Creek be removed from further consideration as potential classification for Wild and Scenic River designation.

Steve Farrell

Chairman Wasatch County Council

CC Val Payne

COUNTY MANAGER Michael K. Davis



COU UTD4. Ni Kipp Bangerter Kendall Crittenden Val Draper Steve Farrell Michael L. Kohler Jay Price

December 17, 2007

Utah NF Wild and Scenic Rivers DEIS P.O. Box 162969 Sacramento, CA 95816-2969

To Whom it May Concern:

Wasatch County Public Lands Committee has reviewed the Draft Environmental Impact Statement (DEIS) for Wild and Scenic River Suitability Study for National Forests in Utah and would like to make comment to your DEIS. Wasatch County further requests that the U.S. Department of Agriculture, Forest Service **coordinate** all plans, studies and management activities regarding the recommendation of river segments in the Wild and Scenic River System in accordance with 42 U.S.C. 4331 (a) & (b).

Wasatch County was not invited to coordinate with your inventory of National Forest Wild and Scenic Rivers as outlined in the Federal Land Policy Management Act (FLPMA) Section 1712 of Title 43. Congress has defined "Coordination" to mean the following:

43 U.S.C. 1712 Land Use Plans

Federal Land Policy and Management Act (FLPMA)

(c) Criteria for development and revision

In the development and revision of land use plans, the Secretary shall -

(9) to the extent consistent with the laws governing the administration of the public lands, coordinate the land use inventory, planning, and management activities of or for such lands with the land use planning and management programs of other Federal departments and agencies and of the States and local governments within which the lands are located, including, but not limited to, the statewide outdoor recreation plans developed under the Act of September 3, 1964 (78 Stat. 897), as amended [16 U.S.C. 4601-4 et seq.], and of or for Indian tribes by, among other things, considering the policies of approved State and tribal land resource management programs. In implementing this directive, the Secretary shall, to the extent he finds practical, keep apprised of State, local, and tribal land use plans; assure that consideration is given to those State, local, and tribal plans that are germane in the development of land use plans for public lands; assist in resolving, to the extent practical, inconsistencies between Federal and non-Federal Government plans, and shall provide for meaningful public involvement of State and local government officials, both elected and appointed, in the development of land use programs,

ASSESSOR ATTORNEY CLERK/AUDITOR RECORDER SHERIFF SURVEYOR TREASURER JUSTICE COURT JUDGE Glen C. Burgener Thomas L. Low Brent R. Titcomb Elizabeth M. Palmier Ken Van Wagoner James Kaiserman Karolyn Wall-Kelly O. Lane McCotter land use regulations, and land use decisions for public lands, including early public notice of proposed decisions which may have a significant impact on non-Federal lands. Such officials in each State are authorized to furnish advice to the Secretary with respect to the development and revision of land use plans, land use guidelines, land use rules, and land use regulations for the public lands within such State and with respect to such other land use matters as may be referred to them by him. Land use plans of the Secretary under this section shall be consistent with State and local plans to the maximum extent he finds consistent with Federal law and the purposes of this Act.

Wasatch County has used FSH 1909.12 Section 82.4 "Determination of Suitability" to help determine our recommendation for inclusion of the Provo River Little Deer Creek segment into the Wild and Scenic River System. The following NEPA regulation allows Wasatch County the opportunity to participate in this inventory and to develop local plans dealing with Wild and Scenic Rivers within the county.

42 U.S.C 4331 National Environmental Policy Act (NEPA)

Sec. 4331. Congressional declaration of national environmental policy

- (a) The Congress, recognizing the profound impact of man's activity on the interrelations of all components of the natural environment, particularly the profound influences of population growth, high-density urbanization, industrial expansion, resource exploitation, and new and expanding technological advances and recognizing further the critical importance of restoring and maintaining environmental quality to the overall welfare and development of man, declares that it is the continuing policy of the Federal Government, in cooperation with State and local governments, and other concerned public and private organizations, to use all practicable means and measures, including financial and technical assistance, in a manner calculated to foster and promote the general welfare, to create and maintain conditions under which man and nature can exist in productive harmony, and fulfill the social, economic, and other requirements of present and future generations of Americans.
- (b) In order to carry out the policy set forth in this chapter, it is the continuing responsibility of the Federal Government to use all practicable means, consistent with other essential considerations of national policy, to improve and coordinate Federal plans, functions, programs, and resources to the end that the Nation may—

Wasatch County has found that there are no outstanding remarkable values (ORVs) that need protection through the National Wild and Scenic Rivers System on the Provo River Little Deer Creek. We find that the most important use is for downstream irrigation and culinary use and find that use to far outweigh the need for preservation as a Wild or Scenic River.

Provo River Little Deer Creek is not free flowing as Wasatch State Park is currently diverting 1.93 acre feet through their pipeline to irrigate their new golf course. This diversion of water from the stream would significantly reduce the flow in Little Deer Creek and thus effect its classification for Wild and Scenic

River inclusion. Should this diversion be fully enforced, the upper reaches of Little Deer Creek would be completely lost. The "Free-Flowing" aspect of Little Deer Creek is not free of major diversions and will significantly impair the natural flow of the creek.

Designation of this stream as wild and scenic is not the best method to protect the stream corridor. Alternative methods would be to continue management for multiple use benefits that are compatible with the natural qualities surrounding Cascade Springs and Little Deer Creek.

Cascade Springs was intensively developed in the 1980's to include boardwalks, bridges, paved paths, restrooms, parking lots, and interpretive signing which strongly detracts from the natural setting of the spring. The stream below Cascade Springs supports non-native brown trout and rainbow trout that are stocked by Utah Division of Wildlife Resources. Unhealed cut banks and stream crossings along the existing road is eroding and this impairment can be found in several places along the stream segment. The resulting sediment adversely affects the quality of water in the stream. In general, the corridor of this segment of stream is laced with numerous side roads and the stream above this segment is also heavily impacted by road incursions. The number of fjords, culverts, road fills and footbridges significantly impairs the natural free flow of this stream segment.

Wasatch County finds there are no demonstrated commitments to protect this segment from the county, Mountain Land Association of Governments or from water users should it be nominated for inclusion into the Wild and Scenic Rivers System.

Wasatch is opposed to any local cost sharing to administer this designation of the Provo River Little Deer Creek as Wild and Scenic River classification.

Wasatch County has no local zoning or land use controls to prevent incompatible development nor do they intend to create any such controls for Wild and Scenic River preservation.

Wasatch County does not have resources available to manage or protect this stream if it is considered for Wild and Scenic eligibility.

Wasatch County has determined through their General Plan that this segment of stream is not appropriate for inclusion in the National Wild and Scenic Rivers System.

ORDINANCE NO. 05-16

AN ORDINANCE AMENDING THE GENERAL PLAN TO INCLUDE PUBLIC LAND USE POLICIES WITHIN WASATCH COUNTY GENERAL PLAN

Special Designations

Special designations include wilderness designations, wild and scenic rivers, Areas of Critical Environmental Concern (ACEC), critical habitat, primitive, semi-primitive and non-motorized travel

areas, and other designations that may result in non-use, restricted use, or environmental impacts on public and private lands. Special designations dictate practices that restrict access or use of the land that impact other resources or their use. Such designations may result in resource waste, serious impacts to other important resources and actions, and are inconsistent with the principles of multiple use and sustained yield.

It is the position of Wasatch County that:

- a. The objectives of special designations can be met by well-planned and managed development and use of natural resources.
- b. Special designations shall not be proposed until the need has been determined and substantiated by verifiable scientific data available to the public. Furthermore, it must be demonstrated that protection cannot be provided by any other means and that the area in question is truly unique or essential compared to other area lands. The Uinta National Forest final inventory of rivers considered for inclusion into the National Wild and Scenic Rivers System identifies Little Provo Deer Creek as potentially eligible. The segment of river identified has no outstanding or remarkable value other than Cascade Springs itself. Wasatch County opposes inclusion of this segment for consideration in the Wild and Scenic Rivers System.
- c. Special designations can be detrimental to the County's economy, life style, culture, and heritage. Therefore, special designations must be made in accordance with the spirit and direction of the laws and regulations that created them.
- d. Wasatch County support for the addition of a river segment to the Wild and Scenic Rivers System shall be withheld until:
 - (i) It is clearly demonstrated that water is present and flowing at all times;
 - (ii) It is clearly demonstrated that the required water-related value is considered outstandingly remarkable within a region of comparison consisting of one of the three physiographic provinces in the state. The rationale and justification for the conclusions shall be disclosed;
 - (iii) The effects of the addition on the local and state economies, private property rights, agricultural and industrial operations and interests, tourism, water rights, water quality, water resource planning, and access to and across river corridors in both upstream and downstream directions from the proposed river segment have been evaluated in detail by the relevant federal agency;
 - (iv) It is clearly demonstrated that the provisions and terms of the process for review of potential additions have been applied in a consistent manner by all federal agencies;
 - (v) The rationale and justification for the proposed addition, including a comparison with protections offered by other management tools, is clearly analyzed within

the multiple-use mandate, and the results disclosed. All valid existing rights, including grazing leases and permits shall not be affected.

- e. Wasatch County support for the designation of an Area of Critical Environmental Concern shall be withheld until:
 - (i) It is clearly demonstrated that the proposed area contains historic, cultural or scenic values, fish or wildlife resources, or natural processes, which are unique or substantially significant;
 - (ii) The regional values, resources, processes, or hazards have been analyzed by the federal agency for impacts resulting from potential actions which are consistent with the multiple-use, sustained-yield principles, and that this analysis describes the rationale for any special management attention required to protect, or prevent irreparable damage to the values, resources, processes, or hazards;
 - (iii) The difference between special management attention required for an ACEC and normal multiple-use management has been identified and justified, and that any determination of irreparable damage has been analyzed and justified for short and long-term horizons;
 - (iv) It is clearly demonstrated that the proposed designation is not a substitute for a wilderness suitability recommendation.
 - (v) The conclusions of all studies are submitted to the county for review, and the results, in support of or in opposition to, are included in all planning documents.
 - (vi) Any impacts on private property rights are evaluated and mitigated.

Wasatch County finds that the designation of Provo River Little Deer Creek segment to be **inconsistent** with the Wasatch County General Plan and is counter to input from the Mountain Lands Association of Governments and Wasatch County. Wasatch County requests that the Utah Wild and Scenic Rivers Team coordinate all plans, studies and management activities proposed in this DEIS in accordance with 42 U.S.C. 4331 (a) & (b) and that all future actions be conducted in accordance with the Wasatch County General Plan.

Wasatch County finds that the Provo River Little Deer Creek would add nothing to the Wild and Scenic Rivers System as there are no outstanding or remarkable values associated with this segment of a typical Wasatch Mountain Stream.

Wasatch County finds there are no future or potential water resource development associated with this stream that would encourage protection through the National Wild and Scenic Rivers Act.

As a result of Wasatch County's objective review of Little Deer Creek for inclusion in the Wild and Scenic River System, we find that this segment does not meet criteria for potential classification as described on page V-43 of Uinta National Forest Inventory for Wild and Scenic Rivers Eligibility. We further find that the Little Deer Creek segment does not meet Wasatch County Public Land Ordinance. Wasatch County recommends that Little Deer Creek be removed from further consideration as potential classification.

Wasatch County requests that this evaluation be carried forward throughout the remainder of this planning process.

Hun Faral

Steve Farrell Chairman Wasatch County Council

CC Julie King



Road Closure Sign is misleading: Dispersed recreation including fishing, hiking, camping, ATV and 4x4 traffic is available. There is an outlet for ATV and 4x4 traffic near Deer Creek Reservoir Dam on Highway 40.



Vegetative diversity has been compromised by recent Cascade Springs escaped fire. Invader species including cheat grass, <u>Bromus tectorum</u>, can be found throughout the vegetative community.



Pole fence to control dispersed camping adjacent to proposed wild and scenic river segment. Dispersed camping is available and encouraged along the entire length of the river.



Designated Camping area adjacent to stream. Signs indicate appropriateness of this activity and encouraged by the Uinta National Forest.

UD4



User developed dispersed recreation site next to stream.



ATV crossing of stream closed by Uinta National Forest. Dispersed camping site on left of photo.

UTD4



User developed dispersed camping location. Trash is confined to fire pit and the campsite is clean.



Fishing Access to Stream. Shoreline along the entire length is well developed and accessible by vehicles.

UTD 4



Vehicle Access to Stream from Little Deer Creek Road. Dispersed recreation access to Little Deer Creek is typical of other Wasatch Mountain streams.



Fisherman access immediately adjacent and parallel to Little Deer Creek.



Typical vehicle fjord across Little Deer Creek.



Wide fjord of Little Deer Creek.

UTD21.

From: Posted At: Conversation: Posted To:

Tuesday, December 18, 2007 1:29 PM Web Comments utahnfwsdeis@fscomments.org

Subject:

Fw: Web Comments

^^^^

^^^^^

---- Forwarded by

on 12/18/2007 02:28 PM -----

<j.james.palmer@g mail.com>

12/16/2007 12:26 PM r4 utah rivers@fs.fed.us cc

Subject

Please respond to <u>j.james.palmer@gm</u> ail.com Web Comments

Below is the result of your feedback form. It was submitted on: Sunday, December 16th, 2007 at 2:26pm.

From:	Jim Palmer <j.james.palmer@gmail.com></j.james.palmer@gmail.com>				
recipient:	r4_utah_rivers@fs.fed.us				
subject:	Web Comments				
address1:	2633 East 6200 South				
address2:					
city:	Holladay				
State:	UT				
zip: 84121					
Comments:	I support designating the Green River as a wild and				
scenic river. This section of the river is one of the premier fly fishing waters in the State					
and should be preserved.					

UTD30. SanpeteWater **Conservancy District**

90 West Union Street Manti, Utah 84642 435/835-5671 435/835-5678 fax

January 8, 2008

Utah NF Wild and Scenic River DEIS P.O. Box 162969 Sacramento, CA 95816-2969

RECEIVED JAN 15 2008

Re: Comment to Designation of Fish Creek and its tributary Goosberry Creek, Manti LaSal National Forest, as a wild and scenic river

To Whom it May Concern:

The Sanpete Water Conservancy District submits this comment to the Draft Environmental Impact Statement prepared by the United States Forest Service as part of its statewide inventory of waterways potentially suitable for designation as a National Wild and Scenic River (NWSR). The District requests that the Forest not make any finding that Fish Creek is suitable for designation as a National Wild and Scenic River.

In 1989 the Forest Service subordinated all of its water rights in Gooseberry Creek, a tributary to Fish Creek,¹ to the Sanpete Water Conservancy District for the express purpose of allowing the District to construct the Gooseberry Narrows Reservoir. The subordination agreement was negotiated for the Forest Service by the Department of Justice. The need for the agreement arose out of protracted litigation between the Forest and the District over the Forest's claims to a federal reserved water right in the creek.

As a result of the agreement, the District is free to develop the Narrows project despite any titular claims to any portion of the waters of Gooseberry Creek by the Forest Service. This is important to NWSR designation, since title to water is required for such a designation (much like federal title to land is required to create a national park).

The Forest Service was reminded of the agreement in comments made incident to the Manti National Forest's finding that Gooseberry Creek, as a part of Fish Creek, was eligible for designation as a wild and scenic river. The District vigorously protested this designation, citing the 1989 agreement. Shortly thereafter, the Forest recognized the merit of the District' protest and dropped any course of

¹ As a tributary to Fish Creek, Gooseberry Creek would be included in any decision to designate Fish Creek a NWSR.

UTD30

Utah NF Wild and Scenic River DEIS January 8, 2008 Page 2

action that would have put interim management requirements or other additional regulatory requirements on the District's use of Gooseberry water. (The Forest Service had considered such additional requirements in light of its prior finding of eligibility.)

The District now respectfully requests that the Forest Service, in the decision before it, continue to recognize the legality and applicability of the 1989 agreement. Gooseberry Creek, and by extension Fish Creek,² should not be deemed suitable for NWSR designation because of the District's senior title in Gooseberry water.

Very truly yours, Phillip E. Lowry General Counsel

PEL/mc

² There is no practicable way to manage Fish Creek as a NWSR while the District's rights remain senior. The variable and altered flows that from time to time might exist in the upper reaches of Gooseberry Creek as a result of the project would be inconsistent with the practical management of Fish Creek as a NWSR, no matter how on a theoretical level management guidelines could be crafted to accommodate both uses of the water.

January 3, 2007

Utah NF Wild and Scenic River DEIS P.O. Box 162969 Sacramento, CA 95816-2969

Dear USFS WSR Team:

The Board of the North Fork Special Service District (NFSSD) is a governing body of the North Fork canyon under the direction of Utah County. We are located in the North Fork Canyon of the Provo River near Sundance ski resort. The NFSSD operates a culinary water system that supplies drinking water to more than 1000 people each day. A 1.3 mile section of the North Fork of the Provo River is up for designation as a Wild and Scenic River (WSR). If this 1.3 mile section were designated, it could severely impact the operation of our water system. We have some concerns that we feel need to be addressed.

We are concerned that this designation will influence both our and the Forest Service ability to maintain and repair the collection and distribution systems of the Timpanogos Spring. The District has an agreement with the Uinta National Forest to utilize excess flows from the Timpanogos Spring. The water is critical to the operation of our water system. We use the overflow water to help feed a portion of the canyon with water for homes, beautification of the area, and for fire protection. Loss of this water to a malfunction of the spring capturing system that could not be repaired because of this designation could be detrimental and in some cases unsafe to those that live in the community and those that visit the area. With the spring being in a designated Wilderness area, it is difficult to maintain the spring and its workings, even more so if it is designated as a WSR. Losing the surplus water from the Forest Service spring could cause undue stress on our existing Aspen Grove spring that could damage the spring and the stream system at Aspen Grove. This would cost a great deal in terms of the beauty of the stream system for the canyon and for Aspen Grove Family Camp and Conference Center, an issue that would not be in harmony with what the WSR is trying to accomplish. For several years the Uinta National Forest has tried to obtain permission to replace the water tank serving the Timpanogos Campground. They have not yet been able to receive the required permission due to the existing tank being inside a Wilderness boundary.

With the North Fork stream being reviewed to be a WSR and also being a designated Wilderness area, we feel that we are increasing the protection for the area unnecessarily. Does the Wilderness area designation not protect the area enough that we also need to have a WSR designation as well? Is the Wilderness area designation that has worked well for a number of years not enough? We suggest that the Wilderness area designation has done a remarkable job of protecting the stream as well as the surrounding area in the past. A WSR designation is not needed to protect this area.

We have discovered that Utah County "question(s) the manageability of this segment (due to its short length) and do not support its designation." Also, if "it is unlikely either the County or State would participate in the shared preservation and administration of the river," than why are we trying to designate this small 1.3 mile section of stream as a WSR, especially if it is already protected by a Wilderness area designation?

The North Fork Special Service District whole heartedly supports the WSR concept. We believe that most of the remaining river sections should be protected. We do not believe that removing the North Fork stream from designation as a Wild and Scenic River would harm the stream or surrounding area. The North Fork Special Service District is not in favor of Wild and Scenic River Act for the North Fork of the Provo River. We would like to see it removed from eligibility in its entirety.

January 22, 2008

Sincerely,

Chairman Stephen Minton

Board Members

Lee Brennan

Norman Clyde

James Dodds

Gary Liddiard

Stewart Olsen

Bert Thomas

RR3 BOX E-10 SUNDANCE • PROVO, UT • 84604 PHONE: (801)225-9554 • FAX: (801)226-4043



OF WYOMING

RECEIVED FEB 0 4 2008

Water Development Commission

6920 YELLOWTAIL ROAD

TELEPHONE: (307) 777-7626 FAX: (307) 777-6819 CHEYENNE, WY 82002

Michael K. Purcell Director

January 29, 2008

United States Department of Agricultural, Forest Service Utah NF Wild and Scenic River DEIS P. O. Box 162969 Sacramento, CA 95816-2969

Subject: Utah NF Wild and Scenic River DEIS

The Water Development Office (WWDO) appreciates the opportunity to review and comment on the subject Draft Environmental Impact Statement (DEIS). The WWDO has reviewed the United States Department of Agricultural Forest Service's DEIS evaluating certain stream and river segments identified in Alternative 3 as eligible for inclusion in the National Wild and Scenic River System.

After reviewing the proposed DEIS stream segments entering or near the Wyoming border, we have found only one stream segment which may affect a future reservoir project in Wyoming. The DEIS stream segment in question is on the Blacks Fork located in Utah just above Meeks Cabin Reservoir located in Unita County, Wyoming. The Meeks Cabin Reservoir has been identified as a possible future enlargement project. The upstream portion of the enlarged reservoir as proposed may encroach onto the segment of Blacks Fork identified in the DEIS. The reservoir currently supplies water for agricultural in an area of the State currently affected by drought. The proposed segment of Blacks Fork identified in the DEIS may preclude any possibility for a reservoir enlargement at this site. We believe the potential for this reservoir to be enlarged needs to remain open for the benefit of Wyoming agriculture and possibly future municipal water supplies in this area of the State.

If you have any questions regarding our comments, please contact Mr. Phil Ogle of my staff at 307 777 5803.

Sincerely,

Mike Besson, Supervisor Dams and Reservoir Section Wyoming Water Development Office

A. Lee Arrington Bill Bensel Dan S. Budd Mitchel Cottenoir Floyd Field Dick Geving George Jost Anne MacKinnon Jim Wilson Robert Yemington

IITD66.

DAVE FREUDENTHAL

GOVERNOR

RECEIVED FEB 0 6 2008

UTD69.



UNITED STATES ENVIRONMENTAL PROTECTION AGENCY REGION 8

1595 Wynkoop Street DENVER, CO 80202-1129 Phone 800-227-8917 http://www.epa.gov/region08

JAN 2 2 2008

Ref: Ref: EPR-N

Catherine Kahlow United States Forest Service WSR Team Lead Post Office Box 68 Kamas, Utah 84036

> Re: Wild and Scenic River Suitability Study for National Forest Systems Lands in Utah Draft Environmental Impact Statement (DEIS)

Dear Ms. Kahlow:

The Environmental Protection Agency (EPA) Region 8 has reviewed the Draft Environmental Impact Statement (DEIS) for the Wild and Scenic River Suitability Study for National Forest Systems Lands in Utah. In accordance with our responsibilities under the National Environmental Policy Act (NEPA), 42 U.S.C. 4371 *et seq.* and the Clean Air Act §309, 42 U.S.C. 7609, EPA offers the following comments for your consideration.

With this DEIS, the US Forest Service (USFS) proposes to assess whether or not eligible river segments should be recommended to Congress for inclusions in the National Wild and Scenic River Systems (NWSRS). As stated in the DEIS, the motivation for the USFS to complete this action is the desire of the State of Utah and a number of counties to complete the suitability step of the wild and scenic river analysis. Approximately 840 river miles in Utah are now protected under these interim measures. Once this Record of Decision (ROD) is issued, the preliminary recommendation for wild and scenic designation will be forwarded to the Chief of the Forest Service, Secretary of Agriculture and President of the United States for possible modifications. A final recommendation would be then made to Congress for final decisions on designation of rivers as part of the National Wild and Scenic River System. Those river segments not selected for wild and scenic protection by Congress would no longer be protected under the existing interim measures. The rivers under study are located on the Ashley, Dixie, Fishlake, Manti-La Sal, Uinta, and Wasatch-Cache National Forest within the State of Utah.

In EPA's review of the DEIS we would like to commend the USFS in the preparation of a well thought-out and organized NEPA document. It was easy to understand how the USFS developed its range of alternatives that would be evaluated in detail in the DEIS and why other

alternatives proposed were eliminated from further study. The evaluation of each river segment was clearly laid out and easy to understand. We do have some comments on what we would like to see in the FEIS that would help make the document more informative. The following are areas that we believe could be expanded:

Alternative Impact Anaylysis:

The DEIS has evaluated in detail six alternatives. In our review of the DEIS document, EPA had some difficulty in determining which alternative could be the environmentally preferred alternative. It appears in the DEIS that between the action alternatives 3, 4, 5 and 6; alternatives 5 would be the most protective of the river ecosystems since it would place the largest amount of river miles under the NWSRS. However, under alternative 5, 310 river miles would not be placed under the NWSRS and would loss their interim protection and management under FSH 1909.12, Chapter 80 – Wild and Scenic River Evaluation. In looking at the Alternative 1 the DEIS's No Action alternative, suitability would be deferred on all 840 mile that have been determined to be suitable for designation in the NWSRS. This would mean that all 840 miles designated as eligible for NWSRS would still have interim protection. EPA would like to see the FEIS evaluate which alternative; alternative 1 or alternative 5 would be the environmental preferred alternative and include this evaluation in the FEIS.

In addition, it is unclear in the DEIS what would be the environmental consequences in removing river segments from interim protection. The FEIS should include some form of evaluation for each alternative on what would be the environmental impacts in removing interim protection from river segment proposed in that alternative.

EPA's Rating

EPA has a responsibility to provide an independent review and evaluation of the potential environmental impacts associated with this DEIS. Based on the procedures EPA uses to evaluate the adequacy of the information and potential impacts of the Preferred Alternative, EPA is rating the DEIS as Environmental Concerns- Inadequate Information, "EC-1." "EC" signifies that EPA's review of this Draft EIS has identified environmental impacts that should be avoided in order to fully protect the environment. A "1" rating signifies that the DEIS adequately sets forth the environmental impacts of the preferred alternative and those of the alternatives reasonably available to the project; no further analysis or data collection is necessary, but the reviewer may suggest the addition of clarifying language or information We appreciate the opportunity to comment on the DEIS. If you have any questions or would like to discuss our comments, please contact Dick Clark of my staff at (303) 312-6748 or by email at <u>clark.richard@epa.gov</u>.

Sincerely,

Larry Svoboda Director, NEPA Program Office of Ecosystems Protection and Remediation

enclosure

U.S. Environmental Protection Agency Rating System for Draft Environmental Impact Statements

Definitions and Follow-Up Action*

Environmental Impact of the Action

LO - - Lack of Objections: The Environmental Protection Agency (EPA) review has not identified any potential environmental impacts requiring substantive changes to the proposal. The review may have disclosed opportunities for application of mitigation measures that could be accomplished with no more than minor changes to the proposal.

EC - - Environmental Concerns: The EPA review has identified environmental impacts that should be avoided in order to fully protect the environment. Corrective measures may require changes to the preferred alternative or application of mitigation measures that can reduce these impacts.

EO - - Environmental Objections: The EPA review has identified significant environmental impacts that should be avoided in order to provide adequate protection for the environment. Corrective measures may require substantial changes to the preferred alternative or consideration of some other project alternative (including the no-action alternative or a new alternative). EPA intends to work with the lead agency to reduce these impacts.

EU - - Environmentally Unsatisfactory: The EPA review has identified adverse environmental impacts that are of sufficient magnitude that they are unsatisfactory from the standpoint of public health or welfare or environmental quality. EPA intends to work with the lead agency to reduce these impacts. If the potential unsatisfactory impacts are not corrected at the final EIS stage, this proposal will be recommended for referral to the Council on Environmental Quality (CEQ).

Adequacy of the Impact Statement

Category 1 - Adequate: EPA believes the draft EIS adequately sets forth the environmental impact(s) of the preferred alternative and those of the alternatives reasonably available to the project or action. No further analysis of data collection is necessary, but the reviewer may suggest the addition of clarifying language or information.

Category 2 - - Insufficient Information: The draft EIS does not contain sufficient information for EPA to fully assess environmental impacts that should be avoided in order to fully protect the environment, or the EPA reviewer has identified new reasonably available alternatives that are within the spectrum of alternatives analyzed in the draft EIS, which could reduce the environmental impacts of the action. The identified additional information, data, analyses or discussion should be included in the final EIS.

Category 3 - - Inadequate: EPA does not believe that the draft EIS adequately assesses potentially significant environmental impacts of the action, or the EPA reviewer has identified new, reasonably available alternatives that are outside of the spectrum of alternatives analyzed in the draft EIS, which should be analyzed in order to reduce the potentially significant environmental impacts. EPA believes that the identified additional information, data, analyses, or discussions are of such a magnitude that they should have full public review at a draft stage. EPA does not believe that the draft EIS is adequate for the purposes of the National Environmental Policy Act and or Section 309 review, and thus should be formally revised and made available for public comment in a supplemental or revised draft EIS. On the basis of the potential significant impacts involved, this proposal could be a candidate for referral to the CEQ.

* From EPA Manual 1640 Policy and Procedures for the Review of Federal Actions Impacting the Environment. February, 1987.

09:18 9164566724 DUCHESNE COUNTY



DUCHESNE COUNTY COMMISSION

W. Rod Harrison, Chairman; Kent R. Peatross, Member; Kirk J. Wood, Member P.O. Box 270 Duchesne, Utah 84021-0270

February 11, 2008

Utah NF Wild and Scenic Rivers DEIS PO Box 162969 Sacramento, CA 95816-2969 Post-it" Fax Note 7671 Dato 🤈 To Utoh NF W4SR DEIS Cour Co./Dept. Co Phone # Phone # Fax # 916 -45 Fax # 6-6724

JSA

IITD94

Phone (435) 738-1100 Fax (435) 738-5522

Dear Utah Wild and Scenic Rivers Team:

Duchesne County, Utah has reviewed the Draft Environmental Impact Statement and Suitability Study for 840 miles of eligible river segments in Utah, paying particular attention to those within our jurisdiction. Our comments are as follows:

Utah State Law, codified in Section 63-38d-401 (8) of the Utah Code, states:

(8) The state planning coordinator shall recognize and promote the following findings in the preparation of any plans, policies, programs, processes, or desired outcomes relating to federal lands and natural resources on federal lands pursuant to this section:

(a) the state's support for the addition of a river segment to the National Wild and Scenic Rivers System, 16 U.S.C. Sec. 1271 et seq., will be withheld until:

(i) it is clearly demonstrated that water is present and flowing at all times:

(ii) it is clearly demonstrated that the required water-related value is considered outstandingly remarkable within a region of comparison consisting of one of the three physiographic provinces in the state, and that the rationale and justification for the conclusions are disclosed; Duchesne County believes that the thresholds and methodology utilized to determine what is "outstandingly remarkable" has been set too low, resulting in more miles of river being considered to have "outstandingly remarkable values" than actually exists.

(iii) it is clearly demonstrated that the inclusion of each river segment is consistent with the plans and policies of the state and the county or counties where the river segment is located as those plans and policies are developed according to Subsection (3); The Duchesne County general plan opposes special designations such as wild and scenic rivers as they "result in non-use, restricted use or environmental impacts on public and private lands. Special designations dictate practices that restrict access or use of the land that impact other resources or their use. Such designations cause resource waste, serious impacts to other important resources and actions and are inconsistent with the principles or multiple use and sustained yield."

(iv) the effects of the addition upon the local and state economies, agricultural and industrial operations and interests, outdoor recreation, water rights, water quality, water resource planning, and access to and across river corridors in both upstream and downstream directions from the proposed river segment have been evaluated in detail by the relevant federal agency; Duchesne County believes that the socio-economic analysis that appears in the DEIS is grossly inadequate to estimate the effects of designation on the socio-economic sectors listed above.

(v) it is clearly demonstrated that the provisions and terms of the process for review of potential additions have been applied in a consistent manner by all federal agencies;

(vi) the rationale and justification for the proposed addition, including a comparison with protections offered by other management tools, is clearly analyzed within the multiple-use mandate, and the results disclosed; Duchesne County believes that existing management tools are sufficient to protect the subject rivers. In several sections of the DEIS, see Pages 3-40, 3-63, 3-72, 3-90, 3-108, 3-150, 3-176, 3-193, 3-200 and 3-205, there are statements indicating that existing laws will protect the resources even if the Wild and Scenic Designation is not approved.

(vii) it is clearly demonstrated that the federal agency with management authority over the river segment, and which is proposing the segment for inclusion in the National Wild and Scenic River System will not use the actual or proposed designation as a basis to impose management standards outside of the federal land management plan;

(viii) it is clearly demonstrated that the terms and conditions of the federal land and resource management plan containing a recommendation for inclusion in the National Wild and Scenic River System:

(A) evaluates all eligible river segments in the resource planning area completely and fully for suitability for inclusion in the National Wild and Scenic River System;

(B) does not suspend or terminate any studies for inclusion in the National Wild and Scenic River System at the eligibility phase;

(C) fully disclaims any interest in water rights for the recommended segment as a result of the adoption of the plan; and Page 1-16 of the DEIS contains a statement that the "Wild and Scenic Rivers Act creates a federal reserved water right for a quantity of water sufficient to meet the purposes of the Act on designated river segments, but that federal reserved water right would be junior to existing water rights." This federal water right is inconsistent with state law and is opposed by Duchesne County. In spite of the fact that this federal reserved water right is junior to existing water rights, it will hamper allocation of new water rights from the stream to meet long-term needs that may arise with population growth in the future.

(D) fully disclaims the use of the recommendation for inclusion in the National Wild and Scenic River System as a reason or rationale for an evaluation of impacts by proposals for projects upstream, downstream, or within the recommended segment; Depending on the Alternative selected, Wild and Scenic River designation will impact water development projects. upstream, downstream and within the segment. Alternatives 2 and 4 are acceptable to Duchesne County in this respect. Alternatives 1, 3, 5 and 6 are not acceptable to Duchesne County due to such impacts.

(ix) it is clearly demonstrated that the agency with management authority over the river segment commits not to use an actual or proposed designation as a basis to impose Visual Resource Management Class I or II management prescriptions that do not comply with the provisions of Subsection (8)(t); and

(x) it is clearly demonstrated that including the river segment and the terms and conditions for managing the river segment as part of the National Wild and Scenic River System will not prevent, reduce, impair, or otherwise interfere with:

(A) the state and its citizens' enjoyment of complete and exclusive water rights in and to the rivers of the state as determined by the laws of the state; or Again, in spite of the fact that the federal reserved water right is junior to existing water rights, it will hamper allocation of new water rights from the stream to meet long-term needs that may arise with population growth in the future.

(B) local, state, regional, or interstate water compacts to which the state or any county is a party;

(b) the conclusions of all studies related to potential additions to the National Wild and Scenic River System, 16 U.S.C. Sec. 1271 et seq., are submitted to the state for review and action by the Legislature and governor, and the results, in support of or in opposition to, are included in any planning documents or other proposals for addition and are forwarded to the United States Congress;

The Duchesne County General Plan contains the following policies regarding Wild and Scenic Rivers:

County support for the addition of a river segment to the Wild and Scenic Rivers System shall be withheld until:

(i) It is clearly demonstrated that water is present and flowing at all times;

(ii) It is clearly demonstrated that the required water-related value is considered outstandingly remarkable within a region of comparison consisting of one of the three physiographic provinces in the state. The rationale and justification for the conclusions shall be disclosed; We repeat that the thresholds and methodology utilized to determine what is "outstandingly remarkable" has been set too low, resulting in more miles of river being considered to have "outstandingly remarkable values" than actually exists.

(iii) The effects of the addition on the local and state economies, private property rights, agricultural and industrial operations and interests, tourism, water rights, water quality, water resource planning, and access to and across river corridors in both upstream and downstream directions from the proposed river segment have been evaluated in detail by the relevant federal agency; We repeat that the socio-economic analysis that appears in the DEIS is grossly inadequate to estimate the effects of designation on the socio-economic sectors listed above.

(iv) It is clearly demonstrated that the provisions and terms of the process for review of potential additions have been applied in a consistent manner by all federal agencies; and

(v) The rationale and justification for the proposed addition, including a comparison

with protections offered by other management tools, is clearly analyzed within the multiple-use mandate, and the results disclosed. All valid existing rights, including grazing leases and permits shall not be affected. We repeat that existing management tools are sufficient to protect the subject rivers. In several sections of the DEIS, such as on Pages 3-40, 3-63, 3-72, 3-90, 3-108, 3-150, 3-176, 3-193 and 3-200, there are statements indicating that existing laws will protect the resources even if the Wild and Scenic designation is not approved.

Page 1-3: It is stated on this page that one of the considerations used to determine suitability of river segments for designation is whether the river's free-flowing character, water quality and outstandingly remarkable values should be protected or are one or more other uses important enough to warrant doing otherwise. Utah is an arid state that is experiencing significant population growth. Jeopardizing the ability of future generations to access essential water supplies to meet the needs of a growing population is unwise and shortsighted. We submit that water development is another use important enough to warrant Alternative #2 (no rivers found suitable) being approved.

Page 1-12: The Wild and Scenic Rivers Act prevents the federal government from licensing or assisting with the construction of reservoirs or other water resource projects on designated rivers when such a project would negatively impact the outstandingly remarkable values. As stated above, not knowing what the future water needs will be to serve a growing population, Wild and Scenic designation removes options for future generations to develop essential water supplies.

Page 1-14: Some who have supported Wild and Scenic River designations in Utah feel that additional tourism will result, which will benefit local economies. Duchesne County agrees with statements made on Page 3-108 and elsewhere in the DEIS where it is recognized that remote, rural areas, such as Duchesne County, are less likely to see economic benefits from increased tourism associated with Wild and Scenic River designations. And, as recognized on Page 3-109, tourism jobs are among the lowest paying jobs and offer the fewest benefits to the economy.

Page 3-17: Under Alternative 6, paragraph 2, there are 27 segments (46 minus 19) covering 246 miles determined not suitable (not 17 segments).

Page 3-40: For river segments with Historic/Cultural ORV's, it is clear on this page that Wild and Scenic River designation is not necessary to protect those values as they are already protected by the National Historic Preservation Act, the Historic Sites Act, the Antiquities Act, the Archaeological Resources Protection Act and state laws.

Page 3-58: Under Alternative 5, paragraph 2, there are 10 segments with 93 miles (235 minus 142) with ecological values not suitable (not 97 miles).

09:18 9164566724 DUCHESNE COUNTY

Utah NF Wild and Scenic Rivers DEIS February 11, 2008 Page 5

Page 3-63: For river segments with outstanding botanical resources, it is evident that such resources are already adequately protected by Forest Service Management Policies, Forest Service directives and the Endangered Species Act. Wild and Scenic River designation is not necessary to protect these species.

Page 3-72: For river segments with endangered aquatic species, it is evident that such resources are already adequately protected by Forest Service Management Policies, Forest Service directives and the Endangered Species Act. Wild and Scenic River designation is not necessary to protect these species.

Page 3-90: For river segments where the environmental impacts of livestock grazing are of concern, this page notes that livestock grazing is already strictly regulated by forest plan standards and guidelines, individual allotment management plans and annual operating instructions and plans. Given the existing level of regulation, Wild and Scenic River designation is not necessary to protect rivers from the impacts of livestock grazing.

Page 3-92: Under "Affected Environment," it is noted that recreation visits to the six national forests in Utah exceed 11 million and is growing. Over what time period did these 11 million visits occur?

Pages 3-100 to 3-106: The socio-economic analysis presented is inadequate to demonstrate the importance of national forest lands to the local communities that rely on them for water and other resources to fuel the economy and how multiple use of forest lands is part of the rural lifestyle and culture.

Page 3-108: Under Alternative 2 it is recognized that if no river segments are deemed suitable, the net effects to the environment will likely be "minimal due to current protections in place, including compliance with existing laws and Forest Plan directions." With this in mind, Duchesne County recommends that Alternative 2 be approved; thus saving \$583,154 to \$777,539 per year for the first three years in the preparation of comprehensive river management plans and saving \$583,154 to \$777,539 in annual administrative costs thereafter. Those taxpayer dollars should be utilized more wisely, rather than establishing unnecessary layers of environmental regulation when sufficient regulation exists.

Page 3-111: Under Alternative 6, it states that "Counties with limited water resources and whose planned growth necessitates the development of water projects would experience the most impacts" of Wild and Scenic River designation. All Utah counties fit this description. For this reason, Alternative 6 is unacceptable to Duchesne County. We also feel that Alternative 5; while it may not impact water development projects currently envisioned it would remove flexibility to develop water projects that could be necessary in the long term.

Page 3-122: Under Alternative 5, it states: "No other water developments affecting these segments are known or expected. All known proposed water developments occur downstream and are not expected to alter or be altered by designation." This statement appears to be in conflict with the findings in Table 3.12.4 on Page 3-170, where it shows that there are potential water development projects on the Upper Uinta and Upper Yellowstone Rivers within river segments deemed suitable under Alternative 5.

Page 3-150: For river segments where the environmental impacts of timber harvesting are of concern, this page notes that timber harvesting is already strictly regulated by "other laws and regulations, Forest Plans and best management practices." Given the existing level of regulation, Wild and Scenic River designation is not necessary to protect rivers from the impacts of timber harvesting.

Page 3-158: For river segments where water quality is a concern, it is evident that water quality is already adequately protected by Forest Service Management Policies. Forest Service directives and the Endangered Species Act. Wild and Scenic River designation is not necessary to protect these species.

Page 3-176: For river segments where the environmental impacts of existing water resource development are a concern, it is evident that water resources are already sufficiently protected by the Utah Water Quality Act and EPA standards. Wild and Scenic River designation is not necessary to protect water quality associated with existing water development projects.

Page 3-178: Eighty-six (86) miles of Wild, 44 miles of Scenic and 12 miles of Recreational rivers add up to 142 (not 139) miles of suitable river with existing water developments. Fifty-five (55) miles of suitable river with potential water development projects contains 40 (not 101) Wild miles, 10 (not 67) Scenic miles and 5 (not 91) Recreational miles.

Page 3-181 and 3-183: For river segments where the environmental impacts of potential water resource development are a concern, it is evident that water resources are already sufficiently protected by the Utah Water Quality Act and EPA standards. Wild and Scenic River designation is not necessary to protect water quality associated with potential water development projects.

Page 3-184: On this page, there is a statement that "Under Alternative 5, there are a number of streams that do not meet the State of Utah's prerequisite of having water present and flowing at all times." In the next paragraph, there is a statement that "Under Alternative 5, there are no streams that do not meet the State of Utah's prerequisite of having water present and flowing at all times." The second statement appears to be incorrect.

Page 3-193: For river segments where environmental impacts on wildlife are of concern, this page notes that "Protection of river values would continue to be managed by existing laws and

UTD94

Utah NF Wild and Scenic Rivers DEIS February 11, 2008 Page 7

regulations and standards provided in Forest Plans." Given the existing level of regulation, Wild and Scenic River designation is not necessary to protect MIS or TES wildlife habitat along rivers.

Page 3-200: For river segments where cumulative effects are of concern, this page notes that "Protection of river values would revert to direction provided in the underlying Forest Plans for the area, and existing laws and regulations. Choosing this alternative [Alternative 2] would not in itself initiate any changes to river segments...". Given the existing level of regulation, Wild and Scenic River designation is not necessary to protect rivers from adverse cumulative effects.

Page 3-205: In considering the relationship between short-term uses of man's environment and the maintenance and enhancement of long-term productivity, it is stated that: "Forest management, practiced under either federal or state standards, ensures that short-term resource activities do not significantly impair the land's long-term productivity." Duchesne County believes that **existing** forest management is sufficient to protect long-term productivity and that Wild and Scenic River designations are an unnecessary layer of protection.

Appendix D, Page D-3: Acquisition Procedures and Limitations: While acquisition of private land along a designated river may be deemed appropriate in some circumstances, the Duchesne County General Plan contains the following applicable policies:

Land Exchanges, Acquisitions, and Sales

Whereas more than fifty-percent of Duchesne County consists of public lands managed by federal or state agencies, further loss of private property will result in a diminution of the economic base and cultural values.

It is the position of Duchesne County that:

- a. Private property shall be protected from coerced acquisition by federal, state and local governments.
- b. The County shall be compensated for loss of private lands or tax revenues due to land exchanges.
- c. Private lands shall not be converted to state or federal ownership in order to compensate for government activities outside of Duchesne County.
- d. Any conversion from private property to public lands shall result in no net loss of private property. No net loss shall be measured both in terms of acreage and fair market value.
- e. A private property owner has a right to dispose of or exchange property as he/she sees fit within applicable law.

UTD94

Utah NF Wild and Scenic Rivers DEIS February 11, 2008 Page 8

Duchesne County expects that the above policies will be taken into account if any private land is proposed for acquisition along a designated river segment within our jurisdiction.

Appendix D, Page D-3: Restrictions on Hydroelectric and Water Resources Projects: The fact that Section 7 (a) of the Wild and Scenic Rivers Act "governs water resources projects below, above or on a stream tributary to a designated river or congressionally approved study river" creates the possibility for the federal administering agency to regulate or prevent needed water development projects not just on the designated segment but anywhere in the river's drainage basin. This provision is a good reason to select Alternative 2 and keep water development options open for future generations.

Appendix D, Page D-7: Easements and Rights of Way: Wild and Scenic River designation and the non-degradation policies therein will make it more difficult to construct transmission lines and pipelines to serve the energy needs of our nation.

In conclusion, Duchesne County asserts that the Draft EIS fails to demonstrate that designation of any wild and scenic river segments in Utah would comply with Utah State Law [Section 63-38d-401 (8)]. Alternatives 1, 3, 5 and 6 would be contrary to the Duchesne County General Plan. Alternatives 2 and 4 are more acceptable in that they designate no rivers Wild and Scenic in Duchesne County; however, we would oppose Alternative 4, as it would hamper water development for our neighbors in fast-growing Uintah County.

According to the U.S Treasury Department, the national debt as of January 25, 2008 was over \$9.1 trillion and has increased at a rate of about \$1.43 billion per day since September of 2006. The national debt is so high because of many years of wasteful federal government spending. Why add to this debt by spending taxpayer funds on needless levels of regulation when existing regulations are sufficient to protect truly outstanding rivers?

Knowing that Utah is a very arid state and that the population of Utah is expected to increase from about 2.7 million in 2007 to 5.4 million in 2050 (according to the 2007 Economic Report to the Governor) it would be foolish to eliminate certain river segments from being able to help meet those long-term water needs. Even though "only" 840 miles of river segments are under consideration, the federal act can potentially restrict water resources development upstream, downstream and on any tributary stream, making the potential mileage affected much greater.

At the 2008 Uintah Basin Water Conference, held recently in Vernal, the results of a new water projects study, funded by the Central Utah, Duchesne and Uintah Water Conservancy Districts, were made public. The study, prepared by CH2M Hill, is entitled "Conceptual Analysis of Uinta and Green River Water Development Projects." Water from these sources is critical to meet future water needs in the Uinta Basin. Alternatives 3, 5 and 6 would designate the Upper Uinta River for additional protection and potentially eliminate this alternative. This would be devastating to the Basin.

Lø∐ VV3/VV3

UTD94

Utah NF Wild and Scenic Rivers DEIS February 11, 2008 Page 9

Sincerely,

DUCHESNE COUNTY COMMISSION

WR Clawnar Aub/ good

Mike Hyde Community Development Administrator

pc: Public Lands Policy Coordination Office, PO Box 141107, Salt Lake City, UT 84114
Uintah County Commissioners, 152 E 100 North, Vernal, UT 84078
Daggett County Commissioners, 85 N 100 West, Manila, UT 84046
Laurie Brummond, Uintah Basin Assn. of Governments, 330 E 100 S., Roosevelt, UT 84066
Kevin Elliot, Ashley National Forest, 355 North Vernal Avenue, Vernal, UT 84078
Randy Crozier, DCWCD, 855 E 200 North (112-10), Roosevelt, UT 84066
Catherine Kahlow, USFS WSR Team Leader, PO Box 68, Kamas, UT 84036
Kelly Bird, Moon Lake Water Users Association, PO Box 234, Roosevelt, UT 84066-0234

F:\DATA\PLANNING\MIKE\Pluc\Forest Service\Wild and Scenic River DEIS.doc



United States Department of the Interior

OFFICE OF THE SECRETARY Program Director CUP Completion Act Office 302 East 1860 South Provo, Utah 84606-7317



IN REPLY REFER TO:

CA-1300 ENV-7.00

FEB 0 8 2008

RECEIVED FEB 1 3 2008

Utah National Forest Wild and Scenic River DEIS P.O. Box 162969 Sacramento, CA 95816-2969

Subject: Draft Environmental Impact Statement (DEIS) - Wild and Scenic River (WSR) Suitability Study for National Forest System Lands in Utah

Dear Sir:

This letter provides our comment on the subject DEIS dated November 2007. Our letter dated July 3, 2007, was provided as part of the public scoping process to give background information and alert you to our interests in this action. Our review of the DEIS indicates that the material we provided was included appropriately in the DEIS. Our comments herein will again focus on the DEIS treatment of issues we raised in scoping.

In providing these comments, we have particularly reviewed the proposed restrictions, displayed in Table 3.1.1, that could attach to activities, including our proposed Federal activities, within river corridors of designated stream reaches, as well as the assumptions regarding review of proposed actions in such corridors presented in Table 3.1.2. We are guided in our comments by the policy direction established in these tables for evaluation of activities within the designated WSR river corridors.

For background, our office is responsible for completion of the Central Utah Project (CUP), an element of the Colorado River Storage Project, a multi-state water resources development authorized by Congress for the Upper Colorado River basin. Water development facilities of the Bonneville Unit of the CUP are located in the Uinta Basin, on the Ashley National Forest generally below (elevation) the High Uintas Wilderness Area, location of many of the designated stream segments identified in this DEIS. Other elements of the CUP extend our responsibilities as discussed below.

High Lake Stabilization - Uintah Basin Replacement Project (UBRP), Bonneville Unit, CUP

High mountain lakes stabilization described in our scoping letter is planned within the drainages of Upper Lake Fork River and Oweep Creek, Upper Yellowstone Creek, and Garfield Creek, all recommended for Wild classification.

While none of the high mountain lakes proposed for rehabilitation are on the main stem of these creeks, all are within the drainage basins and are near designated WSR corridors. Reviewing potential restrictions on the type of work proposed, it appears that we could rehabilitate all remaining lakes without altering the free-flowing nature of the streams or adversely affecting any other Outstandingly Remarkable Values (ORV) which support the designation. No new roads or trails are anticipated and motorized travel has not, to date, been required. We have completed work on 4 of the 13 lakes scheduled for rehabilitation under wilderness requirements that appear to be compatible with (if not more restrictive than) WSR restrictions. Work on the remaining lakes will be planned in conjunction with the Ashley National Forest personnel with any adverse effects prevented to the extent possible under existing agency authorities (such as special use authority).

We note that designations on the Upper Lake Fork River/Oweep Creek, and Upper Yellowstone Creek/Garfield Creek are not included in Alternative #3, the Preferred Alternative. However, we realize that the Preferred Alternative may not be selected as the Proposed Action in the FEIS.

Utah Lake System, Bonneville Unit

Fifth Water Creek, in the Diamond Fork Drainage of the Uinta National Forest, is proposed for Scenic designation. Hydropower development is proposed in Diamond Fork under the approved Definite Plan Report for completion of the CUP. Our proposed Sixth Water Transmission line serving these facilities will cross Fifth Water Creek, probably on elevated power poles or towers, thereby crossing the designated WSR corridor. Lands have been withdrawn from the public domain for this purpose, the details of which were provided in our scoping letter (Public Land Order No. 7668, July 3, 2006; our CUP FEIS Map 1-4 and DRP, Figures 3-1 and 4-4; copies available on request).

It is likely that a new utility corridor, with new roads and motorized travel, will be required within the withdrawn parcels to facilitate this transmission line. It is not apparent that these new facilities would affect the free-flowing nature of Fifth Water Creek or adversely affect ORVs, however planning is not complete for these facilities. We will maintain coordination with the Uinta National Forest as planning proceeds on this CUP facility. We believe this information should be included in the FEIS discussion for Fifth Water Creek.

CUP Mitigation

Red Butte Creek, above (upstream of) Red Butte Reservoir, Salt Lake County, on the Wasatch-Cache National Forest, is proposed for Scenic designation. The reservoir and creek are within a Research Natural Area operated by the Forest Service. The reservoir itself is now operated by the Central Utah Water Conservancy District (CUWCD) for flood control and fish and wildlife purposes. Specifically the reservoir is a refuge for the endangered June sucker fish *(Chasmistes liorus)*. Our office is a partner in the June Sucker Recovery Implementation Program, along with the CUWCD and others. Red Butte Creek upstream of the reservoir is also of interest to the Utah Division of Wildlife Resources (DWR) for conservation of the Bonneville cutthroat trout, a sensitive species. Success in recovering both these fish species will support goals of the

WT095

Endangered Species Act and will avoid burdensome restrictions on water resource developments such as the CUP.

Future fisheries habitat enhancement projects in Red Butte Creek and Reservoir in support of both June sucker and Bonneville cutthroat trout should be compatible with the resource restrictions associated with Scenic designation. Motorized vehicle traffic would likely continue, but be limited to the exist road or trails that parallel the creek. It is unlikely that new roads would be proposed. Future fish management or habitat improvement projects would not likely adversely affect the water quality or free-flowing nature of Red Butte Creek, or adversely affect other ORVs of the area.

Upper Uinta River

The Upper Uinta River on the Ashley National Forest is proposed for Wild designation with a corridor extending to the border between the High Uinta Wilderness Area and the Ashley National Forest, Duchesne County, Utah. The DEIS correctly notes that there are Bureau of Reclamation withdrawn lands along the Uinta River corridor that extend about 4.5 miles upstream into the Wilderness Area.

An adjacent withdrawal extends further south along the Uinta River through the Ashley National Forest ending at the boundary with the Uintah and Ouray Indian Reservation. These withdrawals are for future water resource development projects. This southern withdrawal is actively being studied for possible development of an irrigation reservoir by the CUWCD and Duchesne Water Conservancy District. While the Upper Uinta River WSR corridor does not include this southern withdrawal area, it is close enough to warrant a more thorough discussion of potential conflicts in the FEIS. The discussion on page 154 of the DEIS no more than hints at this issue. Uninformed readers and decision-makers will not understand the full scope of this issue and the potential for conflict without expanded treatment.

In addition, we recommend that you initiate and maintain close communications with water users in the basin on this issue. Mr. Randy Crozier of the Duchesne Water Conservancy District ((435) 722-4977) and Mr. Scott Ruppe of the Uinta Water Conservancy District ((435) 789-1651) are important contacts.

We wish to remain on your mailing list for interagency coordination on this issue and, particularly, for review of the Final Environmental Impact Statement and Record of Decision. For further discussion of these matters, call Ralph Swanson at 801/379-1254.

Sincerely,

Reed R. Murray Program Director

cc: Central Utah Water Conservancy District, 355 West University Pky, Orem, UT 84058 (Attn: Terry Hickman)

Executive Director, Utah Reclamation Mitigation and Conservation Commission, 230 South 500 East, Suite 230, SLC, UT 84102

Randy Crozier, Duchesne County Water Conservancy District, 855 East 200 North (112-10), Roosevelt, UT 84066

Area Manager, Bureau of Reclamation, 302 East 1860 South, Provo, UT 84606

Supervisor, Ashley National Forest, 355 North Vernal Avenue, Vernal, UT 84078

Supervisor, Uinta National Forest, 88 West 100 North, Provo, UT 84601



United States Department of the Interior





OFFICE OF THE SECRETARY Office of Environmental Policy and Compliance Denver Federal Center, Building 56, Room 1003 Post Office Box 25007 (D-108) Denver, Colorado 80225-0007

February 8, 2008

9043.1 ER 07/1072

Forest Supervisors Ashley, Dixie, Fishlake, Manti-La Sal, Uinta, and Wasatch-Cache National Forests c/o Catherine Kahlow, USFS WSR Team Leader P.O. Box 68 Kamas, UT 84036

Dear Forest Supervisors:

The Department of the Interior has reviewed the Draft Environmental Impact Statement (EIS) for the Wild and Scenic River Suitability Study for National Forest System Lands in Utah, Ashley, Dixie, Fishlake, Manti-La Sal, Uinta, and Wasatch-Cache National Forests, Box Elder, Cache, Daggett, Duchesne, Emery, Garfield, Grand, Kane, Millard, Piute, Salt Lake, Sanpete, San Juan, Sevier, Summit, Uinta, Utah, Wasatch, Washington, and Weber Counties, Utah; Montrose County, Colorado; and Uinta County, Wyoming, and offers the following comments:

General Comment

Section 3.14, "Cumulative Effects Analysis" identifies potential threats to Wild and Scenic River values from potential development and uses but does not disclose the effects of Wild and Scenic River designation and management on the competing resource values and uses. There is no mention of economic losses or impacts on other resources from management to protect river related values. The tradeoffs should be analyzed and disclosed in the final EIS.

Bureau of Reclamation (Reclamation) Resources

Expanding on our General Comment, above, we would like to ensure that the proposed action includes consideration of the importance of many of Utah's rivers and creeks for the provision of water resources to settled parts of the state. The suitability evaluation and determination process should include existing and potential water resources development. Reclamation is concerned that the preferred alternative (alternative 3 as stated in EIS) would have some adverse effect on future water resource projects and other development activities, including future operation and

Forest Supervisors, Ashley, Dixie, Fishlake, Manti-La Sal, Uinta, and Wasatch-Cache National Forests

2

maintenance of and construction at existing projects. Designation of certain rivers or river sections in or around Reclamation facilities, ongoing projects, or proposed projects could adversely affect Reclamation's ability to successfully fulfill its responsibilities to assist with the provision of water and power resources and flood control to the public.

As stated in Reclamation's Provo Area Office's July 2007 scoping comments, Reclamation believes that the designation of rivers or river sections associated with Flaming Gorge Reservoir, including Carter Creek, Cart Creek Proper, Pipe Creek, the Green River downstream from the Flaming Gorge Dam, and the Middle and Lower Main Sheep Creek, and river systems flowing from high-elevation lakes in the Uinta Mountains, should take into consideration Reclamation's existing authority at Flaming Gorge as discussed later in this letter. The designation of other rivers such as Ashley Creek, the Upper Whiterocks River, and East Fork Whiterocks River that are associated with existing Reclamation facilities, also raise similar concerns regarding the restriction that a Wild and Scenic designation may place on federal water development activities in the region.

In the Manti-La Sal National Forest, designation of the Fish Creek and Gooseberry Creek could be of concern with respect to operation of the Scofield project and the proposed Narrows project.

Reclamation has concerns with the designations of Fifth Water Creek and Uinta River. An existing power line crossing Fifth Water Creek will be upgraded in the future by the Central Utah Water Conservancy District; designation of this river could jeopardize or seriously impair this work. A portion of the Uinta River is contained within a Reclamation land withdrawal. New information that the Forest Service needs to consider is that a final study of water needs prepared by CH2M Hill and Franson, entitled "Conceptual Analysis of Uinta and Green River Water Development Projects," was published in December 2007. The study identifies the need for more culinary water in the Basin which will require future water development projects.

Also provided in the July 2007 scoping comments, Table 1 (see attachment) summarizes river segments potentially related to Reclamation projects within Utah. Related to this table, please note that on page 3-160 of the draft EIS, the statement is made that "[t]he Bureau of Reclamation requested that congressionally withdrawn lands for potential water development projects be evaluated in this process; the exact locations of these projects and associated withdrawn lands have been requested but not submitted to the Forest Service as of yet." It should be clarified that the locations of such withdrawn lands, as well as the authorities pertaining to withdrawn lands, were furnished to the EIS team by the Provo Area Office and Central Utah Water Conservancy District in July and August, 2007.

Several alternatives propose a "scenic" designation of the 12.6 mile segment of the Green River, extending from the Flaming Gorge outlet works to the boundary of the Ashley National Forest. This segment is being considered "free-flowing" under the process identified in Section 1.3 because it is without impoundment, diversion, straightening, rip-rapping, or other modification of the waterway. We agree that there are no impoundments or diversions within the 12.6 mile segment; however, in the common sense, the segment is not "free-flowing" as defined in Section 16 of the Wild and Scenic Rivers Act, and in the sense that the water supply to the segment is variable because the operations of Flaming Gorge Dam and Powerplant determine the flows in

Forest Supervisors, Ashley, Dixie, Fishlake, Manti-La Sal, Uinta, and Wasatch-Cache National Forests

3

this segment. Also, riprap and other means of bank stabilization and channel preservation are employed from time to time to preserve the structural integrity of the facilities at the Flaming Gorge Dam and downstream of the outlet works. The draft EIS should address these deviations from a "scenic" designation and specifically identify the priority operations of the Flaming Gorge Unit that may affect the characteristics of this 12.6 mile river segment. In particular, the following should be disclosed in the final EIS and in any future management plans associated with this scenic designation, if approved:

- a. The operation, maintenance, and construction activities of Flaming Gorge Dam, Powerplant, and Reservoir, performed above and within the designated segment, will not be restricted by the scenic designation of the 12.6 mile portion below the dam. Reclamation may adjust flows coming out of the dam to whatever levels are allowed by existing water rights for uses authorized by law or contract. In particular, Reclamation has discretion over the entire storage amount in Flaming Gorge Reservoir, including reservoir depletions that could reduce flows below the dam. Future modifications of operations and maintenance and construction activities, consistent with current authority, could be implemented regardless of the scenic designation.
- b. Reclamation has operation, maintenance, and construction responsibilities associated with improvements and facilities in the area immediately downstream of the Flaming Gorge outlet works. It is expected that the roles and responsibilities of the Forest Service and Reclamation will continue as provided under FS Agreement No. 04-IA-11040100-001, Administration of Forest Resources, Recreation Facilities, Lands, Waters, and Reclamation Works in the Flaming Gorge National Recreation Area.
- c. Periodically, it is necessary to release high volumes of water, either to support endangered species or for hydrologic reasons. Such releases may damage downstream recreation improvements made by the Forest Service, e.g., trails or channel improvements to benefit rafting. Consistent with historic practice, Reclamation will continue to notify the Forest Service of such releases but will not have responsibility for repairs. Designation as a scenic river segment will not change this practice.
- d. Any maps designating this segment as scenic should identify Flaming Gorge Dam and Reservoir as being immediately upstream of the Green River segment. In particular, the maps in Appendix A (page 30) and Appendix E (page 4) should be modified to show this facility.
- e. Reclamation is authorized to market water out of Flaming Gorge Reservoir. Such water marketing may affect the level of storage in the reservoir and, consequently, could affect the flows available for release to the designated segment.

If you have any questions regarding these comments, please contact Nancy Coulam at 801-524-3684.

Forest Supervisors, Ashley, Dixie, Fishlake, Manti-La Sal, Uinta, and Wasatch-Cache National Forests

Bureau of Land Management Resources

As stated in the EIS, the BLM is a cooperating agency for preparation of the EIS. BLM is currently working on five land use plans and recognizes that final determinations on suitability for eligible river segments have not been made. BLM will continue to work directly with the Forest Service to coordinate and update baseline information and analysis for the Final EIS.

Sincerely,

Robert F. Shuran

Robert F. Stewart Regional Environmental Officer

Catherine Kahlow, USFS WSR Team Leader

Reclamation	Forest Service	Stream Segments	Eligibility
Project Title	District	Identified	
Provo River,	Pleasant Grove	North Fork Provo	Wild,
Central Utah	Ranger District	River	Recreational
Project—Bonneville			
Unit			
Provo River,	Pleasant Grove	Provo Deer Creek	Wild,
Central Utah	Ranger District		Recreational
Project—Bonneville			
Unit			
Provo River,	Kamas Ranger	Provo River	Recreational
Central Utah	District		
Project—Bonneville			
Unit			
Provo River, Weber	Kamas Ranger	Beaver Creek	Wild
Basin Projects	District		
Provo River, Weber	Kamas Ranger	Weber River	Scenic
Basin, Weber River	District		
Projects			
Provo River, Weber	Kamas Ranger	Middle Fork	Wild
Basin, Weber River	District	Weber River	
Projects			
Lyman Project	Mtn View Ranger	Blacks Fork	Recreational
	District		
Lyman Project	Mtn. View Ranger	Little East Fork	Scenic
	District	Black Fork, East	
		Fork Blacks Fork,	
		East Fork Smiths	
		Fork	
Central Utah	Vernal Ranger	Lower Dry Fork	Recreational
Project-Vernal	District	Creek	
and Jensen Units			
Central Utah	Vernal Ranger	Ashley Gorge	Wild
Project-Vernal	District	Creek, Black	
and Jensen Units		Canyon	
Central Utah	Vernal Ranger	South Fork Ashley	Scenic
Project-Vernal	District	Creek, Ashley	
and Jensen Units		Gorge Creek	
Colorado River	Manila Ranger	Green River	Scenic
Storage Project—	District		
Flaming Gorge			

Table 1 – River Segments Related to Reclamation Projects Within Utah

UTD96

Moon Lake Project	Duchesne Ranger District	East Basin Creek, Ottoson Creek, Upper Lake Fork River, Oweep Creek	Wild
Central Utah Project—Bonneville Unit	Roosevelt Ranger Distinct	Upper Yellowstone Creek, Garfield Creek	Wild
Emery Project	Price Ranger District	Left Fork of Huntington Creek	Scenic
Emery Project	Price Ranger District	Huntington Creek	Recreational
Scofield Project	Ephraim Ranger District	Fish Creek, Gooseberry Creek	Scenic

UTD120.

RECEIVED FEB 1 5 2008 Vintah Water Conservancy District

"Steinaker Dam"

78 West 3325 North Vernal, Utah 84078 Phone: (435) 789-1651 Fax: (435) 789-1670

"Red Fleet Dam"

February 6, 2008

Utah NF Wild and Scenic River DEIS P.O. Box 162969 Sacramento, CA 95816-2969

To Whom It May Concern:

After reviewing the information presented at the Wild and Scenic Rivers Suitability Open House held at Western Park on May 24, 2007, the final eligibility document and the maps contained therein and the information presented at Public meeting on the DEIS held in Vernal on January 24, 2008, the General Manager and trustees of the Uintah Water Conservancy District (UWCD) request that the following comments be taken into consideration when determining the suitability of these river segments. Only those segments that are wholly or partially contained in Uintah County are addressed herein. There are, however, several segments on the Uinta River that are of concern as they provide the municipal, industrial and irrigation water used in western Uintah County. At the DEIS public meeting held in Vernal on January 24, 2008, 6 alternatives were presented with alternative 3 being identified as the "Preferred Alternative". There was also some discussion that alternative 4 was being considered as well, which lead us to believe that it was the second preferred alternative. Given that alternatives 3 and 4 seem to be the most probable alternatives, we will first address the river segments within Uintah County that are included in those two alternatives.

Black Canyon – This segment like several of the other segments does not have water present and flowing at all times. There are several places in the canyon where the water sinks into an underground system leaving the streambed dry except during the high flows of spring runoff. Mention is made of Colorado Cutthroat, rainbow, and brook trout being present. There may indeed be some short stretches in the canyon where ponds formed during high water would allow these fish to exist but because of the nature of this and other streams in the area where the water sinks and sometimes reemerges later, a vibrant fishery is not likely to be maintained.

Ashley Gorge Creek – This segment is along the main stem of Ashley Creek and conveys most of the water used in the Ashley Valley for irrigation, municipal and industrial uses. Black Canyon and the Ashley Springs join the main stem of Ashley Creek in this segment. Releases from Oaks Park reservoir, Long Park, Ashley Twins, and Goose Lakes flow through this section and are regulated to provide irrigation water during the latter part of the irrigation season. The releases of this water are a very important part of a complex exchange system of water in the Ashley Valley. They provide water for exchange for water users above the Steinaker Service Canal. Several municipalities also hold shares of this water. The Lower Dry Fork Creek, Black Canyon, and the South Fork Ashley Creek segments and the corresponding drainages combined with this Ashley Gorge Creek segment provide virtually all of the water used for municipal, industrial, and irrigation purposes in the Ashley Valley. Even though this segment conveys much of the Valley's water, there are times and sections of even this segment that do not have water present and flowing at all times. As the flows diminish during dry periods or later in the summer, there are areas along this segment where the water sinks

UT0120

into the ground leaving a dry stream bed. Water from the reservoirs listed above provide additional flows during the late summer period and therefore there are less of these dry streambed areas than would exist if only the natural flows were present. The report cites fishing in only the upper portion of this segment; that is because low flows or dry streambeds are prohibitive of fishing lower in the gorge. The report also cites limited kayaking and canoeing on the lower half of the gorge for about a 30 to 40 day period during early spring runoff. We have inquired of many people who are familiar with this segment including Ashley Valley Water and Sewer District whose treatment plant is located at the mouth of the gorge for canoeing or kayaking. The extremely rough and steep access and the steep fall of the water along with the debris in the stream during high water would make canoeing virtually impossible and kayaking extremely dangerous to the point of life threatening. The lower part of this segment is on BLM administered lands and ends at private land. The BLM did not include this segment in their Wild and Scenic study.

Lower Dry Fork Creek – The inconsistencies, errors and problems with the report on this segment are indicative of all of the other segments. The segment begins at the Dry Fork Sinks and continues through private land and BLM administered lands. The gauging station at the end of the segment is not on BLM land as reported but rather on private land. As we understand it, the BLM did not include this segment in their Wild and Scenic study and the report states that the only value that is rated high that extends beyond the National Forest Boundary on to land administered by the BLM is the Geologic/Hydrologic value. Given these facts, why is the Forest Service including a portion of the segment that is administered by the BLM? Much of the historical value cited along this segment is on the one mile segment of private land in the middle of the segment and should therefore not be included. The flume mentioned in the report under historic value was never used for timber harvesting activities as stated nor are there any irrigation canals in this segment. The flumes were constructed in an effort to by-pass the sinks to increase the flow in the stream for irrigation far below this segment. The flume never functioned as envisioned and was abandoned. This entire segment has a road immediately adjacent to the stream bed. Due to the "sinks", this entire section is dry at least nine months of the year and only has water flowing in it during High Water May-July. The sinks above this segment provide much of the water that surfaces in the Ashley Spring at the mouth of Ashley Gorge and provides much of the Municipal and Industrial water that is treated at the two treatment plants in the Ashley Valley. This connection has been proven in the past through dye testing. The Forest Service has chosen to end this segment at the point where private ownership resumes and yet did not give that same deference to the private land owners within the segment. This fact along with the fact that the Forest Service is including a section administered by the BLM when the BLM did not include it shows a real inconsistency in applying the factors to determine suitability within the Forest Service and between governmental agencies. The document mentions an alluvium and outwash near the canyon mouth; what it fails to mention is that much of that alluvium and outwash came from a large wash out incident in 1997 from saturated soils and an iced Mosby canal. The Tentative WSR for this segment is Recreational and yet there is no evaluation of the ORV for recreation. The only mention of recreation is under the heading of current uses wherein it is mentioned that "some kayaking and canoeing occurs in portions of the creek for about a 30 to 40 day period during early spring runoff". That statement is an extreme exaggeration of reality. Those who own the private property within this segment and immediately below this segment have not witnessed any of these activities for as far back as anyone can remember. Probably the most glaring of the misrepresentations in the report on this segment is that "Colorado River Cutthroat trout are present but may be depressed", and that "Brook Trout are present with a strong population". Unless these trout can live in dry stream beds or thrive underground in the "karst" system, this statement is patently false and makes one wonder how many of the other comments are simply made up.



We will now include comments regarding other river segments included in alternatives 5 and 6.

Upper Whiterocks River – This segment begins at the outlet works of Chepeta Dam and is therefore dry much of the year due to impounding the water for much of the year and releasing it only during the irrigation season to satisfy legitimate water rights below. We are concerned that the water rights that allow this impoundment and release would be curtailed or foreclosed if approved. As far as we know, there is no support from any other federal, state, or local agency nor is there any agreement or desire to enter into an agreement to share the administration costs by any local or state government agency. The tentative WSR classification is Scenic even though the description of the Scenic Value has more to do with the surrounding area than it does with the segment and the segment's corridor itself.

West Fork Whiterocks River – This segment begins at the Fox/Queant Pass. Included in the segment are lakes which hold irrigation water for lands lower on the Whiterocks and Uinta Rivers. We are concerned that the water rights would be curtailed or foreclosed if approved. As far as we know, there is no support from any other federal, state, or local agency nor is there any agreement or desire to enter into an agreement to share the administration costs by any local or state government agency. The tentative WSR classification is Scenic even though the description of the Scenic Value has more to do with the surrounding area than it does with the segment and the segment's corridor itself.

Reader Creek - This segment begins at the Reader Lakes and is dry or flows very little water much of the year. We are concerned that the water rights would be curtailed or foreclosed if approved. As far as we know, there is no support from any other federal, state, or local agency nor is there any agreement or desire to enter into an agreement to share the administration costs by any local or state government agency. The tentative WSR classification is Scenic even though the description of the Scenic Value has more to do with the surrounding area than it does with the segment and the segment's corridor itself.

East Fork Whiterocks River – This segment begins at the outlet works of White Rocks Dam and is therefore dry much of the year due to impounding the water for much of the year and releasing it only during the irrigation season to satisfy legitimate water rights of the Ouray Park Irrigation Company below. We are concerned that the water rights that allow this impoundment and release would be curtailed or foreclosed if approved. As far as we know, there is no support from any other federal, state, or local agency nor is there any agreement or desire to enter into an agreement to share the administration costs by any local or state government agency. The tentative WSR classification is Scenic even though the description of the Scenic Value has more to do with the surrounding area than it does with the segment and the segment's corridor itself. The conclusion on page 118 of the "Final Eligibility Determination of Wild and Scenic Rivers" shows that it does not qualify as Wild, Scenic, or Recreational.

Middle Whiterocks River - This segment is only in Uintah County for a short .15 miles and does not have any impoundments along its length. It does, however, convey water from Chepeta, Cliff, and White Rocks reservoirs to irrigated lands lower on the river system. Due to these impoundments, flows in this segment are artificially regulated to meet the legitimate water rights of users further down the river. We are concerned that the water rights that allow this impoundment and release would be curtailed or foreclosed if approved. As far as we know, there is no support from any other federal, state, or local agency nor is there any agreement or desire to enter into an agreement to share the administration costs by any local or state government agency. The tentative WSR classification is

OFDIAO

Scenic even though the description of the Scenic Value has more to do with the surrounding area than it does with the segment and the segment's corridor itself. One of the Scenic items mentioned as visible from this segment is the Cliff Lake Falls which would not exist were it not for Cliff Lake reservoir.

South Fork Ashley Creek – This is one of the few segments that can meet the criteria of having water present and flowing at all times. During the summer months, however, some of that water comes from the release of water from storage reservoirs owned and operated by the Ashley Valley Reservoir Company. This segment would also be used in conjunction with any reservoir constructed in the Trout Creek area, the water right for which is currently held by Vernal City. There are several roads and trails that cross this segment with Red Cloud Loop being the main one which is probably why it is listed as Scenic rather than Wild or Recreational. I would again question whether the scenic value described in the report is within or outside of the ¹/₄ mile corridor on either side of the stream. Most of the descriptions seem to be outside of that corridor and are therefore not "water related". Much of the irrigation and other water used in the Ashley Valley either originates in or flows through this segment.

UWCD is extremely concerned that like the ESA this WSR legislation will become more than it was originally intended to be. We are concerned that the unintended consequences may limit use of water not only along these segments but could and probably would control or at a minimum influence the management of water on segments above and below these potentially suitable segments.

- There is very little if any unsubscribed water in any of these segments so that there would be virtually no water for any "Junior Water Rights" obtained for instream flows.
- UWCD is concerned that the holders of legitimate water rights will have those rights altered and/or manipulated to satisfy future "unintended and/or unforeseen "needs" of a segment designated as Wild and Scenic.
- UWCD is concerned that the water resource would indeed be curtailed or foreclosed.
- UWCD feels that current resource protections are sufficient and that no new protections are warranted.
- UWCD does not support acting to further protect or manage these segments.
- UWCD under no circumstance would participate in paying the costs of managing the corridor nor share in the cost of administration. Discussions held with other state and local governmental agencies indicate that they would not participate in funding or administering these potentially suitable river segments.
- UWCD agrees with the state of Utah that water should be present and flowing at all times in order for any segment to be eligible for consideration for WSR. Applying that criterion alone, the only segments located in Uintah County that would remain suitable would be the Middle White Rocks River and the South Fork Ashley Creek, However, much of the water conveyed by these two segments is regulated by upstream dams for irrigation in the valleys. All other segments located in Uintah county are either dependent on releases from reservoirs for flow or are located in areas where the water sinks into the underground "karst" system for much if not most of the year.
- UWCD has seen no evidence that any attempt has been made by the Ashley National Forest to consider the social and political factors. In fact, it appears that they have avoided considering those factors altogether. We are convinced that had these factors been included, they would have clearly shown that these segments are not suitable. The current step is to assess the suitability of each of the segments previously determined to be eligible. This step

JE I DI

is to answer the two questions of "should the river be protected?" and if so "What is the best method of protection?". During this phase all social and political factors are to be considered.

Attached to this letter is that portion of the Utah Code Annotated which deals with the State's support for the addition of a river segment to the National Wild and Scenic Rivers System.(see attachment #1) The Section in the code is 63-38d-401(8). Among several other conditions this section states that the State's support will be withheld until (i) it is clearly demonstrated that water is present and flowing at all times; (ii) it is clearly demonstrated that the required water-related value is considered outstandingly remarkable within a region of comparison consisting of one of the three physiographic provinces in the state, and that the rationale and justification for the conclusions are disclosed; (iii) it is clearly demonstrated that the inclusion of each river segment is consistent with the plans and policies of the state and the county; and (iv) the effects of the addition upon the local and state economies, agricultural and industrial operations and interests, outdoor recreation, water rights, water quality, water resource planning, and access to and across river corridors in both upstream and downstream directions from the proposed river segment have been evaluated in detail by the relevant federal agency.

As we understand the Wild and Scenic Rivers legislation it is necessary to obtain the support of the State Legislature and the state's congressional delegation before submitting the segments to Congress for designation. Given that fact and the conditions set forth in Utah Law as cited above, not one of the segments being presented in this suitability phase will ever be considered for designation and as such are a waste of everyone's time to take forward. Several of the segments being considered only have water in them for a small part of the year and would therefore not qualify under the state law.

The state law states that the "water-related" value must be considered outstandingly remarkable. The tentative classification for several of the segments being considered is listed as "Scenic". The scenic values described in most of the segments has to do with the scenery outside of the river corridor of ¹/₄ mile on each side of the river and therefore are not "water related".

Very little coordination was done with either the state or the county to determine whether the inclusion of the segment is consistent with their plans and policies. We know of no efforts made to determine the effects of the addition of these segments on the local economies, agricultural and industrial operations and interests, water rights, water resource planning etc. The Forest Service has made no efforts to discuss UWCD's concerns regarding water rights and effects on water resource planning. In short, not one of the segments being presented in the suitability phase can meet all of the conditions as set forth in the state law and will therefore not obtain the support of the state. Why then is time and effort being wasted on them.

There are 11 suitability factors listed in Appendix E of the "Wild and Scenic River Review in the State of Utah" (Process and Criteria for Interagency Use) Published in July 1996. (see Attachment #2) Among those that would apply and could eliminate several of the segments under consideration for suitability are: "Land ownership and current uses", "Resources and uses enhanced, curtailed, and foreclosed", "Existing resource protection", "Other Federal Agency, local, tribal and state government, and general public support for acting to protect and manage the river", "Alternatives and impacts (on resources, uses, valid existing rights, etc.)", "Extent to which administration costs will be shared by local and state governments". Also attached is a separate list of 16 suitability factors obtained at the open house. (see attachment #3)

Each of the river segments located in Uintah County being considered in this suitability phase is addressed separately below. This is not an exhaustive list of objections but rather a representation of some of the reasons that we believe these segments are not suitable to be included in the National Wild and Scenic River system.

Once again the UWCD expresses concerns over the suitability of these proposed segments for inclusion as National Wild and Scenic Rivers. As stated previously most of these segments do not have water present and flowing at all times. Much of the water in those segments that do have water present and flowing at all times is regulated water from reservoirs higher in the river system. Those waters are stored and released to meet the legitimate water rights of irrigators and other water right holders lower in the system. Any re-regulation and/or interference with that water and the related water rights would have a detrimental if not devastating effect on the economy of the communities in the valleys below. Any change to the management of this water would affect the farming activities and the water resource management efforts in the area.

We appreciate the opportunity to comment and look forward to discussing our concerns further. We request that all of the segments being considered for suitability be removed from consideration as wild and scenic rivers.

Sincerely,

Scott Ruppe, General Manager

Herb Snyder, Vice Chairman

Gawain Snow, Chariman

Vernon Richens, Vice Chairman

Neldon Slaugh, Trustee

William Merkley, Trustee

Quentin Johnson, Trustee

Gale Rasmussen, Trustee

CC Kevin Elliot

Attachment # 1

63-38d-401 (8) The state planning coordinator shall recognize and promote the following findings in the preparation of any plans, policies, programs, processes, or desired outcomes relating to federal lands and natural resources on federal lands pursuant to this section:(a) the state's support for the addition of a river segment to the National Wild and Scenic Rivers System, 16 U.S.C. Sec. 1271 et seq., will be withheld until:

(i) it is clearly demonstrated that water is present and flowing at all times;
 (ii) it is clearly demonstrated that the required water-related value is considered outstandingly remarkable within a region of comparison consisting of one of the three physiographic provinces in the state, and that the rationale and justification for the conclusions are disclosed;

(iii) it is clearly demonstrated that the inclusion of each river segment is consistent with the plans and policies of the state and the county or counties where the river segment is located as those plans and policies are developed according to Subsection (3);

(iv) the effects of the addition upon the local and state economies, agricultural and industrial operations and interests, outdoor recreation, water rights, water quality, water resource planning, and access to and across river corridors in both upstream and downstream directions from the proposed river segment have been evaluated in detail by the relevant federal agency;

(v) it is clearly demonstrated that the provisions and terms of the process for review of potential additions have been applied in a consistent manner by all federal agencies;

(vi) the rationale and justification for the proposed addition, including a comparison with protections offered by other management tools, is clearly analyzed within the multiple-use mandate, and the results disclosed;

(vii) it is clearly demonstrated that the federal agency with management authority over the river segment, and which is proposing the segment for inclusion in the National Wild and Scenic River System will not use the actual or proposed designation as a basis to impose management standards outside of the federal land management plan;

(viii) it is clearly demonstrated that the terms and conditions of the federal land and resource management plan containing a recommendation for inclusion in the National Wild and Scenic River

System:

(A) evaluates all eligible river segments in the resource planning area completely and fully for suitability for inclusion in the National Wild and Scenic River System;

(B) does not suspend or terminate any studies for inclusion in the National Wild and Scenic River System at the eligibility phase;

(C) fully disclaims any interest in water rights for the recommended segment as a result of the adoption of the plan; and

(D) fully disclaims the use of the recommendation for inclusion in the National Wild and Scenic River System as a reason or rationale for an evaluation of impacts by proposals for projects upstream, downstream, or within the recommended segment;

(ix) it is clearly demonstrated that the agency with management authority over the river segment commits not to use an actual or proposed designation as a basis to impose Visual Resource

Management Class I or II management prescriptions that do not comply with the provisions of Subsection (8)(t); and

(x) it is clearly demonstrated that including the river segment and the terms and conditions for managing the river segment as part of the National Wild and Scenic River System will not prevent, reduce, impair, or otherwise interfere with:

(A) the state and its citizens' enjoyment of complete and exclusive water rights in and to the rivers of the state as determined by the laws of the state; or

(B) local, state, regional, or interstate water compacts to which the state or any county is a party;

(b) the conclusions of all studies related to potential additions to the National Wild and Scenic River System, 16 U.S.C. Sec. 1271 et seq., are submitted to the state for review and action by the Legislature and governor, and the results, in support of or in opposition to, are included in any planning documents or other proposals for addition and are forwarded to the United States Congress;

OSIATU

Attachment # 2

Appendix E Suitability Factors

Characteristics which do or do not make the area a worthy addition The suitability phase of the study evaluates whether the designation into the national system would be the best way to manage eligible rivers. As directed by the Act, the federal guidelines, and agency policy manuals, the following items should be addressed while considering whether a river is suitable for inclusion in the national system.

- Characteristics which do or do not make the area a worthy addition to the national system
- Landownership and current uses
- Resources and uses enhanced, curtailed and foreclosed
- Existing resource protection
- Other federal agency, local, tribal and state government, and general public support for acting to protect and manage the river
- Alternatives and impacts (on resources, uses, valid existing rights, ets.)
- Manageability to protect outstandingly remarkable values
- Feasibility and timeliness of designation
- Costs required for land/easement acquisition and corridor management
- Extent to which administration costs will be shared by local and state governments
- Other issues identified in the planning process

Attachment # 3

Suitability Factors for Wild and Scenic Rivers

What Factors are considered in the suitability evaluation and determination process?

Factors to consider include, but are not limited to:

- Landownership and land uses
- Existing and potential water resources development
- Existing and potential transportation, facilities, and other developments
- Existing and potential mineral and energy resource activities
- Existing grazing activities
- Existing and potential recreation activities
- Other existing and potential resource activities (e.g. :farming activities, current or potential vegetation management projects, recreation facilities or trail projects)
- Existing or potential special designations
- Socio-economic environment
- Current administration and funding needs if designated
- The extent to which the State or its political subdivisions might participate in the shared preservation and administration of the river, including costs
- The state/local government's ability to manage and protect the outstandingly remarkable values on non-federal lands
- Support or opposition to designation
- The consistency of designation with other agency plans, programs or policies and in meeting regional objectives
- Contribution to river system or basin integrity
- Demonstrated or potential commitment for public volunteers, partnerships, and/or stewardship commitments for management and/or funding of the river segment



MOUNTAINLAND

0127

ASSOCIATION OF GOVERNMENTS Serving Summit, Utah and Wasatch Cities & Counties

Utah NF Wild and Scenic River DEIS PO Box 162969 Sacramento, CA 95816-2969

February 13, 2008

RE: Comments on Utah NF Wild and Scenic River DEIS

To Whom it May Concern:

This letter is written as formal comment on the Utah NF Wild and Scenic River DEIS. Mountainland Association of Governments (MAG) represents the local governments in the three county area of Summit, Utah and Wasatch Counties.

At our January 24th, 2008, Executive Board meeting, the Board moved that the following comments be formally sent to the Forest Service regarding the Utah NF Wild and Scenic River DEIS.

The comments are:

- 1. The current protection and regulation of our rivers and creeks is adequate.
- 2. The current permitted access and use regulations must be maintained.
- 3. If segments are designated as wild and scenic, it will effect non-designated areas of the rivers and streams up and down stream from the designated segments.

Please include these comments in your document.

If you have any questions regarding these comments, please feel free to contact Wasatch County Councilmember Kendall Crittenden at 435-671-1303.

Sincerely.

Mayor Roger R. Keller, Chair Mountainland Association of Governments



Kane County Commission Daniel W. Hulet, Duke Cox, Mark W. Habbeshaw 76 North Main Kanab, Utah 84741 (435) 644-4901

UTOISE

February 14, 2008

To: USFS - utahnfwsdeis@fscomments.org

Re: Kane County's Wild and Scenic River System DEIS comments

Kane County appreciates the opportunity to participate in the Wild and Scenic River DEIS planning process for the National Forest System Lands in Utah and to present comments on wild and scenic river suitability within Kane County.

The County's comments will focus on three primary areas: 1. eligibility/suitability, 2. local property, water rights and economic impacts and, 3. local support.

The Interagency Wild and Scenic Rivers Coordinating Council stated that the purpose of the Wild and Scenic Rivers Act (Act), October 2, 1968, (Public Law 90-542) "was to preserve forever in a free-flowing condition some of the nation's most precious rivers." (Technical Report, "An Introduction to Wild and Scenic Rivers," 1998) The Act is primarily about determining the need to protect "the nation's most precious river" and the establishment of the protective management provisions necessary to preserve those river corridors.

Eligibility, Suitability and Protective Management

The Wild and Scenic Rivers Coordinating Council's Technical Report titled "The Wild & Scenic River Study Process," 1999, offers criteria and guidelines regarding wild and scenic designations. The County considers the USFS planning effort in light of the Council's report as discussed below.

Eligibility Requirements

To be eligible for designation, a river must be free-flowing and possess one or more ORVs. While the determination that a river contains ORVs is a professional judgment, it must be based on objective, scientific analysis. In addition, input from organizations and individuals familiar with river segment resources should be sought and documented as part of the process. Suitability may be arbitrary if based on casual opinion rather than objective scientific analysis.

The minimal data and analysis presented in documents to this point may not support suitability status regarding the North Fork of the Virgin River segment in Kane County. Was the North Fork of the Virgin River segment recommended for Wild and Scenic status by the public? Was local support or the lack of local support by the public and local governmental considered in the eligibility process?

In order to be assessed as outstandingly remarkable, a river-related value must be a unique, rare or exemplary feature that is significant at a comparative regional or national scale. The Counsel's report cited dictionary

1

definitions of the words "unique" and "rare" as indicating that such a value would be one that is a conspicuous example from among a number of similar values that are themselves uncommon or exemplary.

If the Colorado Plateau is the area of comparison the segments should considered as the best of the best compared to the 252 miles of river segments recommended for Congressional designation within the GSENM which is within close proximity to the USFS's eligible segments. Best of the best comparisons should also include comparisons to similar river segments in Zion National Park, The Glen Canon NRA and, of course, the Grand Canyon NP. The EIS should also consider the 165 miles of wild and scenic river designations proposed in the Washington County land bill along the North Fork Virgin River and its segments. No such comparisons were made in determining that additional segments are outstandingly remarkable, regionally significant, unique and rare in comparison to the plethora of such streams, creeks and rivers in the area. It would appear that not all of the hundreds of down cutting streams and creeks caused by the uplift of the Colorado Plateau could meet the minimum threshold requirements of the Wild and Scenic Act. To put it simply; how many short segments of down cutting streams and creeks within Kane County and the immediate area qualify as outstandingly remarkable, regionally significant, unique and rare? How many require protection since they are under no threat of river, stream or creek corridor development. Was it the intent of Congress in passing the Wild and Scenic Act to designate thousands of short stream and creek segments throughout the West as part of the Wild and Scenic River System, or was it congressional intent to protect only "some of the nation's most precious rivers?"

Suitability Requirements

The need for protection is the overriding purpose of the Wild and Scenic Act. The Council's report asks: "[s]hould the river's free-flowing character, water quality, and ORVs be protected, or are one or more of the other uses important enough to warrant doing otherwise? Will the river's free-flowing character, water quality, and ORVs be protected through designation? Is it the best method for protecting the river corridor? In answering these questions, the benefits and impacts of WSR designation must be evaluated, and alternative protection methods considered.

The North Fork of the Virgin River segment is within the USFS which currently has the management tools providing significant protection to water, resources, values, and lands even beyond the proposed WSR boundaries. The report also considered the benefits of a "systems approach" from managing an entire river or watershed, including the ability to design a holistic protection strategy in partnership with other agencies and the public. Is that systems approach realistic regarding the North Fork of the Virgin River segment? And, what would the impacts, both direct and cumulative, be with or without systems management?

The up gradient river segments from Zion NP are protected by WSA status, USFS management and the *Zion National Park Water Rights Settlement Agreement*. Planning should consider through analysis and alternative development whether additional WSR protection is necessary in light of current protection. The Technical Report asks "Is there demonstrated commitment to protect the river by any nonfederal entities who may be partially responsible for implementing protective management? As addressed in these comments such commitment does not exist and adequate management protection may already be in place.

Protective Management

The report compares and contrasts the interim protection afforded congressionally authorized and agencyidentified study rivers under Sections 5(a) and 5(d)(1). A river authorized for study by Congress receives

UT0156

statutory protection under Section 7(b), water resources projects: 8(b), land disposition: and 9(b), mining and mineral leasing. However, a river identified for study through agency planning process is **not** protected under the Act. Rather, protection of its free-flow, water quality, and ORVs occurs through other agency authorities.

Kane County Proposed Segment

North Fork Virgin River

The segment is proposed as "wild." If it is ultimately included in the W&S River System it may be more General Concerns Regarding Local Impacts

A review of the Act and other federal documents relating to Wild and Scenic River designations raises serious concerns regarding potential local impacts likely to result from W&S designations. For example, designated rivers running through local jurisdictions could lead to condemnation if local zoning does not conform to the purposes of the Act. The Act provides that the Secretary shall issue guidelines specifying standards for local zoning ordinances consistent with the Act. Private lands within the river area must be evaluated for compatibility with the Act. Activities which would degrade existing water qualities would be abated. No explicit standards or guidelines exist leaving management decisions to local manager's judgment. New building on private property may be required to be similar in scale and location to pre-existing structures. Instream flow studies may identify limits of acceptable flow and water quality changes. These factors could threaten state water rights use. In fact, Kane County, Garfield County and the Kane County Water Conservancy District are currently litigating GSENM restrictions regarding the beneficial use of state water rights. While incentive carrots are emphasized restrictive regulations and regulatory action may be, and often are, employed if the carrot is deemed unsuccessful.

Protection measures that can be employed include land use regulations (e.g., flood plain zoning) critical areas protection laws (e.g., wetlands protection laws), physical barriers to development, and conservation ownership. Private and state lands can be acquired through purchase, exchange or federal condemnation in order to protect the river area. The goals of river area management are protection, non-degradation and the enhancement of values.

The Federal Energy Regulatory Commission which licenses non-federal hydroelectric projects is not allowed to license projects "affecting wild and scenic rivers." Other federal agencies may not assist with projects which would have a direct and adverse effect on the "values" for which a river was designated.

While the USFS contends that no off segment impact would likely occur, water-related projects proposed outside the segment could be precluded if they would invade or unreasonably diminish scenic or recreational values within the designated segment. Planning could restrict future uses of forest lands outside the segment if local forest management deems the use of state water rights or other projects potentially impact wild and scenic values within the segment. This condition creates economic and property rights issues that should be fully addressed prior to suitability determinations.

There is no guarantee or even an assurance that these protection and enhancement goals will not restrict future uses of federal, state and private properties off the designated river segment. Private water rights issued and regulated under provisions of state law could be threatened within the designated segment as well as up stream or down stream of the segment. Local economic impacts resulting from designations must be

3

UTE 156

thoroughly analyzed prior to suitability determinations. The Act and planning documents refer to condemnation, acquisition and exchange of private and state lands. These provisions contrast with the County's policy of no net loss of acreage, which is based on an extremely low percentage of private land contrasted with an extremely high percentage of federal land within

the county, it does not address the potential conflict the issue raises. This issue should be fully addressed prior to suitability designations.

Virgin River Drainage Area Agreement

The Zion National Park Water Rights Settlement Agreement (Agreement) was signed by Bruce Babbitt, Secretary of the Interior on December 4, 1996. The agreement addresses future water resource development above Zion National Park, specifically including Deep Creek, Upper North Fork Virgin River, Orderville Canyon, Clear Creek, East Fork Virgin River, and Shunes Hollow, among others. The Washington County Water Conservancy District agreed to abandon two major reservoir sites; one on the North Fork Virgin River and one on the East Fork Virgin River in the Barracks area of the Parunuweap Canyon. The agreement establishes terms and conditions for reservoir development, flood control structures and ground water protection zones up stream of the Park, specifically including the North Fork Virgin River and the East Fork Virgin River. The Agreement as a legally binding document allows, subject to limitations, new diversions and depletions within the river segments proposed for wild and scenic river designation in this planning effort. The Agreement should be analyzed as part of the eligibility/suitability process and it should be legally reviewed as to potential constraints limiting eligibility/suitability regarding affected segments.

Letters considered by Kane County during recent BLM W&S Planning

The County, during recent BLM W&S planning, received four letters opposing local support of wild and scenic river designations.

The town of Fredonia submitted a letter advising that the town was "diametrically opposed" to further designation of Cottonwood Canyon, Water Canyon, North Fork Indian Canyon or South Fork Indian Canyon.

Attorney Thomas J. Bayles, representing Split Rock Inc. and its various affiliates owning or controlling a few thousand acres of land in Kane County, expressed concern for interim management restrictions, impacts to up stream development and private property impacts. Mr. Bayles pointed out the fact that no nominations from the public were received, the lack of notice to private land owners adjacent to proposed segments, current protection provided under WSA and ACEC provisions, consideration of private property historic and current good stewardship practices and down stream impacts to existing contract rights involving planned development of private property upstream of proposed segments.

Michael E. Noel, Executive Director of the Kane County Water Conservancy District, expressed concern about the potential impacts of wild and scenic river designations throughout the county as they could significantly impact water development county-wide. The Cove Reservoir is scheduled to be built south of Orderville to be supplied by water from the East Fork Virgin River as well as several other East Fork projects allowed by the *Zion National Park Water Rights Settlement Agreement*. The District has been approached to assist in water development within the Paria River drainage up stream of the proposed Paria River wild segment. The District advised that it should be a direct partner in any planning designation affecting water use in Kane County. The District advised that current resource protections were adequate to protect the

4

values ascribed in the Wild and Scenic Act. The District stressed the point that the Zion NP Agreement settled water development up gradient from Zion NP and mitigates the need for additional protection measures for those affected rivers.

Ray Spencer, representing the East Zion Special Service District, pointed out that the District provides water and wastewater service to the area east of Zion NP, including segments on the North Fork Virgin River, East Fork Virgin River, Orderville Gulch, Bob Creek, Meadow Creek, Mineral Gulch and Deep Creek. The District specifically objected to the proposed designations of these watercourses. The District proposed that it's Capital Facilities Plan should be considered during this planning process. The District raised the issue that "[t]he setting of additional restrictions on water use up gradient from the Park is probably in violation of [*The Zion National Park Water Rights Settlement Agreement*]." The District also pointed out that local segments appear to be of low priority with respect to Section 4(a) of the Act and that the Draft Evaluation Report did not specify the criteria or documentation supporting the proposed river segments as perennial and free-flowing.

Previous Kane County Process in BLM W&S Planning

The County vetted the issues of river segment suitability and local support for Wild and Scenic River designations through the Kane County Resource Development Committee. Members of the Committee participated in field trips with the BLM to segments proposed as suitable and studied documents related to the Wild and Scenic River Act. Byard Kershaw, a Resource Committee member, developed a power point presentation consisting of photographs and maps with GPS information that was obtained during the field trips. The power point was subsequently presented to the Resource Committee. The Committee approved a motion recommending that the Kane County Commission NOT support any Wild and Scenic River designations in Kane County by a vote of eight to one.

The County Commission considered the issue in a public commission meeting attended by BLM and the public. The Resource Committee power point was presented during the public meeting. Three attorneys Edward Robinson, Thomas Bales and Rick Hafen (by phone) participated in the meeting. All three attorneys, representing several clients, strongly opposed local support for any designated river segments in the county. The attorneys also objected to certain aspects of the process. The Commission subsequently approved a motion accepting the Resource Committee's recommendation to NOT provide local support for any Wild and Scenic river designations in Kane County. The lack of local support for river designations in the BLM process as well as the lack of State and local support in the 1997 Memorandum of Understanding process must be fully considered prior to suitability decisions.

Given this recent policy development regarding W&S segment designations in BLM planning it is unlikely that Kane County would provide any level of support for the North Fork of the Virgin River as a congressionally designated "wild" river.

All of the issues and points raised in this comment letter should be fully considered and analyzed during the suitability DEIS process.

Respectfully submitted,

(via email) Mark W. Habbeshaw

UTDISG

Kane County Commission

RECEIVED 02/15/2008 09:57 3077775535 9164566724 HSE OF REP.





Representative Allen M. Jaggi Wyoming House of Representatives

February 15, 2008 U.S. Department of Agriculture, Forest Service Wasatch-Cache National Forests

To Whom It May Concern:

I am writing as a citizen of Bridger Valley, former wilderness ranger for the USFS in the Mt.View Ranger District, and now as a Wyoming legislator House District #18.

I am very concerned about your wanting to designate the streams of the Uinta Mountains as wild and scenic.

For all the years up to now, the streams have been in very good shape with all the uses, municipal, irrigation, livestock, wildlife, timber harvest, all kinds of recreation uses, and just esthetic enjoyment. Now after all these years the USFS are looking at the possibility of classifying them as wild and scenic.

I strongly oppose the designating the streams in the Uinta Mountains as wild and scenic and alternative #2.

Sincerely,

Representative Allen M. Jaggi House District #18

Included is Representative Owen Petersen

OWEN Peterse

Committees:

Resources

Education Travel, Recreasion, Wildlife and Cultural

BRIDGER VALLEY WATER CONSERVANCY DISTRICT P.O. BOX 177 MOUNTAIN VIEW, WYOMING 82939 782-3210

USDA Forest Service Wasatch-Cache National Forests

Subject: Comments on the Utah NF wild and Scenic River DEIS

To Whom It May Concern:

Enclosed in this letter are Bridger Valley Water Conservancy District's comments and concerns regarding the possibility of river segments within the drainage area of our project on the north slope of the Uinta Mountains in the Wasatch National Forest being recommended to Congress for inclusion in the WSR system.

Bridger Valley Water Conservancy District has been involved for over seventy five years and formally organized for nearly the last fifty years. We spearheaded and continue to cooperate with other agencies in the use and management of the Blacksfork and Smithsfork rivers and their tributaries. A storage reservoir was completed on Blacksfork river (Meeks Cabin Dam and Reservoir) in 1971 and another on Smithsfork river (Stateline Dam and Reservoir) in 1981. All the water in both rivers is entirely appropriated in Wyoming although the headwaters of both streams begin in Utah, and more specifically in the Wasatch National Forest.

We strongly object to the inclusion of any portion of these two rivers and their tributaries for the following reasons:

1. Our primary objection and concern is our operation of required early warning sites above the storage facilities in upper headwaters of Blacksfork River. These sites were installed, at considerable cost, to comply with the Safety of Dams Act and are of vital importance for public safety in the operation of the project. Constant access is required by the road along the river in the narrow valleys. Proper maintenance is required as these are monitored constantly by the National Weather Service. These sites are operated under written mutual agreement of the District, U.S. Bureau of Reclamation, and USFS. Wild rivers standards would prohibit their ability to be operated.

2. Any additional upstream regulation and restrictions would eventually become the controlling factor of the downstream use. The District is always striving to maintain and care for the river systems as it is the life-blood of Bridger Valley. We advocate properly managed grazing, selective timber harvest, and maintaining forest health to reduce the ravages of fire and the resulting erosion and silting to the river by the loss of ground cover. The overregulation and excessive restrictions of the WSRA prevents any common sense guardianship of the forest and the entire river system.

Comments

UTD185.

From:	nmadsen@mail.manti.com
Posted At:	Friday, February 15, 2008 9:46 AM
Conversation:	Opposition to
Posted To:	utahnfwsdeis@fscomments.org

Subject:

Opposition to...

I am opposed to the designation of Upper Fish Creek and Gooseberry Creek as a scenic river and the porition of Fish Creek below Gooseberry Creek as a recreational river under the Wild and Scenic River Ast. This would impede area watershed management. The "outstanding remarkable value" is not jeopradizd by the existing forest plan. Management issues are best done by those who cherish this area. Consider how small the creeks are. They hardy can be considered "wild rivers". Please consider the blow that a designation under WSRA would weild to our much needed Narrows Project.

Thank you for your consideration. Mayor Natasha Madsen



Public Lands Department

Ray Petersen, Administrator

February 15, 2008

RECEIVED FEB 1 9 2000

Utah NF Wild and Scenic River DEIS P.O. Box 162969 Sacramento, CA 95816-2969

HOWARD SARGENT FOREST SUPERVISOR Manti-La Sal National Forest 599 West Price River Dr. Price, Utah 84501

Re: Wild and Scenic River Suitability Study, Draft Environmental Impact Statement

Emery County appreciates the opportunity to comment on this Draft Environmental Impact Statement (DEIS) and participate in determining the suitability of designation of streams in Emery County to the National Wild and Scenic River system. The following comments are made with the intent that they be included in the administrative record and are helpful in making the best recommendation for designation.

Emery County believes the best action is to not recommend either of the eligible segments in Emery County for designation. We support the Preferred Alternative (Alternative 3) and ask that the Forest Service team choose the alternative for the Final Environmental Impact Statement (FEIS).

According to the DEIS, "The purpose of the suitability study is to document the Forest Service's analysis and conclusions as to whether an eligible river is a worthy addition to the National System." We believe the Suitability Evaluation Report in Appendix A of the DEIS provides ample information to conclude that Huntington Creek and the Lower Left Fork of Huntington Creek should not be considered worthy additions to the National System. Further, many of the suitability factors taken from the Wild and Scenic Rivers Act (sections 4(a) and 5(c) and referenced on page 1-4 have been addressed by Emery County and be reiterated in these comments:

1. Characteristics which do or do not make the area a worthy addition to the National System.

Huntington Canyon is a transportation corridor. State Road 31 overwhelmingly dominates the canyon from power plant diversion to where the highway leaves the canyon near Electric Lake. Within the portion on USFS lands, the creek is never more than six hundred feet away from the highway and for most of the segment it is much closer. In some areas, in fact, the creek is directly below the guard rail. Under these circumstances, how can recreation and scenic values be outstandingly remarkable?

E MERY COUNTY SR-31 Crosses Huntington Creek a number of times in this segment. From Left Hand Fork to Electric Lake alone there are a dozen crossings. These crossings are significant for two reasons when considering the suitability of WSR designation. The mere presence of the concrete structures capped with the asphalt highway and typically delineated with signing, guardrail and other "roadway hardware" again eliminates outstandingly remarkable values. Secondly, the concrete box culverts, as well as gabion and guardrail structures require maintenance and eventual replacement. Such road maintenance activities will require maintenance activity within the waterway. WSR designation could make timely maintenance difficult or even unlikely. Public safety would be compromised. Currently some of the gabion/guardrail structures are overdue for maintenance. 1

The outstandingly remarkable values which make the Lower Left Fork segment eligible for inclusion are not of national significance. The segment is about 5 miles long, includes a Forest Service Campground at the lower end and the Left Hand Fork, National Recreation Trail lies within the entire length of the segment. The nominated segment is similar to many streams on the Manti-LaSal and in the West, and as such is not outstandingly remarkable.

Huntington Cleveland Irrigation Company (HCIC) operates six storage reservoirs in the Left Hand Fork drainage. The release of water from the reservoirs completely regulates the flow of water through the corridor. HCIC is also considering construction of another reservoir facility in the lower canyon. The relationship of water flowing in Huntington Creek and other nearby streams is explained in the document which was previously submitted. That report demonstrates that Left Hand Fork of Huntington Creek and Huntington Creek are part of a water delivery system, which meets the agricultural, industrial and municipal needs of communities within Emery County. The water flow in Lower Left Fork of Huntington Creek is manipulated and regulated from top to bottom.2

Coalbed methane gas has been produced commercially for just over a decade in Utah. During this period production has grown dramatically, reaching over 100 billion cubic feet (Bcf) in 2002 alone. The cumulative production from the four principle fields stands at 412 Bcf. So far, production is limited to a relatively small area at the southwest edge of the Uinta Basin and the eastern slope of the Wasatch Plateau in Carbon and Emery Counties. However, significant coal deposits exist across many other parts of the region. Most of these have good potential for coalbed methane development, but are yet untested.

Presently, XTO Corporation has natural gas wells on both sides of Huntington Creek. Associated with these wells are natural gas and water gathering lines, power lines, and other wellhead equipment needed for production. The company has plans to expand development for natural gas production in the Huntington Canyon area. New wells have either already been permitted or are in the process of being permitted. These new wells would require the construction of additional gathering and power lines. Current and planned gathering or flow lines run parallel to the creek and cross the creek at different locations. Without the planned expansion, there would be lost revenues from potential wells and lost investment in leases. Existing facilities could be affected if

2. Previously submitted document addressed to Catherine Kahlow and Alice Carlton, dated June 25, 2007.

881071

additional development and production does not occur. The flow lines downstream of the development in Huntington Canyon have been sized to handle additional volumes in anticipation of future production. It is expected that some cost would be recovered from new wells added to the gathering system. If no new wells were drilled, the cost would be shared by fewer wells possibly causing premature abandonment.

2. The current status of land ownership and use in the area.

The 5.65 miles from the Huntington Power Plant inlet to the National Forest System boundary is privately and publicly owned with a short section managed by the BLM. These parcels of land (including a $\frac{1}{2}$ -mile buffer zone on either side of the river corridor) are owned by the following entities:

PacifiCorp (UP&L Co.) One Utah Center Suite 2100 201 South Main Salt Lake City, UT 84111-0021

US Department of the Interior Bureau of Land Management (BLM) 324 South State St. Suite 301 Salt Lake City, UT 84111-2303

Nevada Electric Investment Co. P.O. Box 230 Las Vegas, NV 89151

State of Utah School and Institutional Trust Lands Administration (SITLA)

The Malcolm McKinnon Estate Zion's First National Bank Trustee Salt Lake City, Utah 84111 Emery County 75 East Main Street Castle Dale, UT 84513

Dick N. & Guinevere A. Nielson C/o Kristie N. Ligon 4819 Mandel St. Houston, TX 77006

C.O.P. Coal Development Corp. 3753 South State Salt Lake City, UT 84115

Huntington Haven LTD Land Co. Von S. Pratt M.D. P.O. Box 879 Gunnison, UT 84634

Mike H. Carson 1625 N. Freedom Blvd. Provo, UT 84604

Steven E. and Lezlee C. Jones 555 E. 4450 N. Provo, UT 84604

David G. and Julie G. Robinson 2368 Parley's Circle

Salt Lake City, UT 84109

3. The reasonably foreseeable potential uses of the land and water that would be enhanced, foreclosed, or curtailed if the area were included in the National System.

Water Resources Development – Water resources and their development are the lifeblood of Emery County. The annual precipitation rate in the valley, where the population is concentrated, is about eight inches. This places the area in a semi-arid climate classification. It becomes obvious that supplemental water resources must come from somewhere else. The solution has been diversions from streams that originate on the Wasatch Plateau and from Huntington Creek. Annual precipitation at the higher elevations is about 25 inches, most of which is in the form of snow. Irreversible commitments or restrictions to water use could be costly and prevent the fulfillment of basic community survival and development needs.

Over-Appropriation of Existing Water Supplies

Much of the west Colorado River Basin is over-appropriated and, as a result, late season shortages exist in many of the agricultural areas. The San Rafael River, which is intricately tied to Huntington Creek, is the most over-appropriated drainage in the Basin.

Table 2. Perfected water rights versus the yields of the major drainages within the West Colorado River Basin (p. 288 of the Suitability Report in Appendix A) shows that the water yield of the San Rafael River Basin is 233,000 acre feet whereas the perfected water rights amount to 308,131 acre feet.

The economy and communities on the Huntington Creek drainage depends upon the regulation of limited water resources. Upstream flow regulation is constant except during brief periods of spring runoff when flows from tributaries below the reservoirs exceed the capabilities of the down stream users to utilize the water. During summer months, the flows from upstream storage reservoirs are regulated to meet the demands of industrial, agricultural, and municipal users. During the spring and winter months, storage reservoirs are filled and flows are reduced to meet demands of industrial, municipal, and stock water users. Records from the past few years substantiate the regulated uses. The average annual flow in Huntington Creek is about 51,000 acre-foot (Utah State Engineer's Office). Flows and diversions over the last few years are included in Tables 3, Flows and Diversions in Huntington Creek, and 4 Flows in Huntington Creek during 1991, p. 288 Suitability Report, Appendix A.

It is impossible to consider management of Huntington Creek and its tributaries as an isolated river segment. The design of water storage facilities, delivery systems (canals and pipelines), and the water demand of the two coal-fired power plants (Hunter and Huntington) has created a system that incorporates all of the San Rafael River system. The depletion of stored water in Electric Lake and the subsequent leasing of water from Huntington/Cleveland Irrigation Company members have, in effect, placed water that will be used by the power company in the four reservoirs on the Left Fork of Huntington Creek and in Joes Valley Reservoir on Cottonwood Creek. These transactions also affect the value and use of water stored in

Millsite Reservoir on Ferron Creek.

Five privately owned reservoirs impound water at the head of Huntington drainage. Several smaller manmade earth and dam reservoirs currently exist or have existed in the area. Through a series of canals and diversions, water from the top of this drainage can be diverted to Carbon, Emery, or Sanpete Counties.

Huntington Cleveland Irrigation Company has multiple diversions for industrial, municipal, and agricultural use. Additionally, in scoping comments, the Utah Division of Water Resources identified two potential water developments upstream from the eligible segment. Russell Site (T14S R06E Section 24, 121 ft high, 3,325 ac-ft capacity). This site is located downstream of Electric Lake on the studied Huntington Creek Wild and Scenic River segment.

Electric Lake has been leaking into the nearby coal mines and may have to be replaced or supplemented in the future if leaks cannot be plugged. Millset Creek (T13S R06E Section 27, 69 ft high, 1,060 ac-ft capacity). USBR site just upstream of Electric Lake and the Huntington Creek Wild and Scenic River segment. The State Engineer performed preliminary design and cost estimates.

From 1974 through the present, flows in Huntington Creek have been artificially regulated to the point that what is now considered "normal" flow is actually a reflection of how PacifiCorp has operated the Huntington Power Plant. Prior to the creation of Electric Lake, flows were between 4 and 6 cubic feet per second (cfs). Since that time, PacifiCorp has been permitted to change flows to between 12 and 15 cfs. In 2003, however, an extended drought combined with the unforeseen loss of water from Electric Lake required flows to be reduced to 40 percent of the new "normal" levels. This was done in cooperation and with permission from the Forest Service. Until the water loss and drought issues are remedied, this flexibility to control river flow is essential for PacifiCorp to maintain its operations.

At one time, a small hydroelectric generator was installed at the base of Electric Lake Dam and has since been decommissioned. Although there are no current plans for using Huntington River for hydroelectric generation, future economic conditions or technological advances could make that option viable or necessary.

A future impoundment along Huntington Creek is actively being sought by the Huntington Cleveland Irrigation Company in order to better control, distribute, and preserve water for its owners. Engineering studies have been completed on one reservoir site, and others are currently being considered. Although any potential impoundment likely would be below the stretch of river currently under consideration, WSR status upstream could have a direct impact on the value and use of water shares administered by Huntington Cleveland Irrigation Company. PacifiCorp has no immediate plans to construct future impoundments along Huntington Creek. However, because of the current water loss at Electric Lake, it is not possible to predict with certainty what actions PacifiCorp may need to take in the future to secure a long-term water source for the Huntington Power Plant.

Castle Valley Special Service District and North Emery Water Users Special District currently have water transmission lines and springs that are used for culinary water supply and transmission in the Huntington Canyon area. Some of these springs and lines have been in place and used by Huntington City since the mid 1920s. These lines run through Huntington Canyon and terminate at the springs located in Rilda, Big Bear, Little Bear, and Tie Fork Canyons. In addition, a surface

UT0188

water treatment plant is being constructed to use water diverted from Huntington Creek. These springs and lines are important to North Emery, and the communities of Huntington, Cleveland, Lawrence, and Elmo. They provide the only source of drinking water for these communities. Future growth in these communities will require new structures and upgrades of these facilities.

The ability to transfer and sell water rights during drought years is especially critical. Power generating plants, which distribute power throughout western states, are dependent on water and the ability to purchase water from others. An extended drought combined with unforeseen loss of water from Electric Lake has required flexibility for river flows which are essential for PacifiCorp to maintain its power generating operations. WSR designation could impact the potential of federally assisted water resource development projects.

Salinity projects are being developed in the area with the goal of reducing salinity in the Colorado River by providing pressurized water delivery systems to local agricultural users. These systems will significantly reduce water loss from seepage, evaporation and over-application. Salinity projects are typically federally subsidized. Without that subsidy, local farmers are unlikely to pursue widespread use of these systems. To date \$28.6 million has been funded, with additional projects in various stages of planning or implementation (see appendix B).

PacifiCorp "has investigated construction of a lower site reservoir to better regulate water from this drainage. This has been suggested as one of several ways to obtain additional water supplies for a possible fourth unit at the Hunter power plant. This would indicate keeping open the possibility of future impoundments and making certain that WSR planning does not foreclose that possibility," (David Sharp, PacifiCorp, July 11, 2003).

Although water is over appropriated, the flows are regulated to maintain an instream flow for the Blue Ribbon Fishery. 3

There is a real possibility that reasonable, foreseeable uses could be curtailed should the river segments be included in the national system.

5. The extent to which the agency proposes that administration of the river, including the costs thereof, be shared by state and local agencies.

Emery County will not consider sharing in costs associated with the administration of any stream segment added to the national system.

6. The estimated cost to the United States of acquiring necessary lands and interests in land and of administering the area should it be added to the National System.

Unable to find any cost estimates for acquiring lands adjacent to Huntington Creek. Two landowners are power generating companies, another is a coal company. The State of Utah and Emery County are also landowners. Of these landowners, it is unlikely the United States would find willing sellers for the purpose of managing Huntington Creek as a Wild and Scenic River system.

7. A determination of the degree to which the state or its political subdivisions might participate in the preservation and administration of the river should it be proposed for inclusion in the National System.

SBIOT,

Page 301 of the Suitability report states:

Local, county and state governments have indicated their disapproval of designation of Huntington Creek as a Wild and Scenic River and their disinterest in any involvement in any management partnerships or funding.

Emery County believes there is only one reasonable conclusion to be drawn from the Suitability Evaluation Report. The reasonable recommendation should be to not include Huntington Creek or Lower Left Fork of Huntington Creek for inclusion in the National Wild and Scenic River System.

In conclusion, Emery County commends the Forest Service for the thoroughness of the Suitability Evaluation Reports of the Huntington Creek and Lower Left Fork of Huntington Creek. Emery County concurs with the facts of these reports. Additionally, Emery County supports Alternative 3, the Preferred Alternative, and requests that this Alternative be selected as the Final EIS.

Respectfully,

Ray D. Petersen Emery County Public Lands Administrator

cc. John Harja Utah Public Lands Policy Coordination 7. A determination of the degree to which the state or its political subdivisions might participate in the preservation and administration of the river should it be proposed for inclusion in the National System.

NTALRA

Page 301 of the Suitability report states:

Local, county and state governments have indicated their disapproval of designation of Huntington Creek as a Wild and Scenic River and their disinterest in any involvement in any management partnerships or funding.

Emery County believes there is only one reasonable conclusion to be drawn from the Suitability Evaluation Report. The reasonable recommendation should be to not include Huntington Creek or Lower Left Fork of Huntington Creek for inclusion in the National Wild and Scenic River System.

In conclusion, Emery County commends the Forest Service for the thoroughness of the Suitability Evaluation Reports of the Huntington Creek and Lower Left Fork of Huntington Creek. Emery County concurs with the facts of these reports. Additionally, Emery County supports Alternative 3, the Preferred Alternative, and requests that this Alternative be selected as the Final EIS.

Respectfully,

Ray D. Petersen Emery County Public Lands Administrator

cc. John Harja Utah Public Lands Policy Coordination Office

IJTD200



State of Utah

JON M. HUNTSMAN, JR. Governor

GARY R. HERBERT Lieutenant Governor Office of the Governor PUBLIC LANDS POLICY COORDINATION

JOHN HARJA Director

February 15, 2008

Utah National Forest Wild and Scenic River, DEIS P. O. Box 162969 Sacramento, California 95816-2969

SUBJECT: Draft Environmental Impact Statement: Wild and Scenic River Suitability Study for National Forest System Lands in Utah

To Whom It May Concern:

The State of Utah appreciates the opportunity to work with the U.S. Forest Service as a formal cooperating agency in the preparation of the *Draft Environmental Impact Statement: Wild and Scenic River Suitability Study for National Forest System Lands in Utah.* The state firmly believes that cooperation between the various landowners and regulatory agencies will lead to the best possible final product. The state recognizes and appreciates the considerable investment of time the Forest Service has made in assessing segment eligibility and the consequences of designation. The state's expectation is that this cooperative relationship will continue and that any resulting designation recommendation will be both well-reasoned and well-formulated. An important part of this process will be ensuring that segments found suitable are consistent with state and local plans, policies, and laws, to the maximum extent possible.

The Public Lands Policy Coordination Office (PLPCO) is tasked by state law to ensure that the positions of the state and its political subdivisions are considered in the development of public lands policy. To this end, PLPCO collected, reviewed and coordinated input from various state agencies and prepared these comments on behalf of the state. We encourage the Forest Service to also fully consider comments submitted by local governments.

The comments and concerns provided below are offered in the spirit of cooperation. The state recognizes this is but one step in a dynamic process that will continue into the future, and reserves the right to supplement these comments as necessary. The state looks forward to resolution of these issues as a cooperating agency through the preparation of the Final EIS and possible congressional recommendations.

Prerequisites to State Support:

Utah law establishes prerequisites for state support of a Wild and Scenic designation, and directs that the Forest Service ensure appropriate information is

developed, disclosed, and used as part of the WSR evaluation process. *See* Utah Code §63-38d-401(8)(a) thru (b). The law indicates, among other things, that river segments proposed for inclusion in the NWSRS should contain water at all times and possess an outstandingly remarkable value which is significant within a physiographic regional context, and that studies of the effects of designation on uses within the river corridor, as well as upstream and downstream from the corridor, are analyzed and disclosed.

The state is concerned that the evaluation process lost sight of the original intent of the term "outstandingly remarkable." The state believes the final analysis must demonstrate that the *segment* is outstanding within its region, not just that it contains outstanding values. This should be considered as the Forest Service decides whether designation is appropriate, or whether the associated outstanding value can be protected with other management provisions, such as the normal provisions of forest management plans.

While the state is committed to exploring segments of rivers that may qualify for inclusion in the Wild and Scenic River System, the state balances this commitment against concerns that designation of river segments as components of the System may jeopardize the ability of local communities, industry, farmers, Indian tribes, and other water users to appropriate and develop water, and to get change applications approved in order to meet their future water needs. Specifically, the state is concerned that Wild & Scenic River designations may, among other possibilities:

- 1. Limit the ability of communities to develop water needed for future growth;
- 2. Limit industrial growth including oil, gas, and mineral development;
- 3. Limit the use of water for current and future agricultural needs;
- 4. Reduce funding to the Colorado River Salinity Control Program, or affect agreements already in place for the Endangered Fishes Recovery Program.

Reserved Water Rights:

While federal reserved water rights are not established prior to Congressional designation, stream reaches found suitable are often managed as if they were designated. This manage-as-if-designated approach has the potential to cause managers to believe a *de facto* federal reserved water right exists for those reaches, and thereby impact the future management and utilization of valid existing water rights. No federal reserved water right can be created until Congress acts to designate river segments as components of the National Wild and Scenic River System. The state believes that the suitability determination phase is the proper time to begin negotiations concerning the extent of any future federal reserved water rights.

1)TN200

Protections offered by other management tools:

Forest Service direction indicates that the suitability determination will assess whether "designation is the best method for protecting the river corridor? In answering these questions, the benefits and impact of wild and scenic river designation must be evaluated and alternative protection methods considered." FSH 1909.12 at § 82.4. Similarly, under state statute, support for designation is contingent upon a comparison of protections afforded by other management tools and evaluation of consistency with the Forest Service's multiple-use mandate. *See* Utah Code § 63-38d-401(8)(a)(vi).

The DEIS and Suitability Evaluation Reports for individual segments discuss existing management requirements and their impact on the identified Outstandingly Remarkable Value. They do not, however, discuss whether designation would afford any additional protection or enhance the ORV. Moreover, the overall difference between designation and existing protections is uncertain where an eligible segment flows through multiple management prescriptions. For example, some segments are partially contained in congressionally designated wilderness but flow onto lands with less stringent protections. Where this occurs, the DEIS generally does not discuss how protections vary across boundaries, or whether designation meaningfully enhances protection. We encourage the Forest Service to expand this discussion.

Outstandingly Remarkable Values in Context:

The DEIS does not adequately or consistently assess whether ORVs are extraordinary when compared to other, similarly situated rivers. As stated in the Land Management Planning Handbook:

In order to be assessed as outstandingly remarkable, a river-related value must be a unique, rare, or exemplary feature that is significant at a comparative regional or national scale. A river-related value would be a conspicuous example of that value from a number of similar examples that are themselves uncommon or extraordinary.

FSH 1909.12 – Land Management Planning Handbook Chapter 80 – Wild and Scenic River Evaluation at § 82.14 (Jan. 31, 2006).

The State of Utah applies a similar standard in determining whether to support segment designation. Under Utah law, state support for Wild and Scenic designation will be withheld where the federal agency fails to clearly demonstrate "that the required water-related value is considered outstandingly remarkable within a region of comparison consisting of one of the three physiographic provinces of the state, and that the rationale and justification for the conclusions are disclosed." Utah Code § 63-38d-401(8)(a)(ii). The same requirement is contained in *Wild and Scenic River Review in the State of Utah*, *Process and Criteria for Interagency Use*, 5 (June 1996)("Resources should be at least regionally significant . . . a region should be explicitly delineated so that the significance of the rivers under review can be compared against others in the region").

3

The DEIS lacks the contextual information needed to assess satisfaction of these requirements. The DEIS does not identify the region of comparison or discuss whether eligible segments are "conspicuous examples of that value from a number of similar examples that are themselves uncommon or extraordinary." FSH 1919.12 at § 82.14. At a minimum, the DEIS should identify the region of comparison for the ORV(s) applicable to each segment and describe benchmark stream types for each physiographic region, comparing each eligible segment against the benchmark in order to demonstrate that recommended segments are indeed outstandingly remarkable when compared to other segments within the region. The Dixie, Fishlake, and Manti-La Sal National Forests published maps of the "Region of Comparison" for each major ORV class on their web sites. Similar information should be provided for each National Forest and addressed in the EIS.

170200

Interim Management:

For identified eligible segments, the Forest Service should specifically identify the statutory authority for imposing interim protection. According to Forest Service Handbook direction, only congressionally identified study rivers receive statutory protections. FSH 1902.12, at § 82.51. "Protection of Forest Service identified study rivers ([segments identified under] sec. 5(d)(1) of the act) derives from other existing authorities (such as the Clean Water Act, the Endangered Species Act, and the Archaeological Resources Protection Act)." *Id.*

Accordingly, the eligible segments identified by the Forest Service are dependent upon separate statutory authority for their protection and the Forest Service should not assume blanket interim protection. Instead, the Forest Service should specifically identify the statutory authority for interim protection of each eligible river segment. This information, specific to each eligible segment, should be included in the Final EIS.

We also note that all action alternatives include Forest Plan amendments to impose interim protection on all segments determined suitable and proposed for designation. Such amendments may exceed the scope of the purpose and need for the proposed action. Moreover, the analysis contained in the DEIS does not demonstrate a compelling need for interim protection. Both issues should be resolved before release of the Final EIS.

Transportation:

Suitability recommendations should not impede the state's ability to meet transportation needs. The Department of Transportation must be able to maintain transportation system safety, increase or expand road and bridge rights of way, and construct and maintain facilities therein. This is especially important for transportation facilities that are adjacent to or cross designated segments. Accordingly, the state is concerned that designating Little Cottonwood Creek, Huntington Creek, Logan River, Lower Logan River, Provo River, Hayden Fork, Beaver Creek, Green River and Lower Main Sheep Creek may impact a state road or U.S. Highway. The state is opposed to any

4

designation that may hinder, delay, or unduly burden the state's ability to maintain and expand the roadway corridor. We encourage continued cooperation on this issue.

In conclusion, thank you for the opportunity to comment. The state looks forward to continuing cooperation with the Forest Service as we seek to finalize a mutually acceptable designation recommendation. Please feel free to contact me with any questions or concerns about these comments.

Sincerely, John Harja Director

cc: Catherine Kahlow, Wild & Scenic Team Leader

UTD200

<u>Attachment A</u> Additional State Comments and Concerns

Segments Not Included in an Action Alternative:

Table 3.2.1. lists the river segments eligible for protection based on the existence of ORVs. Ten segments, totaling 80 miles, are not included in any action alternative. These segments are:

- South Fork Ashley Creek on the Ashley National Forest;
- Cottonwood Canyon on the Dixie National Forest (administered by the Fishlake National Forest);
- Corn Creek on the Fishlake National Forest;
- Miners Basin (Placer Creek) on the Manti-La Sal National Forest;
- Chippean and Allen Canyons on the Manti-La Sal National Forest;
- Blacks Fork on the Wasatch-Cache National Forest;
- High Creek on the Wasatch-Cache National Forest;
- Left Hand Fork Blacksmith's Fork on the Wasatch-Cache National Forest;
- o Main Fork Weber River on the Wasatch-Cache National Forest; and
- Red Butte Creek on the Wasatch-Cache National Forest.

Please discuss why these segments were determined to be eligible for protection but not carried forward for detailed analysis as part of an action alternative.

Intermittent or Ephemeral Flows:

Under state statute, the State of Utah's support for designation is contingent upon a clear showing that water is present and flowing at all times. Utah Code § 63-38d-401(8)(a)(i). The State of Utah cannot support designation of any segment that fails to satisfy this statutory requirement and therefore opposes designation of the following segments:

- Portions of Death Hollow Creek lacking perennial flows;
- Mamie Creek;
- Moody Wash;
- Cottonwood Canyon;
- Slickrock Canyon;
- Chippean and Allen Canyons;
- Hammond Canyon;
- Lower Dark Canyon, including Poison Canyon, Deadman Canyon, and Woodenshoe and Cherry Canyons;
- Miners Basin (Placer Creek); and
- Upper Dark, Horse Pasture, Peavine & Kigalia Canyons in Upper Dark Canyon

State support for designation is also contingent upon consistent application of eligibility and suitability criteria by all federal agencies. *See* Utah Code § 63-38d-

401(8)(a)(v). Consistent application of eligibility and suitability criteria furthers the state's interest in guaranteeing management continuity across jurisdictional boundaries. Direction contained in BLM Instruction Memorandum 2004-196 (June 22, 2004), indicates that ephemeral segments are not considered eligible for Wild and Scenic designation. The state encourages the Forest Service to apply a comparable standard in finalizing the EIS.

Scenic ORVs:

Forty-six of eighty-six eligible segments (458 of 840 eligible miles) identify scenery as an ORV. From the descriptions contained in the DEIS and Suitability Evaluation Reports, it is often difficult to determine whether the features that make for an outstanding and remarkable scenic value are within the river corridor and therefore within the protections provided by the Wild and Scenic Rivers Act. Scenic ORVs "should be located in the river or river corridor . . . [and] contribute substantially to the functioning of the river ecosystem and its public value, or owe their location or existence to the river." *Wild and Scenic River Review in the State of Utah, Process and Criteria for Interagency Use* 5 (June 1996).

Where components creating exceptional scenery are outside the river corridor (*e.g.* middle ground or background views of scenic landscapes), designation does not protect the features that purportedly constitute the outstandingly remarkable value. Since designation does not protect the features of import, designation is an ineffective resource management tool. Rather than propose designations that cannot protect the purported ORV, the Forest Service should forego designation and evaluate more appropriate land management tools as part of the next round of Forest Plan revisions. Reliance on traditional land management tools to protect scenic attributes outside the river corridor is consistent with the approach outlined in *Wild and Scenic River Review in the State of Utah, Process and Criteria for Interagency Use.* Segments with potentially problematic scenic ORVs include, but are not limited to:

- Upper Lake Fork River on the Ashley National Forest (cirque basins and broad glacial valleys);
- Upper Rock Creek on the Ashley National Forest (cirque basins and surrounding basins);
- Mamie Creek on the Dixie National Forest (scenic ORV not specified);
- North Fork of the Provo River and South Fork of the American River on the Uinta National Forest (views of Mt. Timpanogos);
- East Fork of Smiths Fork and Henry's Fork on the Wasatch-Cache National Forest ("background views");
- Main Fork of the Weber River on the Wasatch-Cache National Forest (vistas of Bald Mountain and Reids Peak);
- Middle Fork of the Weber River on the Wasatch-Cache National Forest ("vast views of remote country"); and
- Stillwater Fork and West Fork of the Black's Fork on the Wasatch-Cache National Forest (views of the High Uintas).

<u>Alternatives</u>:

According to the DEIS, Alternative 4 is responsive to the "risk of future planned development." However, the DEIS does not disclose what planned development projects are considered reasonably foreseeable, or which projects pose the greatest risk to ORVs. The risk of future planned development is an important consideration, both in terms of resource conditions and in terms of the opportunities foregone with river designation. The absence of this information effectively precludes readers from weighing the costs and benefits of designation and proffering recommendations that involve mixing and matching segments contained in different alternatives.

According to the DEIS, Alternative 6 reflects conservation organizations' ranking of each segments' importance. The DEIS does not disclose this ranking of segment importance. Rankings represent important information, especially when combined with the aforementioned risk of future planned development, as this information could focus the decision maker on segments where the tradeoffs between protection and development are most profound. This information should be provided in the Final EIS.

Legislative EIS:

It is unclear whether the Wild and Scenic River Suitability Study EIS is intended to serve as a legislative EIS, or alternatively, is an EIS for agency action. The discussion on page 1-4 indicates that the Forest Service will prepare a Record of Decision (ROD), but as described, the ROD will constitute only a "preliminary administrative recommendation," subject to revision by the Chief of the Forest Service, Secretary of Agriculture, and President of the United States. Please clarify the nature of the document, the final agency action subject to appeal, and the point or points in time where a potentially injured party may seek judicial relief.

Clarifying Language:

Table 3.3a.1., Eligible Segments with a Description of Scenic ORVs, indicates that the South Fork of Ashley Creek is recommended for designation under Alternative 5. The map of Alternative 5 and other tables (*e.g.* Table 3.7.1. River Segments with Domestic Livestock Grazing in or Adjacent to the River Corridor), indicate that the South Fork of Ashley Creek is not recommended under any action alternative. Please resolve this discrepancy.

Table 3.6.1., Mineral Development Status, indicates that Carter Creek is not recommended under any alternative. The map of Alternative 5 and other tables (*e.g.* Table 3.7.1. River Segments with Domestic Livestock Grazing in or Adjacent to the River Corridor), indicate that Carter Creek would be recommended under Alternative 5. Please resolve this discrepancy.

Table 3.12.1., Flow Regimes of [Eligible] Wild and Scenic River Segments, indicate that Upper Rock Creek and Slickrock Canyon are not recommended under any alternative. The map of Alternative 5 and other tables (*e.g.* Table 3.7.1. River Segments

with Domestic Livestock Grazing in or Adjacent to the River Corridor), indicate that Upper Rock Creek and Slickrock Canyon would be recommended under Alternative 5. The same table also indicates that Red Butte Creek is recommended under Alternative 4. The map of Alternative 4 and other tables (*e.g.* Table 3.7.1. River Segments with Domestic Livestock Grazing in or Adjacent to the River Corridor), indicate that Red Butte Creek is not recommended for designation under any alternative. Please resolve these discrepancies.

OCSATCI

Table 3.12.2., Segments that have Drinking Water Source Protection Zones, indicates that the Middle Fork of the Weber River would not be recommended under any alternative. The map of Alternative 5 and other tables (*e.g.* Table 3.7.1. River Segments with Domestic Livestock Grazing in or Adjacent to the River Corridor), indicate that the Middle Fork of the Weber River would be recommended under Alternative 5. Please resolve this discrepancy.

Section 3.10, Social and Economic Resources, omits discussion of Fall Creek and Oweep Creek, both of which are proposed for recommendation under Alternative 5. Please discuss these segments.

Maps, Existing Management, and Special Designations:

The maps contained in Appendix A are not sufficiently detailed to determine whether individual segments are contiguous with segments recommended suitable by neighboring land managers. We encourage the Forest Service to incorporate maps showing segments endorsed by adjacent land managers and their relationship to the segments that would be recommended as suitable across the different alternatives.

Where individual SERs identify existing special designations, the discussion often lacks sufficient information about management within these designations. For example, the Middle Main Sheep Creek is within the Sheep Creek Geologic Area, but the SER does not indicate what, if any, protections are associated with this designation. The absence of this information makes it extremely difficult to identify the protections currently afforded to individual segments. Without this information, the reader is unable to determine whether designation would be redundant with existing management requirements or whether the protections afforded by designation would significantly contribute to ORV protection.

Similarly, the maps contained in Appendix A do not show protections afforded by all existing special designations (*e.g.* roadless areas, Natural Resource Conservation Areas, designated critical habitat, drinking water source protection zones, etc.). For example, a 5.1 mile segment of Thompson Creek is identified as eligible for designation. Of this 5.1 mile segment, 3.7 miles are within a wilderness area, 1.3 miles are within a roadless area, 1.6 miles are within a Drinking Water Source Protection Zone, and some or all of the segment is managed as a Riparian Habitat Conservation Area. The extent to which these designations overlap is unclear. Please identify which segments are located within areas with special designations and the extent to which these existing designations

9

afford meaningful direct or indirect protections to the ORVs present in each eligible segment.

Fisheries and Aquatic Values:

The DEIS states that "streams containing cutthroat trout will just be listed as cutthroat trout and no separation by species will be made." DEIS at p. 3-95. Differentiation by species is important given that federal or state law protects several species (Lahontan, Bonneville, Colorado River, and Yellowstone cutthroat trout). Moreover, the Suitability Evaluation Reports (SER) completed for each eligible segment and contained in Appendix A generally specify cutthroat species when fisheries reflect an ORV. Please include this important information, to the extent possible.

Wildlife:

Section 3.3d, Wildlife Values, would be clearer if it indicated whether any of the eligible segments overlap designated critical habitat for T&E species.

Table 3.13.1. identifies habitat for birds on the Partners in Flight and Birds of Conservation Concern List. Below this table "*" is identified as indicating that a species is included on both lists, and that the species is "dependant on the river corridor for primary or secondary breeding, or wintering habitat." Please clarify which of these is correct. The text below Table 3.12.2. refers to Table 3.13.1. but appears to relate to the species noted in Table 3.13.2. Please clarify applicability of these footnotes.

Riparian habitats are extremely important for wildlife. Mountain riparian and lowland riparian habitats are therefore designated as key habitats in the Utah Wildlife Action Plan. We are concerned that designation may prohibit future restoration efforts to enhance riparian habitats. These restoration efforts may include, but are not limited to, using mechanical equipment, disturbing the soil, using pesticides, and creating fish barriers. Improving riparian wildlife habitat will enhance or add outstanding value to the river, which is compatible with the objectives of the Wild and Scenic River Act. We strongly encourage inclusion of language that designations will not restrict future wildlife habitat improvements.

Botanical resources:

The Environmental Consequences section for botanical resources does not present the environmental impacts of the alternatives in comparative form, sharply defining the issues and providing a clear basis for choice among options. Please specifically discuss the botanical resources within each segment and the effect designation or non-designation may have on these resources, both individually and as grouped by alternative.

<u>Range</u>:

The Affected Environment section identifies the segments within which grazing occurs (65 of 86; 727 of 840 miles) and summarizes grazing activities within each of

1) TO 200

Social and economic impacts:

The DEIS states that, "[o]f the six alternatives, Alternative 4 has the most potential for social and economic impacts, primarily due to several potential water development projects associated with segments under consideration." DEIS at p. 3-109. The DEIS describes the No Action and No Listing alternatives as having similar social and economic impacts. DEIS at p. 3-108. Both statements are incorrect. The No Action Alternative includes a mandate to protect ORVs and maintain segment eligibility. This mandate applies to all eligible segments and has the potential to affect more water-related projects than any other alternative. As we requested elsewhere, please specifically discuss the interim protections afforded each eligible segment and the authority for such protections. Please also update the social and economic impacts section as appropriate.

Neighboring Jurisdictions:

Tables 4.14.1. and 4.14.2. provide an incomplete assessment of segments extending on to lands administered by other agencies. These tables should be referenced as 3.14.1. and 3.14.2., respectively. The table identified as 4.14.1. discloses findings of ineligibility for several segments abutting eligible segments, but is silent with respect to most segments extending onto lands administered by other federal agencies. Please clarify whether the segments excluded from the table extend onto lands administered by other federal agencies, and if so, whether they were determined eligible and suitable. Similarly, Table 4.14.2. discloses other federal land managers' classification of segments, but does not indicate whether these segments are contiguous with segments determined eligible by the Forest Service. Maps displaying this information would also be helpful.

Potential water development:

The Forest Service Handbook recognizes that a suitability recommendation involves an assessment of and decision regarding alternatives foregone because of designation. In particular, the suitability determination should consider whether one or more alternative uses are important enough to override the need for designation. Part of this assessment considers the existence of a "demonstrated commitment to protect the river by any nonfederal entity that may be partially responsible for implementing protective management." FSH 1909.12 at § 82.4. Under state law, support for designation is contingent upon a showing that designation and subsequent management will not prevent, reduce, impair, or otherwise interfere with the state and its citizens' enjoyment of complete and exclusive water rights in and to the rivers of the state. Utah Code § 63-38d-401(8)(a)(x).

Utah is the second most arid state in the nation and development of the state's water resources is critical to the long-term health and prosperity of the state and its

residents. Where the state has identified reasonably foreseeable development of water resources that may conflict with future management of a segment recommended for designation, the Forest Service should forego a designation recommendation.

While reviewing Table 3.12.4, Segments with Potential Water Developments, the Division of Water Resources noted that the potential reservoir site affecting the proposed Wild and Scenic River segment "Left, Right, and East Fork Bear River," has been accredited to the Utah Division of Water Resources as well as to the Wyoming State Water Plan, Bear River Basin Plan. The East Fork potential reservoir sites listed in T01N R10E sections 26 & 27 (Salt Lake Base and Meridian) on the upper Stillwater River were not submitted by the Utah Division of Water Resources for consideration in the Forest Service's Wild and Scenic Rivers review. These sites apparently come from a study performed for the State of Wyoming by J. T. Banner & Associates Consulting Engineers, dated September, 1958. We were aware of these sites but had eliminated them from our consideration. These sites were more likely submitted by another entity quoting the Wyoming State Water Plan.

The Forest Service's preferred alternative eliminated those proposed Wild and Scenic River segments that would encroach upon proposed reservoir sites the Utah Division of Water Resources initially submitted for consideration by the Forest Service. However, we have since reevaluated potential reservoirs and determined that those sites located on the Logan River as well as the two sites located on Beaver Creek (which flows into the Logan River) are no longer recommended by the Utah Division of Water Resources staff. It is unlikely that any proposed reservoir would be economical (due to moving highway 89 and other developments). In addition, to our knowledge, there has been no recent interest expressed in developing any of the sites in Logan Canyon. Some sites we did submit were listed in an incorrect section. The sites listed in error are Logan River No. 3, and Logan River No. 4, listed by us as being in T12N, R03E, Section 18. They should have been listed in T12N, R03E, Section 24 on the Logan River. An updated list of potential reservoir development sites is attached.

Supplemental Scientific Research:

In an effort to understand the nature and extent of the effects of designations, the state contracted with Utah State University to conduct a Wild and Scenic River designation study. The study was designed as: (1) a review of scholarly literature regarding recreation impacts of Wild and Scenic designation, and (2) a literature review and case study analyzing the impact of designation on non-recreational aspects of the economies of local communities and users. Preliminary results indicate: (1) a lack of before and after studies of wild and scenic river designation, (2) anecdotal evidence of a designation effect, (3) one statistical study found no evidence of a designation effect, and (4) various effects on private and public land uses resulting from designation. Complete findings will be available soon. We encourage the Forest Service to carefully consider this information as we move forward.

Comments Specific to Individual River Segments:

Issues regarding several eligible segments arose during the state's DEIS review. The comments below do not reflect a comprehensive review of the Suitability Evaluation Reports for all segments.

The <u>East Fork of Boulder Creek</u> (2.8 miles, Wild) contains a self-sustaining population of Colorado River Cutthroat Trout (CRCT). This is a remnant population and genetically pure. CRCT are listed in DWR's December 2007 Sensitive Species List as a "Conservation Agreement Species." Appendix A at p. 180 indicates that the East Fork of Boulder Creek downstream of the NFS boundary and within the GSENM was determined suitable for designation. However, the East Fork of Boulder Creek is not discussed in the Monument's FEIS. Please clarify.

The <u>North Fork of the Virgin River</u> (0.7 miles, Scenic) has only a minimal contribution to basin integrity as it is one of many tributaries to the Virgin River, very short in length, and separated from other segments under federal management by long stretches of private lands. The cost of designation appears to far outweigh its benefits with respect to this segment.

<u>Manning Creek</u> (3.8 miles, Wild), is in Piute County and contains an important population of Bonneville Cutthroat Trout (BCT). BCT are listed in DWR's December 2007 Sensitive Species List as a "Conservation Agreement Species." Appendix A at p. 265 indicates that Sevier County is opposed to designation. No information is included regarding Piute County's opinion.

The state believes that the identified ORVs associated with <u>Moody Wash</u> are being adequately protected under the Virgin Spinedace Conservation Strategy and the associated Memorandum of Understanding between Utah Department of Natural Resources, United States Fish and Wildlife Service, United States Bureau of Land Management, United States National Park Service, Nevada Department of Conservation and Natural Resources, Washington County Water Conservation District, and Arizona Game and Fish Department. The conservation strategy agreement has been in place since 1995 and, in the state opinion, is a better means for providing effective protection to Moody Wash than Wild and Scenic River designation.

As has been stated in previous comments, the state believes that application of the Wild and Scenic Rivers Act to *Fish Creek and Gooseberry Creek* would create serious conflicts with existing water rights, a Bureau of Reclamation water development withdrawal which has existed for more than seventy years, and the economic and social needs of several counties. Designation, therefore, does not appear to be in the best interests of the citizens of the State of Utah.

170200

<u>Attachment B</u> <u>Utah Proposed Reservoirs</u> in Conflict with Wild and Scenic River Designation on Forest Service Lands

	Proposed Wild & Scenic River Section	Utah Proposed Reservoirs in Conflict with Wild and Scenic River Designation on Forest Service Lands
Remove	Beaver Creek	Beaver Narrows, T15N R04E Section 32. Reservoir was proposed with height of 60 ft. and with a capacity of 1,000 ac- ft. References 1 and 2.
Remove	(Logan)	Beaver Narrows (lower), T15N R04E Section 32. Reservoir was proposed at height of 130 ft., with capacity of 4, 877 ac ft. References 1, 2 and 3.
		Old Headquarters, T03N R12E Section 27, 117 ft high, 14,080 ac-ft capacity. Reference 2. U.S.B.R. preliminary investigation by Debler 1938. Located on proposed Black's Fork Wild and Scenic River segment.
	Black's Fork	Big Bend, T02N R12E Section 07, 100 ft, 14,000 af. Reference 2. USBR proposed (unknown report), upstream of the proposed Black's Fork W&S river segment, would regulate water through the segment.
		Blacks Fork (upper), T02N R11E Section 24, 44 ft high, 4,070 ac-ft capacity. Upstream of Black's Fork W&S segment, may also back water up into West Fork Black's Fork W&S segment. Originally proposed by the U.S.B.R. Reference 2.
	Fish Creek	Mammoth, T13S R06E Section 06, Two proposed dam heights; 115 ft high, and 180 ft high, capacities of 41,213 ac-ft and 75,624 ac-ft respectively. This reservoir was once built and failed, the site is on the upstream end of the proposed Fish Creek Wild and Scenic River segment. Still a viable site, reservoir was originally proposed in several more sizes. Reference 2.
	Fish Creek/Gooseberry Creek (Scofield)	Gooseberry, T13S R06E Section 19, 100 ft high, 36,000 ac-ft capacity. On Gooseberry Creek upstream of proposed Fish Creek Wild and Scenic River section. Reference 2, also Bureau of reclamation Water Supply Paper 618, pg.155.
	Huntington Creek	Russell Site, T14S R06E Section 24, 121 ft high, 3,325 ac-ft capacity. This site is located downstream of Electric Lake on the proposed Huntington Creek Wild and Scenic River segement. Electric Lake has been leaking into the nearby coal mines and may have to be replaced or supplemented in the future if leaks cannot be plugged. Reference 2.
		Millset Creek, T13S R06E Section 27, 69 ft high, 1,060 ac-ft capacity. USBR site just upstream of Electric Lake and the Huntington Creek Wild and Scenic River segment. The State Engineer performed prelinary design and cost estimates. Reference 2.

2/15/2008

Page 1

Utah Department of Natural Resourses

LITDZOO

	Proposed Wild & Scenic River Section	Utah Proposed Reservoirs in Conflict with Wild and Scenic River Designation on Forest Service Lands
	l aft Hand Eark Blacksmith Eark	Forks, T10N R02E Section 03, 230 ft height and capacity of 47,000 ac-ft. Reference 4. Just downstream of W&S section, would back water up into the proposed river section.
		Forks, T10N R02E Section 03, 255 ft height and capacity of 35,000 ac-ft. Reference 2. Just downstream of W&S section, would back water up into the proposed river section.
Remove		Card Canyon, T12N R02E Section 24, 310 ft high, 35,000 ac-ft capacity. Reference 1 and 2, U.S.B.R. preliminary investigation by Green in 1924. Located on proposed Logan River Wild and Scenic River segment.
Remove		Dewitt, T12N R02E Section 27, 255 ft high, 35,000 ac-ft capacity. Reference 1and 2, U.S.B.R. preliminary investigation by Green in 1924. Would back water up onto Logan River Wild and Scenic River segment.
Remove		Logan River (Twin Bridge), 713N R03E Section 27, two heights; 285 ft, 170 ft, with capacities of 26,000 ac-ft and 5,000 ac-ft ac-ft respectively. Located on middle of the proposed Logan River Wild and Scenic River segment.
Remove		Logan River No. 2A, T12N R02E Section 24, three heights; 250 ft, 200 ft, 150 ft, with capacities of 40,000 ac-ft, 24,000 ac-ft and 10,000 ac-ft resepectively. Reference 2, U.S.D.A. Cache valley, Fortier and McLaughlin 1921.
Remove		Logan River No. 3, T12N R03E Section 18, three heights; 250 ft, 200 ft, 150 ft, with capacities of 23,000 ac-ft, 16,100 ac-ft and 8,200 ac-ft respectively. Reference 2, U.S.D.A. Cache valley, Fortier and McLaughlin 1921.
Remove	· .	Logan River No. 4, T12N R03E Section 18, two heights; 250 ft, 200 ft, with capacities of 21,000 ac-ft and 13,000 ac-ft respectively. Reference 2, U.S.D.A. Cache valley, Fortier and McLaughlin 1921.
Remove		Logan River No. 5, T12N R03E Section 07, two heights; 250 ft and 200 ft, with capacities of 22,000 ac-ft and 14,000 ac ft respectively. Reference 2, U.S.D.A. Cache valley, Fortier and McLaughlin 1921.
Remove		Twin Creek, T13N R03E Section 23, four dam heights proposed; 322ft, 250ft, 200ft, 150ft, with capacities of 48,000 ac- ft, 40,000 ac-ft, 22,000 ac-ft and 9,400 ac-ft respectively. Reference 2, U.S.B.R. Cache Valley, Green 1924.

2/15/2008

Page 2

Utah Department of Natural Resourses

0050TU

Proposed Wild & Scenic River Section	Utah Proposed Reservoirs in Conflict with Wild and Scenic River Designation on Forest Service Lands
nwer Drv Fork Creek	East Cottonwood, T02S R19E Section 26, 70 ft high, 3,000 ac-ft capacity. This reservoir would be located on Dry Fork Creek at the south end of Brownie Canyon, east of Charley's Park. The reservoir would be used for flood control and summer irrigation storage. A field geologic site analysis was conducted by the U.S. Natural Resources Conservation Service in the early 1930's.
	Blanchett Park Reservoir, T01S R18E Section 28, 72 ft height, 4,600 ac-ft capacity. This reservoir site is located on the main stem of Dry Fork Creek approximately 5 miles upstream of the Wild & Scenic river section. Although a larger reservoir could be filled, topography limits the practical size of the reservoir. U.S. Natural Resources Conservation Service conducted a geologic investigation of this site.
Middle Main Sheep Creek	Hickerson Park, T02N R18E Section 19, Heights of 60 ft and 96 ft, with capacities of 4,000 ac-ft and 8,997 ac-ft respectively. Dam would be on Sheep Creek 6 miles above proposed W&S section. This proposed reservoir is located west of existing Long Park Reservoir and was investigated at the same time. The Long Park site was chosen over this site due to its larger capacity of 14,300 ac-ft. This reservoir could be useful if leaks reappear in Long Park Reservoir. Reference 3
Middle Whiterocks	Whiterocks Reservoir (Swiger alignment), T02N R01E Section 06, 255 ft high, 59,260 ac-ft capacity. This site is located on-stream one mile southwest of Ice Cave Peak. This site was proposed in a 1978 report by the Department of the Interior, Bureau of Relamation, and Central Utah Water Conservancy District as part of the Central Utah Project. The present dam height and capacity were proposed in a 1992 study that revisited the site. The dam would be roller compacted concrete or earthfill. Water from this dam would serve 21,000 Indian and 25,000 acres of non-Indian land. Four named canals would serve the area; Whiterocks and Ouray, U.S. Deep Creek, Henry Jim and Moffatt. Reference 5.
	Whiterocks Reservoir, T03N R01W Section 09 (Uintah Base and Meridian), 330 ft. high, 101,040 ac-ft capacity. CUP proposed.

Utah Department of Natural Resourses

UTD200

2/15/2008

Page 3

Proposed Wild & Scenic River Section	Utah Proposed Reservoirs in Conflict with Wild and Scenic River Designation on Forest Service Lands
•	Dry Fork Twins, Reservoir T01S R18E Section 22, 49 ft high, 3,200 ac-ft capacity. Located on the Twin Lake Fork of Dry Fork Creek The U.S. Natural Resources Conservation Service conducted a geologic investigation of this site and cost estimate for the dam in 1965.
	Harmston Park, T01S R18E Section 23, 67 ft.high, 2,220 ac-ft capacity. This site is located near the Twin Lakes Fork of Dry Fork Creek, approximantelly 0.5 mile upstream from existing Dry Fork Twin Lakes and 1.0 mile down stream from proposed Reynolds Lake Reservoir. This reservoir would regulate a portion of the water that flows through the proposed South Fork Ashley Creek Wild and Scenic River segment.
South Fork Ashley Creek	Reynolds Lake Reservoir, T01S R18E Section 24, 48 ft. high 1,000 ac-ft capacity. This reservoir would regulate a portion of the water that flows through the proposed South Fork Ashley Creek Wild and Scenic River segment.
	Trout Creek Reservoir T01S R19E Section 13, 116 ft.high, 14,400 ac-ft. On South Fork Ashley Creek Wild and Scenic River segment. Proposed in a 1975 study and revisited in 1988 by Bingham Engineering for the Dry Fork/Ashley Creek Flood Control Project, this reservoir would attenuate springtime flooding by storing high flows from Trout Creek and the North Fork of Ashley Creek. The reservoir would attenuate springtime flooding by storing high flows from Trout Creek and the North Fork of Ashley Creek. The reservoir would also retain water for the late summer irrigation demands for a protion of 17,000 acres of cropland. Located 25 miles northwest of Vernal at the confluence of the two creeks, the reservoir was originally proposed at a 25,000 ac-ft capacity by the Soil Conservation Service.
Stillwater Fork	Wyuta, T01N R10E Section 09, Two heights proposed; 130 ft and 170 ft, with capacities of 6,325 ac-ft and 146,000 ac- ft respectively. These projects would be located on-stream in the middle of this proposed Wild and Scenic segment. Reference 1 (Wyuta). Three smaller capacity reservoirs named Stillwater also proposed in this section with heights of 70 ft, 78 ft, and 90 ft, with capacities of 4,900 ac-ft, 9,500 ac-ft, and 9,300 ac-ft respectively. Reference 1 & 2 (Stillwater).

OOSAIN

Utah Department of Natural Resourses

Page 4

2/15/2008

Proposed Wild & Scenic River Section	Utah Proposed Reservoirs in Conflict with Wild and Scenic River Designation on Forest Service Lands
	Upper Yellowstone B, T02N R04W Section 10, 134 ft height, 6,440 ac-ft capacity. This on-stream dam site is located 1.5 miles north of the Yellowstone Ranch. The dam was proposed to be constructed of roller compacted concrete or earthfill. Nine canals would furnish irrigation water for 13,100 acres of Indian land and 30,400 of non-Indian land. The reservoir would be located on Forsest Service land and would inundate the Pineview Campground. Preliminary site geology was examined in the summer of 1993 by CH ₂ M Hill/Horrocks.
Upper Yellowstone Creek	Upper Yellowstone C, T02N R04W Section 15, 275 ft height, 61,350 ac-ft capacity. This on-stream dam site is located 0.75 miles north of the Yellowstone Ranch. The dam was proposed to be constructed of roller compacted concrete or earthfill. Nine canals would furnish irrigation water for 13,100 acres of Indian land and 30,400 of non-Indian land. The reservoir would be located on Forsest Service land and inundate both the Swift Creek and Riverview Campgrounds. This reservoir would be located entirely on federal land, backing water up into the proposed Wild and Scenic River section. Preliminary site geology was examined in the summer of 1993 by CH ₂ M Hill/Horrocks.
	Upper Yellowstone E, T02N R04W Section 15, 330 ft height, 101,040 ac-ft capacity. This on-stream dam site is located 0.25 miles north of the Yellowstone Ranch. The dam was proposed to be constructed of roller compacted concrete or earthfill. Nine canals would furnish irrigation water for 13,700 acres of Indian land and 30,400 of non-Indian land. The reservoir would be located on Forsest Service land and inundate Swift Creek, Riverview and Reservoir Campgrounds. This proposed reservoir would be located entirely on federal land, backing water up into the proposed Wild and Scenic River section. Preliminary site geology was examined in the summer of 1993 by CH ₂ M Hill/Horrocks.
partment of Natural Resourses	Page 5 2/15/2008

DIAZOS

Utah Depar

IITD327.

Web Comments (submitted via email from USFS):

<ksizemore@fcaog. aog.state.ut.us>

ΡM

То 02/15/2008 02:34 r4 utah rivers@fs.fed.us СС

Web Comments

Subject

Please respond to ksizemore@fcaog.a og.state.ut.us

Below is the result of your feedback form. It was submitted on: Friday, February 15th, 2008 at 4:34pm.

From: Kenneth L. Sizemore <ksizemore@fcaog.state.ut.us>

recipient: r4_utah_rivers@fs.fed.us subject: Web Comments address1: 1070 West 1600 South, Bldg B address2: city: St. George State: UT 84770 zip: Comments:

February 15, 2008

Utah NF Wild and Scenic River DEIS

P.O. Box 162969

Sacramento, CA 95816-2969

Delivered via email to: utahnfwsdeis@fscomments.org

To the Utah National Forest Wild and Scenic Rivers Planning Team and Forest Supervisors:

Thank you for the opportunity to submit comments regarding the Utah Statewide Wild and Scenic Rivers Suitability Study. Local officials in southwestern Utah appreciate the efforts of the team to solicit public comment and involve elected officials and staff.

Generally Applicable Comments

1. Many knowledgeable water managers and staff note that the implementation of the Wild and Scenic Rivers Act has taken on a life of its own, far beyond the original intent of Congress. This evolution has resulted in conflicting interpretations of terms such as "free flowing" and

UTD327

"outstandingly remarkable values." In many instances, river segments being evaluated in the study do not meet the original congressional intent. Segments analyzed in the DEIS, for the most part, do not exhibit outstandingly remarkable values that warrant inclusion in the national wild and scenic river system. This is especially true of the short segments already located in designated wilderness, roadless areas, or other protected land use classifications.

2. The state of Utah has enacted the following statutes regarding the implementation of wild and scenic river management:

(a) the state\'s support for the addition of a river segment to the National Wild and Scenic Rivers System, 16 U.S.C. Sec. 1271 et seq., will be withheld until:

(i) it is clearly demonstrated that water is present and flowing at all times;

(ii) it is clearly demonstrated that the required water-related value is considered outstandingly remarkable within a region of comparison consisting of one of the three physiographic provinces in the state, and that the rationale and justification for the conclusions are disclosed;

(iii) it is clearly demonstrated that the inclusion of each river segment is consistent with the plans and policies of the state and the county or counties where the river segment is located as those plans and policies are developed according to Subsection (3);

(iv) the effects of the addition upon the local and state economies, agricultural and industrial operations and interests, outdoor recreation, water rights, water quality, water resource planning, and access to and across river corridors in both upstream and downstream directions from the proposed river segment have been evaluated in detail by the relevant federal agency;

(v) it is clearly demonstrated that the provisions and terms of the process for review of potential additions have been applied in a consistent manner by all federal agencies;

(vi) the rationale and justification for the proposed addition, including a comparison with protections offered by other management tools, is clearly analyzed within the multiple-use mandate, and the results disclosed;

(vii) it is clearly demonstrated that the federal agency with management authority over the river segment, and which is proposing the segment for inclusion in the National Wild and Scenic River System will not use the actual or proposed designation as a basis to impose management standards outside of the federal land management plan;

(viii) it is clearly demonstrated that the terms and conditions of the federal land and resource management plan containing a recommendation for inclusion in the National Wild and Scenic River System:

UTD337

(A) evaluates all eligible river segments in the resource planning area completely and fully for suitability for inclusion in the National Wild and Scenic River System;

(B) does not suspend or terminate any studies for inclusion in the National Wild and Scenic River System at the eligibility phase;

(C) fully disclaims any interest in water rights for the recommended segment as a result of the adoption of the plan; and

(D) fully disclaims the use of the recommendation for inclusion in the National Wild and Scenic River System as a reason or rationale for an evaluation of impacts by proposals for projects upstream, downstream, or within the recommended segment;

(ix) it is clearly demonstrated that the agency with management authority over the river segment commits not to use an actual or proposed designation as a basis to impose Visual Resource Management Class I or II management prescriptions that do not comply with the provisions of Subsection (8)(t); and

(x) it is clearly demonstrated that including the river segment and the terms and conditions for managing the river segment as part of the National Wild and Scenic River System will not prevent, reduce, impair, or otherwise interfere with:

(A) the state and its citizens\' enjoyment of complete and exclusive water rights in and to the rivers of the state as determined by the laws of the state; or

(B) local, state, regional, or interstate water compacts to which the state or any county is a party;

(b) the conclusions of all studies related to potential additions to the National Wild and Scenic River System, 16 U.S.C. Sec. 1271 et seq., are submitted to the state for review and action by the Legislature and governor, and the results, in support of or in opposition to, are included in any planning documents or other proposals for addition and are forwarded to the United States Congress.

The DEIS contains no analysis of this statute. The DEIS should include a section-by-section comparison of this statute in each Suitability Evaluation Report.

Segments located on the Dixie National Forest are too short for effective management under the wild and scenic river system. The existing federal system includes approximately 210 segments encompassing 11,408.9 miles. The average segment length is 54 miles. The median segment length is 29 miles. Less than 13 percent of the segments are 10 miles or shorter. The expenditure of scarce management dollars to prepare and administer a river management plan is not an effective use of taxpayer dollars, especially when existing management authorities will already protect the outstandingly remarkable values identified. Identification as suitable is an unnecessary redundancy.

Conclusion

In conclusion, we wish to reiterate our stance that none of the evaluated segments in southwestern Utah muster sufficient grounds to recommend as suitable for inclusion in the national wild and scenic river system. They are simply too short to justify their inclusion. The outstandingly remarkable values identified can be found along most streams in similar terrain across the Colorado Plateau. Existing land use management regulations provide more than enough ability to protect the identified values. Many officials see the push for WSR designation as just another impediment to common sense multiple use management envisioned in the Organic and National Forest Management Acts.

Sincerely,

Kenneth L. Sizemore

Executive Director

cc: Beaver County Commission

Garfield County Commission

Iron County Commission

Kane County Commission

Washington County Commission

Val Payne, Utah State Public Lands Policy Office

Rob MacWhorter, Dixie National Forest Supervisor

------ Submission Details -----Remote Address: 64.215.172.231 HTTP User Agent: Mozilla/4.0 (compatible; MSIE 7.0; Windows NT 5.1)



UTD332. Central Utah Water Conservancy District

355 WEST UNIVERSITY PARKWAY, OREM, UTAH 84058-7303 TELEPHONE (801) 226-7100, FAX (801) 226-7107 TOLL FREE 1-800-281-7103 WEBSITE www.cuwcd.com OFFICERS Rondal R. McKee, President Harley M. Gillman, Vice President

Don A. Christiansen, General Manager Secretary/Treasurer

RECEIVED FEB 1 9 2009

February 14, 2008

Utah NF Wild and Scenic River DEIS P.O. Box 162969 Sacramento, CA 95816-2969

Re: The Utah National Forest Wild and Scenic River Draft Environmental Impact Statement

To whom it may concern:

The Central Utah Water Conservancy District (CUWCD) appreciates the opportunity to comment on the Utah National Forest Wild and Scenic River Draft Environmental Impact Statement (DEIS).

On September 22, 2004, the District provided comments on The Ashley National Forest Wild and Scenic Rivers Eligibility Determination Process. We also submitted comments on June 27, 2007 on the Wild and Scenic River Study. Copies of these letters are attached.

After reviewing the DEIS, our concerns remain the same as expressed in previously submitted letters. There are existing and proposed water development projects on a number of the stream or river segments that have been found suitable for Wild and Scenic designation. These water projects are associated with currently held water rights and water delivery obligations. We are concerned that designation of some of these segments will impact our ability to perform our responsibilities in water development and delivery. Designation could impact our ability to operate and maintain the facilities that we are responsible for, including future upgrades or potential projects.

BOARD OF TRUSTEES

Randy A. Brailsford Brent Brotherson David R. Cox Randy Crozier Michael K. Davis Evans Tim Doxey R. Roscoe Garrett Harley M. Gillman Roger W. Hicken Jani Iwamoto Michael H. Jensen Rondal R. McKee Gary D. Palmer John L. West David R. Rasmussen Mark Wilson Stanley R. Smith Boyd Workman File Code: 3.Y.E0.101 We realize that many of the sections of river we are concerned about are not proposed for designation in alternative 3 – the preferred alternative. We also understand that the Forest Service has the option through NEPA to select an alternative other than the preferred or bits and pieces of each alternative to make up the final proposed alternative for the Final EIS. The river segments that we are concerned about are still included in the DEIS throughout the alternatives.

We think that the DEIS should clearly point out the river segments with existing and potential water development projects and explain the management challenges that would be associated with these segments. Water is delivered based on rights and on an as needed basis which can vary from dry damming the segment to bypassing excessive amounts of water during high water times of the year.

Water deliveries will continue to be made based on existing water rights. It is possible that over time, as water needs change, the timing and delivery methods may also need to adapt. Access to facilities and the flexibility to make changes as necessary to meet the demand is essential to meet the water needs of the irrigators and communities we serve.

Some additions to the specific concerns listed in our June 27, 2007 letter follow:

Upper Uinta River

A final study was published in December 2007, by CH2M Hill and Franson Civil Engineers, entitled "Conceptual Analysis of Uinta and Green River Water Development Projects". (Copy included) The Forest Service should look at the study and consider the impact to river segments that are being analyzed for potential water development in the Uinta Basin. CUWCD has current water rights on streams flowing from the Uintah Mountains and a specific right to 50,000 acre-feet on the Uintah River. Additional access will be needed on withdrawn lands to construct and maintain these projects. We will continue to coordinate closely with the Ashley National Forest as planning proceeds on these projects.

Diamond Fork

Hyrdopower development is planned in the Diamond Fork Drainage under the approved Definite Plan Report for the completion of the Central Utah Project (CUP). As part of this project the transmission line will be upgraded. The alignment crosses Fifth Water Creek. Roads and other improvements will be necessary on withdrawn lands to construct and maintain these facilities. We will continue to coordinate with the Uinta National Forest as planning proceeds on these facilities.

Red Butte

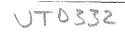
We have noticed that Red Butte Creek, although included on the eligible list, has not been included in any of the alternatives. We believe the segment from the headwaters to the CUWCD property boundary (approximately 100 feet above the gauging station) could be considered for inclusion.

Thank you for considering our comments. We would like to remain on your mailing list for this project and look forward to reviewing the Final EIS. If you have any questions please contact, Sarah Sutherland at 801-369-7147.

Sincerely, Iems & Hickman

Terry J. Hickman Environmental Programs Manager

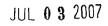
cc: Reed Murray, Department of the Interior – CUPCA Program Director Bruce Barrett, Bureau of Reclamation – Provo Area Office Manager





United States Department of the Interinterved

OFFICE OF THE SECRETARY Program Director CUP Completion Act Office 302 East 1860 South Provo, Utah 84606-7317



INRCEIVE	DI		Y.
FILE COD	E/REF	PRN	$\lambda_{\mathbf{r}}$.
FILE COD	TAKE	PRI	DE
# <u>2</u> 1	<u>-inde</u>	rebi	CA.,
# <u></u>	EO.	101	navilijskogs <u>ki</u> g
ROUTING#	INITIAL	TOSS	SAVE
150	ert.		
Carlo and an and an and a second second			
Construction of the second			
Concernation of the second sec			
Citres and descent providences	and a subscript state of the subscript state		and the second second
Collected State (seeing spaces	-		
Constant of the second s		and the second	and the second
Children Children Company			
Contract Chicago and Chicago a			
(Samura Margaretana and		on and the second second	10000000000000000000000000000000000000

IN REPLY REFER TO:

CA-1300 PRJ-1.10

Ms. Catherine Kahlow WSR Team Leader U. S. Forest Service P.O. Box 68 Kamas, UT 84036

Subject: Utah Statewide Wild and Scenic Rivers (WSR) Suitability Study

Dear Ms. Kahlow:

This letter is in response to your invitation for public comments and participation in the subject study. We have reviewed materials received at the Open House in Provo on May 31, 2007, and reviewed information at your regional website, particularly the map titled "Wild and Scenic Rivers Suitability Study for National Forest System Lands in Utah" for northern Utah.

At this time, our purpose is to acquaint you as fully as possible with our existing and possible future water resources facilities in the vicinity of eligible segments so that your suitability analyses are fully informed. Public materials we have reviewed do not define restrictions that may apply to the different suitability classifications. We will reserve comment on this aspect for the draft Environmental Impact Statement.

Our office is responsible for implementation of the Central Utah Project Completion Act (CUPCA). The Central Utah Project (CUP) is a participating project of the Colorado River Storage Project, a multi-state water resources development authorized by Congress for the Upper Colorado River basin. A portion of the water development facilities of the Bonneville Unit of the CUP are located in the Uinta Basin on the Ashley National Forest, generally below (elevation) the High Uinta Wilderness Area. Many of the eligible stream segments identified in this study are within this location. Other elements of the CUP extend our responsibilities as discussed below.

High Lake Stabilization - Uinta Basin Replacement Project (UBRP), Bonneville Unit, CUP

As a major mitigation commitment of the Federal government for the Bonneville Unit, the Utah Reclamation Mitigation and Conservation Commission (Mitigation Commission) will stabilize thirteen high mountain lakes to No-Hazard levels to provide constant lake water levels yearround. Nine of these lakes (Bluebell, Drift, Five Point, Superior, Water Lily, Farmers, East

2

Timothy, White Miller, and Deer) are located in the Upper Yellowstone River watershed. Four (Brown Duck, Island, Kidney and Clements) are in the Brown Duck Basin of the upper Lake Fork watershed. Work on Water Lily, Farmers and White Miller was completed in 2006; Clements will be completed during the summer of 2007. Other lakes will be scheduled for stabilization in the years ahead.

The Mitigation Commission is working closely with the Ashley National Forest on the planning and execution of this work in accordance with wilderness standards. This work will improve these lakes and associated streams aesthetically and otherwise by restoring natural hydrologic runoff patterns. Wilderness, recreation, and fishery values will be restored; and future operation and maintenance impacts will be eliminated in the wilderness area. To the extent that Wild and Scenic Rivers (WSR) designation would impede this restoration work, or render it more expensive or even infeasible, we would request that you take such factors into consideration in any recommendation. We recommend that you work with Mr. Mark Holden of the Mitigation Commission on this issue. He can be reached at 801-524-3146.

In addition to the UBRP high mountain stabilizations, CUPCA has committed funding for the stabilization of other high mountain lakes. Many of these storage lakes are in the wilderness areas or other watersheds of the Ashley National Forest valued for their scenic beauty and recreational utility. Stabilizing these reservoirs and moving their storage downstream to lower elevation storage facilities will improve conditions for all concerned, including WSR proponents. While specific lakes have not yet been identified, we continue to work with Uinta Basin water users to assist them in this effort. We recommend that you initiate and maintain close communications with Mr. Randy Crozier of the Duchesne Water Conservancy District, 435-722-4977, and Mr. Scott Ruppe of the Uintah Water Conservancy District, 435-789-1651.

Utah Lake System, Bonneville Unit

The Utah Lake Drainage Basin Water Delivery System (ULS) is the last planned component of the Bonneville Unit. It will bring water from Strawberry Reservoir in the Uinta basin through the Diamond Fork System on the Uinta National Forest to the Wasatch Front. As described in the September 2004 ULS Final Environmental Impact Statement (ULS FEIS) and the October 2004 Supplement to the 1988 Definite Plan Report for the Bonneville Unit (DPR), hydropower will be developed in Diamond Fork under ULS. Our proposed Sixth Water power transmission line is planned to cross Fifth Water Creek, a designated eligible segment under this WSR study, probably on elevated power poles or towers. Land required for the power transmission facilities was withdrawn from the National Forest System under Public Land Order No. 7668 dated July 3, 2006. This may impact the proposed scenic status of this creek and should be considered in any final recommendations. Please refer to the ULS FEIS, Map 1-4 and the DPR, Figures 3-1 and 4-4 for more details.

CUP Mitigation

Red Butte Creek, an eligible segment, is above (upstream) Red Butte Reservoir, Salt Lake County. The reservoir has been transferred from the U.S. Army to the Central Utah Water Conservancy District (CUWCD), which completed a reconstruction of the dam for safety purposes. This reservoir is now operated by the CUWCD for flood control and fish and wildlife purposes. Specifically the reservoir is a refuge for the endangered June sucker fish. Our office is a partner in the June Sucker Recovery Implementation Program, along with the CUWCD and others. Red Butte Creek upstream of the reservoir is of interest to the Utah Division of Wildlife Resources for conservation of the Bonneville cutthroat trout, a sensitive species. Success in recovering both these fish species will support goals of the Endangered Species Act and will avoid burdensome restrictions on water resources developments such as the CUP. We request that you consider these matters in your recommendations regarding Red Butte Creek. Mr. Terry Hickman of the CUWCD at 801-226-7174 is an appropriate contact for additional information.

We wish to remain on your mailing list for interagency coordination on this issue and, particularly, for review of the draft Environmental Impact Statement. For further discussion of these matters, call Mr. Ralph Swanson at 801-379-1254.

Sincerely,

REED MURRAY

Reed R. Murray Program Director

 cc: ✓Mr. Don Christiansen General Manager, Central Utah Water Conservancy District 355 West University Parkway Orem, UT 84058-7303

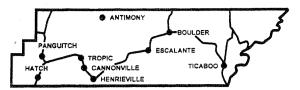
> Mr. Michael Weland Executive Director Utah Reclamation Mitigation and Conservation Commission 230 South 500 East, Suite 230 Salt Lake City, UT 84102

Mr. Randy Crozier General Manager, Duchesne County Water Conservancy District 855 East 200 North (112-10) Roosevelt, UT 84066

Mr. Scott Ruppe General Manager, Uintah Water Conservancy District 78 West 3325 North Vernal, UT 84078 3

UTOJSZ

GARFIELD COUNTY



UTD333.

Joe Thompson, Assessor Judy Henrie, Treasurer James D. Perkins, Sheriff Barry L. Huntington, Attorney A. Les Barker, Recorder John W. Yardlev. Justice Court Judge

Clare M. Ramsav Camille A. Moore Clerk/Auditor

County Commissioners

D. Maloy Dodds

H. Dell LeFevre

55 South Main Street, P.O. Box 77 • Panguitch, Utah 84759 Phone (435) 676-8826 • Fax (435) 676-8239

February 14, 2008

RECEIVED FEB 1 9 200

Utah, NFS Wild & Scenic River DEIS P.O. Box 162969

Rob McWhorter, Supervisor Dixie National Forest 1789 North Wedgewood Ln Sacramento, CA 95816 -- 2969 Cedar City, UT 84720

Fishlake Natl. Forest Supervisor 115 East 900 North Richfield, UT 84701

Re: Wild and Scenic Rivers Suitability Study for National Forest system lands in Utah, Draft Environmental Impact Statement (DEIS).

Dear Sirs:

Please consider these comments Garfield County's response to your draft environmental impact statement associated with Wild and Scenic Rivers suitability study for National Forest system lands in Utah.

General Comments

Garfield County objects to the eligibility and suitability analysis presented in the draft environmental impact statement. Garfield County, finds the eligibility analysis flawed, arbitrary, capricious and unsupported for the following reasons:

1. Eligibility determinations are not supported by analysis or data. The Environment Impact Statement indicates that streams in Garfield County were extrapolated from a joint Grand Staircase-Escalante National Monument/Dixie National Forest eligibility report that did not specify why values were outstandingly remarkable. The DEIS also states that additional research is needed. The Forest Service document further references Appendix 4 of the Grand Staircase-Escalante National Monument draft management plan, dated November 1998. No justification for outstandingly remarkable value is presented in BLM's document. In fact, Appendix 4 is limited to listing value categories and lacks any criteria, justification or documentation supporting its findings. This is in direct conflict with Process and Criteria for Interagency Use associated with Wild and Scenic River review in the State of Utah and the Wild and Scenic Rivers Act.

Step 7 of the process for determining eligibility requires identification of criteria that contribute to the significance of each resource, value or feature. Step 8 requires evaluation, and Step 9 requires documentation of the process. Garfield County asserts that these processes were never completed in the Grand Staircase-Escalante study and have not been completed as part of the Dixie National Forest study. Garfield County also asserts the documents associated with this process, if lost as indicated in the Forest Services draft EIS, must be developed a new.

1

2. The Forest Service has failed to comply with coordination requirements of public planning efforts. 36 CFR section 219.7 clearly identifies the Forest Service is responsible to coordinate planning efforts with state and local governments. Originally Garfield County was included in the Wild and Scenic River process. The Forest Service had contracted with a private firm to develop the eligibility/suitability report, but the report was found to be entirely inadequate, incorrect and was discarded. From that point on, Garfield County was excluded from participating in the evaluation process. Consideration of the County's objectives, as expressed in their plans and policies, assessment of impacts, determination of how the Forest Service should deal with the impacts, consideration of conflict resolution, and monitoring/evaluation programs required by law were completely ignored. In as much as a significant portion of the Wild and Scenic River evaluation conducted on Forest Service lands is extrapolated from the BLM analysis, it should be noted that BLM is required to be consistent to the maximum extent allowed by law with local plans. BLM planning regulations also require the agency to revise their plans when they are inconsistent with local plans. Garfield County has recently adopted a detailed Wild and Scenic River analysis and criteria. BLM is required to review and revise their plan, which makes the Forest Service extrapolation process invalid. (See FLPMA 202 (C) (9) and the BLM Land Use Planning Handbook 1601 -- 1.)

3. Forest Service has failed to comply with the Process and Criteria for Interagency Use developed by the Forest Service, Bureau of Land Management and National Park Service in the State of Utah. Page 5, Appendix B and Appendix C of the Process and Criteria identify outstandingly remarkable value standards. The Forest Service has failed to comply with its adopted Process and Criteria, In addition, those standards may be applicable to a significant amount of land in Utah, but Garfield County standards are necessarily higher. Garfield County is the only County in the country with portions of three National Parks within its boundaries. The scenic and recreational quality of much of Garfield County's land is significantly higher than many other areas in Utah. Therefore, the County has developed a detailed scenery management criteria for determining outstandingly remarkable values. Similar criteria are established for cultural resources and fish/wildlife resources. The Forest Service has failed to comply with its own planning document, with Garfield County's criteria and has failed to apply and document the eligibility process.

4. Purported outstandingly remarkable values are not river related. Notwithstanding Garfield County's disputation associated with outstandingly remarkable values, the values presented by the Forest Service are not river related. Some streams are classified as ephemeral. If the streams are dry part of the year, scenic, geologic, cultural, and recreational values are not river related. Therefore, they are not eligible for consideration in the Wild and Scenic Rivers program. It should be noted that many of the narrow slot canyons are only accessible in dry periods. This would clearly disqualify such segments as being river related.

5. The Forest Service has failed to adequately evaluate a reasonable region of comparison. Scenery considerations did not evaluate outstandingly remarkable values

comparing Bryce Canyon National Park, Capitol Reef National Park, Canyonlands National Park, Zion National Park, and Grand Canyon National Park. All of these Park Service units are in close proximity to Garfield County and the Dixie/ Fishlake National Forests. Many of these Park Service units are adjacent to the Dixie and Fishlake National Forests. Failure to include Park Service units in the comparison process dilutes the findings and creates substandard results.

Specific comments

1. Garfield County provides the following consistency analysis for the alternatives presented in the DEIS. The County's consistency analysis is limited to those river segments located in Garfield County. Garfield County's General Management Plan is silent regarding Wild and Scenic River designations outside of the County. However, the plan does identify concurrence from impacted entities as a key component for Wild and Scenic River designation. Garfield County's consistency findings are as follows:

<u>Alternative 1- Inconsistent.</u> Utah State law, and Garfield County's policy program and resource management plan call upon federal agencies to complete Wild and Scenic River analysis through the suitability stage. Deferring suitability findings is inconsistent with the County's plan, program and policy and is inconsistent with Utah State law. Failure to complete the process through the suitability phase creates uncertainty for rivers that are eligible and suitable as well as for rivers that are not.

<u>Alternative 2- Consistent.</u> This alternative is consistent with Garfield County's General Management Plan, program and policy. It completes the process through the suitability phase and does not recommend any additional rivers as suitable for Wild and Scenic River designation. It should be noted that Garfield County does not oppose designation for eligible and suitable segments when evaluated in accordance with Garfield County's General Management Plan. However, segments considered in the DEIS failed to meet eligibility, and/or suitability requirements established in the County's plan. Protected values do not meet outstandingly remarkable standards for Garfield County, are not regionally significant, are not river related, are not worthy additions to the national system, are not supported by local government and are unsupported by comparative analysis with more detailed evaluations. Garfield County is willing to evaluate candidate rivers on a case-by-case basis and to recommend suitability for those segments which meet the County's established criteria.

<u>Alternative 3- Inconsistent.</u> Death Hollow Creek, Mamie Creek, Pine Creek, Steep Creek and The Gulch have been evaluated as part of Garfield County's General Management Plan and do not meet eligibility and suitability requirements to be considered for the Wild and Scenic Rivers system. In addition, the Forest Service has failed to evaluate outstandingly remarkable values and suitability comparing similar values in National Parks located within the County. The streams identified in Alternative 3 do not meet eligibility and suitability standards when compared with other areas in the County.

<u>Alternative 4- Consistent</u>. This alternative is consistent with Garfield County's General Management Plan, program and policy. It completes the process through the suitability phase and does not recommend any additional rivers as suitable for Wild and Scenic

River designation. It should be noted that Garfield County does not oppose designation for eligible and suitable segments when evaluated in accordance with Garfield County's General Management Plan. However, segments considered in the DEIS failed to meet eligibility, and/or suitability requirements established in the County's plan. Protected values do not meet outstandingly remarkable standards for Garfield County, are not regionally significant, are not river related, are not worthy additions to the national system, are not supported by local government and are unsupported by comparative analysis with more detailed evaluations. Garfield County is willing to evaluate candidate rivers on a case-by-case basis and to recommend suitability for those segments which meet the County's established criteria.

<u>Alternative 5- Inconsistent</u>. Death Hollow Creek, East Fork Boulder Creek, Mamie Creek, Pine Creek, Slick Rock Canyon, Cottonwood Canyon, Steep Creek, and The Gulch have been evaluated as part of Garfield County's General Management Plan and do not meet eligibility and suitability requirements to be considered for the Wild and Scenic Rivers system. In addition, the Forest Service has failed to evaluate outstandingly remarkable values and suitability comparing similar values in National Parks located within the County. The streams identified in Alternative 5 do not meet eligibility and suitability standards when compared with other areas in the County.

<u>Alternative 6- Inconsistent.</u> Death Hollow Creek has been evaluated as part of Garfield County's General Management Plan and does not meet eligibility and suitability requirements to be considered for the Wild and Scenic Rivers system. In addition, the Forest Service has failed to evaluate outstandingly remarkable values and suitability comparing similar values in National Parks located within the County. The stream identified in Alternative 6 does not meet eligibility and suitability standards when compared with other areas in the County.

2. Environmental Consequences. The Forest Service has failed to adequately consider existing rules, laws and regulations, which impact potential Wild and Scenic Rivers. The DEIS is replete with inadequate analysis, failure to consider existing conditions and other deficiencies. Four examples are presented for illustrative purposes.

Example 1. Several streams located in Garfield County are currently located in designated wilderness, wilderness study areas or in areas designated for protection by the Garfield County General Management Plan. Protection of resources in these areas is already afforded by provisions of the Wilderness Act and interim management authority. Ground disturbing activities which could harm purported outstandingly remarkable values are already prohibited. The Forest Service DEIS fails to recognize protections offered under other provisions of law. Although the Forest Service has generally alluded to protections provided in wilderness and research/natural areas, it has failed to describe with specificity the segments that would continue to be protected by existing laws and regulations.

Example 2. Page 3 -- 40 of the document discusses impacts common to Alternatives 3, 4, 5, 6 and indicates *All alternatives protect historic, prehistoric and cultural resources. However, designation and development of a comprehensive river management plan will provide added protection through: likelihood of additional cultural surveys; development*

of an interpretive plan that would lead to improve cultural awareness and protection; and prohibition of dams and additional limitations on roads, stream crossings, motorized use and mineral entry. Garfield County's General Management Plan calls out these items as goals and objectives for cultural/historic resources. In addition, the County's plan provides specific criteria for cultural outstandingly remarkable values and calls upon the Forest Service to utilize existing laws to accomplish common goals. The Forest Service has failed to consider Garfield County's General Management Plan and has failed to disclose that stream segments considered in Garfield County already have the protections described in this section.

Example 3. Garfield County has designated the Box-Death Hollow Wilderness Area as suitable for wilderness protection and has also designated the Phipps Death Hollow WSA suitable for similar protection. Designation of Wild and Scenic Rivers, within these wilderness areas is inconsistent with the concept of outstanding opportunities for solitude associated with wilderness experience. The Wild and Scenic River designation will bring attention to the rivers and will likely result in increased tourism. In as much as outstanding remarkable values are already protected by provisions of the Wilderness Act, no positive environmental consequences will occur as a result of a finding of suitability.

Example 4. The document is speculative in nature and indicates the Forest Service has insufficient information to make a reasonable decision. Throughout the DEIS, authors have indicated that previous studies did not specify why values were considered outstandingly remarkable. Furthermore authors indicated more information and research is needed. (See descriptions for Mamie Creek and Pine Creek regarding geologic and hydrologic outstandingly remarkable values). Authors also indicate analysis is lost or unknown. Conclusions presented in the DEIS are unjustified and amount to little more than capricious guessing.

Specific River Segments

The following comments are associated with the suitability report for individual river segments in Garfield County contained in Volume II Appendices A-E.

East Fork of Boulder Creek

Eligibility. The DEIS and Appendix 4, Wild and Scenic River Eligibility, Grand Staircase-Escalante National Monument, (GSENM), 1998 fail to provide or describe ORVs in detail in accordance with section 1B of the Wild and Scenic Rivers Act.

The summary of outstandingly remarkable values fails to meet criteria established for Garfield County and necessary to be considered outstandingly remarkable within the region of comparison. The analysis also fails to consider scenic values associated with National Parks in the County, cultural and historical values associated with the area, recreational values and opportunities for hiking on the Great Western trail, in National Parks in the Box-Death Hollow Wilderness Area, and on numerous other trails/areas. Outstandingly remarkable status associated with fish values is also absent. The mere

5

presence of trout in an area does not constitute an outstandingly remarkable value. The DEIS fails to comply with the Forest Service's adopted Process and Criteria for Interagency Use (see pages 5-7, Appendix B and Appendix C.) The stream is not known as a regional trout fishery, is not well known in the County and attracts few fishermen to the area.

Suitability Report Socioeconomic Environment

The document describes a recent Visitors Study of Grand Staircase-Escalante National Monument. It should be noted that the visitors study examined front country areas exclusively and did not deal with primitive recreation. The average group amount spent (estimated at \$500 for a group of three) considered only front country recreation. The Bureau of Land Management's Statewide Final Environmental Impact Statement associated with wilderness study areas determined the average expenditure per visitor day for primitive recreation was approximately \$4.10. Garfield County has adopted the \$500 figure for a three-member group in the front country and the \$4.10 per visitor use day in primitive recreation. Application of front country economic data in back country / primitive settings is incorrect and unjustified. Garfield County calls upon the Forest Service to re-evaluate socioeconomic impacts, using values previously determined by the federal government for back country visitation and adopted by Garfield County.

It should also be noted that the Forest Service includes Garfield County's special designations (Monuments, National Parks and Recreation Areas) for descriptive purposes, but has inconsistently, arbitrarily and capriciously failed to evaluate the scenic values of such areas when considering outstandingly remarkable values and regions of comparison.

Garfield County disputes speculative and unsupported statements indicating that the river segments and areas below highway 12 are regularly used by residents of Wayne County. Garfield County believes the statements are exaggerated / unfounded and requests backup information and data, including visitor use surveys, documenting the percentage of visitors from various counties in the state.

Suitability Factor Assessment.

1. Garfield County's General Management Plan has determined that this river is not eligible or suitable for Wild and Scenic River designation. Consequently, Garfield County will not participate in shared preservation and administration of the river, including costs, should it be proposed for inclusion in the national system. However, Garfield County does recognize the recreation and multiple use value of river corridors and will participate in management and administration, including costs, to the extent that they are consistent with Garfield County General Management Plan.

2. Garfield County has recently adopted a detailed resource management plan including recommendations for Wild and Scenic Rivers. Garfield County is willing to participate fully with other state and federal agencies in protecting outstandingly remarkable values

on federal and nonfederal lands which the County has determined are eligible and suitable for Wild and Scenic River designation. It should be noted that Garfield County's General Management Plan, land-use management policy, Recreation Opportunity Spectrum, and land-use designations are in conflict with designating East Fork Boulder Creek as a Wild and Scenic River.

3. Garfield County opposes designation of East Fork of Boulder Creek as a Wild and Scenic River. The County also finds such designation inconsistent with the County's General Management Plan, program, policy and that such designation is detrimental to the custom, culture, socioeconomic base, health, and wealth of the County.

4. It should be noted that the GSENM management plan is inconsistent with Garfield County's General Management Plan. BLM's land-use planning handbook requires that Special or unscheduled evaluations may also be required to review unexpected management actions or significant changes in the related plans of Indian tribes, other federal agencies, and state and local governments (see page 34 H-1601-1, Land Use Planning Handbook.) It is anticipated that the BLM will be required to revise its management plan to bring it into consistency with Garfield County's General Management Plan. Assuming BLM will comply with its own planning regulations, any designation of the East Fork of Boulder Creek on Forest lands will then be inconsistent with adjacent agency plans.

5. The suitability of this river segment is also questioned based on established visitation. The DEIS indicates the trail adjacent to the stream receives low to moderate use during summer months. Lower Calf Creek Falls receives hundreds of hikers per day in summer months. Spooky and Peekaboo slot canyons also receive significantly greater visitation than East Fork of Boulder Creek. These facts would indicate that East Fork of Boulder Creek is not a regionally significant recreation destination, is not suitable for designation and is not a worthy addition to the national Wild and Scenic Rivers system. East Fork of Boulder Creek is only one of the many tributaries to the Escalante River and does not provide any documented or significant contribution to the river system or basin integrity.

6. There is no evidence that Garkane Energy and the Boulder Community Alliance are interested in supporting Wild and Scenic designation of East Fork of Boulder Creek with volunteer commitments or funding. In fact, the purposes of the Wild and Scenic Rivers Act are contrary to Garkane Energy efforts to develop hydroelectric power. Statements that "They may have a future interest in volunteer opportunities" indicate there is no present interest.

Omitted Items

The Process and Criteria for Interagency Use associated with Wild and Scenic River review in the State of Utah requires 1) analysis of characteristics which do or do not make the area a worthy addition to the national system, and 2) evaluation of existing resource protections. The Forest Service has failed to provide data required by the Process and Criteria. Garfield County also finds that the limited flow, the common nature of the purported outstandingly remarkable values (when compared to similar

7

features in the County / region) and the existing resource protections available to the stream make East Fork of Boulder Creek an unworthy and unsuitable addition to the national system.

Pine Creek

Eligibility. The DEIS and Appendix 4, Wild and Scenic River Eligibility, Grand Staircase-Escalante National Monument, (GSENM), 1998 fail to provide or describe ORVs in detail in accordance with section 1B of the Wild and Scenic Rivers Act.

The summary of outstandingly remarkable values fails to meet criteria established for Garfield County and necessary to be considered outstandingly remarkable within the region of comparison. The analysis also fails to consider scenic values associated with National Parks in the County, cultural and historical values associated with the area, recreational values and opportunities for hiking on the Great Western trail, in National Parks in the Box-Death Hollow Wilderness Area, and on numerous other trails/areas. Outstandingly remarkable status associated with ecological values is also absent. The mere presence of trout in an area does not constitute an outstandingly remarkable ecological value. The DEIS fails to comply with the Forest Service's adopted Process and Criteria for Interagency Use (see pages 5-7, Appendix B and Appendix C.) The stream is not known as a regional trout fishery, is not used significantly by local fishermen and attracts few fishermen to the area.

The DEIS indicates the previous eligibility report did not specify why the geological value is remarkable and that more information and research is needed. Any conclusion that an outstandingly remarkable geological value exists without completion of additional information and research is speculative and unsupported. Garfield County asserts that the geological nature of Pine Creek is similar to numerous other locations in the County and region and fails to provide any outstandingly remarkable characteristics.

Suitability Report Socioeconomic Environment

The document describes a recent Visitors Study of Grand Staircase-Escalante National Monument. It should be noted that the visitors study examined front country areas exclusively and did not deal with primitive recreation. The average group amount spent (estimated at \$500 for a group of three) considered only front country recreation. The Bureau of Land Management's Statewide Final Environmental Impact Statement associated with wilderness study areas determined that the average expenditure per visitor day for primitive recreation was approximately \$4.10. Garfield County has adopted the \$500 figure for a three-member group in the front country and the \$4.10 per visitor use day in primitive recreation. Application of front country economic data in back country / primitive settings is incorrect and unjustified. Garfield County calls upon the Forest Service to re-evaluate socioeconomic impacts, using values previously determined by the federal government for back country visitation and adopted by Garfield County.

It should also be noted that the Forest Service includes Garfield County's special designations (Monuments, National Parks and Recreation Areas) for descriptive purposes, but has inconsistently, arbitrarily and capriciously failed to evaluate the scenic values of such areas when considering outstandingly remarkable values and regions of comparison.

The mere presence of Brown trout and cutthroat trout do not constitute an outstandingly remarkable value. Numerous River segments in the County and region contained similar ecological values. Additional information and research is required.

Suitability Factor Assessment.

1. Garfield County's General Management Plan has determined that this river is not eligible or suitable for Wild and Scenic River designation. Consequently, Garfield County will not participate in shared preservation and administration of the river, including costs, should it be proposed for inclusion in the national system. However, Garfield County does recognize the recreation and multiple use value of river corridors and will participate in management and administration, including costs, to the extent that they are consistent with Garfield County General Management Plan.

2. Garfield County has recently adopted a detailed resource management plan including recommendations for Wild and Scenic Rivers. Garfield County is willing to participate fully with other state and federal agencies in protecting outstandingly remarkable values on federal and nonfederal lands which the County has determined are eligible and suitable for Wild and Scenic River designation. It should be noted that Garfield County's General Management Plan, land-use management policy, Recreation Opportunity Spectrum, and land-use designations are in conflict with designating East Fork Boulder Creek as a Wild and Scenic River.

3. Garfield County opposes designation of East Fork of Boulder Creek as a Wild and Scenic River. The County also finds such designation inconsistent with the County's General Management Plan, program, policy and that such designation is detrimental to the custom, culture, socioeconomic base, health, and wealth of the County.

4. It should be noted that the GSENM management plan is inconsistent with Garfield County's General Management Plan. BLM's land-use planning handbook requires that Special or unscheduled evaluations may also be required to review unexpected management actions or significant changes in the related plans at the Indian tribes, other federal agencies, and state and local governments (see page 34 H-1601-1, Land Use Planning Handbook.) It is anticipated that the BLM will be required to revise its management plan to bring it into consistency with Garfield County's General Management Plan. Assuming BLM will comply with its own planning regulations, any designation of the Pine Creek on Forest lands will then be inconsistent with adjacent agency plans.

5. The recreational value of this river segment is also questioned based on establish visitation. The DEIS indicates the trail adjacent to the stream receives an average of two to three hikers per day during summer months. Lower Calf Creek Falls receives hundreds of hikers per day in summer months. Spooky and Peekaboo slot canyons also receive significantly greater visitation than Pine Creek. These facts would indicate that Pine Creek is not suitable for designation and is not a worthy addition to the national Wild and Scenic Rivers system. Pine Creek is only one of the many tributaries to the Escalante River and does not provide any documented or significant contribution to the river system or basin integrity.

UT0383

6. There is no evidence that Garkane Energy and the Boulder Community Alliance are interested in supporting Wild and Scenic designation of Pine Creek with volunteer commitments or funding. In fact, the purposes of the Wild and Scenic Rivers Act are contrary to Garkane Energy efforts to develop hydroelectric power. Statements that "They may have a future interest in volunteer opportunities" indicate there is no present interest.

Omitted Items

The Process and Criteria for Interagency Use associated with Wild and Scenic River review in the State of Utah requires 1) analysis of characteristics, which do or do not make the area a worthy addition to the national system, and 2) evaluation of existing resource protections. The Forest Service has failed to provide data required by the Process and Criteria. Garfield County also finds that the limited flow, the common nature of the purported outstandingly remarkable values (when compared to similar features in the County / region) and the existing resource protections available to the stream make Pine Creek an unworthy and unsuitable addition to the national system.

Mamie Creek

Eligibility. The DEIS and Appendix 4, Wild and Scenic River Eligibility, Grand Staircase-Escalante National Monument, (GSENM), 1998 fail to provide or describe ORVs in detail in accordance with section 1B of the Wild and Scenic Rivers Act.

The summary of outstandingly remarkable values fails to meet criteria established for Garfield County and necessary to be considered outstandingly remarkable within the region of comparison. The analysis also fails to consider scenic values associated with National Parks in the County, cultural and historical values associated with the area, recreational values and opportunities for hiking on the Great Western trail, in National Parks, in the Box-Death Hollow Wilderness Area, and on numerous other trails/areas. The DEIS fails to comply with the Forest Service's adopted Process and Criteria for Interagency Use (see pages 5-7, Appendix B and Appendix C.)

The DEIS indicates the previous eligibility report did not specify why scenic, geological and ecological values were determined to be remarkable and that more information and research is needed. Any conclusion that an outstandingly remarkable scenic, geological or ecological value exists without additional information and research is speculative and unsupported. Garfield County asserts that the scenic, geological and ecological nature of Mamie Creek is similar to numerous other locations in Garfield County and fails to provide any outstandingly remarkable characteristics.

Suitability Report Socioeconomic Environment

The document describes a recent Visitors Study of Grand Staircase-Escalante National Monument. It should be noted that the visitors study examined front country areas exclusively and did not deal with primitive recreation. The average group amount spent (estimated at \$500 for a group of three) considered only front country recreation. The Bureau of Land Management's Statewide Final Environmental Impact Statement associated with wilderness study areas determined the average expenditure per visitor day for primitive recreation was approximately \$4.10. Garfield County has adopted the \$500 figure for a three-member group in the front country and the \$4.10 per visitor use day in primitive recreation. Application of front country economic data in back country / primitive settings is incorrect and unjustified. Garfield County calls upon the Forest Service to re-evaluate socioeconomic impacts, using values previously determined by the federal government for back country visitation and adopted by Garfield County.

It should also be noted that the Forest Service includes Garfield County's special designations (Monuments, National Parks and Recreation Areas) for descriptive purposes, but has inconsistently, arbitrarily and capriciously failed to evaluate the scenic values of such areas when considering outstandingly remarkable values and regions of comparison.

The DEIS documents recreational use is very low, is part of a "brutal" trip and the area is very remote and access is difficult. These characteristics detract from its regional significance, diminish its value for the national system, and cause Mamie Creek to be an unworthy addition to the system.

Suitability Factor Assessment.

1. Garfield County's General Management Plan has determined that Mamie Creek is often dry and is not eligible or suitable for Wild and Scenic River designation. Consequently, Garfield County will not participate in shared preservation and administration of the river, including costs, should it be proposed for inclusion in the national system. However, Garfield County does recognize the recreation and multiple use value of river corridors and will participate in management and administration, including costs, to the extent that they are consistent with Garfield County General Management Plan.

2. Garfield County has recently adopted a detailed resource management plan including recommendations for Wild and Scenic Rivers. Garfield County is willing to participate fully with other state and federal agencies in protecting outstandingly remarkable values on federal and nonfederal lands which the County has determined are eligible and suitable for Wild and Scenic River designation. It should be noted that Garfield County's

General Management Plan, land-use management policy, Recreation Opportunity Spectrum, and land-use designations are in conflict with designating Mamie Creek as a Wild and Scenic River.

3. Garfield County opposes designation of Mamie Creek as a Wild and Scenic River. The County also finds such designation inconsistent with the County's General Management Plan, program, policy and that such designation is detrimental to the custom, culture, socioeconomic base, health, and wealth of the County.

4. It should be noted that the GSENM management plan is inconsistent with Garfield County's General Management Plan. BLM's land-use planning handbook requires that Special or unscheduled evaluations may also be required to review unexpected management actions or significant changes in the related plans at the Indian tribes, other federal agencies, and state and local governments (see page 34 H-1601-1, Land Use Planning Handbook.) It is anticipated that the BLM will be required to revise its management plan to bring it into consistency with Garfield County's General Management Plan. Assuming BLM will comply with its own planning regulations, any designation of the Mamie Creek on Forest lands will then be inconsistent with adjacent agency plans.

5. Suitability report authors indicate that recreation is of Mamie Creek is very low. This would indicate that recreational values are not outstandingly remarkable and are "very low." Lower Calf Creek Falls receives hundreds of hikers per day in summer months. Spooky and Peekaboo slot canyons also receive significantly greater visitation than Mamie Creek. These facts would indicate that Mamie Creek is not suitable for designation and is not a worthy addition to the national Wild and Scenic Rivers system. Mamie Creek is ephemeral and does not provide any documented or significant contribution to the river system or basin integrity.

6. There is no evidence that Garkane Energy and the Boulder Community Alliance are interested in supporting Wild and Scenic designation of Mamie Creek with volunteer commitments or funding. In fact, the purposes of the Wild and Scenic Rivers Act are contrary to Garkane Energy efforts to develop hydroelectric power. Statements that "They may have a future interest in volunteer opportunities" indicate there is no present interest.

Omitted Items

The Process and Criteria for Interagency Use associated with Wild and Scenic River review in the State of Utah requires 1) analysis of characteristics, which do or do not make the area a worthy addition to the national system, and 2) evaluation of existing resource protections. The Forest Service has failed to provide data required by the Process and Criteria. Garfield County also finds that the ephemeral flow, the common nature of the purported outstandingly remarkable values (when compared to similar features in the County / region) and the existing resource protections available to the stream make it an unworthy and unsuitable addition to the national system.

Death Hollow

Eligibility. The DEIS and Appendix 4, Wild and Scenic River Eligibility, Grand Staircase-Escalante National Monument, (GSENM), 1998 fail to provide or describe ORVs in detail in accordance with section 1B of the Wild and Scenic Rivers Act.

The summary of outstandingly remarkable values fails to meet criteria established for Garfield County and necessary to be considered outstandingly remarkable within the region of comparison. The analysis also fails to consider scenic values associated with National Parks in the County, perennial streams within the region of comparison and recreational opportunities for hiking on the Great Western trail and in National Parks, Monuments and Recreation Areas. The DEIS fails to comply with the Forest Service's adopted Process and Criteria for Interagency Use (see pages 5-7, Appendix B and Appendix C.)

The DEIS indicates that the previous eligibility report did not specify why the ecological value is remarkable and more information and research is needed. Any conclusion that an outstandingly remarkable ecological value exists without additional information and research is speculative and unsupported. Garfield County asserts that the ecological nature of Death Hollow is similar to numerous other locations in the County and region and fails to provide any outstandingly remarkable characteristics. Numerous River segments in the County and region contained similar values. Additional information and research is required.

The DEIS states that the segment is ephemeral with flows typically occurring Dec. through May. Few if any visitors are present at that time. When accessible, Death Hollow is typically dry and does not qualify for Wild and Scenic River consideration.

Suitability Report Socioeconomic Environment

The document describes a recent Visitors Study of Grand Staircase-Escalante National Monument. It should be noted that the visitors study examined front country areas exclusively and did not deal with primitive recreation. The average group amount spent (estimated at \$500 for a group of three) considered only front country recreation. The Bureau of Land Management's Statewide Final Environmental Impact Statement associated with wilderness study areas determined the average expenditure per visitor day for primitive recreation was approximately \$4.10. Garfield County has adopted the \$500 figure for a three-member group in the front country and the \$4.10 per visitor use day in primitive recreation. Application of front country economic data in back country / primitive settings is incorrect and unjustified. Garfield County calls upon the Forest Service to re-evaluate socioeconomic impacts, using values previously determined by the federal government for back country visitation and adopted by Garfield County.

It should also be noted that the Forest Service includes Garfield County's special designations (Monuments, National Parks and Recreation Areas) for descriptive purposes, but has inconsistently, arbitrarily and capriciously failed to evaluate the scenic

values of such areas when considering outstandingly remarkable values and regions of comparison.

Garfield County disputes speculative and unsupported statements indicating the river segments and areas below highway 12 are regularly used by residents of Wayne County. Garfield County believes the statements are exaggerated / unfounded and requests backup information and data, including visitor use surveys, documenting the percentage of visitors from various counties in the state.

Suitability Factor Assessment.

1. Garfield County's General Management Plan has determined that this river is not eligible or suitable for Wild and Scenic River designation. Consequently, Garfield County will not participate in shared preservation and administration of Death Hollow, including costs, should it be proposed for inclusion in the national system. However, Garfield County does recognize the recreation and multiple use value of river corridors and will participate in management and administration, including costs, to the extent that they are consistent with Garfield County General Management Plan.

2. Garfield County has recently adopted a detailed resource management plan including recommendations for Wild and Scenic Rivers. Garfield County is willing to participate fully with other state and federal agencies in protecting outstandingly remarkable values on federal and nonfederal lands which the County has determined are eligible and suitable for Wild and Scenic River designation. It should be noted that Garfield County's General Management Plan, land-use management policy, Recreation Opportunity Spectrum, and land-use designations are in conflict with designating Death Hollow as a Wild and Scenic River.

3. Garfield County opposes designation of Death Hollow as a Wild and Scenic River. The County also finds such designation inconsistent with the County's General Management Plan, program, policy and that such designation is detrimental to the custom, culture, socioeconomic base, health, and wealth of the County.

4. It should be noted that the GSENM management plan is inconsistent with Garfield County's General Management Plan. BLM's land-use planning handbook requires that Special or unscheduled evaluations may also be required to review unexpected management actions or significant changes in the related plans at the Indian tribes, other federal agencies, and state and local governments (see page 34 H-1601-1, Land Use Planning Handbook.) It is anticipated that the BLM will be required to revise its management plan to bring it into consistency with Garfield County's General Management Plan. Assuming BLM will comply with its own planning regulations, any designation of the Death Hollow on Forest lands will then be inconsistent with adjacent agency plans.

5. Suitability report authors indicate that recreation in Death Hollow is very low and "brutal." This would indicate that recreational values are not outstandingly remarkable

and are "very low." The suitability of this River segment is also questioned based on established visitation. Lower Calf Creek Falls receives hundreds of hikers per day in summer months. Spooky and Peekaboo slot canyons also receive significantly greater visitation than Death Hollow. These facts would indicate that Death Hollow is not suitable for designation and is not a worthy addition to the national Wild and Scenic Rivers system. Death Hollow is ephemeral and does not provide any documented or significant contribution to the river system or basin integrity.

6. There is no evidence that Garkane Energy and the Boulder Community Alliance are interested in supporting Wild and Scenic designation of Pine Creek with volunteer commitments or funding. In fact, the purposes of the Wild and Scenic Rivers Act are contrary to Garkane Energy efforts to develop hydroelectric power. Statements that "They may have a future interest in volunteer opportunities" indicate there is no present interest.

Omitted Items

The Process and Criteria for Interagency Use associated with Wild and Scenic River review in the State of Utah requires 1) analysis of characteristics, which do or do not make the area a worthy addition to the national system, and 2) evaluation of existing resource protections. The Forest Service has failed to provide data required by the Process and Criteria. Garfield County also finds that the limited flow, the common nature of the purported outstandingly remarkable values (when compared to similar features in the County / region) and the existing resource protections available to the stream make Death Hollow an unworthy and unsuitable addition to the national system.

Slick Rock Canyon

Eligibility. The DEIS and Appendix 4, Wild and Scenic River Eligibility, Grand Staircase-Escalante National Monument, (GSENM), 1998 fail to provide or describe ORVs in detail in accordance with section 1B of the Wild and Scenic Rivers Act.

The summary of outstandingly remarkable values fails to meet criteria established for Garfield County and necessary to be considered outstandingly remarkable within the region of comparison. The analysis indicates details associated with eligibility analysis were lost. The Forest Service has the responsibility to reproduce the analysis and demonstrate the river meets established criteria. Contrast of color, texture and slope, low level recreation use, the intermittent use by native Americans and pioneers, and riparian vegetation are common to Garfield County. The DEIS fails to comply with the Forest Service's adopted Process and Criteria for Interagency Use (see pages 5-7, Appendix B and Appendix C.) The speculative, undocumented nature of the Slick Rock Canyon analysis is an abrogation of federal responsibility.

The DEIS provides insufficient information why the scenic, geological, and ecological values are remarkable, and more information and research is needed. Any conclusion that an outstandingly remarkable value exists without completion of additional information and research is speculative and unsupported. Garfield County asserts that the nature of

Slick Rock Canyon is similar to numerous other locations in the County and region and fails to provide any outstandingly remarkable characteristics.

Suitability Report Socioeconomic Environment

The document describes a recent Visitors Study of Grand Staircase-Escalante National Monument. It should be noted that the visitors study examined front country areas exclusively and did not deal with primitive recreation. The average group amount spent (estimated at \$500 for a group of three) considered only front country recreation. The Bureau of Land Management's Statewide Final Environmental Impact Statement associated with wilderness study areas determined that the average expenditure per visitor day for primitive recreation was approximately \$4.10. Garfield County has adopted the \$500 figure for a three-member group in the front country and the \$4.10 per visitor use day in primitive recreation. Application of front country economic data in back country / primitive settings is incorrect and unjustified. Garfield County calls upon the Forest Service to re-evaluate socioeconomic impacts, using values previously determined by the federal government for back country visitation and adopted by Garfield County.

It should also be noted that the Forest Service includes Garfield County's special designations (Monuments, National Parks and Recreation Areas) for descriptive purposes, but has inconsistently, arbitrarily and capriciously failed to evaluate the scenic, recreational, geological and ecological values of such areas when considering outstandingly remarkable values and regions of comparison.

Garfield County disputes speculative and unsupported statements indicating the river segments are regularly used by residents of Wayne County. Garfield County believes the statements are exaggerated / unfounded and requests backup information and data, including visitor use surveys, documenting the percentage of visitors from various counties in the state.

Suitability Factor Assessment.

1. Garfield County's General Management Plan has determined that this river is not eligible or suitable for Wild and Scenic River designation. Consequently, Garfield County will not participate in shared preservation and administration of Slick Rock Canyon, including costs, should it be proposed for inclusion in the national system.

2. Garfield County has recently adopted a detailed resource management plan including recommendations for Wild and Scenic Rivers. Garfield County is willing to participate fully with other state and federal agencies in protecting outstandingly remarkable values on federal and nonfederal lands which the County has determined are eligible and suitable for Wild and Scenic River designation. It should be noted that Garfield County's General Management Plan, land-use management policy, Recreation Opportunity Spectrum, and land-use designations are in conflict with designating Slick Rock Canyon as a Wild and Scenic River.

UTD333

3. Garfield County opposes designation of Slick Rock Canyon as a Wild and Scenic River. The County also finds such designation inconsistent with the County's General Management Plan, program, policy and that such designation is detrimental to the custom, culture, socioeconomic base, health, and wealth of the County.

4. It should be noted that the GSENM management plan is inconsistent with Garfield County's General Management Plan. BLM's land-use planning handbook requires that Special or unscheduled evaluations may also be required to review unexpected management actions or significant changes in the related plans at the Indian tribes, other federal agencies, and state and local governments (see page 34 H-1601-1, Land Use Planning Handbook.) It is anticipated that the BLM will be required to revise its management plan to bring it into consistency with Garfield County's General Management Plan. Assuming BLM will comply with its own planning regulations, any designation of the Slick Rock Canyon on Forest lands will then be inconsistent with adjacent agency plans.

5. Suitability report authors indicate that recreation is of Slick Rock Canyon is considered low level use. This would indicate that recreational values are not outstandingly remarkable and are "low level." The suitability of this River segment is also question based on establish visitation. Lower Calf Creek Falls receives hundreds of hikers per day in summer months. Spooky and Peekaboo slot canyons also receive significantly greater visitation than Slick Rock Canyon. These facts would indicate that Slick Rock Canyon is not suitable for designation and is not a worthy addition to the national Wild and Scenic Rivers system. Slick Rock Canyon is only one of the many canyons in Garfield County and does not provide any documented or significant flow/contribution to the river system or basin integrity.

6. There is no evidence that Boulder Outdoor Survival School is interested in supporting Wild and Scenic designation of Slick Rock Canyon with volunteer commitments or funding. No commitment has been expressed, and any implication of support is speculative.

Omitted Items

The Process and Criteria for Interagency Use associated with Wild and Scenic River review in the State of Utah requires 1) analysis of characteristics, which do or do not make the area a worthy addition to the national system, and 2) evaluation of existing resource protections. The Forest Service has failed to provide data required by the Process and Criteria. Garfield County also finds that the limited flow, the common nature of the purported outstandingly remarkable values (when compared to similar features in the County / region) and the existing resource protections available to Slick Rock Canyon make it an unworthy and unsuitable addition to the national system.

Slick Rock Canyon

Eligibility. The DEIS and Appendix 4, Wild and Scenic River Eligibility, Grand Staircase-Escalante National Monument, (GSENM), 1998 fail to provide or describe ORVs in detail in accordance with section 1B of the Wild and Scenic Rivers Act.

The summary of outstandingly remarkable values fails to meet criteria established for Garfield County and necessary to be considered outstandingly remarkable within the region of comparison. The analysis indicates details associated with eligibility analysis were lost. The Forest Service has the responsibility to reproduce the analysis and demonstrate the river meets established criteria. Contrast of color, texture and slope, low level recreation use, the intermittent use by native Americans and pioneers, and riparian vegetation are common to Garfield County. The DEIS fails to comply with the Forest Service's adopted Process and Criteria for Interagency Use (see pages 5-7, Appendix B and Appendix C.) The speculative, undocumented nature of the Slick Rock Canyon analysis is an abrogation of federal responsibility.

The DEIS provides insufficient information why the scenic, geological, cultural, and ecological values are remarkable, and more information and research is needed. Any conclusion that an outstandingly remarkable value exists without completion of additional information and research is speculative and unsupported. Garfield County asserts that the nature of Slick Rock Canyon is similar to numerous other locations in the County and region and fails to provide any outstandingly remarkable characteristics.

Suitability Report Socioeconomic Environment

The document describes a recent Visitors Study of Grand Staircase-Escalante National Monument. It should be noted that the visitors study examined front country areas exclusively and did not deal with primitive recreation. The average group amount spent (estimated at \$500 for a group of three) considered only front country recreation. The Bureau of Land Management's Statewide Final Environmental Impact Statement associated with wilderness study areas determined that the average expenditure per visitor day for primitive recreation was approximately \$4.10. Garfield County has adopted the \$500 figure for a three-member group in the front country and the \$4.10 per visitor use day in primitive recreation. Application of front country economic data in back country / primitive settings is incorrect and unjustified. Garfield County calls upon the Forest Service to re-evaluate socioeconomic impacts, using values previously determined by the federal government for back country visitation and adopted by Garfield County.

It should also be noted that the Forest Service includes Garfield County's special designations (Monuments, National Parks and Recreation Areas) for descriptive purposes, but has inconsistently, arbitrarily and capriciously failed to evaluate the scenic, recreational, geological and ecological values of such areas when considering outstandingly remarkable values and regions of comparison.

Garfield County disputes speculative and unsupported statements indicating the river segments are regularly used by residents of Wayne County. Garfield County believes the statements are exaggerated / unfounded and requests backup information and data, including visitor use surveys, documenting the percentage of visitors from various counties in the state.

Suitability Factor Assessment.

1. Garfield County's General Management Plan has determined that this river is not eligible or suitable for Wild and Scenic River designation. Consequently, Garfield County will not participate in shared preservation and administration of Slick Rock Canyon, including costs, should it be proposed for inclusion in the national system.

2. Garfield County has recently adopted a detailed resource management plan including recommendations for Wild and Scenic Rivers. Garfield County is willing to participate fully with other state and federal agencies in protecting outstandingly remarkable values on federal and nonfederal lands which the County has determined are eligible and suitable for Wild and Scenic River designation. It should be noted that Garfield County's General Management Plan, land-use management policy, Recreation Opportunity Spectrum, and land-use designations are in conflict with designating Slick Rock Canyon as a Wild and Scenic River.

3. Garfield County opposes designation of Slick Rock Canyon as a Wild and Scenic River. The County also finds such designation inconsistent with the County's General Management Plan, program, policy and that such designation is detrimental to the custom, culture, socioeconomic base, health, and wealth of the County.

4. It should be noted that the GSENM management plan is inconsistent with Garfield County's General Management Plan. BLM's land-use planning handbook requires that Special or unscheduled evaluations may also be required to review unexpected management actions or significant changes in the related plans at the Indian tribes, other federal agencies, and state and local governments (see page 34 H-1601-1, Land Use Planning Handbook.) It is anticipated that the BLM will be required to revise its management plan to bring it into consistency with Garfield County's General Management Plan. Assuming BLM will comply with its own planning regulations, any designation of the Slick Rock Canyon on Forest lands will then be inconsistent with adjacent agency plans.

5. Suitability report authors indicate that recreation is of Slick Rock Canyon is considered low level use. This would indicate that recreational values are not outstandingly remarkable and are "low level." The suitability of this River segment is also question based on establish visitation. Lower Calf Creek Falls receives hundreds of hikers per day in summer months. Spooky and Peekaboo slot canyons also receive significantly greater visitation than Slick Rock Canyon. These facts would indicate that Slick Rock Canyon is not suitable for designation and is not a worthy addition to the national Wild and Scenic Rivers system. Slick Rock Canyon is only one of the many

4. It should be noted that the GSENM management plan is inconsistent with Garfield County's General Management Plan. BLM's land-use planning handbook requires that Special or unscheduled evaluations may also be required to review unexpected management actions or significant changes in the related plans at the Indian tribes, other federal agencies, and state and local governments (see page 34 H-1601-1, Land Use Planning Handbook.) It is anticipated that the BLM will be required to revise its management plan to bring it into consistency with Garfield County's General Management Plan. Assuming BLM will comply with its own planning regulations, any designation of the Cottonwood Canyon on Forest lands will then be inconsistent with adjacent agency plans.

5. Suitability report authors indicate that recreation is of Cottonwood Canyon is considered low use. This would indicate that recreational values are not outstandingly remarkable and are "low." The suitability of this river segment is also question based on establish visitation. Lower Calf Creek Falls receives hundreds of hikers per day in summer months. Spooky and Peekaboo slot canyons also receive significantly greater visitation than Slick Rock Canyon. These facts would indicate that Cottonwood Canyon is not suitable for designation and is not a worthy addition to the national Wild and Scenic Rivers system. Cottonwood Canyon is only one of the many canyons in Garfield County and does not provide any documented or significant flow/contribution to the river system or basin integrity.

6. There is no evidence that Boulder Outdoor Survival School is interested in supporting Wild and Scenic designation of Cottonwood Canyon with volunteer commitments or funding. No commitment has been expressed, and any implication of support is speculative.

Omitted Items

The Process and Criteria for Interagency Use associated with Wild and Scenic River review in the State of Utah requires 1) analysis of characteristics, which do or do not make the area a worthy addition to the national system, and 2) evaluation of existing resource protections. The Forest Service has failed to provide data required by the Process and Criteria. Garfield County also finds that the limited flow, the common nature of the purported outstandingly remarkable values (when compared to similar features in the County / region) and the existing resource protections available to Cottonwood Canyon make it an unworthy and unsuitable addition to the national system.

The Gulch

Eligibility. The DEIS and Appendix 4, Wild and Scenic River Eligibility, Grand Staircase-Escalante National Monument, (GSENM), 1998 fail to provide or describe ORVs in detail in accordance with section 1B of the Wild and Scenic Rivers Act.

The summary of outstandingly remarkable values fails to meet criteria established for Garfield County and necessary to be considered outstandingly remarkable within the canyons in Garfield County and does not provide any documented or significant flow/contribution to the river system or basin integrity.

6. There is no evidence that Boulder Outdoor Survival School is interested in supporting Wild and Scenic designation of Slick Rock Canyon with volunteer commitments or funding. No commitment has been expressed, and any implication of support is speculative.

Omitted Items

The Process and Criteria for Interagency Use associated with Wild and Scenic River review in the State of Utah requires 1) analysis of characteristics, which do or do not make the area a worthy addition to the national system, and 2) evaluation of existing resource protections. The Forest Service has failed to provide data required by the Process and Criteria. Garfield County also finds that the limited flow, the common nature of the purported outstandingly remarkable values (when compared to similar features in the County / region) and the existing resource protections available to Slick Rock Canyon make it an unworthy and unsuitable addition to the national system.

Cottonwood Canyon

Eligibility. The DEIS and Appendix 4, Wild and Scenic River Eligibility, Grand Staircase-Escalante National Monument, (GSENM), 1998 fail to provide or describe ORVs in detail in accordance with section 1B of the Wild and Scenic Rivers Act.

The summary of outstandingly remarkable values fails to meet criteria established for Garfield County and necessary to be considered outstandingly remarkable within the region of comparison. The analysis indicates details associated with eligibility analysis were lost. The Forest Service has the responsibility to reproduce the analysis and demonstrate the river meets established criteria. Contrast of color, texture and slope, low level recreation use, the intermittent use by native Americans and pioneers are common to Garfield County. The DEIS fails to comply with the Forest Service's adopted Process and Criteria for Interagency Use (see pages 5-7, Appendix B and Appendix C.) The speculative, undocumented nature of the Cottonwood Canyon analysis is an abrogation of federal responsibility.

The DEIS provides insufficient information why the scenic, geological, and cultural values are remarkable, and more information and research is needed. Any conclusion that an outstandingly remarkable value exists without completion of additional information and research is speculative and unsupported. Garfield County asserts that the nature of Cottonwood Canyon is similar to numerous other locations in the County and region and fails to provide any outstandingly remarkable characteristics.

Suitability Report Socioeconomic Environment

The document describes a recent Visitors Study of Grand Staircase-Escalante National Monument. It should be noted that the visitors study examined front country areas exclusively and did not deal with primitive recreation. The average group amount spent (estimated at \$500 for a group of three) considered only front country recreation. The Bureau of Land Management's Statewide Final Environmental Impact Statement associated with wilderness study areas determined that the average expenditure per visitor day for primitive recreation was approximately \$4.10. Garfield County has adopted the \$500 figure for a three-member group in the front country and the \$4.10 per visitor use day in primitive recreation. Application of front country economic data in back country / primitive settings is incorrect and unjustified. Garfield County calls upon the Forest Service to re-evaluate socioeconomic impacts, using values previously determined by the federal government for back country visitation and adopted by Garfield County.

It should also be noted that the Forest Service includes Garfield County's special designations (Monuments, National Parks and Recreation Areas) for descriptive purposes, but has inconsistently, arbitrarily and capriciously failed to evaluate the scenic, recreational, geological and ecological values of such areas when considering outstandingly remarkable values and regions of comparison.

Garfield County disputes speculative and unsupported statements indicating the river segments are regularly used by residents of Wayne County. Garfield County believes the statements are exaggerated / unfounded and requests backup information and data, including visitor use surveys, documenting the percentage of visitors from various counties in the state.

Suitability Factor Assessment.

1. Garfield County's General Management Plan has determined that this river is not eligible or suitable for Wild and Scenic River designation. Consequently, Garfield County will not participate in shared preservation and administration of Cottonwood Canyon, including costs, should it be proposed for inclusion in the national system.

2. Garfield County has recently adopted a detailed resource management plan including recommendations for Wild and Scenic Rivers. Garfield County is willing to participate fully with other state and federal agencies in protecting outstandingly remarkable values on federal and nonfederal lands which the County has determined are eligible and suitable for Wild and Scenic River designation. It should be noted that Garfield County's General Management Plan, land-use management policy, Recreation Opportunity Spectrum, and land-use designations are in conflict with designating Cottonwood Canyon as a Wild and Scenic River.

3. Garfield County opposes designation of Slick Rock Canyon as a Wild and Scenic River. The County also finds such designation inconsistent with the County's General Management Plan, program, policy and that such designation is detrimental to the custom, culture, socioeconomic base, health, and wealth of the County.

21

region of comparison. The analysis indicates details associated with eligibility analysis were lost. The Forest Service has the responsibility to reproduce the analysis and demonstrate the river meets established criteria. Contrast of color, texture and slope, low level recreation use, the intermittent use by native Americans and pioneers are common to Garfield County. The DEIS fails to comply with the Forest Service's adopted Process and Criteria for Interagency Use (see pages 5-7, Appendix B and Appendix C.) The speculative, undocumented nature of the Gulch analysis is an abrogation of federal responsibility.

The DEIS provides insufficient information why the scenic, recreational, and cultural values are remarkable, and more information and research is needed. Any conclusion that an outstandingly remarkable value exists without completion of additional information and research is speculative and unsupported. Garfield County asserts that the nature of the Gulch is similar to numerous other locations in the County and region and fails to provide any outstandingly remarkable characteristics.

Suitability Report Socioeconomic Environment

The document describes a recent Visitors Study of Grand Staircase-Escalante National Monument. It should be noted that the visitors study examined front country areas exclusively and did not deal with primitive recreation. The average group amount spent (estimated at \$500 for a group of three) considered only front country recreation. The Bureau of Land Management's Statewide Final Environmental Impact Statement associated with wilderness study areas determined that the average expenditure per visitor day for primitive recreation was approximately \$4.10. Garfield County has adopted the \$500 figure for a three-member group in the front country and the \$4.10 per visitor use day in primitive recreation. Application of front country economic data in back country / primitive settings is incorrect and unjustified. Garfield County calls upon the Forest Service to re-evaluate socioeconomic impacts, using values previously determined by the federal government for back country visitation and adopted by Garfield County.

It should also be noted that the Forest Service includes Garfield County's special designations (Monuments, National Parks and Recreation Areas) for descriptive purposes, but has inconsistently, arbitrarily and capriciously failed to evaluate the scenic, recreational, geological and ecological values of such areas when considering outstandingly remarkable values and regions of comparison.

Garfield County disputes speculative and unsupported statements indicating the river segments are regularly used by residents of Wayne County. Garfield County believes the statements are exaggerated / unfounded and requests backup information and data, including visitor use surveys, documenting the percentage of visitors from various counties in the state.

Suitability Factor Assessment.

1. Garfield County's General Management Plan has determined that this river is not eligible or suitable for Wild and Scenic River designation. Consequently, Garfield County will not participate in shared preservation and administration of the Gulch, including costs, should it be proposed for inclusion in the national system.

2. Garfield County has recently adopted a detailed resource management plan including recommendations for Wild and Scenic Rivers. Garfield County is willing to participate fully with other state and federal agencies in protecting outstandingly remarkable values on federal and nonfederal lands which the County has determined are eligible and suitable for Wild and Scenic River designation. It should be noted that Garfield County's General Management Plan, land-use management policy, Recreation Opportunity Spectrum, and land-use designations are in conflict with designating the Gulch as a Wild and Scenic River.

3. Garfield County opposes designation of the Gulch as a Wild and Scenic River. The County also finds such designation inconsistent with the County's General Management Plan, program, policy and that such designation is detrimental to the custom, culture, socioeconomic base, health, and wealth of the County.

4. It should be noted that the GSENM management plan is inconsistent with Garfield County's General Management Plan. BLM's land-use planning handbook requires that Special or unscheduled evaluations may also be required to review unexpected management actions or significant changes in the related plans at the Indian tribes, other federal agencies, and state and local governments (see page 34 H-1601-1, Land Use Planning Handbook.) It is anticipated that the BLM will be required to revise its management plan to bring it into consistency with Garfield County's General Management Plan. Assuming BLM will comply with its own planning regulations, any designation of the Gulch on Forest lands will then be inconsistent with adjacent agency plans.

5. Suitability report authors indicate that recreation in the Gulch is considered low level use. This would indicate that recreational values are not outstandingly remarkable and are "low level." The suitability of this river segment is also question based on establish visitation. Lower Calf Creek Falls receives hundreds of hikers per day in summer months. Spooky and Peekaboo slot canyons also receive significantly greater visitation than the Gulch. These facts would indicate the Gulch is not suitable for designation and is not a worthy addition to the national Wild and Scenic Rivers system. the Gulch is only one of the many canyons in Garfield County and does not provide any documented or significant contribution to the river system or basin integrity.

6. There is no evidence that Boulder Outdoor Survival School is interested in supporting Wild and Scenic designation of the Gulch with volunteer commitments or funding. No commitment has been expressed, and any implication of support is speculative.

Omitted Items

The Process and Criteria for Interagency Use associated with Wild and Scenic River review in the State of Utah requires 1) analysis of characteristics, which do or do not make the area a worthy addition to the national system, and 2) evaluation of existing resource protections. The Forest Service has failed to provide data required by the Process and Criteria. Garfield County also finds that the common nature of the purported outstandingly remarkable values (when compared to similar features in the County / region) and the existing resource protections available to the Gulch make it an unworthy and unsuitable addition to the national system.

Steep Creek

Eligibility. The DEIS and Appendix 4, Wild and Scenic River Eligibility, Grand Staircase-Escalante National Monument, (GSENM), 1998 fail to provide or describe ORVs in detail in accordance with section 1B of the Wild and Scenic Rivers Act.

The summary of outstandingly remarkable values fails to meet criteria established for Garfield County and necessary to be considered outstandingly remarkable within the region of comparison. The analysis indicates details associated with eligibility analysis were lost. The Forest Service has the responsibility to reproduce the analysis and demonstrate the river meets established criteria. Contrast of color, texture and slope, low level recreation use and the presence of riparian areas near water are common to Garfield County. The DEIS fails to comply with the Forest Service's adopted Process and Criteria for Interagency Use (see pages 5-7, Appendix B and Appendix C.) The speculative, undocumented nature of the Steep Creek analysis is an abrogation of federal responsibility.

The DEIS provides insufficient information why the scenic, recreational, and ecological values are remarkable, and more information and research is needed. Any conclusion that an outstandingly remarkable value exists without completion of additional information and research is speculative and unsupported. Garfield County asserts that the nature of Steep Creek is similar to numerous other locations in the County and region and fails to provide any outstandingly remarkable characteristics.

Suitability Report Socioeconomic Environment

The document describes a recent Visitors Study of Grand Staircase-Escalante National Monument. It should be noted that the visitors study examined front country areas exclusively and did not deal with primitive recreation. The average group amount spent (estimated at \$500 for a group of three) considered only front country recreation. The Bureau of Land Management's Statewide Final Environmental Impact Statement associated with wilderness study areas determined that the average expenditure per visitor day for primitive recreation was approximately \$4.10. Garfield County has adopted the \$500 figure for a three-member group in the front country and the \$4.10 per visitor use day in primitive recreation. Application of front country economic data in back country / primitive settings is incorrect and unjustified. Garfield County calls upon the Forest Service to re-evaluate socioeconomic impacts, using values previously

determined by the federal government for back country visitation and adopted by Garfield County.

It should also be noted that the Forest Service includes Garfield County's special designations (Monuments, National Parks and Recreation Areas) for descriptive purposes, but has inconsistently, arbitrarily and capriciously failed to evaluate the scenic, recreational, geological and ecological values of such areas when considering outstandingly remarkable values and regions of comparison.

Garfield County disputes speculative and unsupported statements indicating the river segments are regularly used by residents of Wayne County. Garfield County believes the statements are exaggerated / unfounded and requests backup information and data, including visitor use surveys, documenting the percentage of visitors from various counties in the state.

Suitability Factor Assessment.

1. Garfield County's General Management Plan has determined that this river is not eligible or suitable for Wild and Scenic River designation. Consequently, Garfield County will not participate in shared preservation and administration of Steep Creek, including costs, should it be proposed for inclusion in the national system.

2. Garfield County has recently adopted a detailed resource management plan including recommendations for Wild and Scenic Rivers. Garfield County is willing to participate fully with other state and federal agencies in protecting outstandingly remarkable values on federal and nonfederal lands which the County has determined are eligible and suitable for Wild and Scenic River designation. It should be noted that Garfield County's General Management Plan, land-use management policy, Recreation Opportunity Spectrum, and land-use designations are in conflict with designating Steep Creek as a Wild and Scenic River.

3. Garfield County opposes designation of Steep Creek as a Wild and Scenic River. The County also finds such designation inconsistent with the County's General Management Plan, program, policy and that such designation is detrimental to the custom, culture, socioeconomic base, health, and wealth of the County.

4. It should be noted that the GSENM management plan is inconsistent with Garfield County's General Management Plan. BLM's land-use planning handbook requires that *Special or unscheduled evaluations may also be required to review unexpected management actions or significant changes in the related plans at the Indian tribes, other federal agencies, and state and local governments* (see page 34 H-1601-1, Land Use Planning Handbook.) It is anticipated that the BLM will be required to revise its management plan to bring it into consistency with Garfield County's General Management Plan. Assuming BLM will comply with its own planning regulations, any designation of Steep Creek on Forest lands will then be inconsistent with adjacent agency plans.

5. Suitability report authors indicate that recreation in the Gulch is considered low level use. This would indicate that recreational values are not outstandingly remarkable and are "low level." The suitability of this river segment is also question based on establish visitation. Lower Calf Creek Falls receives hundreds of hikers per day in summer months. Spooky and Peekaboo slot canyons also receive significantly greater visitation than Steep Creek. These facts would indicate Steep Creek is not suitable for designation and is not a worthy addition to the national Wild and Scenic Rivers system. Steep Creek is only one of the many canyons in Garfield County and does not provide any documented or significant contribution to the river system or basin integrity.

6. There is no evidence that Boulder Outdoor Survival School is interested in supporting Wild and Scenic designation of Steep Creek with volunteer commitments or funding. No commitment has been expressed, and any implication of support is speculative.

Omitted Items

The Process and Criteria for Interagency Use associated with Wild and Scenic River review in the State of Utah requires 1) analysis of characteristics, which do or do not make the area a worthy addition to the national system, and 2) evaluation of existing resource protections. The Forest Service has failed to provide data required by the Process and Criteria. Garfield County also finds that the common nature of the purported outstandingly remarkable values (when compared to similar features in the County / region) and the existing resource protections available to Steep Creek make it an unworthy and unsuitable addition to the national system.

Conclusion

Garfield County is extremely disappointed in the level of detail provided by the DEIS. Under the guise of professional judgment, Forest Service authors have attempted to replace objective, detailed analysis with unsupported, undocumented, speculative descriptions for River segments in Garfield County. The Forest Service repeatedly indicates data was lost, unknown or additional research / information is needed. No mention or reference is made to the Handbook for Senery Management and its associated classifications. Outstandingly remarkable values are characterized in descriptive terms without any quantitative or qualitative evaluation or comparisons. Identical descriptions are used repeatedly for various streams indicating any commonality between them rather than the unique nature necessary for the Wild and Scenic Rivers program. No comparative analysis is made between the suitability of streams withinin the Forest Service system.

The DEIS provides no valid basis for recommending any river segments in Garfield County for designation under the Wild and Scenic Rivers Act. Consequently, Garfield County opposes any such designation without significant improvements in the document, comparative analysis, and objective discussions regarding this eligibility and suitability. Garfield County also calls upon the Forest Service to declare the segments studied as not suitable.

We appreciate the opportunity of commenting on the DEIS if you have any questions or concerns, please contact me at 435-676-1119.

Sincerely,

Brian B. Bremner Garfield Co. Engineer

Cc: Garfield County Commission



MAYOR MIKE R. DALPIAZ 73 South Main Street P.O. Box 221 Helper, Utah 84526 435-472-5391 FAX 435-472-5530 COUNCIL KIRK MASCARO CHUCK BUCHANAN ROBERT FARRELL DEAN ARMSTRONG JOHN JONES

February 11, 2008

RECEIVED FEB 1 9 2000

Utah National Forest Wild and Scenic River DEIS PO Box 162969 Sacramento, CA 95816-2969

To Whom It May Concern:

It has come to my attention that your organization is proposing the designations of Fish Creek and Lower Gooseberry Creek in Carbon County, Utah under the Wild and Scenic Rivers Act.

I wish to extend on behalf of Helper, Utah our total excitement and support of the designation. It will benefit our community and other areas in Carbon County, Utah for future growth both in culinary and agricultural purposes, industry, tourism and future generations. By preserving these creeks and streams, Helper City's clean and pristine water will continue for years to come.

Sincerely,

Mike R. Dalpiaz Helper City Mayor

MRD th

cc: Helper City Council Gene Strate, Helper City Attorney Amy DeFreese Utah Rivers Council



WASHINGTON COUNTY

197 East Tabernacle • St. George, Utah 84770 Telephone: (435) 634-5700 • Fax: (435) 634-5753

Employer of Choice

UTD336.

COMMISSION

JAMES J. EARDLEY Chairman jim.eardley@washco.utah.gov

ALAN D. GARDNER alan.gardner@washco.utah.gov

DENNIS DRAKE denny.drake@washco.utah.gov

RECEIVED FEB 1 9 2000

February 15, 2008

Utah NF Wild and Scenic River DEIS P.O. Box 162969 Sacramento, CA 95816-2969

delivered via email to: <u>utahnfwsdeis@fscomments.org</u>

To the Utah National Forest Wild and Scenic Rivers Planning Team and Forest Supervisors:

The Washington County Commission appreciates you and your staff's review of the proposed addition of Moody Wash to the Wild and Scenic River System as part of the forest planning process. Your desire to include local officials in the evaluation process is greatly appreciated. We submitted comments regarding the wild and scenic river planning process in June, September and November 2007. County officials continue to oppose the inclusion of Moody Wash as a suitable segment that exhibits requisite outstandingly remarkable values for recommendation to Congress for inclusion in the national wild and scenic rivers system.

As we have stated in previous comments:

• Moody Wash does not meet Utah state statutory standards, specifically because the segment experiences only intermittent water flows.

• The Forest Service segment of Moody Wash is far too short for effective management under the wild and scenic river system. The existing federal system includes approximately 210 segments encompassing 11,408.9 miles. The average segment length is 54 miles. The median segment length is 29 miles. Less than 13 percent of the segments are 10 miles or shorter. The expenditure of scarce management dollars to prepare and administer a river management plan is not an effective use of taxpayer dollars, especially when existing management authorities will already protect the outstandingly remarkable values identified. Identification as suitable is an unnecessary redundancy.

• We dispute the finding in the Suitability Evaluation Report (SER) that designation "would contribute to state and regional recovery objectives". Designation will do exactly the opposite - complicate recovery objectives by overlaying an unnecessary regulatory process where existing processes are meeting recovery objectives.

• Outstandingly remarkable values cited in the SER are not factually accurate. Moody Wash is not unique in the dominant volcanic geology found in the drainage. Similar

geology is found in adjacent tributaries within the same sub-basin. Tobin Wash and Magotsu Washes flow through the same geologic formations, according to Utah Geological Survey maps. Moody Wash is <u>not</u> unique in vegetation, geology or wildlife values.

• The values identified in the Forest Service analysis are already being addressed in an interagency cooperative management agreement. Wild and scenic river designation is an unnecessary duplication of effort that will not result in any protections not already addressed. Designation will complicate effective management of important values.

These repeated citations were not successful in keeping Moody Wash out of the set of segments analyzed in the Draft EIS. We hope that yet another review of our concerns will lead to the deletion of Moody Wash in the Final EIS due to the factual errors we have cited. Please be assured that we will provide our citations to our congressional delegation if the final EIS continues to include Moody Wash and moves on to congressional review and analysis.

Sincerely,

WASHINGTON COUNTY COMMISSION Ender Wilmis Whate aun

Alan D. Gardner Commissioner

James J. Eardley Chairman Dennis Drake Commissioner

170336

cc: Bevan Killpack, Pine Valley District Ranger Val Payne, Utah Public Lands Policy Office

UTD342.

RECEIVED FER 1 9 2008



SWEETWATER COUNTY CONSERVATION DISTRICT

Mary Thoman, Chairman Thomas Burris, Vice-Chairman Jean Dickinson, Secretary Staff, Treasurer Bob Slagowski, Member

December 4, 2007

VIA TELEFAX, ORIGINAL MAILED

Ms. Catherine Kahlow Wild & Scenic Rivers Team Leader Wasatch-Cache National Forest Kamas Ranger District 50 East Center Street Kamas, Utah 84036

> Re: Renewed Request for Cooperating Agency Status by Sweetwater County, Sweetwater County Conservation District, and Uinta County Conservation District, Wyoming

Dear Ms. Kahlow,

On July 2, 2007, Sweetwater County, Sweetwater County Conservation District, and Uinta County Conservation District requested cooperating agency status with respect to the Wild and Scenic River Suitability Study for National Forest System Lands in Utah; Ashley, Dixie, Fishlake, Manti-La Sal, Uinta, and Wasatch-Cache National Forests; Utah Wild and Scenic Rivers Act (WSRA) study and legislative environmental impact statement (EIS). In this letter, we also add Lincoln County, Wyoming to the request for cooperating agency status.

Your letter of October 26, 2007 denied the request on the basis that the Forest Service has a Memorandum of Understanding (MOU) with the State of Utah, Office of the Governor to coordinate information and documents and facilitate local government participation statewide. Citing this MOU, you suggested that the Wyoming local governments should rely on the Utah Governor's Office to represent their interests.

The local government entities seeking cooperating agency status are in Wyoming and the MOU with the Utah Governor does not apply to Wyoming interests or Wyoming local governments. Indeed, a brief review of the laws governing the Utah Public Lands Policy Coordinating Office, which is coordinating the comments, demonstrates that no Utah governmental entity is authorized to represent the interests of Wyoming counties or conservation districts. Its authority is limited to public lands and resources within the State on behalf of the Utah citizens. Ut. Code §§63C-4-105; 63-38d-603. Therefore, the Wyoming local governments renew their request for cooperating agency recognition.





Catherine Kahlow December 4, 2007 Page 2

Cooperating Agency Criteria

Because the WSRA Study will be evaluated in an EIS pursuant to the National Environmental Policy Act (NEPA), the Wyoming local governments are legally entitled to be cooperating agencies. The Council on Environmental Quality (CEQ) guidance regarding involvement of non-federal cooperating agencies defines the roles of non-federal agencies in the NEPA process. CEQ direction requires the inclusion of non-federal governments when they have "special expertise with respect to reasonable alternatives or significant environmental, social or economic impacts. . ." CEQ Memorandum *Designation of Non-Federal Agencies To Be Cooperating Agencies in Implementing the Procedural Requirements of the National Environmental Policy Act ("NEPA")* July 28, 1999; *see also* 40 C.F.R. §1508.5. The Wyoming local governments meet the criteria set out in the CEQ rules and explained in the 2002 memorandum by CEQ Director James Connaughton entitled *Cooperating Agencies in Implementing the Procedural Requirements of the National Environmental Requirements of the National Environmental Policy Act (Jan. 30, 2002).*

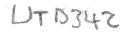
a. Expertise regarding the proposed actions/relationship to the objectives of regional, State and local land use plans, policies and controls, 40 C.F.R. §§1501.1(d), 1501.7, 1502.16(c).

The Wyoming local governments have land use planning authority and substantial background in related state and regional land use and the Bear River and Green River Water Basin Plans. The local governments are knowledgeable about existing water projects, water needs, and the role that water development plays in the conservation of natural resources and economic well-being of the citizens of Wyoming.

b. Jurisdiction by law, 40 C.F.R. §§1508.5, 1508.15

Sweetwater and Lincoln Counties have broad authority to protect the public health and welfare of county residents and this includes assuring a supply of water for agriculture, municipal and industrial purposes. Wyo. Stat. 18-5-105. Protecting these rights and future rights of diversion is essential to the public welfare of Sweetwater and Lincoln Counties.

Sweetwater and Lincoln Counties participated in the Green River Water Basin Plan as well as the new planning effort started in 2007. Lincoln County has also participated in the Bear River Basin Plan, which sets out current water conditions and future water development for the Bear River Basin in Wyoming. Both basin plans quantify current and future uses of water and identify future water development projects.



Catherine Kahlow December 4, 2007 Page 3

The Wyoming conservation districts have planning authority, which includes authority to fund and facilitate the development of water projects. Wyo. Stat. §11-16-122. Many Uinta and Sweetwater County Conservation District constituents would be directly affected by proposed downstream management which would limit or preclude reduction of flows due to upstream development. The Districts also participated in the basin plans and have a clear interest in ensuring that the Forest Service study proposals do not disrupt the Wyoming basin water plans.

c. Experience as cooperating agencies shows ability to meet criteria

The Wyoming local governments are cooperating agencies on 12 EIS for Bureau of Land Management and Forest Service plans or projects. They are well-versed in the rules and process and are prepared to directly address the relevant factual and policy issues.

WSRA Protection May Affect Future Wyoming Water Projects

As noted in the scoping comments, several constituents of the conservation districts operate water projects located in both Wyoming and Utah. The watersheds in Utah also provide municipal water for the communities in southern Wyoming, including Evanston and Cokeville. It is not reasonable to expect the Utah Governor to represent those interests. Thus the local governments have a direct interest in proposed designation of waterways located in Utah but arising in Wyoming and should be recognized as cooperators.

Forest Service must protect proposed WSRA segments as if they were designated. FSM 2351.61. This may include claiming a reserved water right or instream flows to maintain the "free-flowing" character. FSM 2354.21.

The Utah WSRA study recommends protection for segments on the Bear and Green Rivers downstream from Wyoming water uses. As indicated in both the Bear and Green River Basin Plans, Wyoming does not use all of its compact waters and plans to develop the water rights using storage and diversion facilities. There are also proposals to sell the Wyoming water in the Green River Basin, which would also involve construction of storage and diversion facilities.

Water developments planned upstream in the Bear River and Green River Basins will likely change the flows in the downstream segments, because Wyoming does not use all of its compact water rights. The United States can be expected to argue that its protective management precludes development. Failure to involve Wyoming local governments as cooperators ensures that the record omits these material issues.



Catherine Kahlow December 4, 2007 Page 4

The likelihood that WSRA recommendations will impair or impinge on the exercise of water rights in Wyoming entitles both the county and the conservation districts to be cooperating agencies. They can provide important information regarding extent and nature of existing water rights and future projects that are not being addressed by the State of Utah or the Forest Service.

We look forward to receipt of MOUs for each of the local governments.

Very truly yours,

<u>/s/ Wally Johnson</u> Wally Johnson, Chairman Sweetwater County Commission 80 West Flaming Gorge Way Green River, Wyoming 82935

<u>/s/ Shaun Sims</u> Shaun Sims, Chairman Uinta County Conservation District PO Box 370 100 East Sage Street Lyman, WY 82937 <u>/s/ Mary Thoman</u> Mary Thoman, Chairman Sweetwater County Conservation District 79 Winston Drive, Suite 205 Rock Springs, WY 82901

<u>/s/ Kent Connelly</u> Kent Connelly, Chairman Lincoln County Commission 925 Sage Avenue, Suite 302 Kemmerer WY 83101



UINTA COUNTY

225 9th Street • Evanston, Wyoming 82930

Planning Office

Kent Williams, County Planner Phone: 307-783-0318 Fax: 307-783-0429 E-mail: kewilliams@uintacounty.com



RECEIVED FEB 1 9 2008

January 9, 2008

Catherine Kahlow, WSR Team Leader US Forest Service PO Box 68 Kamas, Utah 894036

RE: Draft EIS

Dear Ms. Kahlow:

Today I was given a letter send to the Uinta County Commissioners from the Utah Rivers Council dated December 20, 2007. It references the release of the Draft EIS of the Wild and Scenic River suitability study. Uinta County has yet to receive a copy of this draft and would like to request one. Given the date of the letter from the rivers council, we are concerned for time sufficient to review the document and provide comment. If you have any questions please let me know. If you would be so kind to address any correspondence to the commissioners to my attention it would be very helpful. Thank you in advance.

Best regards,

Kent Williams

Planner

JAN 1 1 2003

mailed 1/17/08 CD



sanjuancounty.org

UTD344. SAN JUAN COUNTY COMMISSION

Bruce B. Adams - Chairman Kenneth Maryboy - Vice-Chairman Lynn H. Stevens - Commissioner Rick M. Bailey - Administrator

RECEIVED FEB 1 9 2000

February 13,2008

Utah NF Wild and Scenic River DEIS P.O. Box 162969 Sacramento, CA 95816-2969

Howard Sargent, Forest Supervisor Manti-La Sal National Forest 599 West Price River Drive Price, Utah 84501

> Re: San Juan County's Comments Regarding the Forest Service Wild and Scenic Rivers Suitability Draft Environmental Impact Statement (DEIS) for National Forest System Lands in San Juan County, Utah

Dear Utah NF Wild and Scenic River Group:

Dear Forest Supervisor Sargent:

San Juan County appreciates the opportunity to work with and comment on the U. S. Forest Service Wild and Scenic Rivers Suitability Draft Environmental Impact Statement for National Forest Lands in San Juan County, Utah. Please consider these comments as a supplement to all comments submitted heretofore, whether submitted in this public comment period or submitted earlier in the process. All prior comments are incorporated by reference into this particular comment.

Many of the laws passed by Congress such as NEPA, NFMA, and others were passed to allow the general public an opportunity to be involved with and aware of actions of the various managing agencies. Unfortunately the planing process has evolved into such a cumbersome system that the average lay person has little opportunity to be involved. The enormous size and complexity of the plans allows little opportunity for most people to find the time or expertise to review, understand and make meaningful comments. The shear volume of this DEIS is a example of this. As a result, the special interest groups with their full time staffs and networks seem to dominate the evaluation and comments received. We recognize and encourage all groups and individuals to become involved and comment. Through the process we feel this allows for the Forest Service to make the best decisions possible in this very important planning process. However we would encourage the Forest Service, as you analyze the comments received, to recognize that comments made by the State and County represent all the people within their



jurisdictions and weigh them accordingly.

San Juan County opposes any statement in the DEIS which purports to continue to manage eligible river segments, or presumptively suitable segments, as if those segments may some day be included in the National Wild and Scenic River system. Congress conferred no such interim management authority on the Forest Service. All such language should be substituted with language substantially similar to the following: "River corridors of previously determined eligible or presumptively suitable rivers will be managed according to other resource values consistent with the principles of Multiple Use and Sustained Yield, unless and until such time as Congress may designate such corridors for inclusion in the National Wild and Scenic River System."

Particularly offensive and antithetical to Utah State water law and water rights, is any statement in the DEIS which purports to prohibit impoundments, diversions, channelizations and rip-rapping on any river segment in San Juan County. San Juan County grieves this provision as a frontal assault on State administered water rights duly adjudicated under Utah's water rights violates basic tenets of federalism, the enumerated powers doctrine of Article I and the Ninth and Tenth Amendments to the United States Constitution, and the Due Process Clause of the Fifth Amendment to the Constitution.

In 1922 the Colorado River Compact granted the liberal right of impoundment on rivers and streams that constitute part of the Colorado drainage system. The Wild & Scenic Rivers Act expressly provided that no pre-existing rights shall be impinged, etc. Therefore, Forest Service should conclude that no proposed segment in San Juan County is suitable for designation, for the additional reason that prohibitions on impoundment that accompany designation would violate the pre-existing rights of impoundment granted under the 1922 Colorado River Compact. Any EIS is defective if it fails to consider for NEPA purposes, the impact of a suitability designation on the pre-existing right of impoundment provided under the 1922 Colorado River Compact.

San Juan County's position on Wild Scenic Rivers is consistent with the policy provided in Utah State law, at Section 64-38d-401(8)(a) which states:

"(a) the state's support for the addition of a river segment to the National Wild and Scenic Rivers System, 16 U.S.C. Sec. 1271 et seq., will be withheld until: (i) it is clearly demonstrated that water is present and flowing at all times; (ii) it is clearly demonstrated that the required water-related value is considered outstandingly remarkable within a region of comparison consisting of

one of the three physiographic provinces in the state, and that the rationale and justification for the conclusions are disclosed;

(iii) it is clearly demonstrated that the inclusion of each river segment is consistent with the plans and policies of the state and the county or

counties where the river segment is located as those plans and policies are developed according to Subsection (3);

(iv) the effects of the addition upon the local and state economies, agricultural and industrial operations and interests, outdoor recreation, water rights, water quality, water resource planning, and access to and across river corridors in both upstream and downstream directions from the proposed river segment have been evaluated in detail by the relevant federal agency;

(v) it is clearly demonstrated that the provisions and terms of the process for review of potential additions have been applied in a consistent manner by all federal agencies;

(vi) the rationale and justification for the proposed addition, including a comparison with protections offered by other management tools, is clearly analyzed within the multiple-use mandate, and the results disclosed;

(vii) it is clearly demonstrated that the federal agency with management authority over the river segment, and which is proposing the segment for inclusion in the National Wild and Scenic River System will not use the actual or proposed designation as a basis to impose management standards outside of the federal land management plan;

(viii) it is clearly demonstrated that the terms and conditions of the federal land and resource management plan containing a recommendation for inclusion in the National Wild and Scenic River System:

(A) evaluates all eligible river segments in the resource planning area completely and fully for suitability for inclusion in the National Wild and Scenic River System;

(B) does not suspend or terminate any studies for inclusion in the National Wild and Scenic River System at the eligibility phase;

(C) fully disclaims any interest in water rights for the recommended segment as a result of the adoption of the plan; and

(D) fully disclaims the use of the recommendation for inclusion in the National Wild and Scenic River System as a reason or rationale for an evaluation of impacts by proposals for projects upstream, downstream, or within the recommended segment;

(ix) it is clearly demonstrated that the agency with management authority over the river segment commits not to use an actual or proposed designation as a basis to impose Visual Resource Management Class I or II management prescriptions that do not comply with the provisions of Subsection (8)(t); and

(x) it is clearly demonstrated that including the river segment and the terms and conditions for managing the river segment as part of the National Wild and Scenic River System will not prevent, reduce, impair, or otherwise interfere with:

(A) the state and its citizens' enjoyment of complete and exclusive water rights in and to the rivers of the state as determined by the laws of the state; or

(B) local, state, regional, or interstate water compacts to which the state or any county is a party;

(b) the conclusions of all studies related to potential additions to the National Wild and Scenic River System, 16 U.S.C. Sec. 1271 et seq., are submitted to the state for review and action by the Legislature and governor, and the results, in support of or in opposition to, are included in any planning documents or other proposals for addition and are forwarded to the United States Congress;

In addition to the comments previously submitted on the Hammond Canyon segment, we offer the following comments on this segment and in particular as described in Appendix A pages 336 through 341 of the Wild and Scenic River Suitability Study for National Forests in Utah Draft EIS

Physical Description of River page 337, the last sentence states: "Hammond Canyon contains both intermittent and perennial streams and was identified as having flows sufficient to support the outstandingly remarkable values (ORV's)." This statement requires the most liberal use of perennial possible. It is true that along a very short portion of Hammond Canyon there remains some small pools of mostly stagnant water. However flows along the drainage only occur in high runoff periods or during high intensity rainstorms. Even South Cottonwood drainage, of which Hammond Canyon flows into, only flows during spring runoff and during high intensity rainstorms.

Determination of Free-flow page 337 states: "There are no known diversion, impoundments, or other channel modifications of Hammond Canyon on National Forest System lands." San Juan County agrees with this however if the landownership the Forest Service claims as shown on page 339 is correct then there are old diversions on National Forest System lands (See our discussion on Landownership and the discrepancies noted). Old diversions for irrigation purposes exist on the portions of the Ute lands.

Cultural page 338. San Juan County is aware of a great kiva and evidence of a community center as well but this is located on the land that the Ute Indians claim as their property. This is located near the diversions and farm equipment that remains there

(Again see or discussion on Landownership and discrepancies noted). Also are these eight new prehistoric sites located within the 1/4 mile buffer or like most other sites in Hammond Canyon outside this buffer?

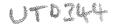
The Cultural description goes on to say "Even if we are extremely generous with the 1/4 mile buffer, less than 20 to 25 sites are documented in Hammond Canyon at this time although hundreds of sites are known beyond the 1/4 mile buffer area. None of the sites exhibit evidence of hydraulic agriculture. Most of the documented sites are high above the stream channel and are related to mesa top farming, not riverene adaptations." This analysis seems to indicate that the cultural sites along this segment are not river related and also not by themselves of regional and local scale.

Near the bottom of the Cultural, the Forest states "Current use by Native Americans is unsubstantiated. There may be gathering of sumac, pine nuts, etc. In the lower elevations of the segment by members of the Navaho Nation." These statements show the gross negligence on the part of the Forest Service in the consultation process with the Native Americans. Contacts with the two principle Ute owners of these lands, at least one of whom serves on the Ute Tribal Council, indicate that there is frequent and continuing use of their lands by members of the White Mesa Utes. The County could provide these names if requested. Particularly offensive is the implication that use is by the Navajo Nation with no mention of the Ute Tribe. Use by Native Americans is almost exclusively by members of the Ute Tribe.

Classification, page 338 the Forest states: "Largely primitive and undeveloped. No substantial signs of human activity. The canyon bottom is unroaded." The question is what constitutes largely primitive and undeveloped and no substantial signs of human activity. San Juan County would concede that areas outside the 1/4 mile buffer are largely primitive and undeveloped. However the lower portion of this segment which contains small buildings, old farm machinery, evidence of old diversions, farmed land, an access road that crosses the channel a number of times, evidence of the constructed road from the Cream Pots, and a grazing allotment with its associated use, we find it hard to conclude that there is no substantial signs of human activity and is unroaded.

Within the Classification description and in other places in the DEIS, the Posey trail is listed as trail no. 116. The Manti-La Sal National Forest Travel Map and the Manti-La Sal National Forest Recreation Map show the Posey trail as no. 166. Please clarify.

Landownership and Land Uses page 339 - Throughout the W&SR process, the County has repeatedly indicated that the ownership as shown by the Forest Service is in error. The Forest has apparently used a map to determine the property lines. This has resulted in not portraying the property boundary of the Ute Tribal lands correctly. The Ute Tribal land is in Hammond Canyon in the bottom mostly on either side of the drainage. This is similar to the tribal lands in the adjoining South Cottonwood drainage. This is also evident on the ground where the land has been farmed with some small buildings and old farm machinery still there. The 1933 survey map and survey notes seem to indicate this



as well. These are dated Jan. 23, 1933 by the Office of the U. S. Supervisor of Surveys Denver, Colorado and the Department of the Interior, General Land Office, Washington D. C. July 51, 1933. We understand that other surveys were done in this area in 2002 by the U. S. Department of the Interior, Bureau of Land Management. With the property lines adjusted to what we contend is the proper location at least 1.5 miles of the segment is on Ute Tribal lands as opposed to the .5 mile shown by the Forest Service. We also raise the concern that the Forest Service has not properly consulted with the Ute Indians. We base this on the fact that two Ute Indians, at least one of whom is on the Ute Tribal Council, who claim to be the principle owners of the land in question have not had any contact from the Forest Service. We strongly suggest that the Forest Service resolve this apparent discrepancy before proceeding any further with Hammond Canyon as either eligible or suitable for W&SR status.

Transportation, Facilities, and Other Developments page 339 states: "No roads exist within the eligible stream corridor." As previously stated this is also incorrect. Access to the Ute Tribal lands has occurred since prior to the establishment of the Forest. The access is traveled by trucks and four wheel drive vehicles and goes up the bottom of Hammond Canyon crossing the drainage a number of times. Forest personnel, general public as well as members of the Ute Tribe have used this low standard road continuously for years. If requested, the County could furnish a list of some Forest Service employees, retirees, and other people who could attest to the existence and use of this road.

Other Resource Activities page 339 states: "The tribe may also apply for access to their tribal lands with vehicles which may potentially change the character of the lower canyon if it were authorized." As described above, the tribe has had vehicle access to their tribal lands since inception. It is highly unlikely that the tribe would feel any need to apply for vehicle access since they undoubtedly feel they already have it. The Forest needs to recognize this long standing vehicle access route.

(4) The consistency of designation with other agency plans, programs or policies and in meeting regional objectives. Page 341 states: "The majority of Hammond Canyon lies within the Semi-Primitive Recreation emphasis area......" This is according to the 1986 Manti-La Sal Land and Resource Management Plan. What the Forest fails to mention in this description is that the lower portion of Hammond Canyon, of which the Ute Tribal Lands are a part, lies within the Semi-Primitive Motorized emphasis area of the 1986 Forest Plan. This then puts in question the last sentence of this description which states: "Designation would be consistent with this direction."

Also not considered in the consistency designation is the fact that the Bureau of Land Management did not find the portions of Hammond Canyon that is within their jurisdiction to be eligible let alone suitable for designation into the W&SR system. This would appear the Forest Service proposed designation of eligibility of Hammond Canyon is inconsistent with that of other agency plans. At a minimum the Forest Service needs to show the analysis that would justify this inconsistency. (5) Contribution to river system or basin integrity. This discussion clearly shows that the Hammond Canyon segment contributes little if anything to the river system or basin integrity. The Forest Service fails to justify the reason for carrying this segment forward in the W&SR process.

Included with these comments are copies of comments previously submitted to the Forest Service on the following segments:

Lower Dark Canyon, including Poison, Deadman, Trail, Warren, Woodenshoe and Cherry Canyons.

Upper Dark Canyon, including Drift, Horse Pasture, Rig, Peavine and Kigalia Canyons.

Mill Creek Gorge

Hammond Canyon

Again, we thank you for the opportunity to comment. We have appreciated working with the dedicated staff of the Manti-La Sal National Forest as well as others on the Wild and Scenic River planning team. We look forward to continuing this working relationship as this process moves forward towards completion.

Sincerely,

Mr

Bruce B. Adams, Chairman San Juan County Commission

Enclosures:

HAMMOND CANYON

<u>RECOMMENDATION</u>: San Juan County does not support Hammond Canyon as suitable for inclusion as a Wild and Scenic River. The County and the Public lands Council have spent considerable time in analyzing and discussing the Wild and Scenic Rivers process and criteria to determine suitability of the Hammond Canyon. It is the general conclusion, of the County Commission and the Council, that these canyons are not suitable to be included in the Wild and Scenic River designation. The following questions and answers are provided as basis for this conclusion.

1. Characteristics which do or do not make the area a worthy addition to the National System.

From past and present discussions with Forest Service Archeologists and others knowledgeable about the issues associated with cultural resources, it appears that completed inventories and the determination of their relative importance are incomplete, inconclusive or unavailable. Therefore, although the area has cultural sites, it is unknown how many or what kind are located within the area which would be designated as a wild and scenic river. The Archeological Resource Protection Act (ARPA), the National Environmental Protection Act (NEPA), the National Forest Management Act (NFMA), Federal Land Policy Management Act (FLPMA) as well as the Forest Management Plan provides for protection of these cultural resources without a wild and scenic river designation.

The Forest Service has classified this canyon as Scenic which the San Juan County Public Lands Council agrees with. However the main scenic qualities are not within the proposed Wild and Scenic River corridor. The steep, vertical sandstone spires, escarpments of 400-800 feet, deep gorges, vertical spires and large alcove features, which make up the scenic qualities, are outside the proposed Hammond Canyon Wild and Scenic River corridor. The County does not agree with the statement made by the Forest Service in their description which states "views are expansive and unobstructed within the canyon." Views from the canyon bottom are often obstructed and limited. However magnificent scenic views such as the Hammond Canyon overlook on forest road 088 and along the Hammond Canyon rim do provide expansive and unobstructed views of the canyon. These are all well outside the proposed Wild and Scenic River corridor. It appears evident that virtually nothing that happens along the proposed Wild and Scenic River corridor would have any effect on the scenic qualities of Hammond Canyon.

Water is probably no more important anywhere in the West than it is in this very dry area. Anyplace there is any water there are numerous interests in

obtaining it for culinary, irrigation, stock water or any number of uses of water. The very fact that there is no interest in or filings for water in this drainage demonstrates that there simply is not any water here. The question begs to be answered - How can there be a Wild and Scenic River where no water exists?

Another problem with Wild and Scenic River status for this area is that of management. Our analysis of the on-the-ground management of this area would be very costly, difficult and cumbersome. Since there would be no additional financing available, management and protection of cultural resources in and around the area may well be compromised

The Public Lands Council recognizes the recreational, cultural and scenic qualities of this canyon, but feel they can best be protected by the Forest Service through good multiple use management. Congress through ARPA, NEPA, NFMA, FLPMA, as well as the many other laws and regulations has provided all the tools necessary to protect these canyons. The Forest Plan should also provide adequate protection for any cultural, recreational or scenic qualities.

2. The current status of land ownership and use in the area.

Hammond Canyon originates on the National Forest then crosses a portion of private land then back onto National Forest. The Canyon then enters Bureau of Land Management and another short segment of private land before its junction with South Cottonwood Creek. Neither the Bureau of Land Management or the Forest Service have considered the BLM portion of Hammond Canyon as eligible to be included as Wild and Scenic River status. There appears to be an inconsistency in evaluation between the BLM and Forest Service.

The final eligibility prepared by the Forest Service shows 9.72 miles on Forest System Lands, .12 miles on State Lands and .55 miles on private lands. San Juan County questions the accuracy of these figures. The County was unable to identify any lands owned by the State. The .55 miles listed as private lands also seems to be very much in error. This private land is owned by the White Mesa Ute Indians and is Tribal Trust Lands. These lands are located in the drainage bottom on both sides of the water course and includes considerably more than the .55 miles as indicated by the Forest. There is at least 1.50 miles located on the White Mesa Ute Indian private land. The historic use of this land as well as the legal descriptions, Treaties, etc. obviously show the private land along the stream course. It appears that, in determining length, the Forest Service used a digitized map which

has displaced the private land slightly to the south.

3.

and the second

The reasonably foreseeable potential uses of the land and water that would be enhanced, foreclosed, or curtailed if the area were included in the System.

The White Mesa Ute Indians own the land on both sides of this drainage in lower Hammond Canyon. They have historically taken the small amount of water for irrigation of these lands as well as culinary use. The use of this water and land for these purposes would be curtailed if Hammond Canyon were to be designated as a Wild and Scenic River. Such designation would meet with serious opposition from the White Mesa Ute Indians and San Juan County. There are no federal reserved water rights to support a Wild and Scenic River designation. The Children Provident ŵ

Water resources are the lifeblood of San Juan County. Even small flows are extremely important in this semi-arid climate.

The historical grazing use in these canyons is important to the local economy. This is very important to the grazing permittees on the forest as well as the White Mesa Ute Indians who graze Hammond Canvon. San Juan County is one of the poorest counties in the United States. Any management that would reduce or eliminate the grazing in this area would compound an already serious economic situation. San Juan County would not support any designation which would eliminate or restrict further grazing in Hammond Canyon. The White Mesa Ute Indians, in all probability, would also be opposed to any additional grazing restrictions.

San Juan County is a very depressed county as the following statistics demonstrate. While the rest of the country has enjoyed a large increase in wages and job earnings, San Juan County has been going in the opposite direction. The average earnings per job is fallen from \$27,903 in 1970 to \$22,480 in 2000. Net farm income was 9 million in 1970 and by 2000 had dropped to a minus 2 million. In 2000, 28% of transfer payments (retirement, disability, medicare, dividends, interest, rent, welfare) was from welfare. In 2001 the unemployment was 9.1% in San Juan County compared to 4.4% statewide and 4.8% nationally. When unemployment figures on the Reservations are factored in, the unemployment rate for the County is 22%. On portions of the Navajo Indian Reservation the unemployment rate is well over 50%. With 92% of the county in State, Federal or Navajo Reservation lands, anything that affects the management has a big impact on the county population. If Hammond Canyon were included in the Wild and Scenic Rivers designation, it would carry with it the probability of reduced grazing, mining and oil exploration, water rights restrictions and other restrictions

3

which would have a negative economic impact to the County.

A CARACTER STREET

1.1.19314

and the second second

6.

7.

4. The federal agency that will administer the area, should it be added to the System

It is assumed that should this be added to the system, it will be administered by the U.S. Forest Service.

6625

5. The extent to which the agency proposes that administration of the river, including the cost thereof, be shared by State and local agencies.

San Juan County will not share in either the administration or the cost of wild and scenic river designation of Hammond Canyon. We feel it is highly unlikely that the State of Utah would share in the administration or cost thereof either.

The estimated cost of the United States of acquiring necessary lands and interests in land and of administering the area, should it be added to the System.

Not only could the cost of acquiring necessary lands be substantial in the lower Hammond Canyon area but even identifying the owners and making contact with them may be extremely difficult and costly. This private land is owned by members of the White Mesa Ute Indians. These are not Reservation but rather Tribal Trust lands. The ownership is very complicated and convoluted with members of the tribe sometimes having a 1/100th interest in an acre of land. The tax rolls provides an example of the difficulty in identifying owners and doing anything with this land. Even though the land is eligible to be assessed for property tax, it remains untaxed. This is due to the large number of owners, the difficulty in identifying them, and the fact that ownership is constantly changing. Each new family member is granted a share in the land. Even if the White Mesa Ute Indians were willing to sell these lands, the process for the Federal Government to purchase Tribal Trust Lands would be difficult and costly. It is also very doubtful that the Ute Indians would voluntarily sell lands or grant any type of easement for Wild and Scenic River designation.

A determination of the degree to which the State or its political subdivisions might participate in the preservation and administration of the river, should it be proposed for inclusion in the System.

the second se

The State or its political subdivisions will not participate in the preservation and administration of lands or rivers which are located on federal lands. It is highly unlikely that San Juan County or the State would be interested in participating in the preservation and administration of the Hammond

Canyon should it be proposed for inclusion in the System.

8. State/local government's ability to manage and protect the outstandingly remarkable values on non-federal lands.

Considering the budget status of the State and County, it is highly unlikely that either would put much priority in managing and/or protecting the nonfederal lands in this area.

9. The consistency of designation with other agency plans, programs or policies.

The designation of this wild and scenic river is in conflict with the San Juan County Master Plan (Chapter 1 Policy on Public Lands, Federal/State: pages 9-13; Policy on Multiple Use: pages 13-15; Policy on Public Access: pages 15-17; Policy on Public Land Classification: pages 18-21; Policy on Private and Public Land Ratios: pages 22-24; and Policy on Water Resources: pages 30-32.

10. Support or opposition to designation.

3.9

The vast majority of San Juan County residents do not support wild and scenic designation for Hammond Canyon. Many have expressed a strong opposition to such designation. Although no formal survey was conducted, over 95% of those contacted were opposed to Hammond Canyon being designated as a Wild and Scenic River.

11. Contribution to river system or basin integrity.

Due to the lack of perennial water, Hammond Canyon has a very limited riparian zone. There are no fisheries or other water related attributes. High intensity rainstorms on the ledges and slickrock can produce high sediment loads. There appears to be no evidence that Hammond Canyon contributes to the river system or basin integrity.

12. Potential for water resource development.

As stated in No. 3 above, the White Mesa Ute Indians have used and/or have plans to use water from Hammond Canyon for culinary or irrigation purposes. Anything that would restrict this use would meet with strong opposition from the White Mesa Ute Indians and San Juan County.

5

13. Contribution to other regional objectives/needs.

No contributions to other regional objectives/needs could be identified by the San Juan County Public Lands Council. Wild and Scenic Rivers goals conflict with existing priority water rights.

14. The ability of the federal agency to administer and manage the area should it be added to the System.

There is no definitive bounds which mark this proposed waterway. Therefore the ability to on-the-ground delineate the boundary of this proposed Wild and Scenic River would be extremely limited. Management of the area would likewise be extremely difficult, if not impossible. As described by the Forest Service, the thick and diverse vegetation, the steep slopes and cliffs, the relatively narrow riparian zone, narrow canyons with heavy underbrush all contribute to the difficulty in delineating the boundary and thus the management of this proposed Wild and Scenic River. As previously noted, Congress through ARPA, NEPA, NFMA, FLPMA, ESA, the Forest Management Plan, as well as many other laws and regulations has provided all of the tools necessary to administer, manage, and protect these canyons.

The Forest Service does not expect additional outside funding from or because of Wild and Scenic Rivers Act. The agency would, however be required to use the current funding appropriation to implement and monitor a designated river segment. The Forest Service is already under staffed and under financed. The impacts that this could have on the overall management of Forest Service programs could be devastating to the agency. There is nothing to indicate that the Forest Service cannot continue, under multiple use management, to protect this canyon as they have in the past.

- 4

UPPER DARK CANYON, INCLUDING DRIFT, HORSE PASTURE, RIG, PEAVINE & KIGALIA CANYONS

<u>RECOMMENDATION</u>: San Juan County agrees that Dark Canyon has all the attributes needed for designation as a Wild and Scenic River. However, the area is currently Congressionally designated as the Dark Canyon Wilderness Area. It is our opnion that all of the elements of protection noted in the wild and scenic rivers act are already included in the wilderness act. It is further our opnion that designating a wild and scenic river within the wilderness with additional management directions would not only be confusing but may require changing or amending the wilderness act itself. This is something only Congress has authority to do. San Juan County does not support Dark Canyon to be included as a wild and scenic river. The following questions and answers are provided to support our basis of non support.

1. Characteristics which do or do not make the area a worthy addition to the National System.

Reference is made to the agreement between the Bureau of Land Management, the USDA Forest Service, and the National Park Service and the subsequent instruction booklet "Wild and Scenic River Review in the State of Utah - Process and Criteria for Interagency Use." When reviewing this instruction booklet and then reviewing the Final Eligibility of Wild and Scenic Rivers - Manti-La Sal National Forest it becomes apparent that the Forest Service has either not used the interagency instruction booklet or at best have been extremely liberal in its application. Some examples of this are statements found in the description of the Outstanding Remarkable Values such as:

<u>"Transportation Routes.....</u>" The entire first paragraph describes routes well outside Upper Dark Canyon are not river related as described in the instruction booklet.

"Fish and Wildlife -Minnows are found in the spring and pothole areas of Dark Canyon." San Juan County questions this accuracy of this statement and would appreciate evidence to verify this. Numerous visits by County residents and employees have failed to confirm any evidence of minnows in Upper Dark Canyon.

"The corridors of the watercourses contain potential habitat for Mexican Spotted Owl, goshawks and Peregrine falcons. It is also part of areas included in the "Condor Management Plan", which establishes potential habitat for this species." This watercourse is within an designated wilderness which precludes the introduction of species which were not

1

UT0344

there naturally.

"FDR 089 is a four wheel......" "The road crosses the watercourse numerous times and is the source of active erosion and down cutting of the canyon bottom." It is hard to refrain from accusing the Forest Service of deceit and lies to promote an agenda with statements such as this. As part of the management of the Dark Canyon Wilderness, Congress required the Forest Service to monitor FDR 089 (Peavine Corridor) to determine its affect on the wilderness. A plan was developed and studies set up to measure the amount of soil loss etc. along the road. These studies have not shown any soil loss or degradation as a result of the road, in fact in most years the studies actually show an increase in soil along the roadway. The plan and study results should be on file in the Monticello District Office.

"FDR 378....." The above information for FDR 089 also applies to this road.

"Most cattle grazing occur on the mesas outside of the canyon areas. Some grazing does occur in the headwaters of the canyons." There is also grazing within the wilderness area from the headwaters down to approximately the junction of Rig Canyon and Dark Canyon.

This is a sampling of descriptions to justify eligibility which are erroneous and assessed values were not directly river related as required by the Process and Criteria for Interagency instruction booklet. This seems especially true when reviewing the evaluation criteria found in Appendix B of the PROCESS and CRITERIA for INTERAGENCY USE booklet page 17. This appendix lists six evaluation criteria for cultural.

Significance - there are no major Anasazi sites, no rare, unique, or unusual sites when compared to surrounding sites.

<u>Current Uses</u> - No sites or features that are significant to Native American populations today.

Number of Cultures - There is only one culture Anasazi.

<u>Site Integrity</u> - There are no exceptional examples of Native American and pre-historic features. There are literally thousands of sites within the 4 Corners area that are equal to or greater exceptional examples of Native American and pre-historic features.

1270344

<u>Education/Interpretation</u> - Again there are thousands of sites in the 4-Corners area that better represent "textbook" examples of a Native American or other pre-historic culture than anything in these segments. The fact that the Forest Service has never attempted to provide any interpretation/education opportunities within these segments further substantiates the fact that they are not significant when compared to surrounding sites.

<u>Listing/Eligibility</u> - Although there may be sites eligible for the National Register, their significance when compared to the thousands of sites in the surrounding area is very small.

From past and present discussions with Forest Service Archeologists and others knowledgeable about the issues associated with cultural resources, it appears that completed inventories and the determination of their relative importance are incomplete, inconclusive or unavailable. Therefore, although the area has cultural sites, it is unknown how many or what kind are located within the area which would be designated as a wild and scenic river. The Archeological Resource Protection Act (ARPA), the National Environmental Protection Act (NEPA), The National Forest Management Act (NFMA), Federal Land Policy Management Act (FLPMA) as well as the Forest Management Plan provides for protection of these cultural resources without a wild and scenic river designation. The entire Four Corners area has cultural resources and there is nothing unique about Upper Dark Canyon. In fact the area is very generic compared to adjacent and surrounding areas.

2. The current status of land ownership and use in the area..

All of Dark Canyon is within the Dark Canyon Wilderness Area of the National Forest System.

3. The reasonably foreseeable potential uses of the land and water that would be enhanced, foreclosed, or curtailed if the area were included in the System.

This area is currently Congressionally designated as the Dark Canyon Wilderness Area. The Wilderness Act dictates the management and what uses are allowed. It is unclear what changes, if any, would be allowed if the area were included in the Wild and Scenic River system. It is even more unclear as to what further protection or benefits wild and scenic river status could provide that is not already in place with wilderness status. San Juan County's opinion is that no further protection or benefits will be available by designation wild and scenic river status in the Dark Canyon Wilderness. There are no federal reserved water right to support a Wild and Scenic River Designation.

The historical grazing use in these canyons is important to the local economy. This is very important to the grazing permittees on the forest. San Juan County is one of the poorest counties in the United States. Any management that would reduce or eliminate the grazing in this area would compound an already serious economic situation. San Juan County would not support any designation which would eliminate or restrict further grazing in Upper Dark Canyon.

San Juan County is a very depressed county as the following statistics demonstrate. While the rest of the country has enjoyed a large increase in wages and job earnings, San Juan County has been going in the opposite direction. The average earnings per job is fallen from \$27,903 in 1970 to \$22,480 in 2000. Net farm income was 9 million in 1970 and by 2000 had dropped to a minus 2 million. In 2000, 28% of transfer payments (retirement, disability, medicare, dividends, interest, rent, welfare) was from welfare. In 2001 the unemployment was 9.1% in San Juan County compared to 4.4% statewide and 4.8% nationally. When unemployment figures on the Indian Reservations are factored in the unemployment rate for the County is 22%. On portions of the Navajo Indian Reservation the unemployment rate is well over 50%. With 92% of the county in State, Federal or Navajo Reservation lands, anything that affects the management has a big impact on the county population. If Upper Dark Canyon were included in the Wild and Scenic Rivers designation, it would carry with it the probability of reduced grazing and other restrictions which would have a negative economic impact to the County.

4. The federal agency that will administer the area, should it be added to the System

The Manti-La Sal National Forest administers this drainage as well as the land surrounding it as part of the Federally designated Dark Canyon Wilderness Area. The current Forest Service administration has proven effective in protecting the outstandingly remarkable values of this area. The Wilderness Act itself mandates this protection. Adding another layer of protection such as Wild and Scenic Rivers would not provide additional protection but may rather make management of the area more difficult and confusing.

5. The extent to which the agency proposes that administration of the river, including the cost thereof, be shared by State and local agencies.

State and local agencies will not participate in the administration of the river which is entirely on federal lands.

6. The estimated cost of the United States of acquiring necessary lands and interests in land and of administering the area, should it be added to the System.

No lands need to be acquired. All lands are currently federally owned under U. S. Forest Service administration.

7. A determination of the degree to which the State or its political subdivisions might participate in the preservation and administration of the river, should it be proposed for inclusion in the System.

The State or its political subdivisions will not participate in the preservation and administration of lands or rivers which are located on federal lands.

8. State/local government's ability to manage and protect the outstandingly remarkable values on non-federal lands.

No non-federal lands are involved.

9. The consistency of designation with other agency plans, programs or policies.

The designation of this wild and scenic river is in conflict with the San Juan County Master Plan (Chapter 1 Policy on Public Lands, Federal/State: pages 9-13; Policy on Multiple Use: pages 13-15; Policy on Public Access: pages 15-17; Policy on Public Land Classification: pages 18-21; Policy on Private and Public Land Ratios: pages 22-24; and Policy on Water Resources: pages 30-32.

10. Support or opposition to designation.

Most of those people contacted voice neither support or opposition for designation of this area. They see no difference between Wild and Scenic River or Wilderness status.

11. Contribution to river system or basin integrity.

Due to the lack of perennial water, Dark Canyon has a very limited riparian zone. There are no fisheries or other water related attributes. High intensity rainstorms on the ledges and slickrock can produce high sediment loads. There appears to be no evidence that Dark Canyon contributes to the river

LITZ344

system or basin integrity.

12. Potential for water resource development.

None could be identified. Dark Canyon has no perennial water and therefore has little opportunity for water resource development. It is hard to imagine that Congress intended a basically dry drainage to be included in the Wild and Scenic River system.

13. Contribution to other regional objectives/needs.

No contributions to other regional objectives/needs could be identified by the San Juan County Public Lands Council.

14. The ability of the federal agency to administer and manage the area should it be added to the system.

There is no definitive bounds which mark this proposed waterway. Therefore the ability to on-the-ground delineate the boundary of this proposed Wild and Scenic River would be extremely limited. Management of the area would likewise be extremely difficult, if not impossible. As described by the Forest Service, the vertical cliff walls, rim rock, outcrops, spires, alcoves, arches, moderately deep gorges, and narrow valley floors all contribute to the difficulty in delineating the boundary and thus the management of this proposed Wild and Scenic River. As previously noted, Congress through the Wilderness Act, ARPA, NEPA, NFMA, FLPMA, ESA, the Forest Management Plan, as well as many other laws and regulations has provided all of the tools necessary to administer, manage, and protect these canyons.

The Forest Service does not expect additional outside funding from or because of Wild and Scenic Rivers Act. The agency would, however be required to use the current funding appropriation to implement and monitor a designated river segment. The Forest Service is already under staffed and under financed. The impacts that this could have on the overall management of Forest Service programs could be devastating to the agency. There is nothing to indicate that the Forest Service cannot continue to protect this canyon as they have in the past.

LOWER DARK CANYON, INCLUDING POISON, DEADMAN, TRAIL, WARREN, WOODENSHOE & CHERRY CANYONS

<u>RECOMMENDATION</u>: San Juan County agrees that Dark Canyon has all the attributes needed for designation as a Wild and Scenic River. However, the area is currently Congressionally designated as the Dark Canyon Wilderness Area. It is our opnion that all of the elements of protection noted in the wild and scenic rivers act are already included in the wilderness act. It is further our opnion that designating a wild and scenic river within the wilderness with additional management directions would not only be confusing but may require changing or amending the wilderness act itself. This is something only Congress has authority to do. San Juan County does not support Dark Canyon to be included as a wild and scenic river. The following questions and answers are provided to support our basis of non support.

1. Characteristics which do or do not make the area a worthy addition to the National System.

Reference is made to the agreement between the Bureau of Land Management, the USDA Forest Service, and the National Park Service and the subsequent instruction booklet "Wild and Scenic River Review in the State of Utah - Process and Criteria for Interagency Use." When reviewing this instruction booklet and then reviewing the Final Eligibility of Wild and Scenic Rivers - Manti-La Sal National Forest it becomes apparent that the Forest Service has either not used the interagency instruction booklet or at best have been extremely liberal in its application. Some examples of this are statements found in the description of the Outstanding Remarkable Values such as:

<u>"Transportation Routes.....</u>" The entire first paragraph describes routes well outside Upper Dark Canyon are not river related as described in the instruction booklet.

"Fish and Wildlife -Minnows are found in the spring and pothole areas of Dark Canyon, Trail Canyon, and Woodenshoe Canyon." San Juan County questions the accuracy of this statement and would appreciate evidence to verify this. Numerous visits by County residents and employees as well as present and former Forest Service employees have failed to confirm any evidence of minnows in Lower Dark Canyon. "Trout have been planted in Poison Canyon." This is the most incredulous statement made in the entire Forest Service Final Eligibility Determination Wild and Scenic Rivers report. One is about as likely to find trout in Poison Canyon as elephants in the Pacific Ocean. "The corridors of the watercourses contain potential habitat for Mexican Spotted Owl, goshawks and Peregrine falcons. It is also part of areas included in the "Condor Management Plan", which establishes potential habitat for this species." This watercourse is within an designated wilderness which precludes the introduction of species which were not there naturally.

This is a sampling of descriptions to justify eligibility which are erroneous and assessed values were not directly river related as required by the Process and Criteria for Interagency instruction booklet. This seems especially true when reviewing the evaluation criteria found in Appendix B of the PROCESS and CRITERIA for INTERAGENCY USE booklet page 17. This appendix lists six evaluation criteria for cultural.

<u>Significance</u> - there are no major Anasazi sites, no rare, unique, or unusual sites when compared to surrounding sites.

<u>Current Uses</u> - No sites or features that are significant to Native American populations today.

Number of Cultures - There is only one culture Anasazi.

<u>Site Integrity</u> - There are no exceptional examples of Native American and pre-historic features. There are literally thousands of sites within the 4 Corners area that are equal to or greater exceptional examples of Native American and pre-historic features.

<u>Education/Interpretation</u> - Again there are thousands of sites in the 4-Corners area that better represent "textbook" examples of a Native American or other pre-historic culture than anything in these segments. The fact that the Forest Service has never attempted to provide any interpretation/education opportunities within these segments further substantiates the fact that they are not significant when compared to surrounding sites.

<u>Listing/Eligibility</u> - Although there may be sites eligible for the National Register, their significance when compared to the thousands of sites in the surrounding area is very small.

The Archeological Resource Protection Act (ARPA), the National Environmental Protection Act (NEPA), The National Forest Management Act (NFMA), Federal Land Policy Management Act (FLPMA), The Wilderness Act as well as the Forest Management Plan provides for protection of the resources without a wild and scenic river designation. The area is already protected by special status as part of the Dark Canyon Wilderness. Stacking another special designation that doesn't add any further protection does not make sense.

2. The current status of land ownership and use in the area..

All of Dark Canyon is within the Dark Canyon Wilderness Area of the National Forest System.

3. The reasonably foreseeable potential uses of the land and water that would be enhanced, foreclosed, or curtailed if the area were included in the System.

This area is currently Congressionally designated as the Dark Canyon Wilderness Area. The Wilderness Act dictates the management and what uses are allowed. It is unclear what changes, if any, would be allowed if the area were included in the Wild and Scenic River system.

There are no federal reserved water rights to support a Wild and Scenic River Designation.

San Juan County is a very depressed county as the following statistics demonstrate. While the rest of the country has enjoyed a large increase in wages and job earnings, San Juan County has been going in the opposite direction. The average earnings per job is fallen from \$27,903 in 1970 to \$22,480 in 2000. Net farm income was 9 million in 1970 and by 2000 had dropped to a minus 2 million. In 2000, 28% of transfer payments (retirement, disability, medicare, dividends, interest, rent, welfare) was from welfare. In 2001 the unemployment was 9.1% in San Juan County compared to 4.4% statewide and 4.8% nationally. When unemployment figures on the Indian Reservations are factored in the unemployment rate for the County is 22% On portions of the Navajo Indian Reservation the unemployment rate is well over 50%. With 92% of the county in State, Federal or Navajo Reservation lands, anything that affects the management has a big impact on the county population. If Lower Dark Canyon were included in the Wild and Scenic Rivers designation, it would carry with it the probability of other restrictions which would have a negative economic impact to the County.

4. The federal agency that will administer the area, should it be added to the System

The Manti-La Sal National Forest administers this drainage as well as the land surrounding it as part of the Federally designated Dark Canyon Wilderness Area. The current Forest Service administration has proven effective in protecting the outstandingly remarkable values of this area. The Wilderness Act itself mandates this protection. Adding another layer of protection such as Wild and Scenic Rivers would not provide additional protection but may rather make management of the area more difficult and confusing.

5. The extent to which the agency proposes that administration of the river, including the cost thereof, be shared by State and local agencies.

State and local agencies cannot participate in the administration of the river which is on federal lands.

6. The estimated cost of the United States of acquiring necessary lands and interests in land and of administering the area, should it be added to the System.

No lands need to be acquired. All lands are currently federally owned under U.S. Forest Service administration.

7. A determination of the degree to which the State or its political subdivisions might participate in the preservation and administration of the river, should it be proposed for inclusion in the System.

The State or its political subdivisions will not participate in the preservation and administration of lands or rivers which are located on federal lands.

8. State/local government's ability to manage and protect the outstandingly remarkable values on non-federal lands.

No non-federal lands are involved.

9. The consistency of designation with other agency plans, programs or policies.

The designation of this wild and scenic river is in conflict with the San Juan County Master Plan (Chapter 1 Policy on Public Lands, Federal/State: pages 9-13; Policy on Multiple Use: pages 13-15; Policy on Public Access: pages 15-17; Policy on Public Land Classification: pages 18-21; Policy on Private and Public Land Ratios: pages 22-24; and Policy on Water Resources: pages 30-32.

10. Support or opposition to designation.

Most of those people contacted voice neither support or opposition for designation of this area. They see no difference between Wild and Scenic River or Wilderness status. 11. Contribution to river system or basin integrity.

Due to the lack of perennial water, Dark Canyon has a very limited riparian zone. There are no fisheries or other water related attributes. High intensity rainstorms on the ledges and slickrock can produce high sediment loads. There appears to be no evidence that Dark Canyon contributes to the river system or basin integrity.

12. Potential for water resource development.

None could be identified. Dark Canyon has no perennial water and therefore has little opportunity for water resource development. It is hard to imagine that Congress intended a basically dry drainage to be included in the Wild and Scenic River system.

13. Contribution to other regional objectives/needs.

No contributions to other regional objectives/needs could be identified by the San Juan County Public Lands Council.

14. The ability of the federal agency to administer and manage the area should it be added to the system.

There is no definitive bounds which mark this proposed waterway. Therefore the ability to on-the-ground delineate the boundary of this proposed Wild and Scenic River would be extremely limited. Management of the area would likewise be extremely difficult, if not impossible. As described by the Forest Service, the vertical cliff walls, rim rock, outcrops, spires, alcoves, arches, moderately deep gorges, and narrow valley floors all contribute to the difficulty in delineating the boundary and thus the management of this proposed Wild and Scenic River. As previously noted, Congress through the Wilderness Act, ARPA, NEPA, NFMA, FLPMA, ESA, the Forest Management Plan, as well as many other laws and regulations has provided all of the tools necessary to administer, manage, and protect these canyons.

The Forest Service does not expect additional outside funding from or because of Wild and Scenic Rivers Act. The agency would, however be required to use the current funding appropriation to implement and monitor a designated river segment. The Forest Service is already under staffed and under financed. The impacts that this could have on the overall management of Forest Service programs could be devastating to the agency. There is nothing to indicate that the Forest Service cannot continue to protect this

HHEOTUI

canyon as they have in the past.

MILL CREEK GORGE

<u>RECOMMENDATION</u>: San Juan County does not support Mill Creek Gorge as suitable for inclusion as a Wild and Scenic River. The County and the Public lands Council have spent considerable time in analyzing and discussing the Wild and Scenic Rivers process and criteria to determine suitability of the Mill Creek Gorge. It is the general conclusion, of the County Commission and the Council, that this canyon is not suitable to be included in the Wild and Scenic River designation. The following questions and answers are provided as basis for this conclusion.

1. Characteristics which do or do not make the area a worthy addition to the National System.

Reference is made to the agreement between the Bureau of Land Management, the USDA Forest Service, and the National Park Service and the subsequent instruction booklet "Wild and Scenic River Review in the State of Utah - Process and Criteria for Interagency Use." Page one of this book states "The agreement calls for the three agencies to work cooperatively to define common criteria and processes for use in determining the eligibility and suitability of Utah rivers for potential inclusion by Congress in the National Wild and Scenic Rivers System(NWSRS)."..... It further states "The intent of this paper is to provide a uniform methodology to be used by the three agencies to obtain consistent results in wild and scenic river eligibility assessments made during planning efforts in the state of Utah.".... Page 5 of this booklet lists key points regarding the nature of outstandingly remarkable resources. "1. River-related. All values assessed should be directly river-related. They should be located in the river or river corridor (at least 1/4 mile from the ordinary high water mark on each side of the river), contribute substantially to the functioning of the river ecosystem and its public value, or owe their location or existence to the river."..... When reviewing this instruction booklet and then reviewing the Final Eligibility of Wild and Scenic Rivers - Manti-La Sal National Forest it becomes apparent that the Forest Service has either not used the interagency instruction booklet or at best have been extremely liberal in its application. Some examples of this are statements found in the description of the Outstanding **Remarkable Values such as:**

"Views of the alpine peaks are dramatic. Defined and narrow canyons focus the eye from the peaks to the majestic views of the desert floor below, including the long, narrow Spanish Valley at the foot of the mountains." Although this is a true statement of views outside of the Mill Creek Gorge, it is not true of the watercourse itself. This watercourse is named a gorge for good reason. It is a narrow with nearly vertical walls and dense vegetation at the bottom. None of the views described can be seen from the watercourse itself.

"The canyon area is the principal migration route for elk and deer as they move back and forth from summer to winter range." Because of the vertical rock cliffs and boulders along the bottom, it is virtually impossible for deer and elk to migrate along this watercourse. There is probably no place along the entire western slope of the La Sal mountains where deer and elk are less likely to be found than in this section of the Mill Creek Gorge.

"The La Sal Loop Scenic Backway experiences moderate to heavy traffic during mid-summer to late fall months, attracting both national and international visitors." This is probably a true statement, however the La Sal Loop Scenic Backway is not located within the Mill Creek Gorge.

The Public Lands Council recognizes the geologic/hydrologic, and scenic qualities of this canyon, but feel they can best be protected by the Forest Service through good multiple use management. Congress through NEPA, NFMA, FLPMA, as well as the many other laws and regulations has provided all the tools necessary to protect these canyons. The Forest Plan should also provide adequate protection for any geologic/hydrologic or scenic qualities. Mill Creek already is managed under a special designation as part of the Mill Creek Research Natural Area. It is also designated in the Forest Plan as Semi Primitive non motorized. It is hard to visualize what further protection would be provided with an additional special management designation.

The Forest Service has classified this canyon as wild which the San Juan County Public Lands Council somewhat agrees with. However the main scenic qualities are not within the proposed Wild and Scenic River corridor but are viewed from points well outside of the corridor. None of these provide views of the bottom of the canyon and the proposed Wild and Scenic River corridor. It appears evident that virtually nothing that happens along the proposed Wild and Scenic River corridor would have any effect on the scenic qualities of Mill Creek Gorge.

Water rights and diversions from Mill Creek are also at issue. All water is under water rights some dating as early as 1891. There are no federal water rights in Mill creek. This is discussed further under question No. 3 below. 2. The current status of land ownership and use in the area.

Mill Creek is located entirely on the National Forest.

3. The reasonably foreseeable potential uses of the land and water that would be enhanced, foreclosed, or curtailed if the area were included in the System.

The water rights on Mill Creek are decreed beginning in 1899, and with priorities of use earlier than 1891. All of the decrees and subsequent applications amount to 63.00 cfs of water. There is an application in the name of the Utah Board of Water Resources for 12,450 acre-feet, which has not been approved. The diversions range from Oowah Lake on the LaSal Mountains, to Lower Mill Creek west of Moab. One diversion is to Kens Lake which is critical to Moab for irrigation and culinary water. Anything that affects the water from Mill Creek is critical to the current survival of Moab as well as future growth.

San Juan County is one of the poorest counties in the United States. Any management that would reduce or eliminate the grazing in this area would compound an already serious economic situation. San Juan County would not support any designation which would eliminate or restrict further grazing in Mill Creek.

San Juan County is a very depressed county as the following statistics demonstrate. While the rest of the country has enjoyed a large increase in wages and job earnings, San Juan County has been going in the opposite direction. The average earnings per job is fallen from \$27,903 in 1970 to \$22.480 in 2000. Net farm income was 9 million in 1970 and by 2000 had dropped to a minus 2 million. In 2000, 28% of transfer payments (retirement, disability, medicare, dividends, interest, rent, welfare) was from welfare. In 2001 the unemployment was 9.1% in San Juan County compared to 4.4% statewide and 4.8% nationally. When unemployment figures on the Indian Reservations are factored in the unemployment rate for the County is 22%. On portions of the Navajo Indian Reservation the unemployment rate is over 50%. With 92% of the county in State, Federal or Navajo Reservation lands, anything that affects the management has a big impact on the county population. If Mill Creek Gorge were included in the Wild and Scenic Rivers designation, it would carry with it the probability of restrictions which would have a negative economic impact to the County.

4.

The federal agency that will administer the area, should it be added to the System

It is assumed that should this be added to the system, it will be administered

by the U.S. Forest Service.

5. The extent to which the agency proposes that administration of the river, including the cost thereof, be shared by State and local agencies.

San Juan County will not share in either the administration or the cost of wild and scenic river designation of Mill Creek. We feel it is highly unlikely that the State of Utah would share in the administration or cost thereof either.

6. The estimated cost of the United States of acquiring necessary lands and interests in land and of administering the area, should it be added to the System.

Although there are no lands necessary to acquire, it can be expected that the cost of administering the area will be large.

7. A determination of the degree to which the State or its political subdivisions might participate in the preservation and administration of the river, should it be proposed for inclusion in the System.

The State or its political subdivisions will not participate in the preservation and administration of lands or rivers which are located on federal lands. It is highly unlikely that San Juan County or the State would be interested in participating in the preservation and administration of the Mill Creek should it be proposed for inclusion in the System.

8. State/local government's ability to manage and protect the outstandingly remarkable values on non-federal lands.

There are no non-federal lands in Mill Creek Gorge in the portion being considered as a wild and scenic river segment.

9. The consistency of designation with other agency plans, programs or policies.

The designation of this wild and scenic river is in conflict with the San Juan County Master Plan (Chapter 1 Policy on Public Lands, Federal/State: pages 9-13; Policy on Multiple Use: pages 13-15; Policy on Public Access: pages 15-17; Policy on Public Land Classification: pages 18-21; Policy on Private and Public Land Ratios: pages 22-24; and Policy on Water Resources: pages 30-32.

UTD JAL

10. Support or opposition to designation.

The vast majority of San Juan County residents do not support wild and scenic designation for Mill Creek Gorge. Many have expressed a strong opposition to such designation.

11. Contribution to river system or basin integrity.

The Public Lands Council could not identify any changes in basin system integrity with or without Wild and Scenic River designation.

12. Potential for water resource development.

Due to the narrow confined canyon, it is unlikely that any impoundments or other water developments could occur in this segment of Mill Creek. Thus the need to protect it from such activities is not needed. However the water from Mill Creek is extremely important and diversions occur both above and below this proposed segment. For example shortly after exiting the forest boundary, Mill Creek is diverted to Kens Lake an important water storage reservoir for the Moab area.

13. Contribution to other regional objectives/needs.

No contributions to other regional objectives/needs could be identified by the San Juan County Public Lands Council.

14. The ability of the federal agency to administer and manage the area should it be added to the System.

There is no definitive bounds which mark this proposed waterway. Therefore the ability to on-the-ground delineate the boundary of this proposed Wild and Scenic River would be extremely limited. Management of the area would likewise be extremely difficult, if not impossible. As described by the Forest Service, the thick and diverse vegetation, the steep slopes and cliffs, the relatively narrow riparian zone, narrow canyons with heavy underbrush all contribute to the difficulty in delineating the boundary and thus the management of this proposed Wild and Scenic River. As previously noted, Congress through ARPA, NEPA, NFMA, FLPMA, ESA, the Forest Management Plan, the special designation as a Natural Research Area as well as many other laws and regulations has provided all of the tools necessary to administer, manage, and protect these canyons. There is nothing to indicate that the Forest Service cannot continue to protect this canyon as they have in the past

UTD 344

In conclusion, San Juan County contends that the Forest Service erred in determining that Mill Creek Gorge met the eligibility standard to be considered for potential inclusion by Congress in the Wild and Scenic Rivers System. We further recommend that it be dropped from consideration as being ineligible for further consideration. Notwithstanding the determination of eligibility of these segments, the answers to the above 14 questions further demonstrates that the segment does not meet the suitability test as well and should be dropped from further consideration for Wild and Scenic River as not suitable.

Comments

From: Posted At: Conversation: Posted To:

Subject:

SITLA Comments on WSR-Draft EIS utahnfwsdeis@fscomments.org

Friday, February 22, 2008 2:58 PM

Fw: SITLA Comments on WSR-Draft EIS

----- Forwarded by

on 02/22/2008 03:54 PM -----

"Elise Erler" <eliseerler@utah. gov>

То

CC

02/22/2008 02:36 PM

> Subject SITLA Comments on WSR-Draft EIS

Thank you for the USFS-UDOT-SITLA meeting last week on Logan Canyon issues. We face more common issues than I realized!

I understood from Lisa Perez that you are accepting comments on the Draft EIS for WSR on USFS lands in Utah through today. I submitted SITLA's comment through official State channels this week; however, I am concerned that, with the State legislature is session, the official comments may not get to you before the close of business today. So, I am taking the liberty of sending you the essence of SITLA's Logan Canyon comment by email:

The State of Utah School and Institutional Trust Lands Administration (SITLA) has reviewed the Draft Environmental Impact Statement: Wild and Scenic River Suitability Study for National Forest System Lands in Utah (Draft EIS), dated November 2007, for its potential impacts on SITLA land in Logan Canyon. SITLA owns a 2,850+/- acre parcel around the Beaver Mountain ski area and a 160-acre parcel at the Franklin Basin turnoff from US-89.

SITLA is supportive of the Draft EIS process, the identification and analysis of issues, and the development of alternatives. SITLA agrees with the selection of Alternative 3 as the preferred alternative that is tentatively recommended in the Draft EIS.

Several alternatives discussed in the Draft EIS have an impact on SITLA lands in Logan Canyon. None of the alternatives impact SITLA's Beaver Mountain parcel because the proposed river segment on Beaver Creek starts downstream (south) of the Beaver Mountain property.

Alternatives 4 and 6 do impact SITLA's Franklin Basin parcel. Both alternatives contain two (2) proposed river segments that flow

UTD366.

through SITLA's Franklin Basin land:

• Beaver Creek: South Boundary of State Land (Beaver Mountain parcel) to Mouth (see page 524 from Draft EIS for the location of SITLA land)

JTD366

• Logan River: Idaho State Line to Confluence with Beaver Creek (see page 508 from Draft EIS for the location of SITLA land)

Although the Wild and Scenic Rivers Act allows management restrictions to apply only to public lands, in this case U.S. Forest Service lands, SITLA is concerned about potential impacts on the value and utility of its land by unknown or unanticipated consequences of designating these two proposed river segments as described in the Draft EIS. When the final EIS is prepared, SITLA requests that the U.S. Forest Service either:

a) Withdraw these two proposed river segments from Alternatives 4 and 6, or

b) Limit the proposed river segments to portions that lie downstream (south) of SITLA's Franklin Basin parcel by using the following revised descriptions:

 Beaver Creek: South Boundary of State Land (Beaver Mountain Franklin Basin parcel) to Mouth

• Logan River: Idaho State Line South Boundary of State Land to Confluence with Beaver Creek.

SITLA appreciates having the opportunity to comment on the Draft EIS. Should any of our comments need clarification or further discussion, please contact the land manager for the appropriate SITLA property: Elise Erler (801-538-5179) for the Beaver Mountain parcel and Gary Bagley (801-538-5164) for the Franklin Basin parcel.

Thanks for the good work on the Draft EIS done by all the USFS staff. Sincerely, Elise Erler Project Manager - Development Group State of Utah School and Institutional Trust Lands Administration 675 E 500 South, Suite 500 Salt Lake City, UT 84102 801-538-5179 el iseerler@utah.gov

UTD377.

Craig B. Welling

Uinta County Commissioners Commissioner

W. Robert Stoddard

Commissioner

Feb. 13, 2008

Catherine Kahlow, WSR Team Leader **US** Forest Service PO Box 68 Kamas, Utah 84036

RE: Wild and Scenic River Suitability

Dear Ms. Kahlow:

The Board of Uinta County Commissioners, once again would like to express our appreciation for the invitation to be involved in the WSR suitability process.

As you are aware, Uinta County has been very concerned about the current condition of our national forests, more specifically and especially the Wasatch-Cache National Forest. While the greatest portion of this forest lies beyond our borders in the state of Utah, we, in Uinta County, Wyoming consider it home. The Wasatch-Cache National Forest is extremely important to Uinta County in terms of agricultural efforts, recreational uses and renewable and non-renewable natural resources. In essence, this forest is vital to many Uinta County quality of life issues.

The water that flows from the North Slope of these mountains could easily be termed the 'Life Blood' of our county. It supplies our municipal reservoirs, irrigates our pastures and hayfields, provides water to our livestock and wildlife and creates a whole host of recreational opportunities. The protection of these resources is an effort in which we have and will continue to have an extremely high interest. We in Uinta County have protected these resources for generations. It is imperative that the Forest Service understand the significant negative impacts that will be brought about by unnecessary regulations and restrictions. It is also imperative that the Forest Service understand and consider the impacts these unnecessary regulations will have on private property owners and their rights, including but not limited to the historical uses of timber and lumber production, livestock grazing, irrigation channels and structures, recreation and so forth.

You have listed several potential segments for consideration as wild and scenic that directly affect Uinta County. While all of these segments have unique features that must be taken into consideration, they also have important over-arching and across the board concerns that are common to all of these segments. In our opinion, what must be considered are the current resources these several streams support and sustain. Ranchers have for generations built, re-built and maintained an extensive irrigation system that must be protected. Our private land owners object strongly to this potential designation given the negative affects it will have on water resources and any further development in that regard. This designation will have negative impacts to transportation, mineral and

Uinta County 225 Ninth Street Evanston, Wyoming 82930 307-783-0519 307-783-0518 fax

energy resource efforts, grazing and agricultural activities, timber management and healthy forest management projects. This designation to any or all of these several streams will significantly impact the social-economic well being of Uinta County and indeed all of Southwest Wyoming.

We also have serious concerns for the significant amount of tax-payer dollars that are spent on these types of plans, which in our view have little or no value. The Draft-EIS document you have provided for us to review is staggering in its overall size. One could easily assume that its magnitude alone is an effort to disguise the influence of environmental groups who have no conscious when it comes to impacts felt by local residents. These are the very same groups that broadcast their influence to many areas of the country they will likely never visit and in most cases are not exactly aware of their location.

We strongly oppose any of these listed waterways as being designated as wild and scenic. It is important to respect the historical uses and benefits of these streams and recognize that those efforts and individuals who rely on these streams are the very same who have gone to the furthest lengths to protect them and have been providing that protection for generations. These areas are public lands and any designation that would eliminate or alter the opportunity for the public to access and enjoy these areas should be avoided.

Respectfully submitted, The Board of Uinta County Commissioners,

Craig B. Welling, Chairman

W. Robert Stoddard, Commissioner W. Rabet Stork

Mick Powers, Commissioner



⁷² UTD390.



State of Utah School & Institutional Trust Lands Administration

Jon M. Huntsman, Jr. Governor Kevin S. Carter Director

675 East 500 South, Suite 500 Salt Lake City, UT 84102-2818 801-538-5100 801-355-0922 (Fax) www.trustlands.com

February 21, 2008

VIA FAX: (801) 537-9226

Mr. John Harja, Director State of Utah Public Lands Policy Coordination Office 5110 State Office Building Salt Lake City, Utah 84114

Dear Mr. Harja:

Re: Comments on Draft EIS for Wild and Scenic Rivers on USFS Lands in Utah

The State of Utah School and Institutional Trust Lands Administration (SITLA) has reviewed the *Draft Environmental Impact Statement: Wild and Scenic River Suitability Study for National Forest System Lands in Utah* (Draft EIS), dated November 2007, for its potential impacts on SITLA land in Logan Canyon. SITLA owns a 2,850+/- acre parcel around the Beaver Mountain ski area and a 160-acre parcel at the Franklin Basin turnoff from US-89.

General Comments

SITLA is supportive of the Draft EIS process, the identification and analysis of issues, and the development of alternatives. SITLA agrees with the selection of Alternative 3 as the preferred alternative that is tentatively recommended in the Draft EIS.

Specific Comments

Several alternatives discussed in the Draft EIS have an impact on SITLA lands in Logan Canyon. None of the alternatives impact SITLA's Beaver Mountain parcel because the proposed river segment on Beaver Creek starts downstream (south) of the Beaver Mountain property.

Alternatives 4 and 6 do impact SITLA's Franklin Basin parcel. Both alternatives contain two (2) proposed river segments that flow through SITLA's Franklin Basin land:

- Beaver Creek: South Boundary of State Land *(Beaver Mountain parcel)* to Mouth (see attached page 524 from Draft EIS for the location of SITLA land emphasis added in description)
- Logan River: Idaho State Line to Confluence with Beaver Creek (see attached page 508 from Draft EIS for the location of SITLA land)

Although the Wild and Scenic Rivers Act allows management restrictions to apply only to public lands, in this case U.S. Forest Service lands, SITLA is concerned about potential



Mr. John Harja, Director February 21, 2008 Page 2

ъ.

impacts on the value and utility of its land by unknown or unanticipated consequences of designating these two proposed river segments as described in the Draft EIS. When the final EIS is prepared, SITLA requests that the U.S. Forest Service either:

- a) Withdraw these two proposed river segments from Alternatives 4 and 6, or
- b) Limit the proposed river segments to portions that lie downstream (south) of SITLA's Franklin Basin parcel by using the following revised descriptions:
 - Beaver Creek: South Boundary of State Land (Beaver-Mountain Franklin Basin parcel) to Mouth
 - Logan River: Idaho State Line South Boundary of State Land to Confluence with Beaver Creek.

SITLA appreciates having the opportunity to comment on the Draft EIS. Should any of our comments need clarification or further discussion, please contact the land manager for the appropriate SITLA property: Elise Erler (801-538-5179) for the Beaver Mountain parcel and Gary Bagley (801-538-5164) for the Franklin Basin parcel.

Sincerely,

DIRECTOR

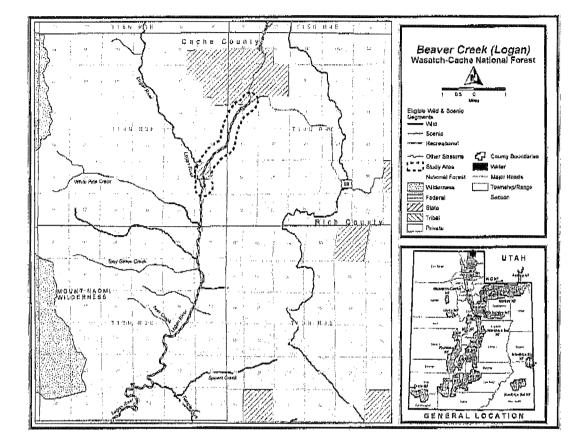
Attachments

RECEIVED 03/07/2008 11:30 916 MAR-07-2008 FRI 11:35 AM WASATCH/CACHE N.F.

÷.

9164566724 JSA FAX NO. 8015243172





Beaver Creek Suitability Evaluation Report (SER)

STUDY AREA SUMMARY

Name of River: Beaver Creek River Mileage: Studied: 3.4 miles, south boundary of State lat

Studied: 3.4 miles, south boundary of State land to confluence with Logan River Eligible: Same

Location:

Beaver Creek	Wasatch-Cache National Forest, Logan Ranger District, Cache County, Utah		Congressional District 1	
	Start	End	Classification	Miles
Segment 1	NW ¼ NE ¼ Sect. 18, T 1 N, R 14 E, SLM	SE ¼ SW ¼ Sect. 25, T 14 N, R 3 E, SLM	Recreational	3.4

Appendix A: Wild and Scenic River Suitability Study For National Forests in Utah Draft EIS

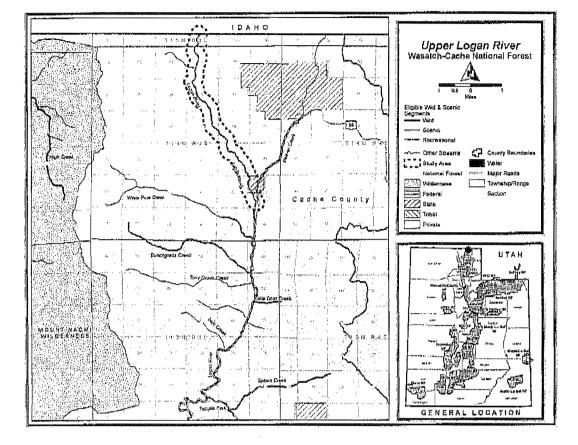
524

RECEIVED 03/07/2008 11:30 916 MAR-07-2008 FRI 11:36 AM WASATCH/CACHE N.F.

~

9164566724 JSA FAX NO. 8015243172





Logan River Suitability Evaluation Report (SER)

STUDY AREA SUMMARY

Name of River: Logan River River Mileage: Studied: 6.5 miles, Idaho state line to confluence with Beaver Creek

Eligible: same

Location:

Logan River	Wasatch-Cache National Forest, Logan Ranger District, Cache County, Utah		Congressional District 1	
	Start	End	Classification	Miles
Segment 1	NE ¼ NW ¼ Sect. 34, T 15 N, R 3 E, SLM	SE ¼ SW ¼ \$ect. 25, T 14 N, R 3 E, SLM	Scenic	6.5

Physical Description of River Segment:

Appendix A: Wild and Scenic River Suitability Study For National Forests in Utah Draft EIS

RECEIVED 03/07/2008 13:28 MAR-07-2008 FRI 01:33 PM WASATCH/CACHE N.F.

4353363032

9164566724 JSA FAX NO. 8015243172

SUMMIT COUNTY



Ken Woolstenhulme-Chair Sally Elliout **Bob** Richer

BOARD OF COMMISSIONERS

03/08/2002 14:22

March 5, 2008

Catherine Kahlow, USDA Forest Service 8236 Federal Building 125 South State Street Salt Lake City, UT 84138

Dear Catherine Kahlow.

Summit County was asked to comment on the final listing alternatives for Wild and Scenic River designation for segments within Summit County. Our original letter of May 30, 2007 was a unanimous agreement on the part of all three of the currently seated County Commissioners that such designation recognized the enormous historic and economic impart on our County. It also pointed out our continuing stewardship of the headwaters which nourish all of Utah and Wyoming.

In assessing the segments recommended for inclusion in the final recommendation, several segments were omitted because of some very old agreements for water development.

In a meeting with Tage Flint, Director of the Weber Basin Water Conservancy, we asked him what future development projects were planned for the Weber River. He admitted that they were finished with development projects and that despite old entitlements; they had no plans to exercise any of those rights.

We have a particular fondness for Christmas Meadows on the Stillwater Fork. We understand that it was omitted from the final list because an old 1950 WYUTA agreement indicated that a dam might be built there for the benefit of Wyoming users. It might be appropriate to go to that group to ascertain if they have any current or future plans to exercise any of those ancient agreements. As you know, the Utah Travel Council recently published a magnificent poster advertising the grand scenic view of that special place. We seriously doubt that any group would want to take on the fight that would ensue if this place that is a favorite of so many were inundated.

There are other segments which were not included on the final recommended list that are subject to old agreements which are probably no longer valid. Could you please research some of those old agreements and consider listing the ones which no longer are being considered for dams?

As we have said many times, we treasure our close relationship with the US Forest Service and appreciate the special partnership that we have in protecting our valuable scenic and resource rich forests in Summit County.

Many thanks for allowing us to comment further.

Woolstenhuline Commission Chair

TOWN OF MANILA

P.O. Box 189

Manila, UT 84046

435-784-3143

VIA E-MAIL

Catherine Kahlow USDA Forest Service National Forests of Utah Wild and Scenic Rivers Team P.O. Box 162969 Sacramento, CA 95816-2969 utahnfwsdeis@fscomments.org

Re: Comments on the Forest Service's Draft Environment Impact Statement Evaluating the Suitability of 86 River Segments on National Forests in Utah for Possible Inclusion in the National Wild and Scenic River System.

Dear Ms. Kahlow,

We, The Town of Manila, hereby endorse and incorporate by reference the comments submitted by the Wyoming Local Governments, Uinta County Citizens Coalition for Sound Resource Use, Larsen Livestock, Inc., and Daggett County on the Forest Service's Draft Environment Impact Statement Evaluating the Suitability of 86 River Segments on National Forests in Utah for Possible Inclusion in the National Wild and Scenic River System.

Sincerely,