
## Nashua, Squannacook, and Nissitissit Rivers Stewardship Plan









Nashua River. Photo: Cindy Knox Photography.

Some value the river for its enriching qualities, and some for its abundant water power, and some because they can idle away their time in catching pout and pickerel. There are some also who delight in it as a "thing of beauty" and a "joy forever." They love to wander on its banks, to plunge into its depths and float upon its surface. They return again and again to gaze on its flow when it shimmers in the sun, or is mottled by the rain-drops, or ruffled by the breeze. They are never tired of watching it from some high bank, ...or crumbling bluffs, and see it winding back and forth in the broad valley, like the convolutions of a mighty serpent, gleaming in the light with silvery scales.

### Nashua, Squannacook, and Nissitissit Rivers **Stewardship Plan**

February 15, 2018

Nashua River Wild and Scenic River Study Committee c/o Nashua River Watershed Association 592 Main Street Groton, Massachusetts 01450 978-448-0299

www.WildandScenicNashuaRivers.org

The logo for the Nashua River Wild and Scenic River Study Committee was designed by Kristen Mann. Graphic Design service for the final print version of the Stewardship Plan was provided by Geralyn Miller Design - www.GeralynMillerDesign.com.

### Nashua River Wild and Scenic River **Study Committee**

### **Voting Entities**

Town of Ayer	Beth Suedmeyer and Robert Pontbriand
Town of Bolton	Rona Balco and Rebecca Longvall
Town of Brookline	Jordan Bailey and Drew Kellner
Town of Dunstable	Leah Basbanes and Jean Haight
Town of Groton	Nadia Madden, Vice-chair and Stacey Chilcoat
Town of Harvard	Lucy Wallace, Chair
Town of Hollis	LeeAnn Wolff and Laura Bianco
Town of Lancaster	Bill Flynn and Susan Munyon
Town of Pepperell	Paula Terrasi and Mark Andrews
Town of Shirley	Heidi Ricci and Betsy Colburn
Town of Townsend	Bill Wilkinson
Nashua River Watershed Association	Elizabeth Ainsley Campbell,
	Al Futterman, and Martha Morgan
National Park Service	Jamie Fosburgh and Liz Lacy

### **Participating Entities**

Massachusetts Division of Fish and Wildlife	.Anne Gagnon
US Fish & Wildlife Service	. Tom Eagle
US Geological Survey	. Jeff Barbaro
Devens Enterprise Commission	. Neil Angus

Outstandingly Remarkable Resource Value Subcommittee: Lucy Wallace, Chair; Elizabeth Ainsley Campbell; Betsy Colburn; Mike Fleming; Al Futterman; Anne Gagnon; Warren Kimball; Liz Lacy; Nadia Madden; Martha Morgan; Beth Suedmeyer; Paula Terrasi

Outreach Subcommittee: Robert Pontbriand, Chair; Elizabeth Ainsley Campbell; Bill Flynn; Al Futterman; Cindy Knox

People who served on the Committee in the course of the Study include: Mark Archambault, former Nashua River Watershed Association Smart Growth Circuit Rider; Libby Herland, former Project Leader Eastern Massachusetts National Wildlife Refuge Complex, US Fish & Wildlife Service; Judy Larter, former Dunstable representative; Tim Purinton, former Director of Massachusetts Division of **Ecological Restoration** 

### **Questions:**

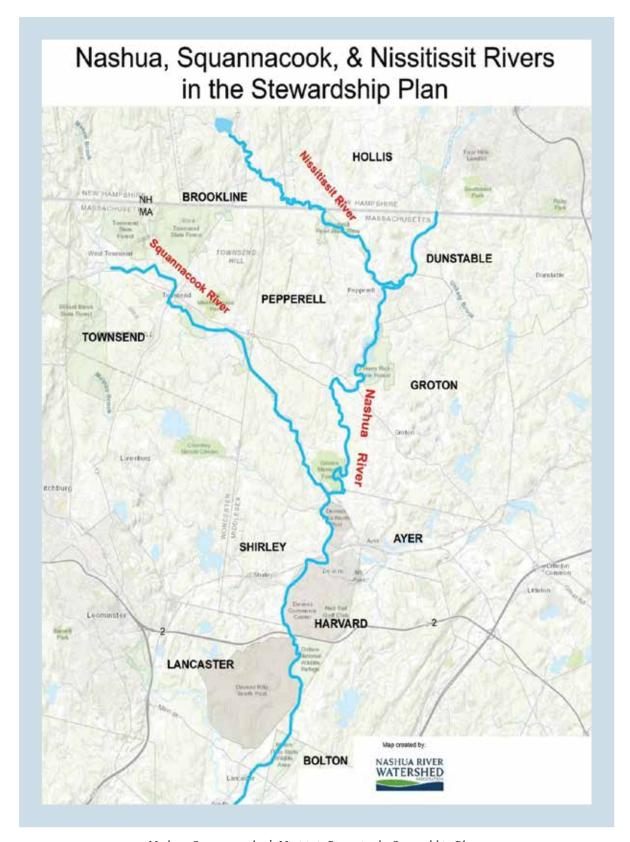
For questions about the Nashua River Wild and Scenic River Study Committee or this "Nashua, Squannacook, and Nissitissit Rivers Stewardship Plan" please contact:

Al Futterman
Nashua River Wild and Scenic River Study Committee
c/o Nashua River Watershed Association
592 Main Street
Groton, Massachusetts 01450
978-448-0299
alf@NashuaRiverWatershed.org

For questions about the Partnership Wild and Scenic Rivers Program, please contact:

Jamie Fosburgh
National Park Service
Manager, Northeast Region Rivers Program
15 State Street
Boston, Massachusetts 02109
617-223-5191
jamie\_fosburgh@nps.gov

This Plan is also available on our website www.WildandScenicNashuaRivers.org (and once a final draft is produced, hard copies will be made available in the Town Clerks' offices and town libraries). Additional information and electronic copies of this plan are available on our website www.WildandScenicNashuaRivers.org or by sending a request to Alf@NashuaRiverWatershed.org.



Nashua, Squannacook, & Nissitissit Rivers in the Stewardship Plan.



February 15, 2018

#### Greetings-

We are pleased to present the "Nashua, Squannacook, and Nissitissit Rivers Stewardship Plan" for your consideration. Three years in the making, the Stewardship Plan is intended as a guide for local communities as they work in partnership to take voluntary actions to protect and enhance the outstandingly remarkable resource values of these rivers in the years to come.

The Congressionally-authorized Nashua River Wild and Scenic River Study Committee identified the resources and developed the voluntary Stewardship Plan with much public input. Representatives appointed to the Committee by the eleven participating riverfront towns—Ayer, Bolton, Brookline, Dunstable, Groton, Harvard, Hollis, Lancaster, Pepperell, Shirley, and Townsend—worked together with the Nashua River Watershed Association and National Park Service to explore whether sections of the rivers were eligible and suitable for federal designation as Partnership Wild and Scenic Rivers. Many experts from state agencies and conservation organizations assisted with this effort, and the conclusion is a resounding affirmation that our rivers merit designation.

It is up to the townspeople in the eleven participating communities to vote at their 2018 spring Town Meetings to accept the Stewardship Plan and its recommendation that the rivers be designated Partnership Wild and Scenic Rivers. If the votes are affirmative, as the Study Committee anticipates, legislation will be submitted to Congress. After designation, a local Stewardship Council will be formed—much like our current Study Committee—to implement the Stewardship Plan. Designation will not stop development, rezone private land, or change property rights. Land use controls on private lands continue to be solely a matter of state and local jurisdiction.

**Acknowledgements:** We have many people and organizations to thank for their assistance over the past three years, first and foremost the boards and committees of the participating towns and all those who served at one point or another on the Study Committee. As can be seen from the list of Experts Consulted, we have been very fortunate throughout our work to have the benefit of their expertise. We also appreciated being able to consult with leaders of the Stewardship Councils of the New England rivers that have already been designated Wild and Scenic: Eight Mile; Farmington; Lamprey; Sudbury, Assabet, and Concord; Upper



Missisquoi and Trout; and Westfield. We appreciated being able to utilize template sections of the plans developed by their Stewardship Councils as appropriate.

Many friends from throughout the watershed have contributed a wide variety of photographs. Several individuals have contributed extraordinary pro bono services, including Cindy Knox, who designed our website and provided an initial set of stunning photographs, Diane Carson of Nashoba Paddler, LCC who provided canoes and kayaks for our on-river outreach tours, and Joan Wotkowicz, who helped edit and format the Stewardship Plan.

We greatly appreciate the financial and technical support provided by the National Park Service, including attention from both Liz Lacy, who joined the team more recently, and from Jamie Fosburgh, who has been a tremendous and steady presence since the inception of the project. The Nashua River Watershed Association staff's leadership and diligent work in coordinating the study activities and development of the Stewardship Plan have enabled us to bring this project to fruition, and we especially thank Elizabeth Ainsley Campbell, Al Futterman, Martha Morgan, and Wynne Treanor-Kvenvold.

In conclusion, we look forward to hearing from the townspeople at their 2018 spring Town Meetings when they accept the Stewardship Plan and its recommendation to seek designation for sections of the Nashua, Squannacook, and Nissitissit Rivers as Partnership Wild and Scenic Rivers. Furthermore, we look forward to using this locally-driven Stewardship Plan as a guide to voluntary actions that can be taken to protect and enhance our magnificent rivers.

Lucy B. Wallace

Blibllace

Chair, Nashua River Wild and Scenic River Study Committee

### **Table of Contents**

Nashua River Wild and Scenic River Study Committeeii	
Letter	v
Table of Contents	vii
List of Maps	<b>x</b>
Executive Summary	1
National Wild and Scenic Rivers System	
the Nashua, Squannacook, and Nissitissit Rivers	
Existing Protections	
Stewardship Recommendations	5
Next Steps	
Effects of Designation and Implementing the Plan In Conclusion	
Chapter 1: Wild And Scenic Rivers	
The National Wild and Scenic Rivers System	
Partnership Wild and Scenic Rivers	
Chapter 2: "Nashua River Wild and Scenic River Study" ( The Nashua, Squannacook, and Nissitissit Rivers	Covering 11
Wild and Scenic Study Authorization	
The Study Committee	
In Conclusion: The Study Committee Recommends Wild and Scenic River Designation	
Chapter 3: The Rivers As Corridors	17
Early Stewards and Champions	17
Ecological and Biological Corridors with Extensive Protected Lands	19
Some Additional Influential Conservationists	
Our Rivers Today	26

Chapter 4: Outstandingly Remarkable Resource Values	
and Action Plans2	27
The Shaping Forces: Geology, Aquifers, and Ecoregions	27
ORRV CATEGORY: BIOLOGICAL DIVERSITY	35
Some Key Findings on the Exemplary Status of Biodiversity Features5	55
Biological Diversity Action Plan	57
ORRV Category: RECREATIONAL AND SCENIC VALUES	
Some Key Findings on the Exemplary Status of Recreational and Scenic Features	
Recreation and Scenic Action Plan	
ORRV CATEGORY: HISTORICAL AND CULTURAL RESOURCES10	
Some Key Findings on the Exemplary Status of Historical and Cultural Features12	
Historical and Cultural Action Plan12	23
Chapter 5: Post-Designation13	33
Town Votes and Next Steps13	33
Post-Designation Stewardship Council	<b>34</b>
What if Designation Does Not Occur14	<del>4</del> 0
References, Resources, and Experts Consulted14	41
References14	<b>41</b>
Resources	54
Experts and Individuals Consulted	55
Acronyms and Abbreviations	57
APPENDIX A: Dams	
Working Dams	
Non-Working Dams	
APPENDIX B: Regulatory Review	
State Regulations for Resource Protection	
Municipal Regulations for Resource Protection in the Study Area	
Town-by-Town Review of Regulatory Framework	
Regulatory Summary Tables	
<b>APPENDIX C: History of Water Quality in the Nashua River</b>	
and Tributaries	
Water Quality Standards	
Water Quality Report Cards	
Early Water Quality History	
Water Quality in the Early 1970s	
Water Quality in the Early 1980s	
Water Quality in the Mid 1990s	

Water Quality in the Early 2000s

### **APPENDIX D: Special Designations in the Massachusetts Portion of** the Nashua River Watershed

Outstanding Resource Waters Coldwater Fisheries Resources Areas of Critical Environmental Concern The Squannacook and Nissitissit Rivers Sanctuary

**APPENDIX E: Special Designations of Massachusetts Rivers** and Tributaries

**APPENDIX F: Noteworthy Federal Involvement in the Nashua River Watershed** 

**APPENDIX G: Existing Major Protected Conservation Areas in the** Towns in the Stewardship Plan

Appendix H: Lists of Endangered, Threatened, and Special Concern Species in the Watershed Wild and Scenic Communities by State

**APPENDIX I: List of Canoe Launches by Town** 

Massachusetts New Hampshire

**APPENDIX J: Archaeological Sites in the Former Fort Devens Area** 

**APPENDIX K: Historic Flood Crests** 

**APPENDIX L: Highlights of Outreach Events, Forums, and Activities January 12, 2015 through February 15, 2018** 

NOTE: The printed book versions of this Stewardship Plan do not include the Appendices. These can be found online at www. WildandScenicNashuaRivers.org.


### **List of Maps**

List of Maps Prepared for the Nashua River Wild & Scenic River Study Committee Pertaining to Resources Discussed in the "Nashua, Squannacook, and Nissitissit Rivers Stewardship Plan"

Nashua, Squannacook, & Nissitissit Riversiv
Conserved Lands20
Aquifers30
MA BioMap2 Core Habitat and Critical Natural Landscape37
MA BioMap2 Priority Natural Communities38
MA ACECs in Stewardship Plan40
MA Coldwater Fisheries Resources43
Hydrology in MA & NH and Outstanding Resource Waters in MA46
Merrimack Conservation Plan Focus Areas54
NRWA Water Quality Monitoring Sites 201868
FEMA Floodways75
Nashua River Watershed Greenway 201378
MA and NH Trails86
Scenic Inventory in MA94
Visual Resource Inventory130
Historical Sites and Districts in MA



Nashua River from Ice House Dam at Harvard-Shirley town line with contrails in the sky. Photo: Rich Soar.



Nashua River. Photo: Cindy Knox Photography.

### **Executive Summary**


he Nashua, Squannacook, and Nissitissit Rivers are valued by local communities and merit national recognition. This Stewardship Plan (Plan) was created by the locally-appointed Nashua River Wild and Scenic River Study Committee during a three-year study that explored the possible designation of the rivers under the National Wild and Scenic Rivers System.

The Plan is intended to guide stewardship of the rivers in the event that they are designated by Congress as Partnership Wild and Scenic Rivers. Through this partnership, many entities representing local, state, and federal interests all voluntarily agree to participate in the Plan's implementation and the realization of its goals. Its implementation through Wild and Scenic designation potentially offers a net financial gain for municipalities and local partners, as costs associated with implementing the Plan can be funded through federal monies (subject to Congressional approval) allotted for that purpose. Regardless of designation, the Plan is intended to be

a valuable resource and important tool for citizens, local organizations, and state and local officials concerned with managing, protecting, and enhancing the Nashua, Squannacook, and Nissitissit Rivers and the special resources associated with them.

### **National Wild and Scenic Rivers System**

Congress established the National Wild and Scenic Rivers System in 1968 following a decade of widespread dam building and hydroelectric development.



Squannacook River. Photo: Cindy Knox Photography.

The Wild and Scenic Rivers Act (Public Law 90-542; 16 U.S.C. 1271) was enacted to balance this dam building with the preservation of the free-flowing character and outstanding features of some of the nation's most beloved rivers. As of 2018, there are 208 rivers in the National System encompassing 12,700 miles (this is less than one-quarter of 1% of our nation's rivers). This includes nine designated rivers in New England.

With the exception of the Allagash River in Maine and the Wildcat Brook in New Hampshire, all of the designated Wild and Scenic Rivers in New England are called Partnership Wild and Scenic Rivers. Partnership Rivers are a subset of the National System that flow through land predominantly held in private ownership or by state and local government (rather than through federal lands), and are characterized by strong partnerships among the adjacent communities and the National Park Service. Partnership Wild and Scenic Rivers have a stewardship approach that sets them apart from the other rivers comprising the National System.

Common principles of Partnership Rivers include:

- Administration is through post-designation Stewardship Councils comprised of local representatives (much like the Study Committee).
- Land use is governed by existing local municipalities and state laws and regulations.
- The National Park Service will not own or manage lands associated with the designation (other federal agencies such as US Fish and Wildlife Service—Oxbow National Wildlife Refuge—are unaffected).
- The National Park Service is responsible for implementing Section 7 of the Wild and Scenic Rivers Act to ensure federal consistency in preserving identified Outstandingly Remarkable Resource Values (ORRV) and the free-flowing character of the river. This responsibility is coordinated with each river's Stewardship Council.
- River stewardship plans are locally developed and approved prior to federal designation.
- River stewardship plans form the basis of the designation and guide subsequent voluntary actions.

- Stewardship responsibilities are shared among local, state, federal, and non-profit partners.
- Voluntary participation is essential to the partnership and viewed as the key to success.
- Partnership Wild and Scenic Rivers are not considered units of the National Park System, and are not subject to regulations that govern Park units.

### Nashua River Wild and **Scenic River Study covering** the Nashua, Squannacook, and Nissitissit Rivers

The Nashua River Wild and Scenic River Study was initiated following passage of a bill introduced by US Representative Niki Tsongas, at the request of local advocates with the support of municipalities. The bill was signed into law by President Barack Obama on December 19, 2014 (Public Law 113-291); it authorized a Study of the Nashua River, Squannacook River, and Nissitissit River.

The locally-appointed Study Committee was convened in 2015 to investigate the eligibility and suitability of the inclusion of the Nashua, Squannacook, and Nissitissit Rivers into the National Wild and Scenic River System. The Study Committee was comprised of voting representatives appointed by each of the participating riverfront municipalities—Ayer, Bolton, Dunstable, Groton, Harvard, Lancaster, Pepperell, Shirley, and Townsend in Massachusetts and Brookline and Hollis in New Hampshire—as well as the Nashua River Watershed Association and the National Park Service. Representatives from US Fish and Wildlife Service, US Geological Survey, Massachusetts Department of Fish and Wildlife, Massachusetts Division of Ecological Restoration, and Devens Enterprise Commission also participated in the Study Committee.

The role of the Study Committee was to determine whether the Nashua, Squannacook, and Nissitissit Rivers are eligible for federal designation, to assess the level of local support for such designation, and to summarize the Committee's findings and recommendations in this voluntary Stewardship Plan. The Study Committee received financial and technical support from the National Park Service for the Study process.

The segments being recommended for designation include:

- The Nashua River at the confluence of the North and South Nashua Rivers in Lancaster, Massachusetts up to the New Hampshire state line.
- The Squannacook River at its confluence with the Nashua River in Groton, Massachusetts up to its headwaters in Townsend, Massachusetts.
- The Nissitissit River at its confluence with the Nashua River in Pepperell, Massachusetts up to its headwaters in Brookline, New Hampshire.

Three working dams in the Massachusetts portions of the Nashua and Squannacook Rivers—the Ice House Dam in Harvard, the Hollingsworth & Vose Dam in Groton, and the Pepperell Dam in Pepperell, —will be "grandfathered" as existing facilities compatible with the designation. Designation will not impact their existing operations.

### **Outstandingly Remarkable Resource Values**

To be eligible for Wild and Scenic designation, a river must be free flowing (without dams) and possess at least one "outstandingly remarkable" natural, cultural or recreational resource value (deemed ORRVs in this Plan). An ORRV is a unique, rare, or exemplary river-related feature that is significant at a comparative regional or national scale. The Study Committee gathered information about the Nashua,



Nissitissit River. Photo: Ken Hartlage.

Squannacook, and Nissitissit Rivers and their associated natural, cultural, and recreational resources with assistance from knowledgeable community members as well as from local, state, and federal officials.

The Study Committee determined through its investigation that the Nashua, Squannacook, and Nissitissit Rivers possess numerous ORRVs in three main categories: Biological Diversity; Recreational and Scenic; and Historical and Cultural. Just a few highlights are listed below:

• The Study area has exceptional biological diversity, three state-designated Areas of Critical Environmental Concern, six "Priority Natural Communities" along the Nashua River, and significant areas designated as "core habitat" by Massachusetts. Our findings include more than two dozen threatened, endangered, or species of special concern, including dragonflies in the Squannacook River; freshwater mussels in the Nissitissit River; and, additionally, a notably large population of Blanding's turtles, which are state-listed in Massachusetts and New Hampshire.

- The cool waters of the Squannacook and Nissitissit Rivers provide some of the best fly-fishing within reach of Boston, Nashua, and Worcester. Some 30 bass fishing clubs hold tournaments on the Nashua River, more than 8,000 visitors annually use canoes or kayaks to recreate on the rivers, the 11-mile Nashua River Rail Trail runs alongside the river, and there are many miles of connected trails. Peaceful and scenic views are afforded from the river due to the extent of forested shoreline.
- The Study area has given rise to many influential conservationists, including Benton MacKaye and William Wharton. The area experienced a breathtaking insurgence of conservation activities in the 1960s that had lasting impact on the cultural fabric of the region. The "Marion Stoddart Story" and the clean-up of the Nashua River has merited international acclaim and has been a model for watershed groups across the country. Noteworthy historic sites, including those associated with Native Americans, Shakers, and transcendentalists abound in our area.

### **Existing Protections**

For each ORRV identified, the Study Committee considered the protections existing for these resources and evaluated whether the protections are sufficient. The Committee then made suggestions for voluntary stewardship recommendations, which are included in this Plan. Existing laws, regulations, and ordinances at the federal, state, and local levels afford a high degree of protection for many of the ORRVs found along the Nashua, Squannacook, and Nissitissit Rivers.

An extraordinary proportion of the land along the Nashua, Squannacook, and Nissitissit Rivers is permanently protected by a mosaic of federal, state, and local entities. The result is increased biodiversity, increased scenic value, and increased recreational pleasure associated with our rivers.

### **Stewardship** Recommendations

This Stewardship Plan presents a series of recommendations that can be voluntarily implemented by local landowners, municipalities, and state and federal agencies working together to help protect river-related resources and maintain and enhance the quality and way of life valued by so many people (see Chapter 4). The recommendations in this locally-developed Stewardship Plan can be implemented by a post-designation, locally-appointed Stewardship Council working with communities and partners on a voluntary basis.

### **Next Steps**

The Study Committee is engaging with the riverfront communities in a dialogue about the Plan, its recommendations, and potential Wild and Scenic designation. This dialogue will culminate in the spring of 2018 with Town Meeting votes in eleven participating towns on the Stewardship Plan and the Wild and Scenic River designation. The Study Committee and the National Park Service will only recommend designation if the Plan and designation are supported by favorable community votes in the participating towns.

### **Effects of Designation and** Implementing the Plan

Designation will result in establishment of a Stewardship Council comprised of representatives appointed by the eleven participating municipalities plus the Nashua River Watershed Association and the National Park Service. The Stewardship Council will guide the administration of the designation and implementation of the locally-developed Stewardship Plan. Designation will also likely result in an appropriation of federal funds (subject to Congressional approval) to support implementation of the Stewardship Plan.

Existing state and local laws will continue to govern—private lands and activities will not be subject to increased federal control. Land use decisions will continue to be made by local planning and zoning boards, not federal agencies. The federal government will not acquire lands to implement the designation. Licensed, pre-existing hydroelectric facilities can continue to operate; other existing dams can be retrofitted for non-hydroelectric power purposes. Hunting and fishing laws and regulations will be unaffected, and rules governing agricultural practices will not change. If the rivers are designated, the designation would also give the local municipalities a voice, through the Stewardship Council and the National Park Service, in protecting ORRVs from any harmful effects of new federally funded or permitted construction or development of water resource projects affecting the designated portions of the rivers.

### In Conclusion

Working together, participating local, state, and federal partners can steward the outstandingly remarkable resources of the Nashua, Squannacook, and Nissitissit Rivers through voluntary actions.



Bertozzi Rapids on the Squannacook River at Groton-Shirley town line. This is also the site of a USGS stream gage. Photo: Cindy Knox Photography.

### **Chapter 1:**

### Wild And Scenic Rivers

### The National Wild and Scenic Rivers System

### When was this Established and Why?

The National Wild and Scenic Rivers System was established by the US Congress on October 2, 1968 with the passage of the Wild and Scenic Rivers Act (Public Law 90-542; 16 U.S.C. 1271) to protect free-flowing, outstanding rivers from the harmful effects of *new* federally assisted projects such as dams and hydroelectric facilities. The Act states:

It is hereby declared to be the policy of the United States that certain selected rivers of the Nation which, with their immediate environments, possess outstandingly remarkable scenic, recreational, geologic, fish and wildlife, historic, cultural, or other similar values, shall be preserved in freeflowing condition, and that they and their immediate environments shall be protected for the benefit and enjoyment of present and future generations. The Congress declares that the established national policy of dam and other construction at appropriate sections of the rivers of the United States needs to be complemented by a policy that would preserve other selected rivers or sections thereof in their free-flowing condition to protect the water quality of such rivers and to fulfill other vital national conservation purposes.<sup>1</sup>

What Rivers are Eligible? To be eligible for designation as "Wild and Scenic," a river or river segment must have at least one Outstandingly Remarkable Resource Value (ORRV). The ORRVs are river-related scenic, recreational, geologic, fish and wildlife, historic, cultural, or other similar values. The locally-identified ORRVs must have unique, rare, or exemplary qualities at a comparative regional or national scale. The ORRVs identified during this Study process are extensively discussed in Chapter 4.

<sup>1</sup> Wild and Scenic Rivers Act of 1968, Public Law 90-542, 16 U.S.C. 1271 (1968).

To be eligible for designation, a river or river segment must also be free flowing. The term "free-flowing" refers to flow within the designated river segment and is not the same as naturally flowing. The free-flowing status of our rivers was evaluated during this Study process and is extensively discussed in Appendix A.

**Are There Special Protections?** Designation provides communities with special federal protection of the river. Section 7(a) of the Wild and Scenic Rivers Act describes the specific protections provided to designated rivers resource-rich:

The Federal Power Commission [Federal Regulatory Commission] shall not license the construction of any dam, water conduit, reservoir, powerhouse, transmission line, or other project works under the Federal Power Act . . . on or directly affecting any river which is designated . . . and no department or agency of the United States shall assist by any loan, grant, license, or otherwise in the construction of any water resources project that would have a direct and adverse effect on the values for which such river was established . . . No department or agency of the United States shall recommend authorization of any water resources project that would have a direct or adverse effect on the values for which such river was established . . . <sup>2</sup>

The intention of Section 7 of the Wild and Scenic Rivers Act is to protect the designated rivers from *new* federal projects that would adversely affect the free-flowing character or Outstandingly Remarkable Resource Values for which the rivers are designated. Section 7 requires the evaluation of partially or fully federally funded or permitted construction and development water resources projects within the designated area. This Section prevents licensing or exemption by the Federal Energy Regulatory Commission (FERC) of new dams or hydropower facilities on or directly affecting the designated area; prevents federal projects which have a direct or

adverse effect on the free-flowing character, Outstandingly Remarkable Resource Values, or water quality of the designated area; and limits federal projects that would invade the designated area or unreasonably diminish the free-flowing character, Outstandingly Remarkable Resource Values, or water quality of the designated area.

Although this section is the regulatory arm of the Act, it applies only to specific federal projects and does not impact local zoning or the land use of private landowners, as this remains governed by local and state laws regardless of designation.

### **How Many Rivers Have Been Designated?**

As of 2018, fifty years after the passage of the Act, there are 208 rivers in the National Wild and Scenic Rivers System encompassing 12,700 miles. While this at first may seem like many miles, it is less than one-quarter of 1% of our nation's rivers. In Massachusetts, there are 8,229 miles of rivers, of which only 147.1 are designated as Wild and Scenic. Of New Hampshire's 10,874 miles of rivers, only 38 miles are currently designated Wild and Scenic.

There are nine designated rivers in New England: Allagash (Maine); Lamprey (New Hampshire); Wildcat Brook (New Hampshire); Concord, Sudbury, and Assabet Rivers (Massachusetts); Taunton (Massachusetts); Upper Missisquoi and Trout Rivers (Vermont); Westfield (Massachusetts); Eightmile (Connecticut); and Farmington (Connecticut).

<sup>2</sup> Ibid.



Nissitissit River. Photo: Ken Hartlage.

### Partnership Wild and Scenic Rivers

### What Are Partnership Wild and Scenic Rivers?

Partnership Rivers are a subset of the National System that flow through land predominantly held in private ownership or by state and local government. Seven of the nine designated Wild and Scenic Rivers in New England are Partnership Wild and Scenic Rivers. They are managed through partnerships among the adjacent communities and the National Park Service.

Partnership Wild and Scenic Rivers have a management approach that sets them apart from the other rivers comprising the National System. The common principles of the Partnership Wild and Scenic Rivers include:

- No federal ownership or management of lands (federal ownership is excluded by Congress).
- Administration is through post-designation Stewardship Councils comprised of local representatives (much like the Study Committee).

- Adjacent land use continues to be governed by existing local municipalities and state laws and regulations.
- The National Park Service is responsible for implementing Section 7 of the Wild and Scenic Rivers Act to ensure federal consistency in preserving identified ORRVs and the free-flowing character of the river. This responsibility is coordinated with each river's Stewardship Council.
- River stewardship plans are locally-developed and approved prior to federal designation.
- River stewardship plans form the basis of the designation and guide subsequent stewardship actions.
- Stewardship responsibilities are shared among local, state, federal, and nonprofit partners.
- Voluntary participation is essential to the partnership and viewed as the key to success.

The Nashua, Squannacook, and Nissitissit Rivers are being considered for possible designation as *Partnership* Wild and Scenic Rivers, a subset of the National Wild and Scenic Rivers system.



Nashua River. Photo: Cindy Knox Photography.

### Benefits of a Wild and Scenic River Designation

There are many benefits to a Wild and Scenic River Designation. Below are just a few:

- Preserves a clean and plentiful water supply.
- Supports robust and diverse plant and animal populations that reflect a healthy ecosystem.
- Improves passage for safe boating on the rivers and other recreational enhancements.
- Preserves scenic views that define our local communities.

- Fosters the next generation of conservationists.
- Recognizes important historical and cultural sites.
- Possible federal funding support to help towns achieve priority projects to help steward the outstandingly remarkable resource values.
- Small grants to help local schools, towns, civic groups, private landowners and others on projects that support the purposes and goals the Stewardship Plan.



Nashua River and greenway corridor. Photo: Cindy Knox Photography.

### **Chapter 2:**

### "Nashua River Wild and Scenic River Study" Covering The Nashua, Squannacook, and Nissitissit Rivers

### Wild and Scenic Study Authorization

**First Steps.** To determine if a particular river or river segment is eligible for inclusion in the National Wild and Scenic Rivers system, a Wild and Scenic River Study is conducted. In 2009, the Nashua River Watershed Association (NRWA) began assessing whether any of the rivers in the Nashua River watershed might merit such a formal Wild and Scenic River Study process. The NRWA found that much of the Nashua River was already included in the 1982 Nationwide Rivers Inventory of candidates for Wild and Scenic designation.

The NRWA looked at the Nashua River's main tributaries in light of the Wild and Scenic criteria and assessed that the Squannacook and Nissitissit Rivers could almost assuredly also merit designation. On the other hand, the North Nashua River did not seem to be a strong candidate for inclusion at that time, as its 20 miles had 11 dams and its water quality was still compromised by unresolved Combined Sewer Overflow situations in the cities of Leominster and Fitchburg. The NRWA, in consultation with the National Park Service, concluded that for a first time venture in the Nashua River watershed regarding seeking Wild and Scenic designation, it would be appropriate to seek authorization for a Study to be conducted on only sections of the Nashua, Squannacook, and Nissitissit Rivers.

It was noted at the time that there was precedent for the future Stewardship Councils of designated rivers to undertake successive ventures to seek designation for additional meritorious rivers in their watersheds.

**Initial Support.** In 2009, the NRWA began outreach to the Boards of Selectmen of the Nashua, Squannacook, and Nissitissit's riverfront towns, seeking their support for asking Congress to

authorize a formal Study of sections of the rivers for potential inclusion as Partnership Rivers in the National Wild and Scenic Rivers System. Assured of broad local support for the study, US Representative Niki Tsongas first introduced legislation to Congress in 2011, and, as is typical, the legislative process took several years.

### **NPS Reconnaissance Survey.**

In 2013, at the request of Representative Tsongas, the Northeast Region of the National Park Service (NPS) conducted a reconnaissance survey<sup>3</sup> of the Nashua, Squannacook, and Nissitissit Rivers



NPS "Wild and Scenic River Reconnaissance Survey of the Nashua River" Report Cover

to evaluate them as candidates for potential Wild and Scenic River designation and as a step toward a full Wild and Scenic River Study. The preliminary findings were that eligibility and suitability criteria were likely to be met, and that a Wild and Scenic River Study would be appropriate and productive.



Press event at the Nashua River Watershed Association on January 12, 2015 announcing passage of Nashua River Wild & Scenic River Study legislation. From left to right: Elizabeth Ainsley Campbell, NRWA Executive Director; Lucy Wallace, NRWA President; US Congresswoman Niki Tsongas; Jamie Fosburgh, National Park Service Manager of New England Rivers; and MA State Representative Eileen Donoghue. Photo: Pam Gilfillan.

The resultant Study was conducted according to the principles associated with the Partnership River Study approach, as described previously.

### **The Study Committee**

Committee Membership. After the Study was authorized, the National Park Service entered into a Cooperative Agreement with the Nashua River Watershed Association and provided financial<sup>5</sup> and technical support. The NRWA convened a Study Committee, which held its first meeting in October of 2015 after funding was in place and representatives were appointed. The backbone of the Study Committee consists of formally appointed representatives from each of the eleven towns ultimately participating in the Study: Ayer, Bolton, Dunstable, Groton, Harvard, Lancaster, Pepperell, Shirley, and Townsend in Massachusetts; Brookline and Hollis in New Hampshire. Each municipality

### Legislation Authorizing the Study. On

December 19, 2014, a bill re-introduced to Congress by Representative Tsongas was signed into law<sup>4</sup> by President Barack Obama, authorizing the "Nashua River Wild and Scenic River Study" encompassing the Nashua, Squannacook, and Nissitissit Rivers. A public announcement and celebration was held on January 12, 2015 at the Nashua River Watershed Association's River Resource Center in Groton, Massachusetts.

<sup>3</sup> National Park Service Northeast Region, Wild and Scenic River Reconnaissance Survey of the Nashua River (Department of the Interior, National Park Service, Northeast Region, Boston, Massachusetts, 2013).

<sup>4</sup> Carl Levin and Howard P. "Buck" McKeon National Defense Authorization Act for Fiscal Year 2015, Public Law 113-291, H.R. 3979 (2014).

<sup>5</sup> While the National Park Service has provided the vast majority of funding, additional support was provided through a grant from the Bruce J. Anderson Foundation to the NRWA and a small portion of a grant from Bristol-Myers Squibb Company. Additional *pro bono* services contributed substantially to the work of the Study Committee.

has a vote on the Committee, as does the Nashua River Watershed Association and the National Park Service. Representatives from US Fish and Wildlife Service, US Geological Survey, Massachusetts Department of Fish and Wildlife, Massachusetts Division of Ecological Restoration, and Devens Enterprise Commission also participate in the Study Committee. Additional stakeholders with resource expertise regularly participate in the Committee as well, providing invaluable assistance.

The full Study Committee has been meeting regularly on the third Thursday of each month, with all meetings open to the public. Notes of the meetings are posted on the Committee's website: www. WildandScenicNashuaRivers.org along with a wealth of related information. Two subcommittees were formed: the Outstandingly Remarkable Resource Value Subcommittee and the Outreach Subcommittee. Throughout the process, the knowledge of numerous federal, state, and local experts was drawn on and extensive public input was sought.



### Responsibilities of the Study Committee.

Consistent with the approach taken in exploring all Partnership rivers, over the course of the approximate three-year study process, the Study Committee's main responsibilities have been to:

- Determine whether the Nashua, Squannacook, and Nissitissit Rivers are eligible for inclusion in the Wild and Scenic Rivers System; assess the rivers' free-flowing characters, document ORRVs; and determine the specific sections for which to seek designation.
- Serve as the focal point for local community, citizen, and stakeholder involvement throughout the study process; determine whether there is suitable local support and commitment for designation.
- Review local, state, and federal protections

- that are already in place for the ORRVs; assess current threats to the ORRVs; and identify opportunities for stewardship.
- Develop a locally-driven Stewardship Plan to serve as a blueprint for improved stewardship of the identified natural, recreational and scenic, and historical and cultural values, with technical assistance from the National Park Service. The recommended actions can be undertaken voluntarily in the future, regardless of whether designation occurs.

NPS Study Report to Congress. Upon fulfillment of the main Study Committee responsibilities outlined above, the National Park Service summarizes the research and findings in a NPS Study Report to Congress. The finalized Study Report is a separate document from this Stewardship Plan and is presented to Congress. The presentation of the NPS Study Report to Congress, anticipated to be in June or July of 2018, is followed by a public comment period. Designation requires that a bill be passed by Congress and signed by the President.



Lucy Wallace, chair of Study Committee and Outstandingly Remarkable Resource Values Subcommittee, and Al Futterman, NRWA staff and Study Committee Coordinator, at NRWA River Resource Center. Photo: Wynne Treanor-Kvenvold.

### **Summary of Findings**

**Sections and Boundaries.** The sections being recommended by the Study Committee for designation include:

- The Nashua River at the confluence of the North and South Nashua Rivers in Lancaster, Massachusetts up to the New Hampshire state line.
- The Squannacook River at its confluence with the Nashua River in Groton, Massachusetts up to its headwaters in Townsend, Massachusetts.
- The Nissitissit River at its confluence with the Nashua River in Pepperell, Massachusetts up to its headwaters in Brookline, New Hampshire.



Robert Pontbriand, chair of the Outreach Subcommittee.
Photo: Elizabeth Ainsley Campbell.


The National Park Service is recommending that small sections be excluded from the designation upstream and downstream from the three working dams in Massachusetts—the Ice House Dam in Harvard, the Hollingsworth and Vose Dam in Groton, and the Pepperell Dam in Pepperell.

The Wild and Scenic Rivers Act does not contain specific requirements regarding lateral boundaries or the minimum width of the river corridor after designation. Consistent with the established Partnership Wild and Scenic River model, which involves no federal land acquisition or management, there are no distinct lateral boundaries or corridors established within this Stewardship Plan or for the Partnership Wild and Scenic designation of sections of the Nashua, Squannacook, and Nissitissit Rivers.

The Stewardship Plan focuses its stewardship efforts on the rivers themselves, their tributaries and headwaters, and their immediate riparian corridors. Lands within the floodplain, immediately adjacent to the rivers' banks, or which are noteworthy in their scenic character receive the greatest attention. For uplands outside of this area—indeed throughout the entire watershed—the Plan identifies beneficial actions relating to water quality maintenance and improvement and other issues best addressed by taking a watershed approach.



Nashua River Wild and Scenic River Study Committee at a monthly meeting. Photo: Martha Morgan.



Public Service Announcement from the Nashua River Wild and Scenic River Study Committee seeking input on the Stewardship Plan.

### Requirement of Free-Flowing Character.

As noted above, the National Park Service is recommending that small sections be excluded from the designation upstream and downstream from the three working dams in Massachusetts. For a full discussion of dams, see Appendix A. Note that our dams are also associated with Outstandingly Remarkable Resource Values involving river-related historical and cultural sites.

### **Demonstration of Outstandingly** Remarkable Resource Values (ORRVs). The


Study Committee—with assistance from many federal, local, regional, and state resource professionals—successfully identified and documented three categories of ORRVS: Biological Diversity; Recreational and Scenic; and Historical and Cultural. Understanding the "Rivers as Corridors" is discussed in Chapter 3. In Chapter 4, descriptions of each ORRV Category directly precede the recommended actions.

**Local Support and Commitment.** From start to finish, the active representation of the municipalities on the Study Committee served as one form of testament to local concurrence regarding the ORRVs and local support for the action plan to protect them. Throughout the process, presentations were given to Boards of Selectmen, Conservation Commissions, and Planning Boards in each of the towns, and outreach to Water Departments and

Departments of Public Works was done if separate departments existed. Local Historical Commissions and Societies were contacted, as were fishing clubs, sportsmen clubs, local and regional land trusts, greenway committees, regional and local trails groups, Regional Planning Authorities, conservation organizations, and dam owners.

Broad public input was solicited at multiple Public Forums, through public service announcements (PSAs), and numerous e-news and Facebook postings. Leading up to the Annual Town Meetings, extensive additional outreach is being done, including production and circulation of a short educational video. The endorsements from the town boards and the entities listed above will be printed in an Addendum to this Stewardship Plan and will appear in the National Park Service Report to Congress. Ultimately, affirmative votes at the spring 2018 Town Meetings will be the strongest expression of local support. See Chapter 5 regarding the upcoming Town Votes, and see Appendix L for highlights of outreach events, forums, and activities through February 15, 2018 as well as to see sample materials.

**Existing protections.** A Regulatory Review was conducted by the Study Committee and reviewed extensively by local, regional, and state regulatory professionals. The Regulatory Review is presented in Appendix B.



Nissitissit River. Photo: Ken Hartlage.

### **Stewardship Plan Recommended Actions.**

The Study Committee has no regulatory authority. Similarly, the future Stewardship Council that will evolve from the Study Committee after designation will have no regulatory authority. The locally-driven Stewardship Plan offers recommendations for voluntary actions that could be taken to protect and enhance the ORRVs, whether or not designation occurs. These suggested actions can be found in detail in Chapter 4.

# In Conclusion: The Study Committee Recommends Wild and Scenic River Designation

The Nashua River Wild and Scenic River Study Committee believes that designation of segments of the Nashua, Squannacook, and Nissitissit Rivers as components of the national Wild and Scenic Rivers system is a critical step in the fulfillment of the goals and resource objectives that have been defined for the rivers in this Plan. The designation would:

- 1. Officially recognize segments of the Nashua, Squannacook, and Nissitissit Rivers as a resource of national significance.
- **2.** Establish the National Park Service as a partner in the implementation of this Plan.
- **3.** Provide opportunity for federal funding to implement the action strategies of the Plan and support the operations of the proposed Nashua, Squannacook, and Nissitissit Rivers Stewardship Council.
- **4.** Protect the designated river segments from potentially harmful federal water resource development projects, which could threaten the outstanding resource values of these rivers.

If sections of the Nashua, Squannacook, and Nissitissit Rivers are designated as part of the National Wild and Scenic Rivers System by the United States Congress, this Stewardship Plan would serve as the "Comprehensive Management Plan" required for all National Wild and Scenic Rivers.

The Nashua River Wild and Scenic River Study Committee voted to endorse this Stewardship Plan and to recommend designation at its February 15, 2018 meeting.



Nashua River. Photo: Bill Nickerson.

### **Chapter 3:**

### The Rivers As Corridors

### **Early Stewards and Champions**


**Native Americans.** The region covered by our Stewardship Plan has a long and remarkable history of conservationists, beginning with Native Americans, who utilized the area as prime hunting grounds because of its extraordinary wildlife habitat and density of wildlife.<sup>6</sup> As stewards of this landscape, they kept the area virtually free of all permanent settlements in order not to despoil this special, productive area.

Benton MacKaye. More recently, the area has produced a long list of notable conservationists and conservation entities. Benton MacKaye (1879–1975) is one of several luminaries whose views were shaped by our study area; he, in turn, "significantly influenced the evolving American conservation and

Benton MacKaye (1879-1975), environmental pioneer with deep ties to Shirley, advocated for land preservation and linear greenbelts, including one along the Squannacook River. He was the originator of the Appalachian Trail and co-founded the Wilderness Society.

<sup>6 &</sup>quot;Native Americans and later settlers would have been attracted to this area for not only the well-drained soils and fresh water supply, but also the wildlife that would have inhabited the many local wetlands. Wetlands in particular offered an often overlooked variety of relatively predictable, abundant, and nutritional resources for humans and their hunted prey. Wetland plants include emergent wetland species such as cattail, water plantain, and arrowhead, deep water species such as water lily, and wet meadow plants such as nutsedge. Ground nut also grew abundantly along riverbanks in the region before the introduction of domesticated pigs by Europeans." Mitchell T. Mulholland, "Community-Wide Archaeological Reconnaissance Survey of Groton, Massachusetts. Public Version" (Archaeological Services, Department of Anthropology, University of Massachusetts, Amherst, Massachusetts, March 2011, page 30, www.townofgroton.org/DesktopModules/Bring2mind/DMX/Download.aspx?PortalId=0&EntryId=14113).

environmental movements." MacKaye is well known as the visionary<sup>7</sup> inspiration behind and proponent of the Appalachian Trail and a co-founder of the Wilderness Society. His home terrain in Shirley Center provided the model and the muse for many of his ideas about forestry, recreational trails, regional planning, conservation, transportation, wilderness preservation, and habitable and sustainable communities. MacKaye helped pioneer the idea of land preservation for recreation and conservation purposes, and was a strong advocate of balancing human needs and those of nature.




Benton MacKaye (1879-1975). Photo: Appalachian Trail Conservancy.

Nearly one hundred years ago, MacKaye urged Massachusetts's state officials and conservationists to develop a linear park along the full length of the Squannacook River<sup>9</sup> and Willard Brook, one of the Squannacook's main tributaries. He proposed a south-north recreational greenbelt that he called a "Wachusett/Watatic Wilderness Way." As a consul-

tant for the 1929 Governor's Committee on the Needs and Uses of Open Spaces, he promoted a statewide network of such wilderness ways that would serve "to control the flow of metropolitan civilization."

A most important element of MacKaye's ideas and visions that are well worth heeding today, is the notion of using corridors following natural features, such as linear mountain ranges and rivers, ... for controlling and limiting growth, while providing recreational opportunities and protecting natural resources. Greenways, the conversion of abandoned railroad beds to trails, urban growth boundaries, the activities of local land trusts, and, of course, the creation of heritage areas exemplify today's approach to "linking up" separate corridor projects into larger regional networks. In combination, these river corridors form not just a key habitat network but more importantly provide for landscape-level ecosystem requirements.<sup>10</sup>



Book cover for Larry Anderson's book on Benton MacKaye.

<sup>7</sup> Larry Anderson, *Benton MacKaye: Conservationist, Planner, and Creator of the Appalachian Trail* (Johns Hopkins University Press, November 12, 2002), page 1.

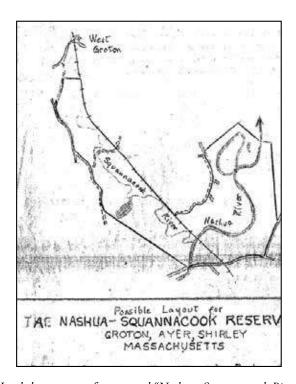
<sup>8</sup> Benton MacKaye was also the first graduate of Harvard College's School of Forestry, as well as an incorporator of the Nashua River Watershed Association, along with Marion Stoddart, in 1969.

<sup>9</sup> The 1952 Conservation Land Use Plan for the Town of Groton Massachusetts recommends "...acquiring land for a Squannacook River Park," pages 9-10.

<sup>10</sup> Larry Anderson, "Benton MacKaye and Freedom's Way: The 'New Exploration' of a Regional Environment" (PowerPoint presentation at Annual Meeting of Freedom's Way Heritage Association, Lunenburg, Massachusetts, March 17, 2003).



Squannacook River. Photo: Joan Wotkowicz.



Hand-drawn map of a proposed "Nashua-Squannacook River Reservation" by Benton MacKaye, 1945. Nearly 100 years ago, Benton MacKaye recognized the value of linear wilderness preserves as a natural control of expanding development, similar to mountain ranges. 11

### **Ecological and Biological Corridors with Extensive Protected Lands**

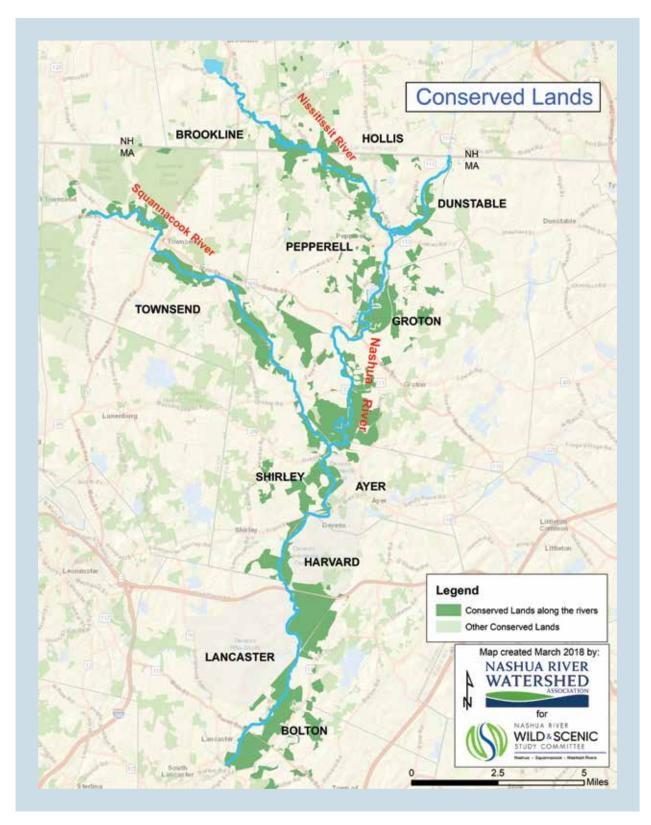
### **Extensive Protected Lands: Including** Oxbow National Wildlife Refuge and **Bolton Flats Wildlife Management Area.**

The Nashua, Squannacook, and Nissitissit Rivers are ecological and biological corridors; animals use them as habitat and for passage. The Massachusetts Audubon Society, in a report entitled "Focus Areas for Wildlife Habitat Protection in the Nashua River Watershed," points out that the river valleys serve as both wildlife habitat corridors and natural southnorth migration routes for terrestrial and aquatic fauna and flora set within a context of contiguous undeveloped and, in many cases, permanently protected land.12

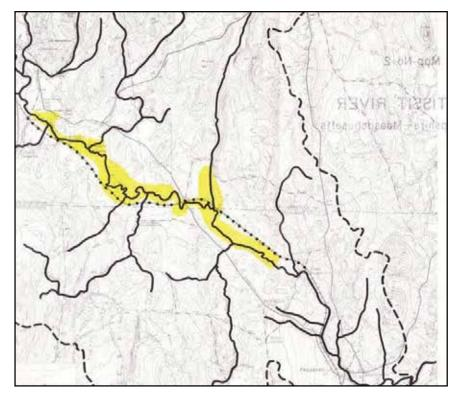
Efforts to protect major tracts of riparian land have already met with significant success in the region covered by our Stewardship Plan. The various

<sup>11 &</sup>quot;Possible Layout for a Nashua-Squannacook Reservation," hand-drawn map by Benton MacKaye (1945), from Larry Anderson archives.

<sup>12</sup> Massachusetts Audubon Society, Focus Areas for Wildlife Habitat Protection in the Nashua River Watershed (Ecological Extension Service of the Massachusetts Audubon Society, September 2000).



Permanently protected conservation lands with emphasis on those abutting the Nashua, Squannacook, & Nissitissit Rivers.



Map of "Proposed Preserve Area" for the Nissitissit River in Brookline and Hollis, NH and in Pepperell, MA by NH Division of Economic Development, 1967. At the time of this proposal, it was suggested that protecting "this river in a joint project with Massachusetts....would be comparable to some of the 'Wild River' projects of the national government."

conservation lands in our study area are crucial stepping-stones for wildlife movement north from the anchor that is the Oxbow National Wildlife Refuge (ONWR).<sup>13</sup>

The "Oxbow/Intervale/Bolton Flats" area is also cited in a report, Focus Areas for Wildlife Habitat Protection in the Nashua River Watershed, as a large wildlife habitat focus area of ~8,500 acres. These areas with large amounts of little-disturbed interior are "cornerstones of a habitat reserve design for the Nashua River Watershed....Tracks of bobcat, black bear and moose have been recorded within this focus area. Bobcats are particularly sensitive to human disturbance and their presence in an area is a very strong indicator of high quality habitat."14

Eight miles of the Nashua River run through the Oxbow National Wildlife Refuge. The Refuge serves as an anchor in a series of substantial conservation lands in our area that are crucial stepping-stones for wildlife movement northward.

Additional Protected Lands. In addition to the Oxbow National Wildlife Refuge—which alone protects eight miles along the Nashua River—the Nashua, Squannacook, and Nissitissit River corridors provide linear linkages among several other sizeable public conservation lands in the region covered by our Stewardship Plan. Noteworthy examples are

<sup>13</sup> For example, the ONWR beneath the Route 2 Bridge over the Nashua River is one of the few locations for wildlife to cross the barrier created by that heavily trafficked highway.

<sup>14</sup> Harvard Open Space and Recreation Plan, 2016, page 35.



Nissitissit River and greenway corridor. Photo: Cindy Knox Photography.

the Ayer State Game Area, Bolton Flats Wildlife Management Area (WMA), Groton Town Forest, J. Harry Rich State Forest, Sabine Woods, Squannacook and Nissitissit River WMAs, Surrenden Farm, and Townsend State Forest.

Much of the remaining unprotected riparian land enjoys partial protection under the 1996 Massachusetts Rivers Protection Act and under local floodplain zoning bylaws.

A draft GIS analysis of the one quarter mile corridor of the three rivers (in Massachusetts only) shows a total of approximately 16,825 acres of floodplains, of which approximately 15,715 acres is permanently protected; that is, more than 93% of all floodplains are protected and only less than 7% (~1,100 acres) is unprotected to date.15

The focus of the very first Nashua River Watershed Association "Greenway Committees" (circa 1969) was to encourage each town to have a greenway committee and "floodplain protection" zoning bylaws. Lancaster was the first town to have such a



The Boards of Selectmen from Ayer, Harvard, Lancaster and Shirley said it best in their 1991 mission statement relating to the closure of Fort Devens:

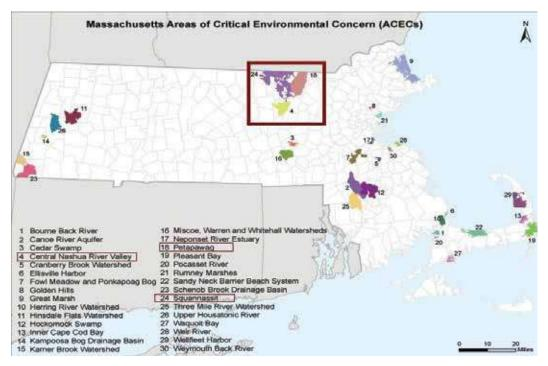
"We recognize the unique and valuable natural resources within the region. Future open space for scenic, natural resources, or recreational purposes is an integral part of our overall objectives. Natural resources, including wetlands, rivers, aguifers, soils and wildlife, are interconnected systems knowing no town borders. Development activities in one town can have dramatic impact on a neighboring town. Therefore, effective natural resource protection within reuse planning can only be achieved through multi-town cooperation."

greenway committee. The largely protected corridors of the Nashua, Squannacook, and Nissitissit Rivers continue into New Hampshire through holdings of

<sup>15</sup> Nissitissit River (in Massachusetts only): -3,200 acres floodplain total in corridor with -3,135 acres protected and -65 acres unprotected (98% protected or 2% unprotected).

Squannacook River: -4,800 acres floodplain corridor total in corridor with -4,570 acres protected and -230 acres unprotected (95% protected or 4.75% unprotected).

Nashua River (mainstem in Massachusetts only): ~ 8,825 acres floodplain corridor total in corridor with ~8,010 acres protected and ~815 acres unprotected (91% protected or 9% unprotected).



Map of all Areas of Critical Environmental Concern (ACECs) in MA by MA Executive Office of Energy and Environmental Affairs as of 2017. The added box highlights the Central Nashua River Valley, Petapawag, and Squannassit ACECs.

the Brookline Conservation Commission, Nissitissit River Land Trust, and Beaver Brook Association (-2,200 acres) in Hollis<sup>16</sup> and Brookline. As far back as 1963, the New Hampshire Natural Preserves Forum wrote, "An attempt should be made to protect this [Nissitissit] River in a joint project with Massachusetts. On a small scale, this would be comparable to some of the 'Wild River' projects of the national government."17

Hollis contains a large concentration of conservation land in the south central New Hampshire region. A greenway system has been established that includes a protective corridor along the Nissitissit River in Hollis and Brookline.

Brookline's recent purchase of 75 acres with a half mile of river frontage does much to complete the Nissitissit River greenway.

Hollis, New Hampshire is fortunate to contain what is probably the largest concentration of conservation land in the south central New Hampshire region. Extensive conservation holdings are located throughout the town. This category includes private conservation lands held by Beaver Brook Association, the Nissitissit River Land Trust, homeowners associations, and other groups as well as the town. Beaver Brook Association owns the largest concentration of land in Hollis with 1,643 acres (out of a total of ~2,200 acres). The Nissitissit River Land Trust owns 65 acres, forming a protective corridor along the Nissitissit River. The town owns most of the remaining conservation land. The acquisition of most of the conservation and recreation land in Hollis has resulted in the formation of a greenway system that connects natural areas.

A semi-circular pattern has emerged that stretches from the Nissitissit River in the town's southwestern

<sup>16</sup> Beaver Brook, a significant tributary to the Nissitissit River, flows through Beaver Brook Association's lands and has its confluence with the Nissitissit River at the Hollis, New Hampshire and Pepperell, Massachusetts state line.

<sup>17</sup> New Hampshire Natural Preserves Forum, 1963.

extreme, northerly through the vast holdings of the Beaver Brook Association toward Silver Lake State Park and Spalding Park Town Forest north of Town Center. In recent years, the pattern has been recognized and efforts have been made to fill in the remaining gaps.

Importance of Connectivity. Throughout our area, extensive open spaces connected by riparian corridors create a synergistically larger, unified entity from what would otherwise be fragmented areas. <sup>18</sup> In other words, maintaining the connectivity of ecologically and biologically diverse open spaces and habitats is important at the regional scale because connectivity gives the components of our shared landscape the resilience needed to survive challenges, such as warming weather patterns, better than isolated areas can. Importantly, the extensive riparian corridors of the Nashua, Squannacook, and Nissitissit Rivers are further extended by greenways along each of their tributaries.

In a 1992 survey, the US Fish and Wildlife Service stated "...the value of large, contiguous undeveloped areas for species longterm protection outweighs exponentially that of an equal area of *disjunct refugia* spread among suburban environs." The quantity of rare species found in our area confirms this.

The science of landscape ecology tells us that where lands are still interconnected, ecological processes are more likely to persist in a continuous system to provide dispersal corridors, which protect local populations from chance extinction events, and provide opportunities for regional recolonization and genetic flow to outside populations. Here in New England, that is primarily from the south to the north.<sup>20</sup> The region covered by our Stewardship Plan has high ecological integrity and is a resource-rich unit that has been recognized by the State of Massachusetts as three unique Areas of Critical Environmental Concern (ACEC): the Central Nashua River Valley, the Squannassit, and the Petapawag ACECs. These three contiguous ACECs together comprise 76,000 acres or 118 square miles—a full 28% of the total existing ACECs throughout Massachusetts.<sup>21</sup>

The connectivity of the three ACECs via the Nashua River provides significant linkages between important wildlife areas. Indeed, when one includes MassWildlife's Bolton Flats Wildlife Management Area, the amount of open space along the Nashua River creates what could be the largest, least human-impacted habitat in the entire 530+ square mile Nashua River watershed.

Efforts to protect our key resources go back many decades. Prepared by the Nashua River Watershed Association, the first *Regional Plan for the Nashua River Greenway* called for "protecting the watershed; providing habitat for wildlife; conserving the ecology; preventing future river pollution; providing open space and outdoor recreation opportunities; maintaining high water quality; increasing property values; enhancing the general economy; and providing a population buffer zone."<sup>22</sup>

<sup>18</sup> R.J. Naiman, "The Role of Riparian Corridors in Maintaining Regional Biodiversity," (Ecological Applications Vol. 3, No. 2, May 1993).

<sup>19</sup> US Fish and Wildlife Service, "Survey and Evaluation of Wetlands and Wildlife Habitat," (Fort Devens Massachusetts, 1992, page 71).

<sup>20</sup> South to north corridors in New England are particularly important in a time of warming weather patterns as species must evolve their ranges northward; see <a href="https://climateactiontool.org">https://climateactiontool.org</a>.

<sup>21</sup> ACECs are a formal designation made by the Massachusetts Secretary of Energy and Environmental Affairs to protect and preserve areas of environmental significance. [There is no comparable New Hampshire program.] The designation notifies regulatory agencies and the public that most development activities under State jurisdiction within ACECs must meet high environmental quality standards. The fundamental reason for these designations is the need to protect both open spaces and the interconnections that are essential to maintaining the biological diversity of the entire region.

<sup>22</sup> Nashua River Watershed Association, "Regional Plan for the Nashua River Greenway," (1970).

### **Some Additional Influential Conservationists**

#### William P. Wharton.

Benton MacKaye was not the only influential conservationist with roots in our area who recognized the importance of river corridors. William P. Wharton (1880-1976) of Groton, Massachusetts, a contemporary and friend of Benton MacKaye, was an incorporator of both the Nashua River Watershed Association



William P. Wharton (1880-1976). Photo: www.williampwhartontrust.org.

and the New England Forestry Foundation, as well as a President of the National Parks Association. Wharton was an advocate of numerous local as well as national conservation projects. He, along with his friend Harris Reynolds, is also credited with introducing the idea of the Town Forest into the United States.<sup>23</sup>

Ellen Swallow Richards. Ellen Swallow Richards of Dunstable is another important conservationist; she is credited with establishing the field of ecology in the 1890s. The area was also the home of the Lowthorpe School, the second school of Landscape Architecture in the United States, where numerous leading landscape architects studied. Noted landscape architect and Harvard professor Charles Eliot II was a patron of the school. In 1963, Eliot also wrote Groton's first Master Plan as well as Harvard's in 1969, both of which introduced advanced concepts of environmental protection and planning.



Ellen Swallow Richards (1842-1911). Photo: The Life of Ellen H. Richards by Caroline L. Hunt.

### Jeffrey P. Smith.

In 1923, Jeffrey P. Smith (1902–1987) inherited the neglected "Buttonwood Farm" in Hollis, New Hampshire and devoted the next 40 years to dairy farming. After retiring, he began championing limited growth and



Jeffrey P. Smith (1902–1987). Photo: www.beaverbrook.org.

conservation, having become troubled about rapid population growth in Hollis and surrounding communities. Smith's cousin, Hollis Nichols, joined with him in acting on their shared interest: acquiring land for conservation. Beginning with Hollis's own estate, in 1964 Smith and Nichols organized Beaver Brook Association to protect local land from development.<sup>24</sup> During the next decade and a half, with help from gifts of money, they were able to negotiate 86 different purchases totaling 1,500 acres, including Smith's own 200 acres gifted to Beaver Brook Association. Today, Beaver Brook Association has more than 2,200 acres.

<sup>23</sup> Massachusetts Forest and Park (Association) News, (August 1970, page 98).

<sup>24 1964</sup> was also the year that the Town of Hollis was the first in New Hampshire to form a municipal Conservation Commission.

Jeffrey P. Smith also influenced the formation of other land trusts. He helped organize the Nissitissit River Land Trust founded in 1968,25 which is dedicated to protecting all of the land along the Nissitissit River, much of which has now been protected. Smith additionally joined with three Pepperell residents to form the Nashoba Conservation Trust in 1969 and is the Smith of the eponymous Nichols-Smith Land Trust. The "Jeff Smith Trail"—eight miles over parcels of land in Hollis and Pepperell that are owned by organizations helped by Smith—was created to permanently honor Smith's life-long efforts. Smith also helped establish the Hollis Conservation Commission, which in 1966 petitioned New Hampshire's Governor Peterson to stop the pollution of the Nashua River. The Commission then contacted Massachusetts conservation commissions along the Nashua River to describe what Hollis had done and to ask them to do the same.

#### **Marion Stoddart.**

Marion Stoddart is recognized by many to be our area's most influential champion of the rivers and the river corridors. Moving to Groton in 1962, Stoddart was appalled by the befouled condition of the Nashua River. In 1965, she formed the



Marion Stoddart (born 1928) with her three children, circa early 1960s. Photo: NRWA Archives.

Nashua River Clean-Up Committee and galvanized a grassroots movement to address the situation. The Clean-Up Committee evolved to become the Nashua River Watershed Association (NRWA), formalized in 1969 with Benton MacKaye, Lee P. "Bill" Farnsworth, Jeffrey P. Smith, Marion Stoddart, and William Wharton, among others, as incorporators.

Marion Stoddart, together with others, has worked for over five decades to fulfill the vision of permanently protected greenway along the river and its major tributaries. Today, more than 50% of the greenway along the Nashua, Squannacook, and Nissitissit Rivers is permanently protected.

From its outset, the NRWA took a collaborative watershed approach to protecting natural resources and highlighted the inextricable link between water quality and land use in all its initiatives. The NRWA's earliest plans called for the establishment of permanently protected greenway along the river and its major tributaries.

### **Our Rivers Today**

Today, the Nashua, Squannacook, and Nissitissit river corridors support outstandingly remarkable biological and ecological diversity. They also support outstandingly remarkable opportunities for recreation, for enjoyment of scenic views, and for appreciation of historical events that shaped our region. This Stewardship Plan for the Nashua, Squannacook, and Nissitissit Rivers, developed through a locally-driven process, outlines voluntary actions that can be taken to maintain and enhance our outstandingly remarkable resource values.

<sup>25 &</sup>quot;It so happened that in 1962 a group called the New England Wildflower Preservation Society conducted a field trip along those 9 miles [of the Nissitissit River]. The field trip led the New Hampshire Natural Preserves Forum to list the river as 'worthy of preservation.' That in turn led to the formation of the Nissitissit River Land Trust, incorporated in 1968." www.brookline.nh.us/conservation-commission/pages/nissitissit



Nissitissit River in Brookline, NH. The properties on either side of the river were purchased in 2017 by the Town of Brookline with the help of several local and regional land trusts, thereby adding 75 acres of permanently protected land to the Nissitissit River greenway. Photo: Birch Three Photography.

### **Chapter 4:**

# **Outstandingly Remarkable Resource Values** and Action Plans

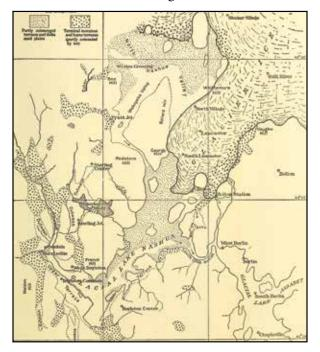
o be included in the National Wild and Scenic Rivers System, a river must meet certain eligibility criteria, including possessing at least one "outstandingly remarkable resource value" (ORRV in this Plan). An ORRV must be natural, historical, cultural, recreational or scenic in character, be river-dependent, and have unique, rare, or exemplary qualities on a regional or national scale. The Nashua, Squannacook, and Nissitissit Rivers possess a great many such resources that meet these criteria. This chapter describes these resources, which include aspects of biological and ecological diversity, recreational and scenic values, and historical and cultural resources.

## The Shaping Forces: Geology, Aquifers, and Ecoregions

**Geography.** The Nashua River watershed includes parts of 32 communities in Massachusetts and New Hampshire, with a total drainage area of approximately 538 square miles. The mainstem Nashua River flows for a total of 37 miles before joining with the Merrimack River at Nashua, New Hampshire. The Nashua River and its tributaries have some highly unusual characteristics. The majority of the tributaries that feed the mainstem of

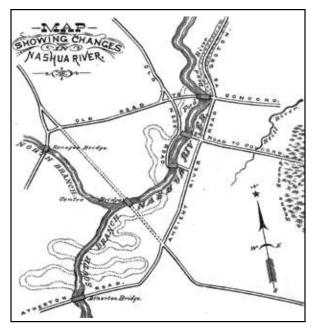
the Nashua River flow in a southerly direction, while the mainstem flows in a northerly direction. The North Nashua River begins in the former industrial centers of Fitchburg and Leominster before flowing southeastwardly into Lancaster. The South Nashua River flows from the Wachusett Reservoir, which serves as part of the water supply for Boston. The two main branches of the river join in Lancaster to form the mainstem, which then flows to its terminus in New Hampshire.

**Geology.** The bedrock underpinning our study area is made up of two types of rock: granite and other igneous types; and metamorphic, primarily schist and gneiss. Over ten thousand years ago, the Nashua River valley was carved by moving glacial ice that was over one mile thick. The Nashua River itself was once Glacial Lake Nashua, an enormous lake that extended from Boylston, Massachusetts north to Nashua, New Hampshire. At that time, the mainstem river flowed southward through the Worcester area.



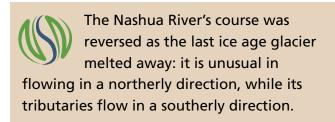
Map of Glacial Lake Nashua, an enormous lake that extended from Boylston, MA north to Nashua, NH, that flowed southward through the Worcester area. The Nashua River's course to the South was reversed as the edge of the last ice age glacier melted away, leaving what remained of Glacial Lake Nashua to drain to the north. Image: Campbell, Marius R. (Marius Robinson), 1858-1940; Geological Survey (U.S.).

Bedrock and a thin layer of glacial till "hardpan" dominate the higher elevations of the watershed, especially to the west and northwest, where the main tributaries to the mainstem Nashua River rise: the Squannacook and Nissitissit as well the North Nashua, Quinapoxet, and Stillwater Rivers. These relatively cooler (with the exception of the North



This map, taken from Abijah Marvins's 1879 History of Lancaster, shows some of that town's early roads and bridges — at Five Corners and at Lane's Crossing — on the Nashua River. It also shows a former course of the river meandering in a sinuous manner, which is produced by the river's swinging from side to side as it flows across its floodplain or shifts its channel within the valley. Also note the "Ancient River Road to Groton," which may imply that the road followed pre-historic foot paths. Image: Digital Commonwealth, www.digitalcommonwealth.org/search/commonwealth:02871f57x.

Nashua River), higher-gradient rivers all flow from the northwest to the southeast and meet the Nashua River at sharp angles, turning to join the mainstem which flows in a northeasterly direction. The flow of the tributaries is additional evidence that the Nashua River used to flow south. The river's course was reversed as the edge of the last ice age glacier melted away, leaving Glacial Lake Nashua to drain to the north. There are many sand and gravel deposits



<sup>26</sup> Reference in the History of Lancaster, regarding the shape of Pine Hill: Rev. Abijah P. Marvin, *History of the Town of Lancaster: From the First Settlement to the Present Time, 1643–1879*, (Lancaster: Published by the town, 1879).

### **MA Water Withdrawals (2017)**

Name	Registration*	Current Permit	Total Authorized
	Volume (mgd)	Volume (mgd)	Volume (mgd)
Ayer DPW Water Division	0.82	0.5	1.32
Groton Water Department	NA	0.3	0.3
Devens	1.35	3.45	4.8
MCI Shirley	0	0.54	0.54
Pepperell Water Department	0.74	0.56	1.3
Shirley Water District	NA	0.31	0.31
Townsend Water Department	0.76	0	0.76
West Groton Water District	0.27	0	0.27
Epic Enterprises, Inc. (Ayer)	0	0.15	0.15
Hollingsworth & Vose (Groton)	2.42	0	2.42
International, Inc. (Bolton)	0.2	0.15	0.35

<sup>\*</sup> Registration Volume is the volume of water registered with the MA Department of Environmental Protection. Since 1988, persons planning to withdraw water from ground or surface sources for purposes in excess of an annual average of 100,000 gallons per day or 9 million gallons in any three-month period must apply for a Water Management Act Permit. Withdrawers with a Water Management Registration do not need a permit if they do not increase withdrawals over their registered volumes or add any new withdrawal points to their system.

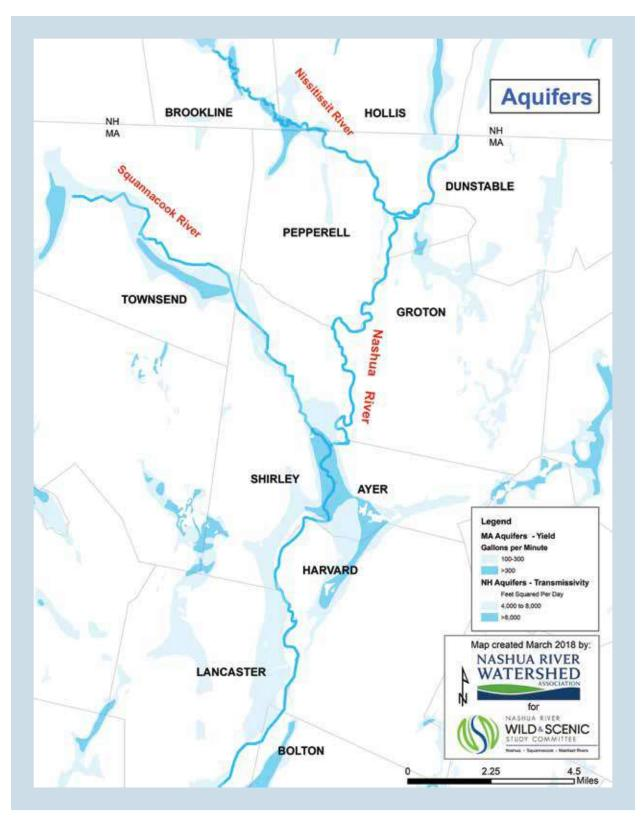
dating from the glacial period in the central part of the valley. These porous deposits often have accessible groundwater used as municipal water supplies.

There is considerable landscape-level geomorphologic variation within our focus area, which is characterized by topography dominated by glacially-shaped geological forms and river valleys underlain by aquifers. Not surprisingly, it has many glacial artifacts: kettlehole ponds with fluctuating water levels; spruce bogs, kame terraces, and eskers; and sandy outwash soils. Such soils act as a recharge area in large floodplains, which support many types of rare flora. Not only is the area especially rich in diverse wetland habitats because of the meandering Nashua River, but there is also an unusual amount of field, floodplain grassland, and wet meadow habitat due to the river's oxbows and wide floodplains.

Glacially-shaped river valleys underlain by aquifers characterize our landscape, which has many glacial artifacts such as kettle ponds and drumlin swarms.



Red Maple - Birch Wood Swamp along Squannacook River. Photo: Kim King.



Aquifers in MA (gallons/minute yield) & in NH (feet/day transmissivity).

Note how the river valleys correspond to underlying aquifers.

Note: There are other considerable "ecosystem service" benefits associated with wetlands and floodplain grasslands: because of their high rates of production they are second only to rainforests in removing carbon from the atmosphere, thereby moderating warming temperatures; removing surplus nutrients from overland runoff; and preventing these and other pollutants from entering our rivers.

**Aquifers.** High-yield, high-productivity aquifers, defined as more than 300 gallons per minute, are found under several of our communities and are tapped as municipal sources of public drinking water supplies. For example, Pepperell depends on groundwater for both public and private wells, with 80% of the households dependent on its three municipal public wells. The Devens Regional Enterprise Zone (former Fort Devens military base) has three gravel-packed wells that provide nearly five million gallons per day of potable drinking water to the more than 90 businesses and 100 families that call Devens home. The West Groton Water Supply District operates wells on the bank of the Squannacook River. The Shirley Water District is Massachusetts's first ever Water District; it manages four gravel packed wells, supplying over 4,500 customers in Shirley and surrounding communities.

In Townsend, recognition of the importance of its high-yield aquifer came with the passage of the 1986 Aquifer Protection Overlay District Bylaw, which protects the aquifer from new structures and uses considered hazardous. The Wekepeke aquifer under portions of Lancaster is another high-yield aquifer, which provides a municipal backup well and could be a potential public water source for a larger region.

In Hollis, two districts provide direct protection to groundwater resources. The first district, the Water Supply Conservation Zone, includes the entire stratified drift aquifer between Federal Hill Road and Proctor Hill Road (Route 130). The intent of the



Two overlapping forest types in our region create a transition zone that supports especially rich biodiversity.

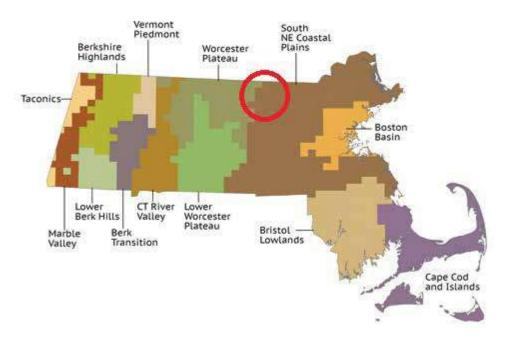
zone is to protect the drinking water supply for the school system and the town center area. The second district is the Aquifer Protection Overlay Zone. This district encompasses those areas designated as *stratified drift* by the United States Geological Survey in its 1986 study of the region. The district prohibits uses that would have a potential negative impact on groundwater quality. The Nissitissit River Valley aquifer, in the southwestern corner of Hollis, has a saturated thickness of only 20 feet; however, this aquifer has a transmissivity greater than 8,000 square feet per day and potential for induced infiltration from the Nissitissit River.<sup>27</sup>

Groundwater and surface water is closely linked in the glaciated terrain of New England. Groundwater provides vital recharge to streams and other water-dependent areas, such as wetlands. Dianne Timmins, Coldwater Fisheries Biologist, New Hampshire Fish and Game Department: "[groundwater is] critical to brook trout spawning success. We are studying this more in depth as we speak but preliminary data from the Dead Diamond watershed indicates increased success in areas with groundwater influence. The documented spawning sites all have groundwater plumes where the brook trout are building their redds (nests)."<sup>28</sup>

As a major aquifer recharge area, the Nashua River valley stores floodwaters and precipitation in its numerous wetlands and sandy glacial soils. Maintaining flood storage capacity within the Nashua River valley is critical to preventing flooding downstream. Where the valley broadens, the river and stream beds have a flatter slope than areas upstream; where the floodplains and associated wetlands widen, the permeable

<sup>27</sup> Hollis, New Hampshire, "1998 Master Plan Update," (Adopted by Hollis Planning Board on March 16, 1999).

<sup>28</sup> Dianne Timmins, personal communication on February 11, 2018.



Map of Massachusetts ecoregions by MassAudubon. The red circle highlights the location of our region.

sand and gravel floodplains percolate the floodwaters and act as a giant holding tank, minimizing flood damage downstream.<sup>29</sup>

**Ecoregions.** Our focus area occurs in an area of overlap of two major forest types: the Northern Hardwoods (a mixed group of sugar maple, ash, beech, and birch) and Central Hardwoods (a group dominated by oaks with some hickories). Thus, the forest vegetation of the study area is a mix of northern and central hardwoods interspersed with hemlock and white pine. These two forest types now mingle in the Nashua River watershed in what is called the transition zone, giving us a wonderfully diverse array of forest types to enjoy today. Additionally, the varied topography ranges from the "Worcester Monadnock Plateau" sub-ecoregion<sup>30</sup> in the steeper headwater sections, to more gently rolling terrain, to generally flat lowland river valleys in the east in the large "Gulf of Maine (Southern New England) Coastal Plain" sub-ecoregion. Because of this elevation and topographical difference, the change in habitat over a small distance

can be dramatic.

Grassland habitats decreased in New England with farm abandonment in the late 1800s and have become increasingly less common with suburban sprawl and the regeneration of our forests. Yet within portions of our area, especially along the Nashua and Squannacook River floodplains, open fields are relatively widespread because farming is still active. Some areas are deliberately maintained as early successional habitats in order to preserve wildlife diversity. Examples of this can be found in several conservation parcels in our focus area that are mowed annually to maintain an herbaceous community, such as the Watt Farm, which is part of the Oxbow National Wildlife Refuge.

It is interesting to note that historically untilled patches of forest are more likely to have higher native biodiversity than areas that were tilled and supported row crops. Dense patches of wintergreen (*Gaultheria procumbens*) have been shown to be more abundant in unplowed than plowed lands.<sup>31</sup> Wintergreen

<sup>29</sup> ACEC Nomination Report, "Central Nashua River Valley," pages 5-6.

<sup>30</sup> In southcentral New Hampshire this same ecoregion is described as "Hillsboro Inland Hills and Plains" (see <a href="https://www.wildlife.state.nh.us/wildlife/images/wap11x17-habitat2015.jpg">www.wildlife.state.nh.us/wildlife/images/wap11x17-habitat2015.jpg</a>).

<sup>31</sup> G. Motzkin et al., "Controlling site to evaluate history: vegetation patterns of a New England sand plain," Ecological Monographs, 66: 345-365 (1996).



Wintergreen (Gaultheria procumbens) can be an indicator that the soils where this plant grows in dense patches have never been plowed under. Photo: Dryas Wikimedia Commons.

patches in large areas, for example as can readily be found along the Squannacook River, suggest that these lands have been continuously forested and likely support a greater biodiversity of microflora and fauna, as well as vascular plants, than nearby areas that were tilled.

The geology, aquifers, and ecoregions are shaping forces that give rise to many aspects of our three categories of Outstandingly Remarkable Resource Values: Biological Diversity, Recreational and Scenic, and Historical and Cultural.

Also, K. Donohue et al., "Effects of the past and the present on species distributions: land-use history and demography of wintergreen," Journal of Ecology 88: 303-316 (2000).

Thanks to Pat Swain Rice, recently retired natural community ecologist for the Massachusetts Natural Heritage Endangered Species Program (NHESP) and author of Classification of Natural Communities of Massachusetts, for bringing this to our attention.

## **Potential Threats to Our Three ORRVs**

The Study Committee also identified some existing and future threats that could degrade the quality of each of the three ORRVs of the Nashua, Squannacook, and Nissitissit Rivers.

#### Potential threats to Biological Diversity ORRVs include, but are not limited to:

- Habitat loss and fragmentation
- Significant riparian corridor land use alterations
- Non-point source pollution
- Terrestrial and aquatic non-native invasive species
- Changes in local weather patterns such as increased intensity of drought and severe rain events

#### Potential threats to Recreational and Scenic ORRVs include, but are not limited to:

- Insufficient maintenance of access points on the rivers
- Increase of invasive aquatics such as the water chestnut infestation at Pepperell Pond
- Loss of opportunities to connect trails and expand the trail network
- Insufficient public signage in some communities regarding the existing trail network
- Increased inappropriate siting of alternative energy installations

#### Potential threats to Historical and Cultural ORRVs include, but are not limited to:

- Lack of on-going education regarding early conservationists
- Under-utilization of the "Marion Stoddart Story" as inspiration and as a model
- Potential lack of continuity on collection of water quality monitoring data to document river renewal
- Inadequate attention to some river-related historical and cultural sites
- Need for additional education of both adults and youth regarding watershed health

# Why Some Recommended Actions Appear in the **Suggested Strategies for Multiple ORRVs**

The three categories of Outstandingly Remarkable Resource Values that have been identified for the Nashua, Squannacook, and Nissitissit Rivers are inextricably linked with each other. Thus it is not surprising that a recommended action item that might protect a biological diversity value could be the same, or very similar, to a recommended action item suggested to protect a recreational and scenic value, and indeed also a historical and cultural value. Suggested actions to maintain or expand a naturally vegetated buffer along the rivers is an example of a recommended action fitting in all categories. The Nashua River Wild and Scenic River Study Committee decided to support this seeming duplication, especially as there might be instances where a user of the Plan would, for their own interests, focus on only one category. We would want the set of recommended actions considered by such a user to be "complete."

### **ORRV Category: BIOLOGICAL DIVERSITY**



Bobcat along Nashua River in Pepperell, MA -- the only wild cat still found in MA and NH. Photo: Andrew Padla and Deb Taylor.



Cardinal flower (Lobelia cardinalis), a common wetland plant often seen along our rivers. Photo: Elizabeth Ainsley Campbell.



Bald eagle. Once extirpated from our region and declared a federally-protected Endangered Species, this bird has made a remarkable recovery to the point where it has been relisted from "Endangered" to "Threatened" status. Photo: Christine Guertin.

consequence of the confluence of distinct ecoregions and transitions between them, as described in the preceding "Shaping Forces" section of this Chapter, is that our area supports outstanding overall biodiversity. While area residents delight in sightings of a vast array of flora and fauna—including cardinal flowers along the shores, a bobcat refreshing itself with a drink of river water, and bald eagles soaring above the waterways—it is the turtles, fish, mussels, and dragonflies, in part, that help define our rivers as having rare, unique, or exemplary features meriting Wild and Scenic designation.

**Biodiversity.** Biological and ecological diversity in the area can be measured by the sheer number of species and by the number of species assemblages (natural communities of plant and animal species that share a common environment and occur together repeatedly on the landscape). Abundant wetlands, grasslands, and uplands shelter many rare species, most of which need more than one habitat to survive, or depend upon increasingly rare habitats.

Another benefit of the protected areas around our area's several aquifers is that many Massachusetts Natural Heritage and Endangered Species Program (NHESP) Priority and Estimated Habitats are found overlying them.

Having a high number of state-listed rare species in the focus area is largely a function of the existence of intact special habitats and/or natural communities and the large extent of contiguous open space. The



"Pitch Pine – Scrub Oak Community" in the Bolton Flats State Wildlife Management Area in Lancaster, MA: a MA state-designated "Priority Natural Community," which is state-ranked as "S2: imperiled." This is a globally rare, fire-dependent shrub-dominated community with scattered trees and occasional openings, occurring on dry, poor, usually sandy, soils, which provides habitat for many rare species. Photo: Chris Buelow.

Nashua, Squannacook, and Nissitissit Rivers—as well as the Unkety Brook tributary to the Nashua River—are described by NHESP in its 2012 "Bio-Map2: Conserving the Biodiversity of Massachusetts in a Changing World" report as:

...the watery framework for a complex landscape that supports an exceptionally high number of rare and uncommon species. Forty-one such turtles, dragonflies, freshwater mussels, salamanders, plants and other species inhabit these rivers, brooks, and vernal pools. Good populations of the globally rare Brook Floater mussel inhabit the Nissitissit River, while the equally rare Ringed Boghaunter dragonfly can be found in four boggy sites across this large Core Habitat.<sup>32</sup>

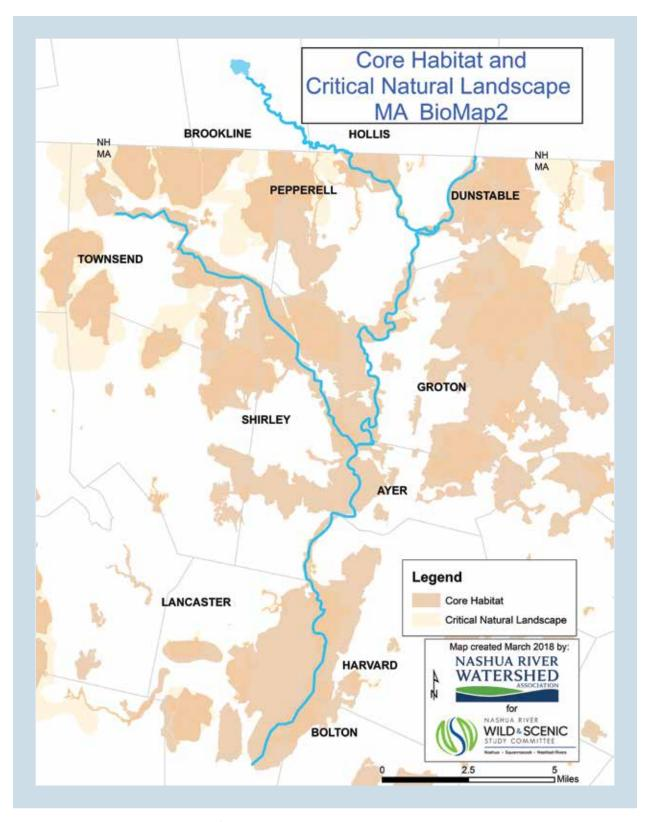
Priority Natural Communities. The Nashua River corridor consists of significant portions of terrestrial habitat designated by the Commonwealth's BioMap2 project as "core habitat," representing the highest priority for biodiversity conservation and protection. (www.mass.gov/eea/agencies/dfg/dfw/natural-heritage/land-protection-and-management/biomap2/)

Additionally, six Massachusetts NHESP exemplary or "Priority Natural Communities" occur along the Nashua River:

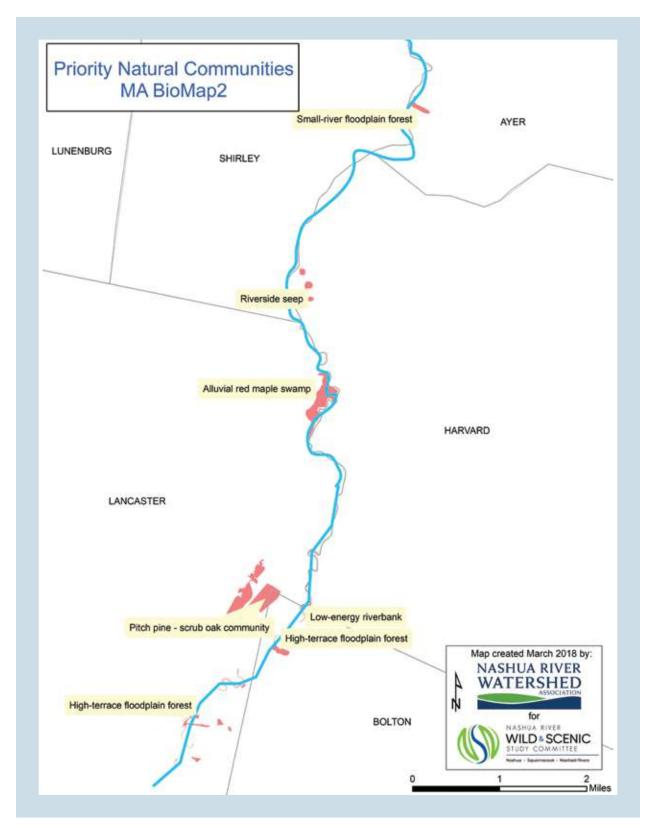
- Kettlehole Level Bog (Groton)
- Pitch Pine–Scrub Oak Community (Lancaster)
- Red Maple–Black Ash Swamp (Ayer)
- Alluvial Red Maple Swamp (Harvard)
- Small-River Floodplain Forest (Ayer)
- High-Terrace Floodplain Forest (Bolton and Lancaster)

<sup>32</sup> Natural Heritage and Endangered Species Program, BioMap2: Conserving the Biodiversity of Massachusetts in a Changing World (2012).

<sup>33</sup> NHESP Priority Types of Natural Communities at <a href="https://www.mass.gov/eea/docs/dfg/nhesp/natural-communities-facts/priority-natural-communities-facts/priority-natural-communities-facts/priority-natural-communities-facts/priority-natural-communities/natural-community-fact-sheets.html.">https://www.mass.gov/eea/agencies/dfg/dfw/natural-heritage/natural-communities/natural-communities/natural-community-fact-sheets.html</a>. Note that there are no corresponding state designations of either Priority Natural Communities or BioMap in New Hampshire.



MA BioMap2 Core Habitat & Critical Natural Landscape. Note: there is no equivalent datalayer in NH.



MA BioMap2 Priority Natural Communities along the Nashua River. Note: there is no equivalent datalayer in NH.

Since few intact floodplain forests remain in New England, these are considered to be among the rarest forest type in the region. Also, MassWildlife has made the Pine Hill area, adjacent to the Nashua River in Lancaster, a priority to preserve and to protect because it has some of Central Massachusetts's last remaining Pitch Pine—Scrub Oak (PP/SO) patches. PP/SOs are a unique habitat—threatened by forest fragmentation—that occur on outwash sandplains, which are themselves much reduced in the focus area (and statewide) because of their ease of development and attractive for sand and gravel mining.

ACECs. There are three Areas of Critical Environmental Concern (ACECs) in our focus area: the Central Nashua River Valley ACEC (12,900 acres, 1996); the Squannassit ACEC (37,450 acres, 2002); and Petapawag ACEC — "swamps on a hill" — (25,630 acres, 2002). Massachusetts's ACECs "... receive special recognition because of the quality, uniqueness and significance of their natural and cultural resource." For example, Petapawag ACEC is most important for the diversity of wildlife and rare species: the NHESP database indicates that there are sixteen state-listed are species and one federally-listed threatened species in this one ACEC.

More specifically, within the Squannassit ACEC, the Nissitissit River sub-watershed includes sightings of American bittern (bird, MA state–listed endangered), brook snaketail (dragonfly, MA state–listed Special Concern), spotted turtle (formerly of MA

The Nashua River corridor has significant terrestrial habitat designated as "core habitat" by the Commonwealth's BioMap 2 project, and there are six "Priority Natural Communities" along the Nashua River.

state—listed Special Concern and NH state-listed threatened), and wood turtle (MA and NH state—listed Special Concern). The Squannacook River corridor has several records of rare species including the marble salamander (threatened), Blanding's turtle (threatened in Massachusetts and petitioned for federal listing; see <a href="https://ecos.fws.gov/ecp0/profile/speciesProfile?spcode=C05M">https://ecos.fws.gov/ecp0/profile/speciesProfile?spcode=C05M</a>), creeper (mussel, MA state—listed Special Concern), bridle shiner (fish, MA state—listed Special Concern), and wood turtles (MA state—listed Special Concern).

Note: According to Mike Jones, Massachusetts State Herpetologist:<sup>37</sup>

...the Nashua [River] is also the site of some of the earliest scientific observations on wood turtles, which need restoration efforts....

Beginning in 1854, Sanborn Tenney and Louis Agassiz studied a population in Lancaster, described in Agassiz' Contributions to the Natural History of the United States.<sup>38</sup>

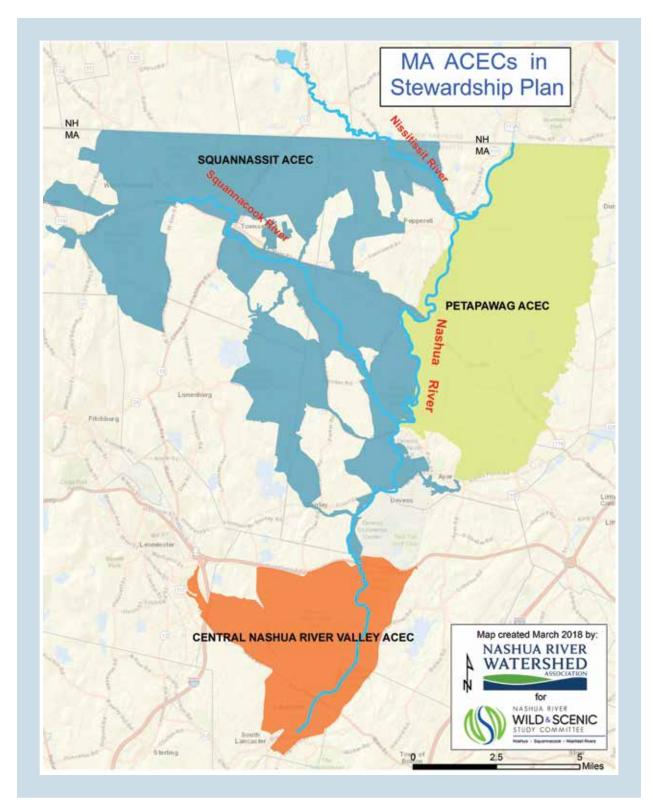
<sup>34</sup> See The Nature Conservancy, New Hampshire: A Question of Flow at www.nature.org/ourinitiatives/regions/northamerica/unitedstates/newhampshire/freshwater/a-question-of-flow-for-floodplain-forests.xml. For more see University of New Hampshire's Habitat Stewardship Series: Floodplain Forests at https://extension.unh.edu/resources/files/Resource000414\_Rep436.pdf.

<sup>35</sup> For an overview of the ACEC program, see www.mass.gov/service-details/acec-program-overview.

<sup>36</sup> As listed in 321 CMR 10.90, March 10, 2017 "There are 169 species of animals and 258 species of plants that are protected under the Massachusetts Endangered Species Act. These 427 native species are state-listed as Endangered, Threatened, or of Special Concern and are tracked in a database. These species are either at risk, or may become at risk, of extinction. Rarity in the state, population trend, and overall threat are the main criteria used to determine extinction risk." (www.mass.gov/service-details/list-of-endangered-threatened-and-special-concern-species).

<sup>37</sup> Mike Jones, personal communication on December 19, 2016.

<sup>38</sup> In speaking of occurrence of wood turtles in Lancaster, Massachusetts, Agassiz says it "is so common in the neighborhood. ... that I have at times collected over one hundred specimens in an afternoon ..." Louis Agassiz, *Contributions to the Natural History of the United States*, (Little Brown and Company, vol. 1, 1857) page 294.



MA Areas of Critical Environmental Concern (ACECs) in our area. Note: there is no equivalent program and designation in NH.

The Nashua River corridor provides breeding and migration habitat for listed bird species such as king rail, pied-billed grebes, and common moorhens, and provides potential habitat for American and least bittern as well as the blue spotted salamander and the water shrew, both of which are dependent on the interspersion of wetland and terrestrial habitats.

Turtles. Our focus area is also the home of the largest known population of state-listed Blanding's turtle: according to herpetologist Brian Butler, ours is the only core Blanding's habitat in Massachusetts. Mike Jones, Massachusetts State Herpetologist, writes, "the Nashua River watershed supports the largest contiguous and unfragmented population of Blanding's in Massachusetts."39 NHESP calls it "...a very significant population, possibly the largest



Wood turtle (Glyptemys insculpta), which has "Special Concern" status in both MA and NH. Their preferred habitat is riparian areas; they favor slower moving mid-sized streams with sandy bottoms and densely vegetated stream banks. The stream bottom and muddy banks provide hibernating sites for overwintering, and open areas with sandy soils near the stream's edge are used for nesting. Photo: William G. Wilkinson.

in New England."40 According to the Commonwealth's BioMap2, Blanding's turtles use many parts of this landscape throughout their decades-long lives, from feeding and over-wintering in deep vernal pools and buttonbush shrub swamps to nesting in open, sunny, well-

Despite concerns about the decline of the state-listed Blanding's turtle, our population appears to be healthy and growing. It will continue to do so as long as travel corridors are protected.

drained fields and abandoned gravel pits. Because of their extensive movements over the course of the year, Blanding's turtles require larger landscapes than many other turtle species.41

Loss of only a few adults annually can cause populations to decline as they do not reproduce until late in life (14-20 years), and they have low replacement rates due to low nest and juvenile survivorship. Roads are the primary cause of adult mortality. Despite concerns about the ongoing decline attributable to the lack of suitable nesting sites and continued road mortality, this local population appears to be healthy and growing—it is a regional stronghold—and will continue to do so as long as their travel corridors and habitats are protected. Indeed, in 2002, the region was being considered as having two of only nine "state herpetofauna reserves" due to the "presence of multiple rare herptile species, relative lack of habitat fragmentation, and diversity of wetland types."42

<sup>39</sup> Mike Jones, personal communication on December 19, 2016.


<sup>40</sup> See Area of Critical Environmental Concern: Designation of the Central Nashua Valley ACEC.

<sup>41</sup> www.fws.gov/northeast/ecologicalservices/turtle/species/blandingsturtle.html.

<sup>42</sup> From 1998 through 2000, the Massachusetts NHESP surveyed sites across the state for state-listed rare reptiles and amphibians, eventually choosing nine areas as potential "herp reserves" because of the presence of multiple rare herptile species, relative lack of habitat fragmentation, and diversity of wetland types interspersed with undeveloped uplands. The reserve areas were delineated around known rare species sites based on dispersal distances and habitat use for each rare herptile species represented at a site, so that the population of each species could have a high likelihood of long-term persistence. The proposed 6,700-acre Squannacook Herp Reserve would have been almost completely incorporated into the eastern portion of the Squannassit ACEC,



Nissitissit River. Photo: Ken Hartlage.



Blanding's turtle (Emydoidea blandingii), which has "Threatened" status in MA; conservation status of "State Endangered" in NH.

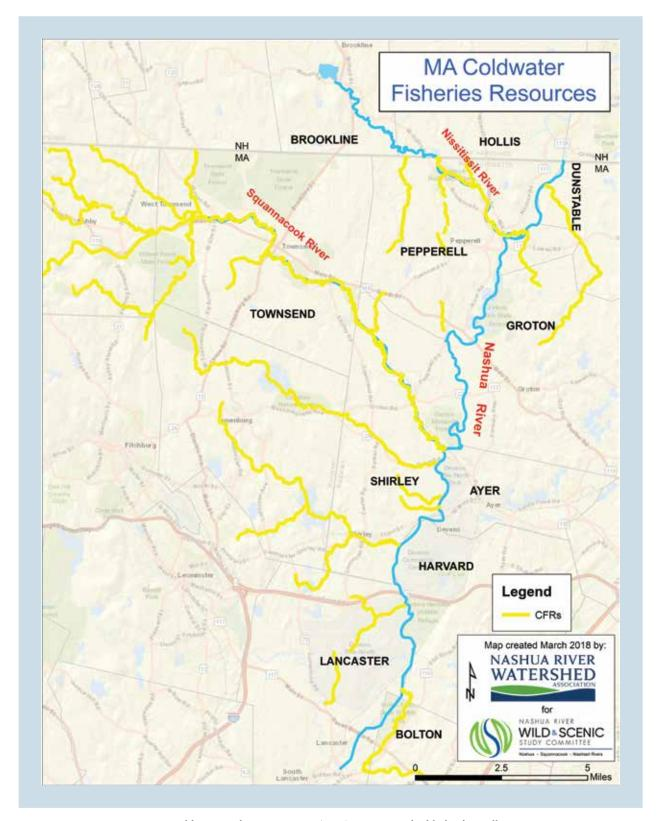
Image: Arthur C. Wikimedia Commons.

The proposed 18,000-acre Unkety Brook Herp Reserve was to include the northern half of the proposed Petapawag ACEC, plus additional areas. This herp reserve was delineated to protect populations of Blanding's turtles, spotted turtles (at that time on Massachusetts's rare species list), and blue-spotted salamanders. Only three of the nine proposed herp reserves were known to harbor more than two of the targeted rare reptiles and amphibians; the proposed Unkety Brook Herp Reserve was one of those three. This herp reserve would have been the largest of the herp reserves delineated across the Commonwealth, if that project had gone forward.

As the Natural Heritage report – unpublished – on the project stated, "...the Unkety site may be key to the persistence of Blanding's turtles in Massachusetts and may be essential to maintaining connectivity with populations of target species in New Hampshire and Maine."

Additionally, two dozen other state-listed threatened, endangered, or species of special concern exist in the focus area. The majority of fauna on the Massachusetts List of Endangered, Threatened, or Special

with a small part in the Petapawag ACEC. This reserve was delineated to protect populations of Blanding's and spotted turtles and appears to contain the highest density of vernal pools of all nine contemplated herp reserves in Massachusetts. <a href="https://www.mass.gov/eea/docs/dcr/stewardship/acec/acecs/petwag.pdf">www.mass.gov/eea/docs/dcr/stewardship/acec/acecs/petwag.pdf</a>.



MA Coldwater Fisheries Resources (CFR) in our area highlighted in yellow. Note: there is no equivalent datalayer in NH.

Concern Species are so designated because of loss of habitat to development. Without places to breed, nest, and find food, they have little chance of longterm survival. Part of the goal of this Stewardship Plan is to help educate the public about the value of identifying and protecting large contiguous areas of undeveloped land as wildlife habitat.

Fish and Mussels. In 1974, a stream survey of the Nashua River system found only aquatic species most tolerant of pollution. Today, the Nashua River, which is heavily used by recreational anglers, supports a substantial warmwater game fishery including large-mouth bass, chain pickerel, brown trout, fallfish, carp, blacknose dace, black crappie, common and golden shiner, brown bullhead, tesselated darter, yellow and white perch, white sucker, slimy sculpin, and bluegill.<sup>43</sup> It is also "fished" by mink, otter, mergansers, bald eagles, osprey, and great blue heron. Brook trout spawn in the tributaries and travel to the Nashua River for part of each year. The burgeoning fish population in the mainstem Nashua River is sustained by all the surrounding open water wetlands.



American eel (Anguilla rostrate) was once an abundant species in rivers, and was an important fishery for Native Americans.

Image: Duane Raver, USFWS.

Native brook trout are found in the Nissitissit and Squannacook Rivers and their tributaries. Twenty tributaries to the Nashua, Squannacook, and Nissitissit Rivers are state-defined coldwater fisheries resources.

American eel exist in the Nashua and Squannacook Rivers, and upstream eel (elvers) passage has been installed at Ice House Dam on the Nashua River, though there is no fish passage.

The Nissitissit River and its tributaries—particularly, Gulf, Mine, and Sucker Brooks—are coldwater fisheries resources<sup>44</sup> ("CFR"; Massachusetts Department of Fish and Game 2015) containing native brook trout. There are over twenty tributaries to the Nashua, Squannacook, and Nissitissit Rivers that are state-defined coldwater fisheries resources—as are the Squannacook and Nissitissit Rivers themselves. The Squannacook River<sup>45</sup> supports a native trout population in its upper end, and its main tributaries, Willard, Trapfalls, and Locke Brook, support native brook trout. It is likely that some of these trout find their way into the mainstem Nashua River.<sup>46</sup>

The Squannacook-Nissitissit Rivers Sanctuary Act (MGL 132A:17, 1975) was passed to protect the Outstanding Resource Waters (ORWs) of these two rivers and associated named tributaries from degradation by new discharges of pollution. Therese Beaudoin, Massachusetts Department of Environmental Protection (DEP) Watershed Coordinator, stated in a personal communication:

<sup>43</sup> Ibid, www.mass.gov/eea/docs/dcr/stewardship/acec/acecs/petwag.pdf.

<sup>44</sup> A Coldwater Fisheries Resource (CFR) is a waterbody where reproducing coldwater fish use such waters to meet one or more of their life history requirements. CFRs are particularly sensitive habitats. Changes in land and water use can reduce the ability of these waters to support trout and other kinds of coldwater fish. Identification of CFRs is based on fish samples collected annually by staff biologists and technicians. See: <a href="https://www.mass.gov/service-details/what-is-a-cfr">www.mass.gov/service-details/what-is-a-cfr</a>.

<sup>45</sup> One may hear that the Native American (Nipmuc) name Squannacook means "place for taking salmon."

<sup>46</sup> USFWS Oxbow National Wildlife Refuge, Final Comprehensive Conservation Plan, February 2005. www.fws.gov/refuge/Oxbow/what we do/conservation.html.

Chap. 130. AN ACT ESTABLISHING A SQUANNACOOK AND NISSITISSIT RIVERS SANCTUARY.

Be it enacted, etc., as follows:

Chapter 132A of the General Laws is hereby amended by ad-

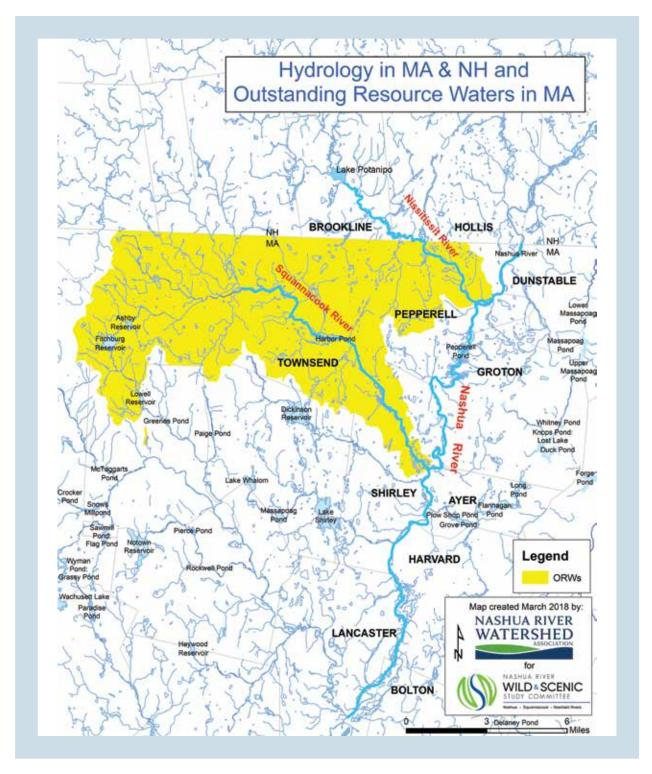
ding after section 16 the following section: -

Section 17. There is hereby established in the towns of Ashby, Groton, Pepperell, Shirley, Townsend and Lunenburg a protected area to be known as the Squannacook and Nissitissit Rivers Sanctuary. Said Squannacook and Nissitissit Rivers Sanctuary shall be comprised of the waters of the Squannacook river and its tributaries, to wit: Ash swamp, Ashby reservoir, Bayberry Hill brook, Bixby brook, Flat pond, Flat Pond brook, Fitchburg reservoir, Locke brook, Mason brook, Pearl Hill brook, Pumpkin brook, Trap Fall brook, Trout brook, Walker brook, Willard brook, Witch brook with the exclusion of that section of the Squannacook river from the Hollingsworth and Vose dam at West Groton located approximately North 42° 36' 45", West 71° 38' 7", on the U.S. Geological servey map Shirley quadrangle to the confluence of the Nashua river; and the waters of the Nis-


sitissit river and its tributaries to wit: Coon Tree pond, Gulf brook, Heald pond, Mine brook, Port Barrel pond, Park Barrel Pond brook, Stewart brook, Sucker brook, Wolf brook. After the effective date of this act, no new discharge of treated or untreated sewage or other wastewater will be permitted to be discharged to the Squannacook and Nissitissit Rivers Sanctuary. For the purpose of this section, sewage shall mean the watercarried waste products or discharges from human beings, sink wastes, wash water, laundry wastes and similar so-called domestic waters; wastewater shall mean sewage, liquid or watercarried waste products or discharges from human beings, sink wastes, wash water, laundry wastes and similar so-called domestic wastes, and also sewage, liquid or water-carried waste from industrial, commercial, municipal, private or other sources; and person shall mean any individual, association, partnership, corporation, company, business, organization, trust, estate, the commonwealth or any political subdivision thereof, any administrative agency, public or quasi-public corporation or body or any other legal entity or the legal representatives, agents, or assignees thereof.

No person shall install or construct, or cause to be installed or constructed, any new outfall, drainage pipe, ditch, channel or other conveyance to carry storm water runoff, either directly or indirectly from any structure, parking lot, or storage yard, other than from a one or two-family residence and appurtenant parking and storage facilities, into the Squannacook and Nissitissit Rivers Sanctuary or any tributaries thereof until plans have been approved by the planning board and conservation commission of the affected town in which the pipe, ditch, channel or other conveyance is located. Said town may require the construction of any structure or structures or treatment works which it deems necessary to prevent the pollution of the Squannacook and Nissitissit Rivers Sanctuary by matter carried by such storm water runoff.

The attorney general shall take such action as may be necessary from time to time to enforce the provisions of this section. The superior court shall have jurisdiction in equity to enforce the provisions of this section. Approved April 14, 1975.



Hydrology (brooks, streams, and rivers) in both MA & NH; and state-designated Outstanding Resource Waters (ORW) in the Squannacook River and Nissitissit River subwatersheds in MA. Note: there is no equivalent datalayer in NH.



Native brook trout from Gulf Brook in Pepperell, MA. The Squann-a-Tissit Chapter of Trout Unlimited was instrumental in replacing old pipe culverts which helped provide trout passage between Heald Pond and the Nashua River. Photo: Russ Schott.

The Massachusetts DEP has studied water quality in the Nashua Watershed since the late 1960s. The Squannacook River has provided an ideal location for establishing least impacted conditions for both water quality and flow, and has served as a reference river for decades. A long term monitoring station was established here in 1998, with sampling conducted every two months; available data show that water quality and aesthetics in the Squannacook River have been consistently among the cleanest in Central Massachusetts.



Brook floater (Alasmidonta varicose) and northern lance (Elliptio fisheriana). The globally rare brook floater freshwater mussel on the left is a state-listed Endangered Species in both MA and NH that can be found in the Nissitissit River (and otherwise occurs in only four rivers in MA). It is interesting to compare its size and shape to that of the northern lance on the right hand side, which is not from New England. Photo: Erianna Wikimedia Commons.

Mussels have benefitted from the 2015 removal of the Turner Dam on the Nissitissit River in Pepperell and include rare species requiring especially clean water.

The Nissitissit River is home to five species of freshwater mussel—one of the most highly endangered animal groups in North America—which require clean water. 47 In Massachusetts, freshwater mussels are a Species of Greatest Conservation Need (SGCN) by MassWildlife and good sites need to be protected.<sup>48</sup> Two listed under the Massachusetts Endangered Species Act (MESA) are: the creeper (Special Concern) and the brook floater (endangered and also listed as endangered under New Hampshire's Endangered Species Conservation Act), notable as one of just four populations in the Commonwealth. In fact, "the Nissitissit River was ranked as a conservation priority stream based on its rela-

<sup>47 &</sup>quot;University of New Hampshire zoologist Don Chandler and his students have found that riffle beetles, a species that lives in fresh water, are especially sensitive to water quality. When the water is clean, they thrive. In the Nissitissit River Chandler's team found 13 out of the 17 species of the insect known to exist in the state, a sign that the river is unusually clean." http:// unhmagazine.unh.edu/f99/finickybugs.html.

<sup>48</sup> Pat Swain Rice, personal communication in 2016.

tively healthy *A. varicosa* population [brook floater]" [and additionally] "...named as a conservation priority because of immediate threats to *A. varicosa* populations." (*Confirmed Occurrences and Population Assessment of the Brook Floater in Massachusetts*, draft report, unpublished, February 2016).

The recent 2015 removal of the Millie Turner Dam on the Nissitissit River in Pepperell is believed to have a beneficial impact on the mussels in the river, as it will both cool the water and reconnect populations up and downstream of the former dam. In 1750, Turner Dam was constructed and associated with grist and sawmills. In 1838, Blake and Ballard machine shop was established on site. In 1864, Blake Brothers produced "Improved Turbine Water Wheel," a "belt fastener" that they invented and patented; the turbine is sold nationally and internationally. In 1942, Robert and Millie Turner purchased property and razed the industrial buildings on site (ca. 1947). Dam failure occurred in 1954 caused by upstream dam breach (Lake Potanipo) and heavy ice flows. In 1956, the dam was reconstructed by Paugus Rod and Gun Club and a group of local volunteers. The property was conveyed to David Babin by Millie Turner in 2008. And in 2010, Massachusetts Department of Fish and Game purchased 17 acres from Mr. Babin for conservation purposes; the dam and underlying land (0.47 acre) was excluded. Massachusetts Division of Ecological Restoration accepted dam removal as a state Priority Project for river restoration in 2013.

Seventy-one species of dragonflies have been collected on a single day on the Squannacook River or its adjacent wetlands, and likewise 57 species on the Nissitissit River, including state-listed species.



The ringed boghaunter (Williamsonia lintner), designated as Massachusetts state-threatened, is found along the Nashua River in the vicinity of the Oxbow National Wildlife Refuge. Photo: mass.gov.

The dam was removed with mussel relocation, and completion of 0.47-acre property transfer to the Commonwealth in 2015.

The dwarf wedge mussel is a federally-listed species<sup>49</sup> found in the Nissitissit River. Eastern pearlshell, also in the Nissitissit River, and the creeper mussel, present in the Squannacook River in Townsend, are listed as Species of Conservation Need in the *Massachusetts State Wildlife Action Plan*. In addition, the creeper (mussel, MA state-listed Special Concern) and triangle floater (mussel, MA and NH state-listed Species of Greatest Conservation Need) are present in the Nashua River.<sup>50</sup>

As part of Trout Unlimited's "Brook Trout Initiative", the Squan-a-Tissit Chapter of Trout Unlimited assessed the Nissitissit River and its tributaries to identify areas where restoration or protection efforts would most help protect the native brook trout populations.

**Dragonflies.** The ringed boghaunter, designated as Massachusetts state-threatened, is found along the Nashua River in the vicinity of the Oxbow National Wildlife Refuge. Five species of state-listed dragonfly species—brook snaketail, forcipate emerald, Kennedy's emerald, spine-crowned clubtail, and umber

<sup>49</sup> See US Fish and Wildlife Service Environmental Conservation Online System at <a href="https://ecos.fws.gov/ecp0/profile/speciesProfile?sId=784">https://ecos.fws.gov/ecp0/profile/speciesProfile?sId=784</a>.

<sup>50</sup> Biodrawversity, LLC, "Freshwater Mussel Survey in the Nashua River in the Bypass Reach, Tailrace, and Impoundment of the East Pepperell Dam Pepperell, Massachusetts," (May 2013) page 1.

shadowdragon—occur in the Squannacook River corridor. The spine-crowned clubtail is found in the Nissitissit River corridor as well. Such a multiplicity of dragonflies and freshwater mussel species present in the Squannacook emphasize the high water quality of that river and its importance in providing habitat for a variety of other species, common and rare.<sup>51</sup>

Ophiuchus aspersus, the Brook Snaketail, is an indicator of high quality small/medium sized rivers/streams. I have collected this species in both the Nissitissit and Squannacook Rivers. This species is characteristic of clean, sandybottomed rivers and streams that flow through forests and they thrive in medium gradient rivers/streams with abundant riffles and sandy substrate.... The Bertozzi Wildlife Management Area has been well known among Odonotists in Massachusetts for its odonate diversity: there are records going back decades. It's hard to find a single location in MA where one can find as many species of odonates in one day during late spring/early summer when the adult odonates are at their peak abundance. I have personally collected 71 species of odonates either on the Squannacook River proper or in adjacent wetlands, and likewise 57 species on the Nissitissit.52

**Birds.** During the spring and fall bird migrations, the Nashua River is the second most commonly followed Atlantic flyway in Massachusetts, after the coast. This migratory bird mecca has over 230 bird species, half of them nesting.<sup>53</sup> In particular, the open field grassland habitat—found at the Bolton Flats Wildlife Management Area and in Devens at the Moore Airfield and Shepley Landfill—provides nesting sites for the MA state-listed Endangered upland sandpiper and the Threatened grasshopper sparrow.<sup>54</sup> Additionally, the Pine Hill area in Lancaster, mentioned above with regard to its exemplary



Grasshopper sparrow, a MA state-listed Threatened Species. Photo: Dominic Sherony.

Pitch Pine-Scrub Oak natural community, has documented vesper and grasshopper sparrow territories on it according to Chris Buelow, NHESP Restoration Ecologist.<sup>55</sup> See Audubon Society's "Nashua River Watershed Important Bird Area (IBA) Site for further discussion of this site."56 Continuing along

<sup>51</sup> Townsend Open Space and Recreation Plan, 2013, page 29.

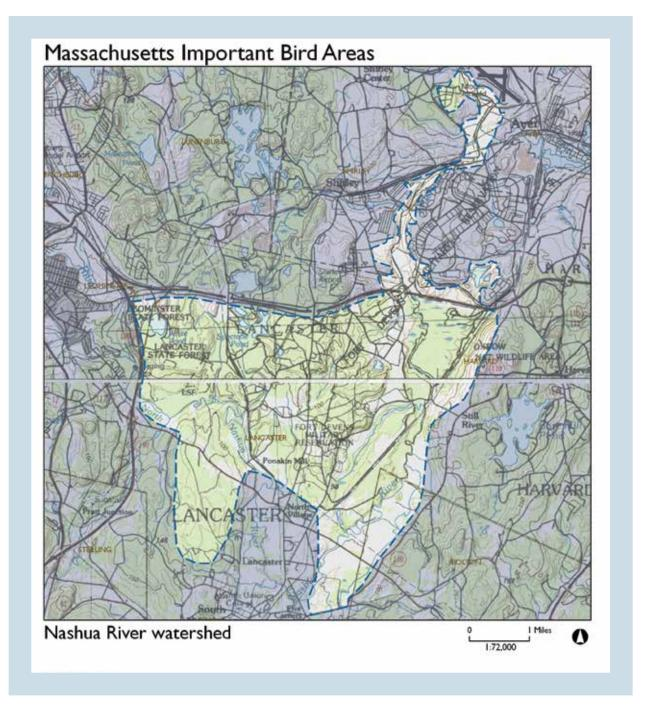
<sup>52</sup> Michael Veit, personal communication on Dec. 19, 2016.

<sup>53</sup> Harold Herrill, "Fall and Winter Birds of the Lancaster Area," The Bird Observer of Eastern Massachusetts (Vol. 5, No. 61977).

<sup>54</sup> NHESP, "An Action Plan for the Conservation of State-listed Obligate Grassland Birds in Massachusetts," 2013.

<sup>55</sup> Chris Buelow, email communication on June 19, 2014.

<sup>56</sup> Mass Audubon Society Important Bird Area (IBA) at www.massaudubon.org/our-conservation-work/wildlife-researchconservation/statewide-bird-monitoring/massachusetts-important-bird-areas-iba/important-bird-area-sites/nashua-river-watershed.



Map of MassAudubon's "Nashua River Watershed" Important Bird Area (IBA). IBAs provide essential habitat to one or more species of breeding, wintering, and/or migrating birds.

the Atlantic flyway into New Hampshire, migratory birds would follow the Nashua River north to the Merrimack River to or from their breeding areas. Some birds, like the common redpoll, stop in New Hampshire, as this is their northern breeding ground.57 This Nashua River Watershed IBA is composed of the Oxbow National Wildlife Refuge, Devens Reserve Forces Training Area (Devens RFTA), Bolton Flats Wildlife Management Area, the Nashua Greenway, Lancaster State Forest, and private lands along the Nashua River that are contiguous with the publicly owned areas. Much of this land was part of the former Fort Devens. A large portion of the former Fort Devens was transferred to the US Fish and Wildlife Service and is now the Oxbow National Wildlife Refuge. The area between the wildlife refuge, Devens RFTA, and Bolton Flats is known as the Intervale Region and is primarily privately owned, except for a small parcel of Lancaster conservation land. The public portion is composed of Lancaster conservation land called the Nashua Greenway and the Lancaster State Forest.

The diverse habitats are reflected in a rich avifauna. The habitats include a large grassland, extensive wetlands, forested uplands, and a riverine corridor. The forest communities are Appalachian oak-pine forest, hemlock-northern hardwood forest, red maple hardwood swamps, and pitch pine-scrub oak barrens. The wetland communities present are equally diverse and include New England floodplain forest, dwarf shrub bogs, a black spruce-tamarack bog, oxbow ponds, and sandy bottom kettlehole ponds. The grassland is particularly important as



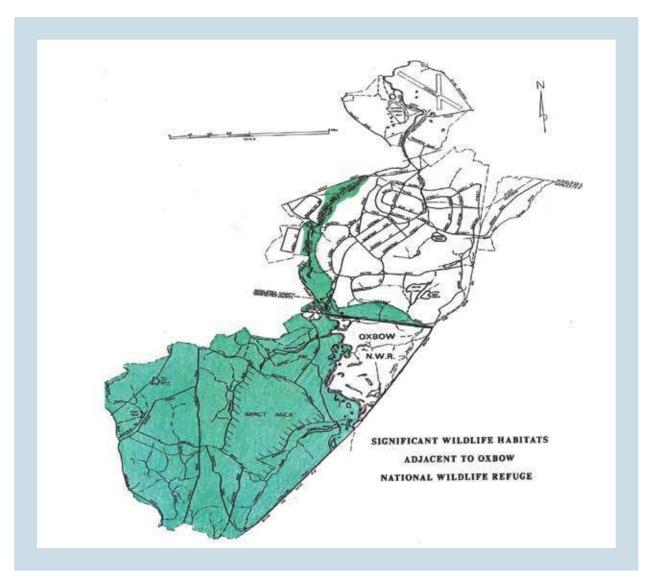
Upland Sandpiper, a MA state-listed Endangered Species. Photo: Dawn Scranton.

Over 230 bird species, half of them nesting, can be found in the migratory bird mecca of the Nashua River, which is the second most commonly followed Atlantic flyway in Massachusetts.

the site hosting the Commonwealth's third largest breeding population of grasshopper sparrows as well as supporting vesper sparrows, upland sandpipers, and bobolinks.

Cont'd 56 ... This IBA includes large areas of upland and wetland habitats including grassland, wetlands, forest, and the riparian corridor. Much of the land in the IBA is owned by the federal government. It provides important habitat for upland species including declining grassland birds and a wide diversity of migratory songbirds, as well as wetland dependent species like waterfowl, rails, and bitterns. Raptors of concern known to utilize the area include the bald eagle, peregrine falcon, northern harrier, and sharp-shinned hawk. The IBA has no specific regulatory significance or authority; the program identifies areas of particularly significant bird habitat to educate people about the importance of these areas and draw attention to the need to consider the avian resources in land management plans and decisions." (Personal communication with Heidi Ricci, Mass Audubon, Oct. 25, 2017)

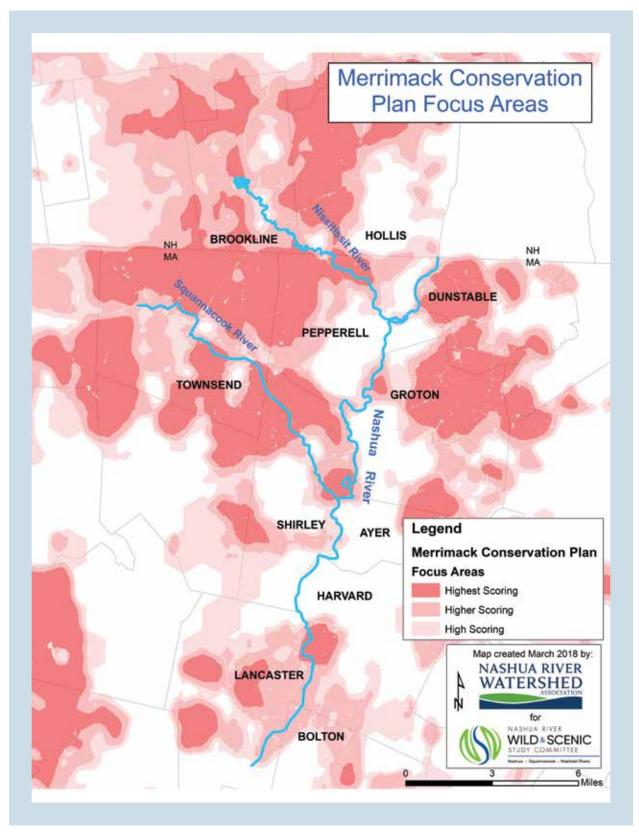
<sup>57</sup> Pamela D. Hunt et al., "The State of New Hampshire's Birds-A Conservation Guide," (New Hampshire Audubon, Concord, NH 2010).



Map of "Significant Wildlife Areas Adjacent to Oxbow National Wildlife Refuge," U.S. Fish and Wildlife Service "Survey and Evaluation of Wetlands and Wildlife Habitat, Fort Devens MA," 1992. All the green-colored areas to the north of Route 2 have been incorporated into the Oxbow National Wildlife Refuge; the South Post of Fort Devens which has not been surplused is still actively used and is strictly off limits.

- 11SEC. 2831. TRANSFER OF JURISDICTION AND LAND CONVEYANCE, FORT DEVENS MILITARY RESERVATION, MASSACHUSETTS. !!
- (a) TRANSFER OF LAND FOR WILDLIFE REFUGE .-- Subject to subsection (b), the Secretary of the Army shall transfer, without reimbursement, to the administrative jurisdiction of the Secretary of the Interior that portion of Fort Devens Military Reservation in the State of Massachusetts that is situated south of Massachusetts State Route 2, for inclusion in the Oxbow National Wildlife Refuge. The transfer shall be made as soon as possible after the date on which the property is determined to be excess to the needs of the Department of Defense.
- (b) LAND CONVEYANCE AUTHORIZED .-- The Secretary of the Army shall convey to the Town of Lancaster, Massachusetts (in this section referred to as the "Town"), all right, title, and interest of the United States in and to a parcel of real property consisting of approximately 100 acres of the parcel available for transfer under subsection (a) and located adjacent to Massachusetts State Highway 70.
- (c) LEGAL DESCRIPTION. -- (1) The exact acreage and legal description of the real property to be transferred under subsection (a) shall be determined by surveys that are mutually satisfactory to the Secretary of the Army and the Secretary of the Interior. The cost of such surveys shall be borne by the Socretary of the Interior.
- (2) The exact acreage and legal description of the real property to be conveyed under subsection (b) shall be determined by surveys that are mutually satisfactory to the Secretary of the Army, the Secretary of the Interior, and the Board of Selectman of the Town. The cost of such surveys shall be borne by the Town.
- (d) ADDITIONAL TERMS AND CONDITIONS .-- The Secretary of the Army may require such additional terms and conditions in connection with the transfer and conveyance under this section as the Secretary of the Army considers appropriate to protect the interests of the United States.

Excerpt from the 1996 US Defense Authorization Act pertaining to the "Transfer of Jurisdiction and Land Conveyance, Fort Devens Military reservation, Massachusetts" if the property is determined to be excess to the needs of the Department of Defense.



Merrimack Conservation Plan Focus Areas (highlighting 3 highest tiers). "Conservation Focus Areas are geographic areas where undeveloped land provides a combination of three core natural values: clean water, wildlife habitat, and good soils for growing food and forests." For more info see https://merrimackconservationpartnership.org/resources/conservation-plan.

# Some Key Findings on the Exemplary Status of Biodiversity Features

- The Oxbow National Wildlife Refuge, which has 1,667 acres and approximately eight miles of Nashua River frontage, is the crown jewel of permanently protected land in our area.
- The Nashua River corridor consists of significant portions of terrestrial habitat designated by the Massachusetts BioMap2 project as "core habitat," representing the highest priority for biodiversity conservation and protection. There are six "Priority Natural Communities" along the Nashua River, according to Massachusetts Natural Heritage and Endangered Species Program (NHESP).
- Three state-designated ACECs are in our area covering a total of approximately 76,000 acres: the Central Nashua River Valley, Squannassit, and Petapawag ACECs. Together these three contiguous ACECs comprise approximately 28% of total existing ACECs throughout the Commonwealth. ACECs are "areas where unique clusters of natural and human resource values exist and which are worthy of a high level of concern and protection."
- The 1975 Squannacook-Nissitissit Rivers Sanctuary Act was passed to protect the Outstanding Resource Waters of these two rivers and associated named tributaries from degradation by new discharges of pollution.
- The Squannacook River has served for decades as a Massachusetts state reference (or "baseline") river for least-altered flow patterns<sup>58</sup> and was used to develop the state's water withdrawal policy. A longterm monitoring station was established there in 1998, with sampling conducted every two months; available data show that water quality and aesthetics in the Squannacook River have been consistently among the cleanest in Central Massachusetts.
- "Many of the tributaries connected to the lower Nashua River (i.e., downstream from Wachusett Reservoir), together with the Nissitissit River, Squannacook River, and associated tributaries, represent the most substantial concentration of coldwater fisheries resources in the eastern third of Massachusetts. The location of these resources also makes this complex of coldwater streams the closest significant recreational stream trout fishery to the Boston metropolitan area."59
- The Nissitissit River is unique in eastern Massachusetts for having both a "Fly Fishing Only" and "Catch and Release" section. The recent removal of the Millie Turner Dam in Pepperell is expected to improve flows and benefit the river's wild brook trout population. Further, due to conservation efforts, nearly 50% of the entire length of the Nissitissit River has a 300-foot vegetated buffer strip.<sup>60</sup>

<sup>58</sup> US Geological Survey, "Characteristics and classification of least altered streamflows in Massachusetts," (Scientific Investigations Report 2007-5291, 2008).

<sup>59</sup> Adam Kautza, Coldwater Fisheries Project Leader at MassWildlife, personal communication on June 1, 2017.

<sup>60</sup> Note: Harvard has a Nashua River Watershed Greenspace Buffer District. See the Zoning Bylaw, 125-42. B(9). This is 300-foot-wide from the Nashua River in Harvard.

#### Some Key Findings on the Exemplary Status of Biodiversity Features, continued

- Twenty-five tributaries to the Nashua, Squannacook, and Nissitissit Rivers are Massachusetts coldwater fisheries resources (CFR), as are the Squannacook and Nissitissit Rivers.
- The **US Fish and Wildlife Service has stocked alewife and American shad** in an impounded pond on the Nissitissit River in New Hampshire and is pursuing a goal to reintroduce same species to the Nashua River in the next ten years.
- The Nashua River is the second most commonly followed Atlantic flyway in Massachusetts, after the coast<sup>61</sup> The Oxbow National Wildlife Refuge is listed as a priority for protection under the North American Waterfowl Management Plan and the Emergency Wetlands Resources Act of 1986.
- As a major aquifer recharge area, the Nashua River valley stores floodwaters and precipitation in its numerous wetlands and sandy glacial soils. Another benefit of our focus area's several aquifers is that many Massachusetts NHESP Priority and Estimated Habitats are found overlying them.
- Some two dozen state-listed Massachusetts NHESP threatened, endangered, or species of special concern exist in this region. Five species of state-listed dragonfly species occur in the Squannacook River corridor. The Nissitissit River is home to six species of freshwater mussel—one of the most highly endangered animal groups in North America—which require clean water. The river was ranked as a conservation priority stream because of such. The entire length of the Nissitissit in Massachusetts is identified as Natural Heritage Priority Habitat for five listed species. Such a multiplicity of dragonflies and freshwater mussel species present in the Squannacook and Nissitissit emphasizes the high water quality of those rivers.
- Our focus area is also the home of the largest known population of Massachusetts-listed and New Hampshire-listed Blanding's turtle: Massachusetts NHESP calls it "...a very significant population, possibly the largest in New England."62
- Nearly the entire Nashua River watershed has been included as the "Nashua River Greenway
  Forest Legacy Area" under the US Forest Service administered Forestry Legacy Program in
  partnership with Massachusetts Department of Conservation and Recreation's Bureau of Forestry.
  Two outstanding tracts protected by Forest Legacy in our study area are the Belmont Springs tract
  (255 acres in Pepperell) and the Pumpkin Brook Link tract (174 acres in Shirley).

<sup>61</sup> Dunstable Open Space and Recreation Plan 2010-2017.

<sup>62</sup> Mike Jones, personal communication on December 19, 2016.

### **BIOLOGICAL DIVERSITY ACTION PLAN**



Blanding's turtle (Emydoidea blandingii) has Threatened status in MA; Conservation status of "State Endangered" in NH. Photo: Arthur Wikimedia Commons.

### **A: BIOLOGICAL DIVERSITY**

GOAL A.1: Sustain and enhance existing biological diversity along and within the rivers and their tributaries.

**OBJECTIVE:** Ensure that the outstanding existing biological richness of the rivers' aquatic and bordering terrestrial communities will be sustained and enhanced into the future, that common species will remain common, and that populations of rare and threatened species are not extirpated.

- Engage the public Use a variety of media to help audiences from youth to senior citizens learn about the rich biological legacy along the region's rivers and streams; the relationships between human activities, wildlife, and plant habitat needs; and conservation actions and outcomes. Provide rich field experiences and programs to help residents and visitors to the region develop and increase their connections with the natural world of the rivers and their shores.
- Address nonpoint source pollution Work with communities and landowners to address issues of nonpoint source pollution, especially stormwater runoff and flows from disturbed areas, septic system discharges, and other sources of water quality impairment. Develop strategies to help mitigate effects of climate disturbance.
- Protect riparian zones Work with communities and landowners to protect riparian zones

from unnecessary clearing and land alteration.

- Conserve contiguous habitat Help communities identify conservation strategies that will provide contiguous habitat, corridors, and linkages among habitat types to address the needs of diverse plant and wildlife populations.
- Conserve critical habitat Work with local land trusts; local, state, and federal officials; and landowners to conserve critical habitats along the rivers and nearby uplands.
- Conserve targeted species Carry out targeted activities focused on species and communities of particular conservation interest, as detailed below.





Top: Public walk on Keyes Trail beside Nissitissit River in Brookline and Hollis, NH during outreach phase of our study, spring 2018. Photo: Jordan Bailey. Bottom: Public walk on the Squannacook River Rail Trail in Townsend, MA during outreach phase of study, fall 2017. Photo: Bill Rideout.

GOAL A.2: Protect Priority Natural Communities & rare species habitats.


OBJECTIVE: Protect habitats and corridors identified as high priority by Massachusetts Natural Heritage and Endangered Species Program (NHESP) and by New Hampshire Natural Heritage Bureau (NHB), and by doing so, sustain and enhance important biological communities and species.

- Inform the public Provide a variety of information through many media and programs to inform residents and visitors about unique/special communities and rare species, and their needs.
- Encourage best practices for habitat management Encourage habitat management, such as according to MassWildlife recommendations, for early successional/young forest.<sup>63</sup>
- Protect endangered species Help municipalities and land trusts permanently protect all occurrences of state-recognized NHESP Priority Natural Communities along the Nashua River, according to Massachusetts NHESP Program.
- **Protect land corridors** Focus on creating "south to north" land protection corridors—dispersal and migratory wildlife routes through which terrestrial and aquatic flora and fauna will be able to move and adapt, as climate disturbance increasingly impacts biological processes and drives species north.<sup>64</sup>
- Report rare species sightings Report rare species to Massachusetts NHESP and

<sup>63</sup> MassWildlife is encouraging landowners to create young forest on their land to benefit wildlife. MassWildlife Habitat Specialists can provide technical advice and guidance to qualified landowners. <a href="https://www.mass.gov/news/masswildlife-can-help-landowners-create-young-forests">https://www.mass.gov/news/masswildlife-can-help-landowners-create-young-forests</a>.

<sup>64</sup> Britta Timpane-Padgham et al., "A systematic review of ecological attributes that confer resilience to climate change in

- New Hampshire NHB to ensure the habitat of rare species is identified and protected.
- Follow a comprehensive approach to large woody material - Develop a comprehensive approach to large woody material (LWM) management in rivers and streams by working with stakeholders, including the Squan-a-Tissit Chapter of Trout Unlimited, local Conservation Commissions, recreational paddlers, the Massachusetts Division of Fisheries and Wildlife, and others. A comprehensive approach allows for safe paddling, but also recognizes that LWM provides important ecological benefits, and should be left in place whenever possible. 65 The goal should be the judicious pruning of downed trees in rivers to provide for both recreational use and aquatic ecological habitat.66
- Prepare for future land protection Ensure that if the South Post of Fort Devens is ever surplused that the land is permanently protected and/or becomes incorporated into the Oxbow National Wildlife Refuge (less the one hundred acres to Lancaster). Inform all current Boards of Selectman and Conservation Commissions in Lancaster and Harvard of this legislation.



"Trees, Paddlers, and Wildlife: Safeguarding Ecological and Recreational Values on the River" brochure jointly produced by Appalachian Mountain Club and MA Division of Ecological Restoration (former Riverways Program). See video at www.youtube.com/ watch?v=UTTewlOS304.

GOAL A.3: Protect state-listed Blanding's turtles (Threatened in Massachusetts and Endangered in New Hampshire).

**OBJECTIVE: Protect existing turtle** populations and help expand populations for the future.67

- Reduce turtle mortality in roads Determine road mortality "hot spots" and reduce such through public educational signage located at "turtle crossings." Report Massachusetts road mortality at Linking Landscapes: www.linkinglandscapes.info/turtle-roadkill-surveys.html See www.blandingsturtle.org/uploads/3/0/4/3/30433006/nebtwg\_recreation.pdf.
- Provide habitat Create turtle nesting habitat—a limiting factor—to encourage turtles to nest in areas that will not require them to cross roads. Work with MassWildlife and Massachusetts NHESP to evaluate prime habitat.
- Protect vernal pools Defend integrity of specific vernal pools, which are vital Blanding's turtle habitat, by prohibiting vernal pool (VP) modification. Protecting VPs by certifying them is key, but buffers around and connections between all wetlands and upland aestivating (dormancy) and nesting areas used by blanding turtles are critical. Encourage certification of potential vernal pools (PVPs) as appropriate.

environmental restoration," (PLOS, March 16, 2017), https://doi.org/10.1371/journal.pone.0173812.

<sup>65</sup> Large woody material (LWM) provides habitat, improves water quality, supports invertebrate life cycles, creates physical complexity and stabilizes banks and bed so there have been concerns about clearing such from the rivers. An excellent approach to LWM management can be found in "Recreation Enhancement of the Lamprey River: Final Report to the Lamprey River Wild and Scenic 2015 Small Grants Program," www.lampreyriver.org/UploadedFiles/Files/woody obstacles report.pdf.

<sup>66</sup> The "Trees, Paddlers, and Wildlife" guide produced by the Massachusetts Division of Ecological Restoration (DER) and the companion video "Trees, Paddlers and Wildlife" produced by the Appalachian Mountain Club and Massachusetts DER should be starting references for such efforts.

<sup>67</sup> Protecting Blanding's turtle habitat will protect a wide variety of other species in the process.

- Note: Certified Vernal Pools (CVP) are Outstanding Resource Waters. Submitting rare species reports to Massachusetts NHESP and New Hampshire NHB is key to protect habitat.
- Follow forestry best practices Given that maintaining forested land in forest use is vital to conserving viable populations of Blanding's turtles, follow "Massachusetts Forestry Conservation Management Practices for Blanding's turtles." 68
- Engage public in turtle protection Encourage continued public support and participation in the annual "Big Night" (first mass amphibian movement in early spring) activities as well as local turtle protection happenings.<sup>69</sup>
- Work to expand habitat Work with landowners, Conservation Commissions, land trusts, and others to expand protected forest land and other appropriate habitat for Blanding's turtles adjacent to areas with existing populations so that there will be areas for expanding populations to move into.
- Spread a message to leave turtles alone Educating everyone about the importance of leaving wildlife wild and not taking turtles home is important. Turtles live a long time, if they aren't run over, and it is best for them to remain in the wild. Consider starting or expanding head-starting school-based or other turtle-rearing project with proper authorization

• Raise awareness about turtles - Conduct public education and raise awareness through signage and educational information to residents, businesses, developers, and contractors. Publish newspaper articles and press releases during migration; provide information for websites, mailings, and local cable access. Partner with groups like Devens Eco-Efficiency Center to help raise awareness (e.g., support Earth Day turtle crossing sign-making project and/or other initiatives).



Turtles will often cross the same section of road from year to year to seek preferred habitat. Road mortality accounts for a large percentage of turtle population declines. Photo: NRWA Archives.

<sup>68</sup> See Massachusetts Forestry Conservation Management Practices for Blanding's Turtles at www.mass.gov/eea/docs/dfg/nhesp/regulatory-review/blandings-turtle-cmp.pdf.

<sup>69</sup> Amphibian Alert: Each spring in Pepperell, volunteers provide safe passage for salamanders on their nocturnal breeding migration at <a href="http://archive.boston.com/news/local/articles/2011/05/08/in\_pepperell\_volunteers\_make\_sure\_salamanders\_get\_safe\_passage/">http://archive.boston.com/news/local/articles/2011/05/08/in\_pepperell\_volunteers\_make\_sure\_salamanders\_get\_safe\_passage/</a>.

GOAL A.4: Protect and enhance coldwater fisheries resources.

OBJECTIVE: Maintain existing populations of coldwater fish through actions that help mitigate thermal effects of a warming climate; maintain riparian forests; ensure baseflows provided by cold, clean groundwater discharges; sustain diverse aquatic invertebrate populations; and prevent nonpoint source pollution, especially sedimentation into coldwater streams.

• Raise awareness about streams - Collaborate with anglers' organizations, aquatic biologists, naturalists, local school systems, and others to increase public awareness and appreciation of how headwater streams "work." Focus on baseflows and storm flows, the life of coldwater streams, the recreational value of coldwater fisheries, and the ways that individuals can both enjoy and contribute to sustaining these remarkable resources. Conduct outreach focused on engineers who develop stormwater systems for projects, municipal members of planning

- and conservation boards, and others whose decisions affect stormwater management and land use change.
- Protect brooks Protect small, cold, headwater brooks, which are necessary for reproduction, rearing of juveniles, thermal refuge during periods of high temperatures, and as year-round habitat for some CFR species.<sup>70</sup>
- Improve culverts and crossings Improve stream habitat by replacing and/or upgrading poorly designed culverts and other stream crossings.<sup>71</sup>
- Preserve canopies Preserve forest canopies over coldwater fisheries resources to ensure streams remain shaded. Pay special attention to, and provide comments on, any proposed utility or natural gas pipeline construction that cross CFRs as well as adjacent solar farms with an eye toward potential negative impacts resulting therefrom.
- Protect water flow Maintain, protect, and enhance water flow regimes that support the needs of native river flora and fauna, while accommodating demands for water supply, waste assimilation, commercial, and industrial and agricultural uses.
- Maintain riverbanks Conduct stream assessments to identify and repair man-made bank disturbance and/or erosion impacting natural structure and reducing riparian vegetative cover.

<sup>70 &</sup>quot;It is imperative to maintain appropriate flow regimes and water levels (e.g., [streams are] reliant on groundwater inputs during much of the year; groundwater withdrawal or limited infiltration hampers this, impervious surfaces and drainage systems create higher than normal flows during rain events), access (e.g., dams, perched culverts, etc. cut off many kilometers of important habitat), and maintain suitable water temperatures (e.g., riparian vegetation provides shade among other important benefits to small brooks, runoff into streams from dark impervious surfaces is very warm): while accommodating demands for water supply, waste assimilation, commercial, industrial and agricultural uses. Small, coldwater brooks also buffer the temperature of the larger streams and rivers they flow into as well as some distance downstream from their confluence. The larger streams and rivers in the Nashua-Nissitissit-Squannacook complex could likely serve as overwintering habitat for trout and other coldwater species in their deeper pools." (Adam Kautza, Coldwater Fisheries Project Leader at MassWildlife, personal communication on June 1, 2017).

<sup>71</sup> See "Restore or Maintain Watershed Connectivity to Provide Areas for Fish and Wildlife Passage and the Ability to Compensate for Increased Storm Events," pages 5-32 in New Hampshire State Wildlife Action Plan. New or replacement bridges and culverts should ideally have openings which pass the bankfull width without constriction. Bridges and culverts should be designed to cross the river without creating channel approaches at an angle to structures. Such sharp angles can lead to undermining of fill materials and structural components. The historic channel migration pattern of the river should be considered when installing new or replacement crossing structures, and when constructing new roads, driveways, and buildings. Planned build-out for watershed communities and resultant channel enlargement (from increased percent imperviousness) should be considered when designing new or replacement bridges and crossing structures.

- Study geology Conduct Geographical Information Systems (GIS) analysis of area's geology to help determine which headwaters might be prioritized for protection (given geological influences), in collaboration with state fisheries officials.
- Address Data Gaps Support the New Hampshire Wildlife Action Plan (2015) and the New Hampshire Fish and Game Department's Coldwater Fishery Program, Inland Fisheries Operational Plan (2017) to address data gaps in brook trout population and status.



Nissitissit River. Photo: Jane Metzger.

GOAL A.5: : Protect and enhance anadromous fisheries.

OBJECTIVE: Ensure ongoing and sustained populations of anadromous fishes by restoring and maintaining fish passage, spawning areas, and nursery habitat throughout the river system.

- Provide fish ladders Ensure adequate fish ladders are installed at hydropower facilities, and existing ladders are maintained for both up and downstream effective and efficient passage of river herring, American shad,<sup>72</sup> and American eel.<sup>73</sup>
- Provide stream crossings Work with local and state highway officials to ensure that poorly designed culverts and other stream crossings are adequate for passage of migratory fishes year-round. Evaluate road and railroad crossings and prioritize poorly designed culverts for replacements using Best Management Practices (BMP) for Fish Passage as summarized described in the "Massachusetts Stream Crossing Handbook."
- Reintroduce anadromous species Encourage state and federal agencies such as US Fish and Wildlife Service to reintroduce alewife and American shad to the Nashua River in the next few years, similar to the program ongoing since 2014 to reintroduce alewife in Lake Potanipo at the headwaters of the Nissitissit River in New Hampshire. (See link: www.wildlife.state.nh.us/fishing/anadromous-why-restore.html.)

<sup>72 &</sup>quot;American shad are in severe decline. In Massachusetts, shad have been extirpated or reduced to unsustainable populations in all rivers where they occurred, due to structures blocking spawning migrations, pollution of spawning grounds, changes in land and water use that reduce habitat, nonpoint source pollution, increased water withdrawals from spawning rivers, and overfishing. Climate change, predation, and bycatch in other fisheries also have led to population declines." (from Massachusetts Bays Program Official Website).

<sup>73</sup> US Fish and Wildlife Service, Comprehensive Conservation Plan for Oxbow National Wildlife Refuge, (January 2005) page 33.

<sup>74</sup> Department of Fish and Game, "Massachusetts Stream Crossing Handbook" (2<sup>nd</sup> edition, June 2012), www.mass.gov/eea/docs/dfg/der/pdf/stream-crossings-handbook.pdf.

<sup>75 &</sup>quot;Alewife stocking has occurred for several years as part of a restoration project where the U.S. Fish & Wildlife Service and New Hampshire Fish & Game work to re-establish this native fish to our area's waters. Downstream dam removal, and improved fishways at existing dams, will make it possible for the offspring of these stocked fish to return in future years to Lake Potanipo. These stocked adults will spawn in Lake Potanipo, and leave in a few weeks. Their young will grow in the lake all summer, and leave for the ocean during a fall high water event. It will then take 3-5 years for them to mature and return to reproduce themselves." (Michael Bailey, USFWS, 2017, personal communication).



Since 2014 the American alewife has been restored to the Nissitissit River headwaters by US Fish and Wildlife Service by annual releases into Lake Potanipo. Photo: Jordan Bailey.

GOAL A.6: Sustain and improve populations of freshwater mussels.

OBJECTIVE: Protect existing populations of freshwater mussels. and work toward restoration of extirpated populations, per Massachusetts NHESP recommendations.

- Improve habitat for endangered mussels -Improve habitat condition for the recovery of extirpated and declining mussel populations. Freshwater mussels in Massachusetts and in New Hampshire are of special conservation interest as one of the most highly endangered animal groups in North America and are well represented at good sites such as in Nissitissit River, which need to be protected.
- Avoid threat from sediment Protect freshwater mussels from construction projects, which have the potential for sediment release that could suffocate the mussels by insuring erosion control BMPs are in place for all work sites.<sup>76</sup>
- Improve stream connectivity Work to improve stream connectivity throughout the watershed to allow passage of host fish species

- on which mussel populations depend. Ensure that construction involving road and railroad crossings includes installation of adequate culverts to allow year-round fish passage. Survey small dams to ensure that they do not impair the upstream passage of a wide array of potential host fish species (not just anadromous fishes).
- Preserve habitat As with coldwater fisheries, work with communities, landowners, Conservation Commissions, fisheries managers, and state regulators to minimize non-point source pollution, including sedimentation and temperature changes. Maintain as much forested cover as possible in riparian and upland contributing areas to minimize thermal impacts. Manage stormwater to minimize surface flows of warmwater, to maintain year-round baseflows of cool groundwater, and to minimize changes in forested cover.
- Monitor for invasive mollusks Monitor streams to ensure that invasive mollusks do not become established, potentially competing with native species for food and altering the benthic substrate needed by mussels. In the event of invasive mollusks being documented, establish a targeted removal program promptly to attempt to prevent adverse effects on native species.



Removal of the Millie Turner Dam in Pepperell, MA by the Mass-Wildlife, MA Division of Ecological Restoration, and several other partners has helped the river return to a healthier and more natural state. In this photo, ecologists relocate stranded mussels after the dam has been taken out and the former impoundment drained.

<sup>76</sup> While not all of the BMPs will be appropriate for or accepted by every municipality, they are meant to be a guideline of some of the technologies currently available. Also, see "New Hampshire Best Management Practices for Erosion Control on Timber Harvesting Operations" at https://extension.unh.edu/resources/representation/Resource000247 Rep266.pdf.

# **Disturbances Over the Law Relative to the** Killing of Salmon and Other Fishes, 1784

n 1781 the Great and General Court passed an act prohibiting "The Killing or destroying any salmon, shad or alewives in the Merrimack River or any waters falling thereinto in this state, except on Tuesdays, Wednesdays and Thursdays, under a penalty of 2 lbs [pounds]"; and further-"That no person shall erect or build annually within the months of May, June, September and October, any dams or other obstructions across said steams, nor continue said mill-dams or other obstructions under a penalty of 20 pounds."

This act, according to tradition, because of its provisions for keeping the dams open during certain months of the year, was the cause of no little commotion in Raby [Brookline], where the project of damming the Nissitissit River at or below its outlet from the pond [Lake Potanipo] was already being seriously considered. It divided the people into two factions. It was a question of "To dam or not to dam." One faction was opposed to the act, claiming that to build a dam across the river with the obligation of keeping it open during four months of the year, two of which, at least, were spring months when mill business was most active, was prohibitive to that extent that it reduced to a minimum the chances of making even a living profit in the mill business and therefore cut out all inducements for capital to invest in building mill-dams. The men who argued as above were, of course, the town's capitalists; many of them passing rich with a mortgaged farm and an income of five pounds a year. Thus it happened that they opposed the damming of the river and instead d---d the General Court for passing the law.

The other faction favored the act because, as they claimed, if the dams were not kept open during the spring months, the pond itself, as well as all the streams which flowed into it, would no longer furnish the inhabitants with their annual spring supply of brain food in the form of lamprey eels and alewives; a species of nutrition of which they openly hinted the brains of their opponents were sadly in need. This latter faction, therefore, was in favor of damming the river and obeying the law.

A few years later and while the foregoing act was still operative, a dam was built across the river at its outlet from the pond; and for many years after the seafish continued to make their annual migrations up and down the Nissitissit and its tributary streams. Indeed, that ancient "chestnut" of alewives crowding into brooks so thickly as to enable one to cross upon their backs from shore to shore, continued to be told of Douglass Brook in the village well into the nineteenth century.

Edward Parker, History of Brookline, New Hampshire (1914), pages 100-101.

GOAL A.7: Minimize the effect of non-native invasive species.

OBJECTIVE: Control or diminish the prevalence of aquatic and terrestrial and/or riparian invasive plants and animals.

- Monitor invasive species Monitor the presence of species that have the ability to thrive and spread aggressively outside their native range, both aquatic and land-based. Learn about methods for control and eradication. Communicate with and educate the public for prevention and control.
- Follow stewardship practices Follow the recommendations in the Aquatic Invasive Plant Management Plan for the Nashua River,77 notably water chestnut (Trapa natans) infestation in the Groton and Pepperell sections of the Nashua River, which has the potential to spread downstream. Continue with hand-pulling events from canoe and kayaks to control the spread of water chestnuts.
- Raise awareness about invasives Post signs warning of non-native invasive aquatics at launch sites, reminding boaters to check their boats for hitchhiking plants. Provide educational materials for lake and pond associations on invasive terrestrial and aquatic flora and fauna, including the proper cleaning boats and

- of motors to prevent transport and spread of invasives. Present programs and prepare articles for local media to educate the broader public about aquatic invasives, how to identify them, and things individuals can do to prevent the establishment and spread of invasives.
- Monitor invasive aquatic weeds Where feasible as time and funding permit, conduct baseline mapping of aquatic invasive weeds along the rivers (other than in those sections already done in the Oxbow NWR); additionally, those areas previously mapped should be periodically revisited to determine if any invasive plant growth has occurred.
- Follow through on local plan Ensure the completion of the Invasive Species Monitoring and Control Plan by Pepperell Hydro for the Pepperell Pond Impoundment.<sup>78</sup>
- Incorporate controls in municipal processes - Work with municipalities to incorporate invasive species control as part of the approval and permitting process for land development. Invasive species identification and management during permitting, construction, and operations can help reduce the spread of invasives and support greater biodiversity along the river corridors.<sup>79</sup>
- Evaluate control methods Attempt to control non-native, exotic invasives—such as purple loosestrife, for example—by releasing host-specific beetles: insects that feed only on this invasive plant and pose no threat to the wetland ecosystem. Evaluate results of such past efforts, and if established that this is effective, expand beetle release program.80

<sup>77</sup> Nashua River Watershed Association for the Nashua River Regional Aquatic Invasives Alliance, "Aquatic Invasive Plant Management Plan for the Nashua River," (2017).

<sup>78</sup> Per Pepperell Hydro's FERC license (P 12721-006), an Invasive Species Monitoring and Control Plan (ISMCP) is to be implemented by the Licensee. The objectives of the ISMCP will be: (1) to document the species composition of invasive plants from the upstream end of the Pepperell impoundment downstream to the tailrace (i.e., the project area); (2) to implement an early detection/rapid response program to identify and control new invasive species infestations within the Pepperell project area; (3) to conduct surveys and associated reporting of the project area's infestation status on a five-year cycle; and (4) to identify potential means (regional programs) to maintain or reduce the existing infestations.

<sup>79</sup> See an example Devens: 974 CMR 3.04(8)(n)(g).

<sup>80 &</sup>quot;Invasive or Overabundant Species: Common reed has invaded a portion of wetlands of Oxbow NWR. Planning to determine its rate of spread and the most effective means of control has been initiated. Purple loosestrife is another extremely invasive plant

- Encourage native plantings Encourage native landscaping, at home and at businesses, to support wildlife ecology and to reduce escapes of potential new invasive species into the wild.
- Enlist volunteers Sponsor hand-pulls of invasive species such as purple loosestrife, especially in areas where the populations of the plant are small. Annual pulling has been shown to be effective in controlling this species when started early after initial appearance of the plants.
- Consider smothering methods Control of some riparian and wetland invasives such as Japanese bamboo (aka knotweed), purple loosestrife, and non-native common phragmites by smothering with black plastic or burlap has been found to be effective over the long term if the treatment is carried out consistently over time. Once established, Japanese knotweed becomes a major problem, and floodplains are highly susceptible; thus, attack it before it becomes well established anywhere along the river corridors. Initiate experimental efforts to document effectiveness of this approach in the Nashua River basin and, if promising, promote such controls by watershed groups and river users.
- Organize clean-up efforts Support biodiversity in riparian habitat by organizing river clean-up days with local volunteers to hand pull target common terrestrial non-native invasive species such as Japanese knotweed, Japanese barberry, Asian bittersweet, and glossy buckthorn. Consider the use of herbicides, if necessary, to control the spread of terrestrial invasives. Herbicides are only to be used where safe and appropriate, after obtaining the required approvals from state and local boards and committees.



Volunteers pull out aquatic invasive water chestnut (Trapa natans) plants by hand for disposal. This "hand-pull" method of eradication works best in small alcoves and other confined zones but cannot make any significant mark where the infestation has spread to dozens if not hundreds of acres as it has upstream of the Pepperell Dam. Photo: Martha Morgan.

#### **B: WATER QUALITY AND QUANTITY**

GOAL B.1: Maintain and improve our rivers' water quality so that it supports the needs of native wildlife, aquatic resources, and water supplies.

OBJECTIVE: Collect data, make plans, and take actions that support improved water quality.

Study water quality - Ensure NRWA's volunteer, citizen-based water monitoring program

species which threatens portions of the wetland habitats of the refuge. No formal surveys to determine the rate of spread have been conducted. The refuge has released Galerucel beetles and Hylobius transversovittatus weevils as biological control agents. The Galerucella beetles are leaf-eating beetles which feed on the leaves and the new shoot growth of purple loosestrife, weakening the plant until it eventually is removed or reduced. Hylobius tansversovittatus is a root-boring weevil that deposits its eggs in the lower stem of purple loosestrife plants. The hatched larvae feed on the root tissue, destroying the plant's nutrient source for leaf development, which in turn leads to the destruction of the mature plant. Additional plant species that are considered to be invasive, and that require monitoring on the refuge include: spotted knapweed, glossy buckthorn, Asian bittersweet, and autumn olive." From "Oxbow National Wildlife Refuge Comprehensive Conservation Plan," (2013).

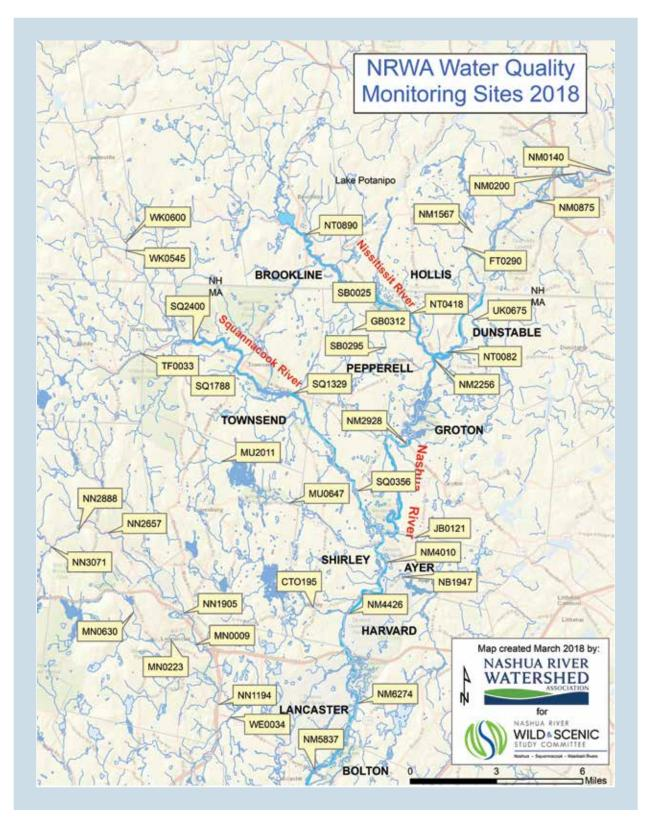
- continues and captures data from geographically representative sites. Collect streamflow and water quality data as needed to support the protection of these resources.
- Address impaired waters Consider developing an approved plan for impaired sections of rivers in the designated reaches. Apply for federal Section 319 Clean Water Act grants to improve water quality.
- Conserve land Conserve undeveloped and sensitive land within the area to limit impervious cover and mitigate the effects of urbanization.81 Corridor protection strategies that prevent or limit placement of infrastructure within the corridor will protect structures from future erosion and flood losses.82
- Increase green canopy Increase street tree and urban/suburban forest canopy cover within developed areas of the watersheds to aid in stormwater quantity and quality management, while decreasing runoff temperatures. Also, promote the use of other green infrastructure techniques, such as vegetated roofs and walls in the built environment, to better manage runoff in the watersheds.
- Protect drainage Protect and restore natural drainage patterns where feasible through stream daylighting and tributary restoration projects (for example, consider appropriate sections of

- Varnum Brook in Pepperell). Improve water quality by using low-impact development techniques to pre-treat runoff prior to discharging to any tributaries.
- **Practice bioretention** Publicize the benefits of bioretention83 areas and promote the use of these and other green infrastructure and/or low-impact development (LID) techniques for managing runoff from nearby farms and developed areas. Consider identifying a candidate site in the proposed designated area for installing a bioretention area to demonstrate its benefits and functions.
- Review NPDES Review National Pollutant Discharge Elimination System<sup>84</sup> (NPDES) permits for municipal, industrial and private entities to ensure water quality standards can be maintained or achieved.
- CSO notification Ensure stakeholders in designated downstream reaches from municipalities with Combined Sewer Overflows (CSOs) are notified of CSO incidents in a timely manner.
- Participate in collaborations Participate in networking collaborations with upstream and downstream communities, as appropriate, to improve water quality, including regional stormwater collaboratives and wastewater utilities.
- Promote the Rivers Sanctuary Act Review whether the 1975 Squannacook-Nissitissit

<sup>81</sup> Several key management challenges affect the ecological integrity of the river corridor. These include increasing development, invasive species, habitat fragmentation, water withdrawals, and stormwater, sediment, and nutrient runoff into the river. "The CFRs in this region suffer from the effects of excessive development and its associated issues (e.g., loss of riparian forest, dams/ impoundments, perched culverts and other road crossings, impervious surfaces, water withdrawal, etc.)." Adam Kautza, Coldwater Fisheries Project Leader at MassWildlife, personal communication on June 26, 2016.

<sup>82</sup> According to Vermont Department of Environmental Conservation: One of the primary objectives of river corridor planning is to identify the key flood and sediment attenuation areas, where human land uses may be in constant conflict with the channel evolution of particularly dynamic and sensitive stream reaches. Key attenuation reaches are prime candidates for the acquisition of river corridor conservation easements because they are critical to the capture and storage of water, sediment, nutrients, and organic material. Functioning attenuation reaches serve to reduce excess erosion, reduce the fine sediment and nutrient loading that otherwise impairs water quality, and retain the coarser sediment and organic material important as cover habitats to aquatic organisms. http://dec.vermont.gov/sites/dec/files/wsm/rivers/docs/rv RiverCorridorEasementGuide.pdf.

<sup>83</sup> Bioretention is the process in which contaminants and sedimentation are removed from stormwater runoff. Stormwater is collected into the treatment area, which consists of a grass buffer strip, sand bed, ponding area, organic layer or mulch layer, planting soil, and plants. Bioretention cells are depressed areas, generally about six inches, with specific soils and plants to help naturally attenuate and filter stormwater runoff used as infiltration filter. Plants used in the cells should tolerate wet and dry conditions 84 NPDES is a permit program that controls water pollution by regulating point sources that discharge pollutants into waters of the United States as authorized by the federal Clean Water Act.



Nashua River Watershed Association Water Quality Monitoring Sites for 2018 sampling season. For more info see http://nashuariverwatershed.org/what-we-do/protect-water-and-land/river-water-quality-overview/wqm.html.

## **Discharges at Wastewater Facilities**

Name of Wastewater Facility	Point of Discharge	Permitted Volume (mgd) <sup>1</sup> Average per month
Facilities Within Proposed Designated Reaches		
Ayer	Nashua	1.79
Groton School	Nashua	0.07
Devens	Groundwater <sup>2</sup>	4.69
Pepperell	Nashua	1.13
Hollingsworth & Vose	Squannacook	2.4
Facilities Upriver from Proposed Designated Reaches		
East Fitchburg	North Nashua	12.4
Leominster	North Nashua	9.3
Clinton (MWRA) <sup>3</sup>	South Nashua	3.01

- 1. Million gallons per day
- 2. Devens facility discharges to surface filter beds that drain into groundwater
- 3. MWRA: Massachusetts Water Resource Authority operates the Clinton facility

Rivers Sanctuary Act, which was intended to protect the state-designated Massachusetts Outstanding Resource Waters of these two rivers (and associated named tributaries in Shirley, Pepperell, Ashby and Townsend) from degradation by new discharges of pollution, is still being honored today. Work with towns to ensure compliance with the Act.

- Review stormwater permits Review NPDES Permit renewals and work with towns and regional stormwater collaboratives to help meet NPDES permit requirements.85
- Promote best practices for wastewater treatment - Consider advocating for Best Management Practices at wastewater treatment facilities to remove endocrine disrupting chemicals, pharmaceutical contaminants, and harmful household products as yet untreated in the waste stream. The community is en-
- couraged to properly dispose of medications at "drop boxes" available at most police stations. Prescription medications, vitamins, and similar products should not be disposed of in toilets or sinks. Wastewater treatment plants and septic systems are not designed to remove these products from waste streams, so they can contaminate water resources.
- Practice continuous improvement for wastewater treatment - Keep current on the performance of existing wastewater treatment facilities to assure the continued protection of water quality. As funding becomes available or is sought, promote upgrades to the maximum extent practicable of our water pollution control facilities whose effluent makes up a majority of the river's baseflow at certain low-flow times of the year.
- Monitor for contaminant discharges Con-

<sup>85</sup> The Municipal Separate Stormwater Sewer Systems (MS4) permit, which will regulate stormwater in more than 250 municipalities in Massachusetts, was scheduled to take effect on July 1, 2017, with the first action item for municipalities to comply due in September. The stay delays permit implementation until July 1, 2018 and it postpones the due date for communities to file their Notice of Intent as well. Under the MS4 permit, municipalities must develop, implement and enforce a stormwater management program that controls pollutants to the maximum extent practicable, protects water quality, and satisfies appropriate requirements of the federal Clean Water Act. The MS4 permit requires implementation of six minimum control measures. Updated permit requirements include the need to address identified water quality problems, including stormwater discharges to water bodies with approved total maximum daily loads for bacteria, phosphorus and nitrogen.

duct additional Illicit Discharge Detection and Elimination (IDDE) monitoring in most impacted segments of the Nashua River basin to identify potential sources of pathogens and other contaminants. Note: While the towns in this Wild and Scenic River stewardship area themselves do not have any CSOs, upstream communities on the North Nashua River do have such, which impact our mainstem Nashua River towns. This is one of the Municipal Separate Stormwater Sewer Systems (MS4) elements that each municipality will be responsible to comply with under the new NPDES permit.



Two NRWA water quality monitors at the site they monitor once a month during the April to October testing season.

Photo: Martha Morgan.

OBJECTIVE: Pursue opportunities for preventing or reducing the impact of non-point source pollution from various land use activities using Best Management Practices.<sup>86</sup>

 Plan for erosion and sediment control - Work with municipalities to ensure erosion and sediment control plans are being prepared, implemented, monitored, enforced, and removed

- appropriately as part of all development projects within the watersheds.
- Plan for pollutant spills Ensure towns
   (public works, fire, or police departments)
   have emergency plans for accidental pollutant spills and have equipment for such emergencies on hand.

#### Follow best practices for road salt and sand

- Work with local municipal Departments of Public Works (DPW), highway departments, and the Massachusetts and New Hampshire Departments of Transportation to promote Best Management Practices that minimize road salt and sand runoff to wetlands, streams, and rivers. Research alternatives to road salt, as towns are willing.

#### Encourage best practices for property owners

- Reduce pollution from landscaping chemicals and reduce water consumption. Provide advice to citizens on proper use of lawn chemicals to prevent over-treatment. Encourage riparian landowners through an education campaign to reduce runoff on their property, minimize impervious surfaces and minimize pesticide and fertilizer use. Many property owners have lawns right up to the edge of the rivers or wetlands. Encouraging adequately wide vegetated riparian buffers is key.<sup>87</sup>
- Review potentially damaging land uses Review any potentially polluting land uses
  within one-quarter mile of rivers and their
  tributaries. Agricultural uses where plowed
  fields with no vegetated riparian buffers are left
  bare throughout the winter and spring can be
  especially damaging.
- Control improper dumping Reinforce or create pet waste bylaws/ordinances— pooper-scooper laws—and restrictions on illegal dumping and eroded areas, such as at Groton

<sup>86</sup> While not all of the BMPs will be appropriate for or accepted by every municipality, they are meant to be a guideline of some of the technologies available today.

<sup>87</sup> See "Living in Harmony with Streams: A Citizen's Handbook to How Streams Work" (Friends of the Winooski River, 2012) at https://winooskiriver.org/images/userfiles/files/Stream%20Guide%201-25-2012%20FINAL.pdf.

Place "dog park" along the Nashua River.88 www.nashobavalleyvoice.com/groton\_news/ ci\_18007525?source=rss.

- Create green landscapes Encourage the creation of green infrastructure networks systems of connected natural, constructed or restored landscape features—that help preserve ecosystem services.89
- Share stormwater resources Encourage towns to join regional stormwater collaboratives to share the resources necessary to meet stormwater management goals.
- Consider water in land use planning Ensure that land use planning includes adequate water supply resources, stormwater drainage systems, and wastewater treatment systems (both onsite and centralized wastewater treatment systems) as well as permanent and temporary soil stabilization techniques and groundcover for all disturbed areas.
- Identify threats from septic systems Partner with towns to identify the degree of threat from potential faulty and/or illicitly discharging septic systems, which may result in bacterial and nutrient contamination of nearby streams and groundwater.



"Begin No Salt Area" road signs instruct state and local road crews to not apply salt in areas where road run-off would likely drain into nearby freshwater streams resulting in degraded water quality.

# OBJECTIVE: Preserve and protect important high- and medium-yield aquifers.

- Promote aquifer protection Promote extended aquifer protection through land use regulations and acquisition. As a major aquifer recharge area, the Nashua, Squannacook, and Nissitissit River valleys store floodwaters and precipitation in their numerous wetlands and sandy glacial soils.
- Conserve water Actively promote water conservation. Encourage communities to consider mandatory conservation measures to augment volunteer efforts during droughts. Develop homeowner incentives to conserve water.
- Encourage rainwater reuse Actively promote rainwater harvesting and reuse. Encourage communities to consider requirements for

<sup>88 &</sup>quot;Animal sources of pathogens are both urban and rural in nature: pet droppings on municipal streets delivered by stormwater runoff, livestock wandering into waterways, and wildlife such as beaver and moose. Some communities are installing pet waste gathering stations in public parks. While contamination by native wildlife is impossible to control, contamination by livestock is not. A single cow produces approximately 5.4 billion fecal coliforms a day, and two cows allowed unrestricted access to a stream for 24 hours can contaminate as much water as the city of Keene, N.H., uses in one day. Currently, the state of New Hampshire do not require farmers to keep livestock from entering streams, although a number of federal programs provide grants for fencing and alternative water sources." http://crjc.org/pdffiles/Connecticut River Rec Management Plan-Web.pdf.

<sup>89</sup> See: www.devensec.com/development/Green Infrastructure Guidelines Final 8-12-14.pdf for an example education and awareness tool.

capture and storage of rainfall for non-potable water uses on development projects to help better manage stormwater runoff and reduce the use of potable water. Encourage all landowners in methods of returning water to the ground instead of running off the property, including the use of rain barrels and rain garden installation. (See Massachusetts Drought Management Plan<sup>90</sup> and New Hampshire 2016 Drought Management Plan.<sup>91</sup>)

- Follow best practices for water withdrawal
- Encourage towns with registered<sup>92</sup> (not permitted) water withdrawals to also follow best practices and conservation measures: e.g., 65 residential gallons per capita day (RGPCD), 10% unaccounted for water,<sup>93</sup> and Best Management Practices, such as leak detection, pricing, public education, etc.
- Adhere to regulations for water withdrawal Ensure Massachusetts's Water Management Act
  regulations (310 CMR 36.00) are followed in
  the evaluation of new water withdrawals, and
  for requests for increased water withdrawals.<sup>94</sup>
- Preserve hydrology Work with Planning Boards, Town Engineers, Conservation Com-

- missions and developers, and landowners to consider maintaining or restoring predevelopment hydrology in order to protect groundwater recharge capability. Appropriate techniques include limiting impervious surfaces, rainwater harvesting, the use of swales and other LID measures, and Best Management Practices that assist infiltration. Runoff from pre-development cannot increase post-development, which is why each town needs staff that is capable of interpreting stormwater calculations.
- Protect floodplains and wetlands Maintain the ability of floodplains and wetlands to efficiently absorb water and protect the river from runoff related pollution. Assess floodplain and wetland mapping for the corridors and determine ways to improve it, coordinating with state and federal agencies. Consider conducting fluvial geomorphic assessments<sup>95</sup> of the three rivers beginning with locations that have historical flooding and bank erosion issues. Work with town boards to inform them of the importance of floodplains<sup>96</sup> for floodwater storage and to encourage protection of floodplains and wetlands when considering development proposals.

<sup>90</sup> Massachusetts Drought Management Plan, http://www.mass.gov/eea/docs/eea/wrc/droughtplan.pdf.

<sup>91</sup> See www.des.nh.gov/organization/divisions/water/dam/drought/documents/drought-management-plan-for-web.pdf and New Hampshire Drought Program link www.des.nh.gov/organization/divisions/water/dam/drought/categories/overview.htm.

<sup>92</sup> Registration Volume is the volume of water registered with the Massachusetts Department of Environmental Protection. Since 1988, persons planning to withdraw water from ground or surface sources for purposes in excess of an annual average of 100,000 gallons per day or 9 million gallons in any three-month period must apply for a Water Management Act Permit. Withdrawers with a Water Management Registration do not need a permit if they do not increase withdrawals over their registered volumes or add any new withdrawal points to their system.

<sup>93</sup> Unaccounted-for water (UFW) represents the difference between "net production" (the volume of water delivered into a network) and "consumption" (the volume of water that can be accounted for by legitimate consumption, whether metered or not).

<sup>94 &</sup>quot;...[P]roduction (water supply) wells can cause streamflow depletion by intercepting groundwater that would have discharged to nearby rivers, or inducing direct infiltration of river water to the well, causing low-flow issues." Jeffrey Barbaro, USGS, personal communication on October 5, 2017.

<sup>95</sup> Fluvial geomorphic assessments are studies of the physical condition of river systems. The assessments evaluate how, to what extent, and why river channels have become unstable. Causes ranging from major flood events to human activity are assessed. Data show that given the time and space, rivers eventually "evolve" to a channel form that is in equilibrium, or at balance, with the water and sediment inputs of their watersheds.

<sup>96</sup> It is important to recognize that rivers and floodplains need to operate as a connected system. Flooding is necessary to maintain the floodplain biological community and to relieve the erosive force of flood discharges by reducing the velocity of the water. Flooding and bankfull flows—the water level stage that just begins to spill out of the channel into the floodplain -- are also essential for maintaining the instream physical structure. These events scour out pools, clean coarser substrates (gravel, cobbles, and boulders) of fine sediment, and redistribute or introduce woody material. (NWCC Technical Note 99–1, Stream Visual Assessment Protocol, 1998 www.nrcs.usda.gov/Internet/FSE\_DOCUMENTS/stelprdb1044776.pdf.

 Assess watershed geomorphology - Consider conducting watershed geomorphic assessments that would enable knowledgeable decisions to guide the management of stable river corridors. Assessments will be useful in guiding land use, development, and infrastructure planning and design as well as flood hazard prevention. They can play an important role in the protection or restoration of the economic, aesthetic, and ecological values of river corridors. Through understanding of the relationships between watershed processes and human investments, we are able to make wise decisions about river corridor management.97



The flood of 2010 on the Nashua River inundated Route 119 in Pepperell, MA. Photo: Wynne Treanor-Kvenvold.

# OBJECTIVE: Educate public about the river ecology and ways to keep rivers healthy.

- Engage town and state agencies Work with town DPW road crews and appropriate state Department of Transportation agencies who could help alert the public to the significance of Wild and Scenic Rivers. For example, signs could be posted at bridge crossings or other appropriate locations.
- Raise awareness through events Sponsor local events to raise public understanding about native wildlife and the impacts of development patterns on habitat and ecosystem integrity. For example, provide Wild and Scenic River outreach information at community events, fairs, festivals, canoe races, fishing events, and other public gatherings.
- Engage utility companies Work with private and public utility companies on creating and updating utility corridor management plans that recognize the importance of maintaining healthy wetlands, stream and river riparian buffers, and reducing the use of chemical pesticides in or near these sensitive areas.
- Engage the public Engage with residents and others in the watershed on ecological issues, particularly with regard to recognizing that the streams, streambanks, and riparian areas, including riparian buffers and corridors, are sensitive places that might be conserved, restored, and protected.98
- Pursue education opportunities Pursue opportunities to educate landowners, developers, and local land use boards about the causes of non-point source pollution, its potential impacts on water quality and instream resources, and methods—such as Best Man-

<sup>97</sup> See http://dec.vermont.gov/sites/dec/files/wsm/rivers/docs/rv\_rcprotectmanagefactsheet.pdf , page 5

<sup>98</sup> The single most important natural system critical to maintaining the integrity of the entire Nashua River watershed is a forested riparian buffer.

agement Practices—for reducing or eliminating it. Pursue opportunities to demonstrate the use of Best Management Practices in controlling non-point source pollution such as expanding riparian native vegetation buffers (to an ideal of 300 feet).<sup>99</sup>



NRWA's environmental education programs in classrooms frequently utilize an EnviroScape®, a portable, interactive model that demonstrates point and non-point source water pollution concepts and their prevention. Photo: Gaynor Bigelbach

#### C: HABITAT

GOAL C.1: Maintain and enhance high-quality riparian habitat.

# OBJECTIVE: Protect intact and functional riparian buffers.

• **Protect vegetative buffers** - Work to maintain or expand riparian native vegetated buffers to

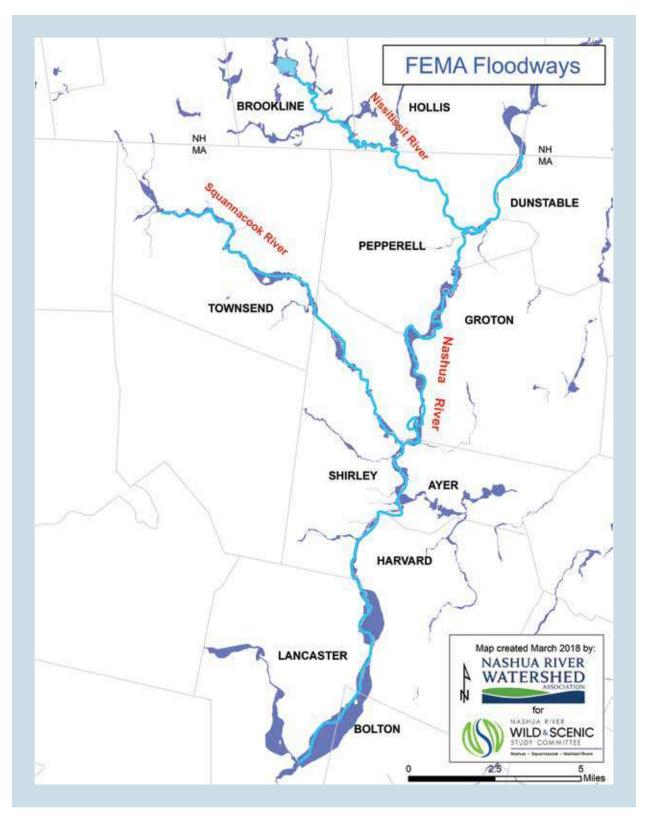
- maintain lower water temperatures. Note that clear, coldwater supplied by the Squannacook and Nissitissit Rivers to the Nashua River provides a refuge for temperature-sensitive fish in all three rivers.
- Restore streambeds Restore streambeds impacted by road sand deposition and seek solutions to reduce future road sand and other sedimentation. Involve town DPWs and state Departments of Transportation as appropriate.
- Consider riparian buffers in town plans -Give high priority protection to riparian buffers. This can be reflected in each town's *Open Space* and Recreation Plan "Inventory of Lands of Conservation and Recreation Interest," as well as their land use and subdivision bylaws and regulations.



As part of a NRWA/Merrimack River Watershed Council project funded by the US Forest Service, "Expanding Riparian Buffers," and with the help of a local Eagle Scout, the eroding banks at Bertozzi Conservation Area in Groton, MA were restored with plantings of native shrubs and grasses. Photo: Al Futterman.

<sup>99</sup> Buffer Width: "There is not one generic buffer size which will keep the water clean, stabilize the bank, protect fish and wildlife, and satisfy human demands on the land. The minimum acceptable width is one that provides acceptable levels of all needed benefits at an acceptable cost for a particular site. The basic bare-bones buffer is generally 50 feet from the top of the bank. To filter dissolved nutrients and pesticides from runoff a width of up to 100 feet or more may be necessary on steeper slopes and less permeable soils to allow runoff to soak in sufficiently.... on coldwater fisheries, the stream channel should be shaded completely. Studies show that that at least up to 100 feet, the wider the buffer, the healthier the aquatic food web. To protect against flood damage a smaller stream may require only a narrow width of trees or shrubs; a larger stream or river may require a buffer that covers a substantial portion of its flood plain. A 100-foot buffer will generally remove 60% or more of pollutants, depending on local conditions. It will also provide food, cover and breeding habitat for many kinds of wildlife but only fulfill few needs for others, such as travel cover." (Connecticut River Joint Council Report, 1998).

Also see Eightmile River Wild and Scenic Study Committee, "Riparian Buffer Zones: Functions and Recommended Widths," (April 2005).



Federal Emergency Management Agency (FEMA) floodways in MA (2017) & NH (2007). For more info see www.fema.gov/floodway.

OBJECTIVE: Support protection of important wildlife habitat areas and migration corridors as identified and prioritized through habitat studies and assessments such as "Universal Stream Assessment." 100

- Encourage land conservation easements and restrictions Educate and encourage land-owners to consider Conservation Easements (CE) in New Hampshire—aka Conservation Restrictions (CR) in Massachusetts<sup>101</sup>—and the importance of maintenance and enforcement of these restrictions. Consider providing funding to budget-strapped local land trusts whose lack of capacity makes it difficult to do required annual monitoring of all CEs. Also, consider training volunteers to conduct annual monitoring of CRs/CEs, such as is done by Sudbury Valley Trustees (see <a href="https://www.svtweb.org/properties/stewardship#Coordinate">www.svtweb.org/properties/stewardship#Coordinate</a>).
- Encourage current use programs Encourage conservation and the preservation of existing forest, farm, and recreational land. Increase the likelihood of permanent forestland protection by increasing the number of landowners enrolled in current use programs (Chapter 61, 61A and 61B in Massachusetts). These programs can be used by landowners who want to keep their land in open space but are not able or willing to execute a permanent conservation restriction/easement agreement.
- Support deer population control Encourage

state agencies to include hunting<sup>102</sup>
as a technique to reduce overpopulations of deer, which can be ecologically destructive. For example, MassWildlife Management Areas, which are a draw for birders and other nature watchers, have a mission of prioritizing wildlife habitat.<sup>103</sup>
For more see Massachusetts Audubon Society's "Nashua River Watershed Important Bird Area Site" at www.massaudubon.org/our-conservation-work/wildlife-research-conservation/statewide-bird-monitoring/massachusetts-important-bird-areas-iba/important-bird-area-sites/

nashua-river-watershed.



Interior forest adjacent to a river. Photo: Kim King.

<sup>100</sup> A Universal Stream Assessment is a survey of rivers and streams based on physical, chemical and biological data collected and analyzed using standardized field and laboratory methods. The goals are to determine the extent to which rivers and streams support a healthy biological condition and the extent of major stressors that affect them. The assessment supports a longer-term goal: to determine whether our rivers and streams are getting cleaner and how we might best invest in protecting and restoring them. www.epa.gov/national-aquatic-resource-surveys/what-national-rivers-and-streams-assessment.

<sup>101</sup> Massachusetts Land Trust Coalition, Conserving Land in Your Community, www.massland.org/conserving-land-your-community.

<sup>102</sup> Nearly all Massachusetts Department of Fish and Game (DFG) properties are required to allow hunting, as the vast majority of their land purchases are made possible because of funds collected for hunting and fishing licenses.

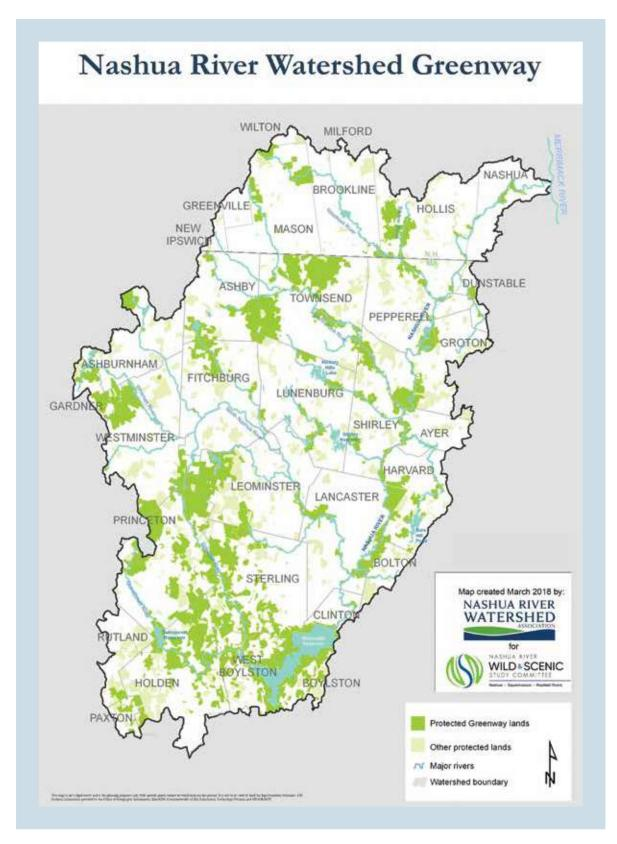
<sup>103</sup> Additionally, Massachusetts DFG has a policy of minimizing trails (see www.mass.gov/eea/agencies/dfg/dfw/wildlife-habitat-conservation/wildlife-lands-trail-policy.html).

## OBJECTIVE: Protect and expand "Green Infrastructure" networks and linkages; protect and enhance connectivity through attention to dams, culverts, streambank modifications, and bottom alterations.

- Connect greenways Increase land protection efforts to focus on connecting existing protected greenways (for example, between Bolton Flats WMA and Oxbow National Wildlife Refuge as well as a connector between Sucker Brook and Gulf Brook, and elsewhere).
- Support linear greenways Restore and sustain lands along all water bodies, including wetlands and their surrounding lands, as linear greenways for their natural resource values, as well as along all headwaters throughout the stewardship area, as opportunities arise.
- Encourage voluntary land conservation -Continue to assist and support private landowners and local land trusts in their voluntary land conservation measures that protect important riverfront—and watershed—lands. Encourage all land protection agencies to pursue the purchase (in fee or conservation easements) of important river-related lands from willing sellers if parcels come on the market and if funding is available. Give high protection priority to headwaters and tributaries of the rivers.
- Explore multi-use opportunities Continue to look for connections to points of regional recreation and open space interest, such as the Oxbow National Wildlife Refuge, the Shirley Shaker Village, Fruitlands Museum, Ayer State Game Farm, and the Squannacook State Wildlife Management Area in Shirley, as well as connections to the Nashua River corridor, as stated in the 2008 Devens Open Space and Recreation Plan in reference to its Multi-Use Trail Network Plan.

#### **OBJECTIVE:** Minimize loss of valued habitat.

- Protect stream habitat Assist with protection of small, prioritized headwater streams that supply coldwater downstream.
- Protect priority land habitat Assist local land trusts and Conservation Commissions to plan for priority land protection, especially of our three rivers and their tributaries.
- Prevent erosion Minimize loss of habitat values coincident with land use practices that cause erosion.
- Preserve the greenway buffer Work with involved parties to ensure that the Squannacook River greenway buffer—and its important turtle habitat—is not degraded by inadvertent misuse.
- Encourage land management for wildlife habitat - Work with and educate landowners to encourage continued and longterm management of the already protected open spaces in ways that are conducive to maintaining wildlife habitat.
- Plan for future habitat protection Ensure that if the South Post of Fort Devens is ever surplused, the land is permanently protected and/or becomes incorporated into the Oxbow National Wildlife Refuge (less the one hundred acres to Lancaster). Inform current Boards of Selectmen and Conservation Commissions in Lancaster and Harvard of this legislation.
- Provide technical resources Provide technical assistance to municipalities, landowners, and private organizations seeking to protect and conserve floodplains, wetlands, forests, meadows, riparian vegetated buffers, and other fish and wildlife habitats.
- Avoid in-stream crossings Avoid all utility (gas and electric) in-stream crossings unless the project proposal can show that there is no other feasible alternative.
- Design culverts and road crossings to allow wildlife passage - Replacement of poorly



Nashua River Watershed Greenway in 2013. Note that this map highlights protected lands along the rivers and tributaries throughout the entire watershed. Since that time, there has been substantial progress in protecting additional greenway lands. As of 2018, nearly 50% of lands along the Nashua and its major tributaries are permanently protected. Work continues.

- designed culverts<sup>104</sup> and other road-crossing structures should follow the most up-to-date guidelines for stream crossing design, in order to reduce the incidence of destructive erosion, washouts, and scouring at stream crossings, and to allow for unimpeded wildlife passage under roads. Where possible, work in partnership with Massachusetts Division of Ecological Restoration and the New Hampshire agencies involved in the New Hampshire Stream Crossing Initiative. 105
- Design bridges and culverts to prevent chan**nel disruption** - New or replacement bridges and culverts should ideally have openings that pass the bankfull width without constriction. Bridges and culverts should be designed to cross the river without creating channel approaches at an angle to structures. Such sharp angles can lead to undermining of fill materials and structural components. The historic channel migration pattern of the river and changing weather and precipitation patterns should be considered when installing new or replacement crossing structures, and when constructing new roads, driveways, and buildings. Planned build-out for watershed communities and resultant channel enlargement (from increased

- percent imperviousness) should be considered when designing new or replacement bridges and crossing structures.
- Properly size stream crossings Work with and help town DPWs properly size stream crossings at bridges and culverts, and prioritize worst ones. "These and beaver deceivers106 are often undersized for the size of the stream and result in impounding of water and sediments upstream of the crossing, and which may limit habitat connectivity and passage of fish and other aquatic fauna."107
- Enhance in-stream habitat Reestablish and protect riparian zones and enhance in-stream habitat conditions. For example, locate beaver deceivers at poorly designed culverts that do not have fish passage.
- Consider fish passage at dams Consider the effect of the two mainstem Nashua River dams, Pepperell and Ice House<sup>108</sup>, on fish passage. Establish and maintain adequate upstream and downstream fish passage facilities. Upstream fish and eel passage is required under the Federal Energy Regulatory Commission (FERC) license for the Pepperell Dam. 109

<sup>104 &</sup>quot;The biggest challenge with replacing culverts with a culvert that is bottomless, is cost. It is far less expensive to use a piece of high density polyethylene pipe (HDPE), which is why most DPW's use this material." (Paula Terrasi, personal communication on May 30, 2017)

Information on costs associated with maintaining/replacing culverts and potential funding sources should be distributed to towns, DPWs, and select boards. Incentives should be provided for removal or modification of infrastructure identified as barriers to ecosystem services integrity. (See New Hampshire State Wildlife Action Plan, pages 5-32.)

<sup>105</sup> New Hampshire Department of Environmental Services Stream Crossing Initiative, www.des.nh.gov/organization/divisions/ water/wetlands/streams crossings.htm.

<sup>106</sup> Flow devices are man-made solutions to beaver-related flooding problems. Traditional solutions have involved the trapping and removal of all the beavers in an area. While this is sometimes necessary, it is typically a short-lived solution, as beaver populations have made a remarkable comeback in New England. Flow devices are relatively cost-effective, low-maintenance solutions that regulate the water level of beaver dams and keep culverts open.

<sup>107</sup> Massachusetts State Wildlife Action Plan, (2015) page 121; New Hampshire Wildlife Action Plan (2015) page 5-12) 108 "No anadromous fish are currently found in the Ice House Dam project area, and upstream and downstream passage facilities are not yet in place at the next downstream dam, the Pepperell Dam in Pepperell. Ice House Partners will be responsible for constructing, operating, maintaining, and evaluating upstream and downstream anadromous fish passage facilities when requested by the Massachusetts Division of Fish and Wildlife or the US Fish & Wildlife Service." (Federal Energy Regulatory Commission FERC Order Granting Exemption from Licensing (5 Mw or less) Ice House Partners, Inc. Project No. 12769-000, March 31, 2008.) 109 From Pepperell Hydro Settlement Agreement: Federal Energy Regulatory Commission Order Issuing Original License to Pepperell Hydro Company, LLC; Project number P-12721, Appendix B, September 8, 2015:

All upstream eel passage facilities shall be operational within three (3) years of license issuance.

Downstream Adult Eel Passage. To protect adult silver eels during outmigration, the Licensee shall either: (1) cease operating the Project from dusk to dawn from August 15 through November 30, annually. Or (2) operate a passage and protection system that meets the following criteria:

Ice House Dam has eel passage for elvers going upstream.<sup>110</sup>

• Evaluate obsolete dams - Consider removal of obsolete dams on a case-by-case basis if

determined to be appropriate, supported by local community, and consistent with state dam removal guidelines.



Poorly or undersized culverts can create high water velocity, turbulence, and/or inadequate water depths within the culvert leading to migration barriers for fish and other aquatic species. They also restrict natural stream flows, particularly during floods.

Photo: NRWA Archives.



Replacing old pipe culverts with new bottomless, three-sided culverts helps provide passage for fish and other aquatic species. Such projects often necessitate the efforts of multiple partners to accomplish, such as here with Trout Unlimited's involvement with a Gulf Brook culvert in Pepperell, MA. Photo: NRWA Archives.

Downstream adult eel passage and protection measures or facilities shall be operational eight (8) years after juvenile eels are first documented using the upstream eel passage facilities. This timeframe may be adjusted by the Fisheries Agencies pursuant to the results of monitoring the upstream passage of juvenile eels. Alternative passage and protection measures may be proposed by the Licensee, and considered by the Fisheries Agencies, if the Fisheries Agencies determine if sufficient data exist documenting their effectiveness.

Notwithstanding the foregoing, Massachusetts DFW has documented eels present in waterways upstream of the Project. Accordingly, in order to protect such eels during their outmigration, and prior to the provision of permanent adult eel passage facilities, the Licensee shall implement interim passage measures at the dam and/or forebay. Such interim passage measures shall be designed in consultation with, and require approval by, the Fisheries Agencies and (1) The licensee must install the interim downstream eel passage facility by August 1, 2018, and (2) shall operate until permanent passage facilities are implemented. Approvable interim passage systems may include either use of the existing forebay drain system or the installation of a siphon system in the same general forebay location.

#### a. Downstream Fish Passage

The Licensee shall construct, operate, maintain and evaluate the effectiveness of downstream fish bypass passage facilities for Targeted Migrants when the upstream fish passage system begins operation. Said passage facilities shall be operational the first downstream passage season after the beginning of upstream fish passage operation.

#### b. Upstream Fish Passage

Within three (3) years of license issuance, the Licensee shall develop and submit for Commission approval, functional design plans for upstream fish passage facilities. The upstream fish passage must be installed at the Project after a minimum of 5,000 river herring have successfully and volitionally passed through the Mine Falls' (FERC Project No. 3442) upstream fish passage system for a minimum of two (2) consecutive years (Trigger Level). Installation of the fish passage system shall occur within three (3) years of achieving this Trigger Level, but in no event shall the fish passage system be installed before the year 2026, regardless of the number of migrants passing the downstream Mine Falls Project. Should the Trigger Level occur before the year 2026, the Licensee shall provide interim upstream fish passage through the use of a commercial aquaculture fish pump with a temporary collection chamber installed at a location to be determined in consultation with the Fisheries Agencies. The Licensee shall seasonally operate the upstream fish passage facility in concert with upstream fish passage facilities located at the Mines Falls Project (i.e., same operational dates).

110 Liisa Grady Marino, Grady Research, Personal communication on August 29, 2017.

GOAL C.2: Preserve, protect, and improve wildlife habitat and migration corridors.

**OBJECTIVE: Promote completion** of a permanently protected greenway along the rivers and their tributaries as the rivers and their banks provide key dispersal and migratory routes for wildlife, both aquatic and terrestrial.

- Conduct greenway inventories Coordinate with towns to complete a greenway inventory of protected and unprotected lands. Evaluate if Massachusetts lands thought to be protected are indeed fully "Article 97" protected111 and are deed recorded.
- Develop subdivision standards Assist town boards and work with municipal officials to develop subdivision standards that require proponents to devote a significant and sizeable portion of land (not including already-undevelopable wet or steep land) for open space conservation, and encourage mixed-use development and cluster zoning by-right bylaws.
- Remove barriers to wildlife passage Consider removal of extraneous and abandoned chain link fencing where feasible on Devens and elsewhere, which creates a barrier for wildlife passage. Examples of such fencing can be seen at and around the Nashua River by West Main Street; and at the Nonacoicus Brook wetland on the North Post south of and adjacent to the Ayer Wastewater Treatment Plant and north of the rail line.



Bobcat in Groton, MA wetland. Bobcats tend to exhibit crepuscular (dawn and dusk) activity which makes a daytime sighting extremely rare. Photo: JP Gillard.

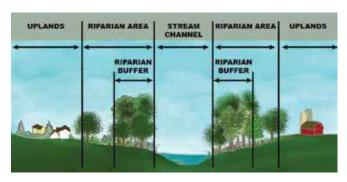
#### D: MUNICIPALITIES AND LAND USE **PLANNING STRATEGIES**

**GOAL D.1:** Promote balanced growth, which preserves property values and protects and enhances the riparian resources for future generations.

#### **OBJECTIVE: Engage with** landowners on these issues.

• Promote native vegetative buffers - Educate and encourage landowners to plant and maintain native vegetative buffers in order to protect aquatic and riparian life by maintaining critical water temperatures, preventing soil erosion and sedimentation, stabilizing stream banks, slowing down runoff, and filtering pollutants from stormwater runoff. Coordinate this effort through the local municipal Open Space and Recreational Plan committees and with Planning, Zoning, Conservation Commissions as well as Public Works, Engineering, and Parks Departments.

<sup>111</sup> See Massachusetts Executive Office of Energy and Environmental Affairs, Article 97 Land Disposition Policy at www.mass. gov/eea/agencies/mepa/about-mepa/eea-policies/eea-article-97-land-disposition-policy.html.



This US EPA graphic addresses the issue of sufficient riparian buffers. Although no specific measurements are given herein, a general rule of thumb is that a 200- to 300-foot zone of native vegetation is ideal for the purposes of keeping surface waters clean. The grasses, shrubs, and tress slow down and intercept potentially polluting overland storm run-off.

# OBJECTIVE: Engage with municipalities and developers on these issues.

- Encourage low impact and green design -Encourage communities to plan development so that natural and community resources are protected. Encourage local boards to require developers to use low-impact design and other green infrastructure elements/construction methods to minimize runoff.
- Promote environmental compatibility in development projects Encourage towns to focus development in environmentally compatible areas through natural resource inventory assessment and mapping overlays<sup>112</sup> (geology, soils, wetlands and watercourses, habitat mapping, topography, microclimate, Massachusetts NHESP and New Hampshire Fish and Game). Encourage multi-town cooperation where appropriate. Review and comment on proposed state and private development projects to assure water quality will not be degraded. Maintain or restore predevelopment hydrology in order to protect groundwater recharge capability.
- Pro-actively plan for redevelopment Be alert for opportunities to work with towns

- pro-actively to redevelop priority sites in an environmentally compatible and creative way. For example, there may be opportunities to include river parks in plans for the reuse of former mill sites.
- Promote wetland preservation Encourage
  no net loss of wetlands and where possible,
  re-establish, restore, and enhance wetlands as
  part of new development or renovation projects.
  Assess where this has already been done and is
  effective.
- Share information on river protection Establish a clearinghouse of information on river protection techniques that have been used successfully in other areas.
- Consider integrating a watershed plan Each town could consider integrating the recommendations of the last NRWA Five-year Watershed Plan and/or similar plans into its land use regulations and design standards.
- Consider adopting this Stewardship Plan Request the Planning Boards and Conservation
  Commissions of each participating Study
  Committee town to incorporate the Nashua,
  Squannacook, and Nissitissit Rivers Stewardship
  Plan into each of their master plans by reference
  or formal incorporation.
- Foster watershed stewardship Develop a mechanism to monitor this Stewardship Plan, implement such a mechanism, and foster watershed stewardship.



Example of rain garden used to filter road runoff. Photo: Aaron Volkening via Flickr Creative Commons License.

<sup>112</sup> See Ian McHarg's Design with Nature: https://en.wikipedia.org/wiki/Ian\_McHarg.



Paddling on the Nissitissit River. Having a shaded canopy over the river is key to keeping water temperatures cool throughout the summer. Photo: Ken Hartlage.

GOAL D.2: Restore, protect, and enhance water quality and associated aquatic resources and water supplies.

**OBJECTIVE:** Take actions to protect and improve streambank and related conditions that negatively impact water quality.

- Prevent stream enrichment and contamination - Prevent the accelerated enrichment of streams and contamination of waterways from runoff containing nutrients, pathogens, organics, heavy metals, and toxic substances.
- Preserve natural vegetative canopy Educate and encourage landowners to maintain or restore a natural vegetative canopy along streams to ensure that mid-summer stream temperatures do not exceed tolerance limits of desirable aquatic organisms.

- Minimize trash Maintain the stream or waterway free of litter, trash, and other debris by supporting the organization of river clean-up days sponsored by local businesses, groups and/ or organizations that share an interest and/or stake in the river. Also, support education and awareness campaigns on the impacts of trash by partnering with local schools to develop and disseminate information throughout the communities.
- Minimize erosion and stream disturbance
  - Minimize the disturbance of the streambed and prevent streambank erosion and, where practical, restore eroding streambanks to a natural or stable condition; for example, at the canoe launch parking lot at West Hollis Road/ Brookline Street crossing of Nissitissit River.
- Consider forming Stream Teams Consider putting together Stream Teams for the subject rivers and their tributaries to focus on river restoration and streambank stabilization and provide a venue for communication among stakeholders.

### **ORRV Category: RECREATIONAL AND SCENIC VALUES**



Kayaker on the Nashua River. Photo: Christine Guertin.

River-related recreational pursuits are greatly valued in our area. This was not always so; in the 1960s, excessive water pollution and foul smells kept recreationalists far from the Nashua River corridor. The story of the remarkable recovery of the river is also detailed as one of our Historical and Cultural values. Today, high quality water supports water-based recreation as well as the enjoyment of numerous greenway trails by the banks of our rivers. The extraordinary amount of protected greenway—beautiful forests along vast stretches of the Nashua, Squannacook, and Nissitissit Rivers—give many paddlers and hikers a "sense of being in the wilderness" and assure them of rewarding scenic views in all directions.

#### Hiking Adjacent Conserved Lands.

Among the many major riparian conservation lands ("open spaces") are: Oxbow National Wildlife Refuge (1,667-acres with almost eight miles of Nashua River frontage), 113 Bolton Flats State Wildlife Management Area (~1,000 acres), Squannacook River State Wildlife Management Area (1,934 acres), Nissitissit River State Wildlife Management Area (625 acres), Townsend State Forest (3,082 acres), Nashua River Rail Trail (11 linear miles one-way), and J. Harry Rich State Forest (~500 acres). The J.

Harry Rich State Forest was the first state-owned tree farm in the nation and the most intensively managed forest acreage in New England according to Hugh Putnam, former chief forester for the New England Forestry Foundation.

Significantly, there are more than one thousand additional acres of locally owned land trust and municipal conservation properties, such as Groton Town Forest (~500 acres) along the river, which had originally been the site of the town's "Poor Farm". Furthermore, there are extensive conservation

<sup>113</sup> There are over 13 miles of trails connecting Devens trails and the Oxbow National Wildlife Refuge trails: these trails run along the Nashua River and also along many tributaries.



Public walk along the Squannacook River. Photo: Ward Baxter.

properties along important tributaries to our rivers. The Montachusett Regional Planning Commission (MRPC) has put considerable effort into creating an interactive web mapping application "MR Mapper" which has more than a dozen data layers including all existing formal trails (and trailhead parking) in six of our focus area towns. This valuable information is available on mobile devices for locational use in the field: see https://mrmapper.mrpc.org.

A fact contributing to the success of so much protected land in the focus area is the large number of varied organizations with different focuses working here to protect land, and often working together. These organizations range from federal US Fish and Wildlife Service (Oxbow NWR) to state (Massachusetts Department of Fish and Game/Division of Fisheries and Wildlife – Wildlife Management Areas), (Massachusetts Department of Conservation and Recreation - state forests and rail trails), (Massachusetts Department of Agricultural Resources agricultural preservation restrictions), (New Hamp-

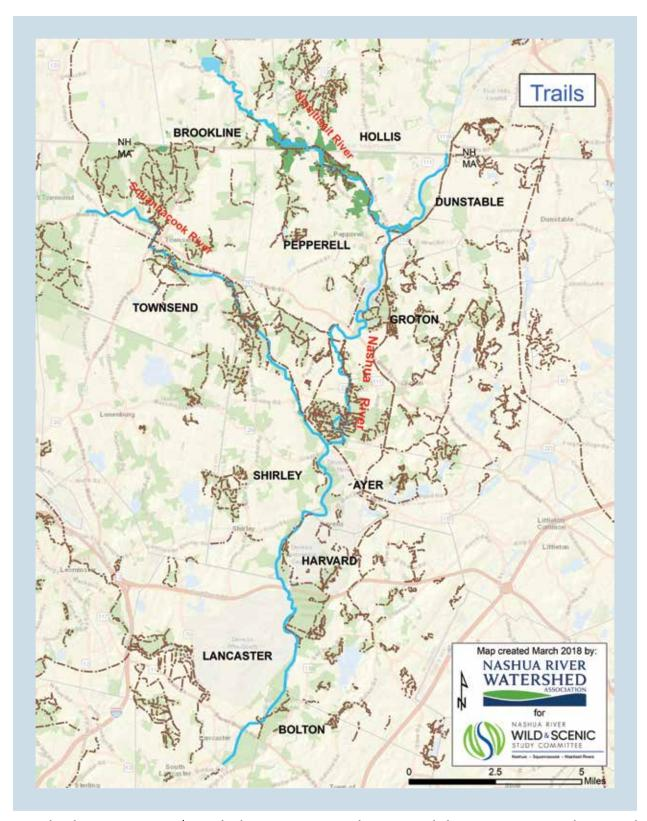
Dozens of land trusts and conservation organizations work together with municipal, state, and federal entities to protect riparian lands and provide extensive trails for hiking, biking, and horseback riding.

shire Fish and Game Department) to municipal (Conservation Commissions, Town Forest Committees, Open Space Committees, etc.) and regional and local land trusts and conservation organizations (Beaver Brook Association, Bolton Land Trust, Dunstable Rural Land Trust, Groton Conservation Trust, Harvard Conservation Trust, Lancaster Land Trust, Mass Audubon, Nashoba Conservation Trust, Nashua River Watershed Association (coordinating US Forest Legacy Grants and facilitating protection by others), New England Forestry Foundation, Nichols-Smith Land Trust, Nissitissit River Land Trust, North County Land Trust, Piscataquog Land Conservancy, Society for the Protection of New Hampshire Forests, the Trustees of Reservations, the Trust for Public Land, and Townsend Land Trust) as well as others such as sportsmen's clubs, religious and educational institutions, MassDevelopment, and the Devens Enterprise Commission.



The Nissitissit River Wildlife Management Area is a multiple use area that attracts many angler enthusiasts as well as other recreationalists throughout the four seasons. Photo: Max McCormick.

It is worth noting that Massachusetts currently has the second highest number of land trusts in the country after California. It is also the first state in the nation to have had a land trust, the Trustees of Reservations. The New England Forestry Foundation had its first headquarters in Groton, Massachusetts: it was located there from its founding in 1944 until 2003. And, over fifty years ago in 1967, the Hollis, Conservation Commission - the first town in New Hampshire to have a conservation commission --



Formal trails in our area in MA & NH: datalayer sources are Montachusetts Regional Planning Commission, Nashua Regional Planning Commission, and Northern Middlesex Council of Governments.

was already noting "the importance of `open-space rural character versus development,' and stressed the importance of acquiring land, 'preferably along a water course'."114

Beaver Brook Association is a non-profit nature center with over 2,200-acre conservation area in Hollis, Brookline, and Milford, New Hampshire. It takes its name from Beaver Brook, a tributary of the Nissitissit River, which is protected by the Association's vast undeveloped land holdings.



Horseback rider in J. Harry Rich State Forest in Groton, MA. Photo: Robin Hebert.



Nashua River Rail Trail in Groton, MA. Photo: Michael W. White.

The eleven mile, very popular Nashua River Rail Trail parallels the Nashua River for a considerable distance. A Squannacook River Rail Trail is being developed to parallel the Squannacook River for about four miles.

#### Riparian Rail Trials for Biking, Roller-blading and Horseback Riding.

Many dozens of miles of trails that can be used for biking and horseback riding are located along these three rivers. Most prominently, the singularly popular Nashua River Rail Trail (NRRT), owned by the Massachusetts Department of Conservation and Recreation, which runs more than 11 miles from Ayer north to the Massachusetts-New Hampshire state line, travels parallel to the Nashua River for a considerable distance. User counts taken in 2008 indicate that more than one thousand people take advantage of the NRRT on a typical summer weekend and a 2008 estimate by the Massachusetts Department of Conservation and Recreation indicates over 382,000 visitations to the NRRT for that year. The number is estimated to have grown substantively over the decade.

Also, in development for more than a decade, a Squannacook River Rail Trail is scheduled to begin construction in 2018. Phase 1 will travel approximately four miles in close proximity to the Squannacook River from Groton to Townsend Center. Additionally, there is an abandoned rail bed turned walking trail along much of the Nissitissit River in Massachusetts in the Nissitissit River State Wildlife Management Area. And, in New Hampshire, the "2017 Brookline Sidewalk and Trail Development Plan" details possible opportunities to pursue, including linking the Potanipo Rail Trail from the Hollis border to Lake Potanipo. 115

<sup>114</sup> Hollis, New Hampshire. "2014 Annual Report Hollis NH: 50 Years of Land Conservation: 1965 – 2015," page 127. See page 5 for prioritization of the sidewalk/trail projects. See page 17 for a map. Projects #1, 5, and 6 all include either the Nissitissit River or rail trail connectivity.

<sup>115</sup> www.brookline.nh.us/sites/brooklinenh/files/2017\_sidewalk\_trail\_final\_report.pdf

Boating. The Nashua River for the most part flows relatively slowly, and so is generally appropriate for boaters, including beginners. A local canoe, kayak, and stand-up paddle rental and outfitter, Nashoba Paddler, LLC—an economically successful, family-owned business—on the Nashua River in West Groton rents boats to more than 8,000 different visitors each year: their customers come from near and far. Nashoba Paddler also offers tours and a summer River Camp.

It is also possible to launch one's own car-top boat at over a dozen access points; several of these sites are boat ramps also suitable for trailered boats. (See listing of such in Appendix I.) The NRWA's *Canoe and Kayak Guide* 6<sup>th</sup> Edition, 116 updated and republished in 2017, is a greatly-in-demand, pocket-sized book






A canoe/kayak access to the Nashua River at the Oxbow National Wildlife Refuge's Bill Ashe Visitor Facility in Devens, MA.

Photo: Wynne Treanor-Kvenvold.

that provides maps and descriptions for river outings on 72 miles of the Nashua and its main tributaries, including the Squannacook and Nissitissit Rivers. The guide also details access points and portages.

Additionally, the Townsend Lions Club holds an annual canoe race—the 34<sup>th</sup> such in 2017—on the Squannacook River and canoe races have been held on the Nashua River as well. The Groton School has always used the Nashua River for their crew team (~75 students each year participate in their rowing program)<sup>117</sup> with a 133-year history of rowing as of 2018.





Historic photo of the Groton School crew team.

116 See http://nashuariverwatershed.org/component/content/article/12-recreation/433-nashua-river-paddling-guide.html.

117 Andy Anderson is rowing coach at the Groton School and a well-known American rower. He is a member of the National Rowing Hall of Fame and author of the best-selling rowing book *The Compleat Dr. Rowing*.

Local outfitter Nashoba Paddler,
LLC rents canoes and kayaks
to 8,000 individuals a year. A
cardboard boat race is a featured event at
the Annual Greenway Festival in Groton;
boating of all varieties is widely enjoyed.

The Groton Greenway Committee puts on an annual spring Greenway Festival at which a featured event is a cardboard boat race and there are often free boat rentals available provided by Nashoba Paddler. The Lancaster Friends of the Nashua River has held several river festivals at which Nashoba Paddler has also offered free boat rentals. Finally, the Boston, Worcester, and New Hampshire Appalachian Mountain Club chapters and other paddling groups (formal and informal such as meet-ups) organize numerous trips on the Nashua River and to some lesser extent on the Nissitissit River every year.



Paddlers on the Nashua River at the Oxbow National Wildlife Refuge. Photo: Tom and Andrea Laford.

**Fishing.** The Nissitissit River and two of its tributaries, Sucker and Gulf Brooks, are stocked with brown, brook, and rainbow trout by MassWildlife. Unkety Brook, a tributary to the Nashua River, in Dunstable is also stocked. Some of these stocked trout are known to reproduce and persist in the coldwater sections of our rivers.


The Nissitissit and Squannacook Rivers are widely regarded as providing some of the best fly-fishing within reach of Boston, Nashua, and Worcester area anglers, and have been for a long time. A 1973 Massachusetts Division of Fisheries and Wildlife (DFW) Creel Census found that almost 20,000 people spent more than 60,000 hours fishing on the Squannacook River. The NRWA's 1984 Squanna-



Fishing along the banks of Nashua River in Bolton, MA.
Photo: Martha Morgan.



Fishing from a bass boat on Nashua River. Photo: Cindy Knox Photography.



Historic postcard: Nashua River Lancaster, MA.

cook River Protection Plan, says: "Although readily accessible from major roads and population centers, the Squannacook River is considered by DFW to be 'one of the three best trout fishing streams in eastern Massachusetts and is heavily stocked'" —the Nissitissit being one of the other three rivers—as it continues to be to this day. As noted earlier, the high water quality is in very large part attributable to the high percentage of forest in their respective sub-watersheds.

The Squan-a-Tissit Chapter of Trout Unlimited is active in the watershed, engaging in projects such as constructing a universal access facility on the Squannacook River and assisting MassWildlife staff when they conduct electro-shocking and fish sampling. The Squan-a-Tissit Chapter has also adopted the Nissitissit River under the Massachusetts Adopt-A-Stream program. In the early 1990s, the Chapter was instrumental in the designation of the Henry Colombo area, a nearly two-mile reach of the river that extends from the New Hampshire border to the Prescott Street Bridge in Pepperell, as a Fly-fishing Only–Catch and Release area (Massachusetts's first so designated).

Opportunities for fishing abound, with high quality fly-fishing on the Squannacook & Nissitissit
Rivers and bass fishing on the Nashua River.
Thirty angling groups hold bass fishing tournaments on the Nashua River annually.

Chapter members have long been active in the Nashua River Watershed Association volunteer water quality monitoring program and the University of Massachusetts Acid Rain Monitoring Program. As part of the Trout Unlimited Brook Trout Initiative, the Squan-a-Tissit Chapter is currently conducting an assessment of the Nissitissit River and its tributaries to identify areas where restoration or protection efforts would most help protect the native brook trout populations. This assessment includes a reconnaissance survey of tributaries to identify reaches with native brook trout, a temperature survey of the Nissitissit and its tributaries, and an assessment of the connectivity of the tributaries to the mainstem. 119 (See http://easternbrooktrout.org/ news/ newsletters/2008/ebtjv-northeast-april-2008)

The warmwater sections of our rivers have also become popular for fishing since water quality improved. Over thirty different angling groups, such as Yankee Bassmasters and Freedom Bass, sponsor fishing tournaments in the Pepperell Pond impoundment of the Nashua River. Largemouth bass are found in the Nashua River, with many six pounders caught.

<sup>118</sup> NRWA "Squannacook River Protection Plan," 1984, reprinted November 4, 1996.

<sup>119</sup> Small, coldwater brooks also buffer the temperature of the larger streams and rivers they flow into as well as some distance downstream from their confluence. The larger streams and rivers in the Nashua-Nissitissit-Squannacook complex could likely serve as overwintering habitat for trout and other larger-bodied coldwater species in their deeper pools. To the angling community, these larger waters also provide more desirable fishing opportunities with chances to catch larger fish, both wild and stocked. It is imperative to protect the entire network of flowing waters to ensure continued integrity of coldwater fish assemblages and a robust recreational trout fishery." (Personal communication with Adam Kautza, MassWildlife Coldwater Fisheries Project Leader, June 1, 2017.

**Hunting.** The Pepperell Pond section of the Nashua River is a much-frequented waterfowl hunting location; the Nashua River chapter of Ducks Unlimited is a proponent for hunting on this river segment. Several of our communities sportsmen's clubs are riparian landowners or abutters including: the Shirley Rod and Gun Club (~200 acres) situated on the Squannacook River, 120 and the Townsend Rod and Gun Club (~300 acres) and the South Fitchburg Hunting and Fishing Club (68 acres), which are located on tributaries to the Squannacook River.

**Environmental Education.** Additionally, the numerous open spaces and waterways provide environmental educational venues utilized by Beaver Brook Association, NRWA, and others. NRWA's on-water River Classroom® brings approximately 3,000 students and adults every year to the Nashua and Squannacook Rivers. 121 River Classroom®, conducted in partnership with Nashoba Paddler, has received the Massachusetts Executive Office of Environmental Affairs Secretary's Award for Excellence in Environmental Education.



Environmental education along a river shoreline, part of the NRWA's River Classroom® Program. Photo: Gaynor Bigelbach.

Additionally, there are four schools conveniently situated to use the Squannacook River as a nature study site: Spaulding Memorial Elementary School, Hawthorne Brook Middle School, North Middlesex



Fifty-one different schools have participated in NRWA's River Classroom® since 2001; approximately 1,240 classes; and 45,000 participants. Photo: Brett Hall.



A student participating in the on-river component of the NRWA's River Classroom® Program. Photo: Nancy Ohringer.

<sup>120</sup> The beginning of the Squannacook River Wildlife Management Area was created when the Middlesex League of Sportsmen's Clubs purchased and donated 259 acres along the river to the state in 1966. On the lower Squannacook, over 160 acres has been dedicated to conservation by the Shirley Rod and Gun Club.

<sup>121</sup> For example, the school year 2016-2017 participant numbers are: 20 schools; 105 classes, 2,382 students, 1,177 chaperones (thus a total of 3,559 participants); and a total of 14,292 student hours for the school season. Since fall of 2001, a total of 51 different schools have participated; 1,243 classes; 30,543 individual students; and 14,522 adult chaperones (thus a total of 45,065 participants). In terms of "student hours", it totals 183,258 student hours.

Regional High School, and the Tarbell Elementary School. Venues such as the Williams Barn in Groton and the Bill Ashe Visitor Facility in the Oxbow National Wildlife Refuge in Devens offer indoor and outdoor classroom facilities. The Bill Ashe Visitor Center, dedicated in 2016, is sited by the Nashua River and has direct trail and water access for seasonal on-water environmental education opportunities.



NRWA's River Classroom® has received the Massachusetts Executive Office of Environmental Affairs Secretary's Award for Excellence in Environmental Education.

**Scenic Views.** The Massachusetts legislature passed the Scenic and Recreational Rivers Act in 1971. "The driving motivation behind this program was to protect, preserve and acknowledge the rivers as significant recreational and scenic resources....[t]o safeguard water quality on and along the watercourses, maintain a healthy and safe environment, and enhance recreational opportunities for people." 122

The Massachusetts Department of Environmental Management (now Department of Conservation and Recreation) Scenic Rivers Program prioritized the Nashua and Squannacook Rivers as meriting additional protection. In order to attain this Scenic River status, it was necessary for the governing bodies of the riverfront communities to approve the goals of the 1984 Nashua River Greenway Management Plan<sup>123</sup>. Local approval was gained through a series of public meetings held by the Selectmen of each river

town. To this day, these rivers' shorelines are remarkably undeveloped, and their scenery is exquisite.

One of the most famous views in central Massachusetts is of the Nashua River valley from Prospect Hill<sup>124</sup> at Fruitlands Museum – it looks much as it might have a century ago -- and is listed in the 1982 Massachusetts Scenic Landscape Inventory.

This Inventory,<sup>125</sup> which focused on the Commonwealth's very best landscapes, found that high scenic quality often coincides with, and depends on, the presence of a healthy natural environment, agriculture,



Historic postcard: "View of Nashua Valley and Mt. Wachusett from Prospect Hill, Harvard Mass." Image: Elizabeth Ainsley Campbell postcard collection.



The scenic view of the Nashua River valley from Prospect Hill at Fruitlands Museum in Harvard is one of the most famous views in Central Massachusetts.

<sup>122</sup> From www.umass.edu/greenway/Ma/Existing/MA-EG-nat.html.

<sup>123</sup> Nashua River Watershed Association, "Nashua River Greenway Management Plan," 1984.

<sup>124</sup> Also, once called "Makamachekamuck Hill" prior to 1800 (see photo page 93).

<sup>125</sup> The inventory was based on the subjective opinions of professionals guided by a series of objective factors. The entire Commonwealth was subject to the study, which identified the best landscapes greater than one square mile in area. Do note that there is no equivalent survey in New Hampshire.



Historic postcard: "Makamachekamuck Hill (Old Indian Name) Name changed to Prospect Hill about 1800."

historic features, and a lack of intensive, uncontrolled contemporary development. It advised: "Existing or future efforts in these areas should be linked with a program for regional preservation"<sup>126</sup>. Long stretches of the Squannacook and Nashua Rivers are rated as "distinctive scenic resources" in the Inventory.

Just above the confluence of the Nissitissit and Nashua Rivers is a scenic, historic attraction that many tourists photograph each year: Pepperell's "Chester Waterous Covered Bridge," which stands at the site of Blood's Fordway, where a bridge has spanned the river since 1742. First erected in 1847, it is the only remaining covered bridge in Massachusetts east of the Connecticut River. In Brookline, New Hampshire, the Nissitissit River Covered Bridge is a 110-foot-long pedestrian covered footbridge that is a popular place to view the river near its headwaters at Lake Potanipo.

The Nashua, Squannacook, and Nissitissit Rivers abound with scenic vistas, both from the rivers toward the shores and of the rivers from the land. This is evidenced by the number of people who recreate on or alongside the rivers, by the anecdotal



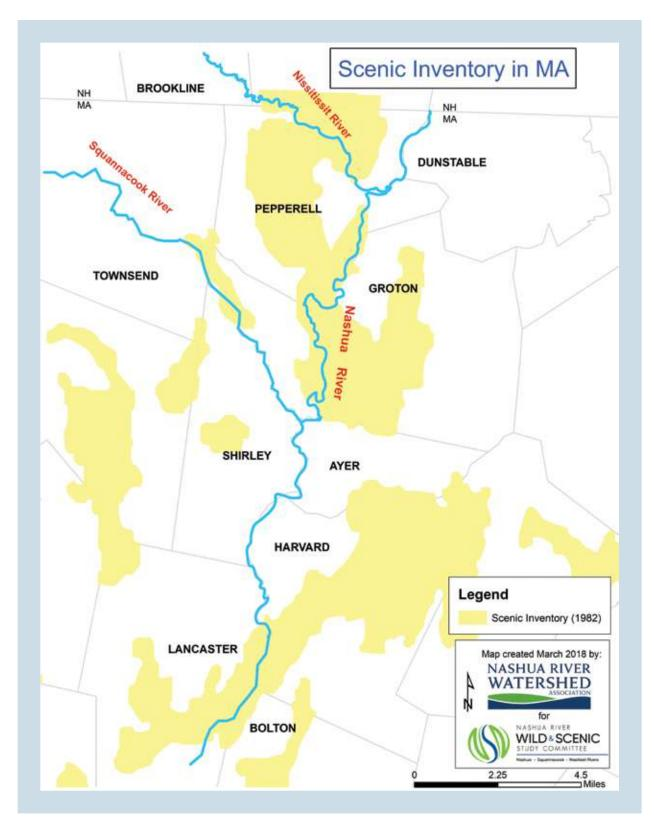
Chester Waterous Covered Bridge over the Nashua River in Pepperell, MA. Photo: John Phelan.

comments they share with us, and by the comments found within the survey sections of each town's Open Space and Recreation Plans. The majority of residents feel that maintaining their towns' "rural character" is of pre-eminent importance and is


<sup>126</sup> Massachusetts Department of Environmental Management. The Massachusetts Landscape Inventory: A Survey of the Commonwealth's Scenic Areas. Boston, MA: Department of Environmental Management, 1982.

<sup>127</sup> Pepperell, Massachusetts, "Pepperell Open Space and Recreation Plan," pages 42-43.

<sup>128</sup> NRWA, "Pepperell Greenway and Conservation Plan" (1982), page 48.



MA Scenic Inventory in our area as identified in MA Landscape Inventory Project, 1982. Note: there is no equivalent datalayer in NH.



Pedestrian covered bridge over the Nissitissit River near Lake Potanipo in Brookline, NH. Photo: Ken Hartlage.

worthy of their expending tax dollars toward preserving remaining undeveloped parcels of land. Scenic vistas play a strong role in "rural character." Most all the towns' Open Space and Recreation Plans also specifically enumerate riparian lands to be of greatest importance.

The Nashua River Wild and Scenic Rivers Study Committee is nonetheless sensitive to the fact that evaluation of "scenic" resources can be a highly subjective and dependent on many aesthetic factors.

Thus, several Committee members accepted, when offered, the opportunity to participate in a National Park Service training in "Visual Resource Assessment and Inventorying."129 As a result, a Visual Resource Inventory was conducted on November 17, 2017. Four sites were completed out of the initial two dozen identified by the Study Committee. The Committee believes this will be a valuable exercise to continue.

<sup>129</sup> The National Park Service Visual Resource Inventory (VRI) is a systematic process to identify scenic values for views within and extending beyond NPS units, see http://blmwyomingvisual.anl.gov/docs/NPS VRI Factsheet-08-2016.pdf.

# Some Key Findings on the Exemplary Status of Recreational and Scenic Features

- Eight thousand unique visitors use canoes and kayaks from Nashoba Paddler, LLC -- a locally owned outfitter -- to explore the Nashua and Squannacook Rivers each year, in addition to the many who bring their own boats to over 20 access sites. Nashoba Paddler additionally offers tours and a summer River Camp.
- Award-winning **NRWA River Classroom**®, an on-water environmental education program, brings approximately three thousand students and adults every year to the Nashua and Squannacook Rivers.
- The Nissitissit and Squannacook Rivers are widely regarded as providing some of the **best fly-fishing** within reach of metro-Boston anglers.
- Over **30 bass fishing clubs hold tournaments** on the Nashua River.
- The Groton School has always used the Nashua River for their **crew team**. The Groton Greenway Committee puts on an **annual spring River Festival** at which a featured event is a cardboard boat race. The Lions Club holds an **annual canoe race** on the Squannacook River.
- The eleven mile Nashua River Rail Trail (NRRT), paralleling the river for several miles, receives more than one thousand users on any given summer weekend day with people enjoying walking, running, bicycling, roller-blading, and horseback riding. A 2008 estimate by the Massachusetts Dept. of Conservation and Recreation indicates over 382,000 visitations to the NRRT for that year.
- The ~13,900 acres of permanently conserved lands that abut the rivers provide unparalleled opportunities for hiking and wildlife viewing, and, in many areas, hunting. The Nashua River is a prime area for hunting waterfowl in season.
- The Massachusetts Scenic Rivers Program prioritized the Nashua and Squannacook Rivers as scenic rivers in need of protection. The 1982 Massachusetts Scenic Landscape Inventory included long stretches of the Squannacook and Nashua Rivers as "distinctive scenic resources" including Pepperell's much-photographed "Chester Waterous Covered Bridge".
- A significant factor in designating **three contiguous Massachusetts ACECs** in the watershed is for the preservation of the scenic and recreational values of the Nashua River corridor.
- The many miles of permanently protected greenway along the rivers provide recreationists on shore or water with a serene and breathtakingly beautiful "wilderness" experience within an hour's drive of three metropolitan cities with a combined population of over 3,000,000. <sup>130</sup>

<sup>130</sup> New Hampshire Department of Resources and Economic Development (DRED), "Nissitissit River NH and MA - A Preliminary Report on Proposals to Preserve" (1967).

#### **Recreation and Scenic Action Plan**



Angler in the Nissitissit River. Trout are found throughout the Squannacook and Nissitissit Rivers and their tributary streams. Photo: Ken Hartlage.

#### **A: PROTECTED GREENWAY LANDS**

**GOAL A.1:** Promote continued protection of "temporarily protected" greenway lands (Chapter 61, 61A and 61B lands in Massachusetts; "Current Use" lands in New Hampshire).

### OBJECTIVE: Enourage municipalities to plan ahead.

• **Inventory greenways** - Coordinate with towns to maintain an up-to-date greenway inventory of temporarily protected, permanently protected, and unprotected lands along the three

rivers and their tributaries and headwaters. Encourage community officials to work with private, state, or federal partners and to apply for grants as appropriate to help finance selected land acquisitions as unprotected properties become available and the public supports their acquisition; similarly encourage officials to seek help with funding for stewardship improvements as appropriate.

• Pursue opportunities - Encourage Conservation Commissions and Boards of Selectmen to prioritize parcels in Chapter 61 and Current Use properties so that the towns could be ready to act quickly when rights of first refusal (which in Massachusetts afford 120 days to act) are triggered by sale.



Drone aerial photo of the Nissitissit River in Brookline, NH showing the location of the 2017 municipal purchase of two abutting parcels for conservation purposes.

Photo: Justin Adam Photography.

permanently protected greenway lands and continued protection and completion of the "Nashua River Greenway" – the <u>vision</u> of a greenway along both sides of the rivers and their tributaries.

OBJECTIVE: Provide proactive encouragement and support of greenway vision.

• Prepare for the future - Ensure that if the Fort Devens South Post is ever surplused, the land is incorporated into the Oxbow National Wildlife Refuge as stipulated by 1996 Defense Authorization Act (less the 100 acres to the Town of Lancaster). Inform all current and incoming Boards of Selectmen and Conservation Commissions in Lancaster and Harvard of this legislation.

- Support landowners and land trusts Continue to assist and support private landowners and local land trusts in their voluntary land conservation measures that protect important riverfront and associated watershed lands. Encourage all land buying agencies to pursue the purchase in fee or conservation easements or through gifting of important river-related lands from willing sellers, if parcels come on the market and if funding is available. The New Hampshire Legislature could provide adequate funding for Land and Community Heritage Investment Program (LCHIP) to help protect wildlife habitat and to keep land open for public recreation. Towns could take advantage of opportunities to protect land, especially on the riverfront, for public recreation and open space.
- Identify connectors Identify greenway gaps and pay special attention to land protection efforts that provide "connectors," especially including between Bolton Flats Wildlife Management Area and Oxbow National Wildlife Refuge, and the connection between Sucker Brook and Gulf Brook.<sup>131</sup>
- **Prioritize headwaters** Give high protection priority to headwaters and tributaries of the three rivers, especially those of primary concern (as identified in municipal Open Space and Recreation Plans).



Nissitissit River. As one travels upstream towards a river's origin (or headwaters) the stream channel narrows, the velocity of the current increases, water temperature decreases, dissolved oxygen levels increase, and often aquatic habitat and water quality improves. Photo: Cindy Knox Photography.

<sup>131</sup> As identified in the Massachusetts Audubon Society, "Focus Areas for Wildlife Habitat Protection in the Nashua River Watershed", September 2000.

# GOAL A.3: Support existing greenways.

# **OBJECTIVE:** Maintain and restore greenways.

• Support healthy greenways - Maintain the greenways in a healthy state. 132 Restore natural or man-made "degraded" lands, 133 particularly those visible from the rivers, for example by maintaining and expanding vegetated riparian buffer to an ideal 300 feet from riverbank, where possible.



Restoring degraded river banks is important to greenway health.

Photo: Al Futterman.

#### **B: FISHING USE**

GOAL B.1: Ensure healthy ecosystems to support recreational fisheries.

OBJECTIVE: Support both warm and coldwater fisheries.

- Protect riparian land Keep riparian forests intact so that their shade helps keep water temperature cool, which holds more dissolved oxygen than warmwater. Support and promote pavement reduction strategies within watersheds (narrower roads, porous pavements, and surfaces that absorb runoff) to reduce stormwater runoff and water temperatures through education and awareness and changing of local subdivision and development codes. Reduce impervious surfaces when and wherever possible.
- Protect water flow Maintain, protect, and enhance water flow regimes that support needs of native river fauna, while accommodating demands for water supply, waste assimilation, commercial, industrial, and agricultural uses. (In Biodiversity section above see Goal A.4 Protect and enhance coldwater fisheries resources, for more information.)
- Support native fish Work with local, state and federal partners to keep healthy populations of native brook trout and other native sport fish for recreational fishing in the Squannacook and Nissitissit Rivers. One notable example of this is the work of the Squann-a-Tissit chapter of Trout Unlimited<sup>134</sup> to conduct an

<sup>132</sup> Greenways are considered "healthy" when they serve their function as important ecological tools for the protection and enhancement of the natural environment. They improve water quality by establishing buffers along waterways and providing habitat. These buffers serve as natural filters, trapping stormwater pollutants from urban runoff, eroding areas, lawns and agricultural lands.

<sup>133 &</sup>quot;Land degradation is a process in which the value of the biophysical environment is affected by a combination of human-induced processes acting upon the land. It is viewed as any change or disturbance to the land perceived to be deleterious or undesirable." (Wikipedia)

<sup>134</sup> https://squanatissit.org.



Water chestnut (Trapa natans), an invasive non-native aquatic plant, has infested well over 100 acres of the Pepperell Pond area of the Nashua River between Groton and Pepperell, MA nearly blocking the navigable channel. Photo: Will Stevenson.

assessment of these rivers and to identify areas where restoration or protection efforts would be most helpful. Set up a training to learn how to conduct stream crossings (or aquatic connectivity<sup>135</sup>) surveying as needed.

- Support fish passage at dams Consider the effect of the two Nashua River dams (in Massachusetts)—Pepperell and Ice House—on fish passage. Support establishing and/or maintaining adequate upstream and downstream fish passage facilities. Comment on updated fish passage designs as they come up for review.<sup>136</sup>
- **Support recreational uses** Help facilitate the continued use of the Nashua River in the

- "Pepperell Pond" area for bass fishing and bass fishing tournaments, notably by keeping aquatic invasives (primarily, water chestnut) to a threshold below that which may impede boating.
- Balance multiple uses Promote dialogue regarding balancing multi-uses and avoidance of over-use resulting from increased public exposure on all three rivers in order to reduce potential conflicts.<sup>137</sup>
- Promote responsible angling Educate and encourage anglers about proper disposal of lures, weights, and other fishing equipment including monofilament line.

<sup>135</sup> https://streamcontinuity.org/aquatic connectivity/index.htm.

<sup>136</sup> Note: Fish passage is a requirement of the FERC license and included in the schedule for "required" items to be completed for the Pepperell Hydro Dam. Fish passage will require strict review and approval by Massachusetts NHESP for the species of fish that could potentially pass through the dam area.

<sup>137</sup> Note: The Upper Missisquoi and Trout Rivers, Vermont's only Wild and Scenic River, answered the Frequently Asked Question: "Will designation result in increased tourism or recreational use of the rivers? Not significantly. Tourism and recreational use on other rivers in the Wild and Scenic System have not seen dramatic increases in either tourism or recreational use attributed to Wild and Scenic designation. The degree to which such traffic increases largely depends on the extent to which the riverfront communities choose to promote Wild and Scenic designation." <a href="https://docs.wixstatic.com/ugd/7dcf17">https://docs.wixstatic.com/ugd/7dcf17</a> 83502e6926c84f05803f574a7ebec36b.pdf.

#### **C: BOATING USE**

GOAL C.1: Preserve and enhance opportunities for boating.

OBJECTIVE: Provide and maintain public boating access.

- Maintain existing access for boaters Maintain the current appropriate public access sites for boaters.
- Facilitate private access Secure continued public use through formal agreements with private landowners at informal boat launches regularly used by the public.
- Support new access points Support creation of additional appropriate public access sites for canoe and kayak users, including those planned for the Pepperell Dam.<sup>138</sup>
- Involve Public Access Board Identify appropriate areas for additional car-top public access utilizing the Massachusetts Public Access Board (PAB) staff and criteria<sup>139</sup> for potential car-top sites, if determined that such are needed.
- Set site standards When new river access sites are desired, first develop criteria for siting such riverside public recreation areas.
- Support handicapped access Support development of appropriate handicapped accessible sites.

- Consider boat access with road projects Consider requiring provisions for appropriate public access when bridges or culverts (especially on state roads) are upgraded.
- Support water-based recreation Encourage the planning of water-based recreational opportunities. Encourage "blue (water) trails" and their canoe access sites, where appropriate (for example, Pellechia launch site).
- Improve parking and signage Encourage adequate parking and signage at existing and new sites, notably at Petapawag launch site.
- Improve boating passage Improve rivers for safe boating passage given large woody material obstructions while maintaining habitat by obtaining input and state approvals from Massachusetts Natural Heritage and Endangered Species Program (Massachusetts NHESP) and Massachusetts Division of Fisheries and Wildlife.<sup>141</sup>
- Evaluate woody material Utilize a recreational and ecological evaluation documentation process to consider alteration of woody material blocking boat passage under summer conditions similar to that used in 2015 by the Lamprey River Watershed Association, see <a href="https://www.lampreyriver.org/UploadedFiles/Files/woody\_obstacles\_report.pdf">www.lampreyriver.org/UploadedFiles/Files/woody\_obstacles\_report.pdf</a>.
- Maintain stream flows Maintain stream flow to enhance recreational and scenic qualities, while accommodating demands for water supply, waste assimilation, commercial,

<sup>138</sup> Pepperell Hydro, LLC. "Recreation Plan for Pepperell Hydroelectric Project," prepared by Kleinschmidt (June 2017).


<sup>139</sup> PAB's criteria are: site must be publically owned; demonstrated recreational need for the project; safe access into and out of the water; potential for adequate parking; a responsive municipal managing authority to maintain the site; and, consistency with the mission of the Massachusetts Division of Fish and Wildlife.

<sup>140</sup> A recently created and close-by "blue trail" is on the North Nashua River in Lancaster, Massachusetts.

<sup>141</sup> Consult MassWildlife's "Trees, Paddlers and Wildlife-Safeguarding Ecological and Recreational Values on the River" and/ or New Hampshire DES's Fact sheet "Managing Large Woody Material in Rivers and Streams". https://www.des.nh.gov/organization/commissioner/pip/factsheets/rl/documents/rl-21.pdf. Here a key take-away is: "If the large woody material is not a threat to human health, human safety, or river integrity: Let the Sleeping Log Lie." Large woody material provides habitat, improves water quality, supports invertebrate life cycles, creates physical complexity and stabilizes banks and bed so there have been concerns about clearing such from the rivers.

industrial, and agricultural uses.

- Regard speed limits Re-evaluate appropriate speed limits for the Pepperell Pond area of the Nashua River. Speeding motorboats can conflict with non-motorized uses on the river and can cause bank erosion due to large wakes. Post speed limits as appropriate (see <a href="https://www.mass.gov/orgs/boat-and-recreation-vehicle-safety-bureau">www.mass.gov/orgs/boat-and-recreation-vehicle-safety-bureau</a>).
- Encourage clean boating Educate boaters to make sure boat hulls are clean before putting in as a way to limit the spread of aquatic invasive "hitchhikers" (see <a href="http://stopaquatichitchhikers.org/">http://stopaquatichitchhikers.org/</a>). Keep aquatic invasives to a threshold below that which may impede boating, for example at Pepperell Pond.
- Publicize canoe guide Publicize NRWA's 2017 Canoe and Kayak Guide to encourage boaters to select trips compatible with their skill level. Update as appropriate. Consider smartphone app of this guide.
- Work with paddling groups Interface and coordinate with regional paddling groups such as the Boston, Worcester, and New Hampshire Appalachian Mountain Club (AMC) chapters, which organize numerous trips on the Nashua River and occasionally the Squannacook and Nissitissit Rivers.



Front cover of NRWA's 2017 Canoe and Kayak Guide.

#### **D: SWIMMING USE**

**GOAL D.1:** Provide opportunities for safe swimming in our rivers.

OBJECTIVE: Be attentive to both river and riverbank conditions in evaluation of swimming opportunities.

- Confront bacterial pollution Look for opportunities to reduce or eliminate sources of bacterial contamination and pollution so that swimming is safe in the three rivers, such as stormwater controls where appropriate and where sanctioned. Determine such possible non-point pollution sources through monthly water quality sampling/monitoring, or more frequent targeted sampling if funding allows.
- Provide health warnings Educate public about public health threats regarding swimming within several days after intensive rainstorms. Alert the public through social media when bacteria levels at water monitoring sites have been exceeded for safe swimming or boating (primary and secondary contact recreation, respectively).
- Consider a warning system Consider designing an on-line regularly updated "flagging" system to alert swimmers of any immediate water quality threats that would make primary contact with the water unadvisable in those public areas most frequently used for swimming.
- Monitor and address high use areas Monitor most heavily used swimming areas to minimize or repair erosion problems on steep sandy banks (for example, notably at Black Rock in Townsend and Bertozzi Conservation Area in West Groton) where appropriate and where sanctioned. Guide pedestrian access to such sites onto paths that are least destructive.
- **Increase public access** Increase public access to the rivers where appropriate and where

- sanctioned while protecting the riparian integrity and the surrounding river environment.
- Consider Harbor Pond restoration Consider restoring Harbor Pond in Townsend, which is heavily eutrophied and filling in, due to sediment transport,142 to a level that supports increased recreational use, possibly including swimming where appropriate and where sanctioned.



Good water quality is important for recreation. Youth enjoying the Nashua River. Photo: Gaynor Bigelbach.

#### **E: REGIONAL TRAIL SYSTEM**

GOAL E.1: Maintain and enhance regional trail systems.

**OBJECTIVE:** Provide opportunities for hikers and walkers along the rivers and on inter-connecting trails.

- Promote trail upkeep and signage Encourage maintenance of existing trails and signage; add additional signage as appropriate.
- Work with volunteer groups Increase access

- to existing trails and provide information for trail users143 via coordination with local trail committees, such as those in Groton and Shirley, and reliance on local volunteers and aspiring Eagle Scouts as in Pepperell.
- Practice trail stewardship Increase monitoring and maintenance of rail trails—notably the existing Nashua River Rail Trail, the soon-to-be constructed Squannacook River Rail Trail, and the undeveloped riverside trails along the Nissitissit River in Pepperell, Massachusetts (these trails are owned by DFW, which has strict regulations for trail maintenance) and in Hollis and Brookline, New Hampshire—as well as other pedestrian-only river access areas. Be attentive to minimizing littering, parking problems, all-terrain-vehicle (ATV) abuses, vandalism, and trespassing on adjacent private lands. Encourage "Adopt-a-Trail"-style projects. For example, the Town of Pepperell has a volunteer-based trail monitoring and maintenance program for town-owned trails available on its Conservation Commission website (see: www.town.pepperell.ma.us/172/Trail-Monitoring-and-Maintenance-Program).
- Teach multi-use principles Help users of the various trails learn how to safely navigate multiple types of concurrent use, for example horses, pedestrians, and cyclists simultaneously using the rail trails. Help users identify trails appropriate to their form of recreation, e.g., bicyclists on Nashua River Rail trail; fishing access trails along the rivers; and a canoe portage along the Nashua River Rail Trail in Pepperell.
- Publish trail guides Develop riverside trails guide books or maps, both print and on-line, for the public to encourage trail use and assist

<sup>142</sup> Sediment transport is the movement of solid particles (sediment), typically due to a combination of gravity acting on the sediment, and/or the movement of the fluid in which the sediment is entrained. (Wikipedia)

<sup>143</sup> Nashoba Conservation Trust (NCT) and Town of Pepperell, together, created a trail guide with details about 16 properties including land protection history (donation, purchase, etc.), details/GPS location of the parking for the property, flora, and fauna. The free guide can be downloaded from the Pepperell and NCT websites and is available in iBooks.

in exploration of such trails<sup>144</sup>. Support and promote regional community trail mapping<sup>145</sup> such as done by Montachusett Regional Planning Commission.

- Promote regional trail system Promote additional use of trail easements and linkages to further extend existing formal<sup>146</sup> regional trail system for passive recreational use.
- Look for ways to add to rail trails Explore opportunities for extending/connecting rail trails (in all directions) for multi-uses and accessibility, while maintaining wildlife habitat.
- **Support regional trail groups** Encourage the work of regional trails groups such as Montachusett Regional Trails Coalition (see: www. facebook.com/MontachusettTrails).
- Stay informed about Thoreau Trail Follow development of potential "Thoreau Trail" proposed by Freedom's Way Heritage Association (FWHA) that would cross the Nashua River on its 50+ mile course connecting Walden Pond and Wachusett Mountain.
- Encourage universal accessibility Encourage Americans with Disabilities Act (ADA) accessible trails and wildlife viewing areas where feasible.
- Consider trails in town planning Update municipal by-laws to include trails and greenways as part of site development process.
   Encourage inter-municipal planning of trails

and greenways to encourage cross-regional linkages. There are many opportunities to link trails including at river crossing sites on rail trails.



Participants on public hike along Keyes Trail besides the Nissitissit River in Brookline and Hollis, NH during outreach phase of our study, spring 2018. Photo: LeeAnn Wolff.



The Montachusett Regional Trails Coalition, founded in 2012, promotes and supports the development of an interconnected trail system in the Montachusett region.

<sup>144</sup> For one such example see: www.americantrails.org/NRTDatabase/trailDocuments/3846\_QuinebaugRiverPaddleGuide2012a.pdf.

<sup>145</sup> www.mrpc.org/home/pages/community-trail-maps.

<sup>146</sup> Formal trails are those on existing protected lands: governmental or private (i.e., land trust holdings or registered Conservation Easements) versus informal trails. Many towns have the following "Trail Use Disclaimer: It is the personal responsibility of the trail user to verify that the trail is designated for the specific use of interest. Respect property owners' rights. Conservation areas are generally open to hunting in accordance the Massachusetts law, unless POSTED otherwise. Be aware of hunting seasons and regulations. ATV use is generally not permitted in municipal conservation areas." (www.shirley-ma.gov/sites/shirleyma/files/uploads/trails.pdf) Additionally, note that Massachusetts DFG has a policy of minimizing walking trails.

#### F: THE RECREATIONAL ACTIVITIES

**GOAL F.1:** Encourage other recreational activities as appropriate.

OBJECTIVE: Be responsive to an existing and evolving variety of recreational interests.

- Formalize pet policies Clarify appropriate recreational areas for dog owners. Reinforce or create pet waste ordinances (pooper-scooper laws) and restrictions on illegal dumping, such as at Groton Place informal "dog park" along the Nashua River, or otherwise secure and maintain pet waste disposal containers.
- Consider deer population management Conduct browse studies to determine where
  deer overpopulation is occurring. Encourage
  deer hunting where setbacks allow to reduce
  overpopulations that impact wildlife habitat and
  which also lead to increased tick numbers and
  result in increased cases of Lyme disease and
  other tick-borne illnesses in humans. Consider
  developing town-specific Deer Management
  Plans to control exploding deer populations
  unchecked by other predators since deer are the
  primary vector for such diseases.
- Engage public in nature-focused wildlife viewing and events Encourage continued public support and participation in: a) the annual Groton-Oxbow National Wildlife Refuge Circle's "Christmas Bird Count", ongoing since 2000); b) "Big Night": early spring first mass amphibian movement activities; and c) local turtle protection happenings. Encourage development of "wildlife viewing and photography platforms" where appropriate.

Note: See Mass Audubon Society's "Nashua River Watershed Important Bird Area (IBA) Site", www.massaudubon.org/our-conservation-work/wildlife-research-conservation/state-wide-bird-monitoring/massachusetts-important-bird-areas-iba/important-bird-area-sites/nashua-river-watershed.



Birding events at the Surrenden Farm fields in Groton, MA are a popular recreational activity. Photo: Pam Gilfillan.



Wildlife viewing on the Nashua River. Photo: Al Futterman.

GOAL F.2: Maintain contact with the public regarding their enjoyment of the rivers.

OBJECTIVE: Inform the public and be informed.

- Publicize Wild and Scenic River program Provide Wild and Scenic River program information at community events, fairs, canoe races,
  fishing events, and other public gatherings.
- Host a Wild and Scenic River event Consider developing a signature event, which would annually help further inform the public on the value of the rivers, their outstanding resources, the value of their designation as Wild and Scenic Rivers, and opportunities to engage in stewardship activities.
- Watch future trends Track new types of recreational activities and equipment that cannot be foreseen in the future such as drone aircrafts emerging today -- to make sure they are compatible with managing and protecting our rivers' ORRVs.
- Study economic benefits of recreation Consider analyzing the economic benefits of recreation in the proposed designated area, possibly in partnership with the Freedom's Way Heritage Association, the regional planning commissions, or others.



Mural depicting multiple uses of the Nashua River Rail Trail near the Trail in Groton, MA. Photo: NRWA Archives.

#### **G: SCENIC VALUES**

GOAL G.1: Protect scenic views related to our rivers.

OBJECTIVE: Recognize the importance of views from the rivers and help preserve them.

- **Protect viewshed** Encourage protection of traditional New England landscape patterns and scenic visual resources such as the viewshed across the Nashua River valley from the vicinity of Fruitlands Museum. This may include, for example, concerns regarding steep slopes, building heights, and outdoor lighting.<sup>147</sup>
- Protect traditional New England landscape patterns - Support resource-based economic activities—"working landscapes"—including sustainable farming, forestry, and ecotourism.
- Assess exceptional views Consider conducting a formal scenic assessment of exceptional views (such as National Park Service's "Visual

<sup>147</sup> A reference/example of Devens Viewshed Overlay District containing regulations to limit the visual impact of new development on the Prospect Hill Overlook can be found at <a href="https://www.devensec.com/rules-regs/decregs304.html">www.devensec.com/rules-regs/decregs304.html</a> - see Section (8)(i) . Also, see <a href="https://www.nashobavalleyvoice.com/groton">www.nashobavalleyvoice.com/groton</a> news/ci 31402152/at-devens-planners-must-consider-view-business-builds.



Plein air painting at Fruitlands Museum in Harvard, MA. Photo: www.fruitlands.thetrustees.org.

Resource Inventory")148 to identify resources in need of protection that also include views from on the rivers toward undeveloped shoreline banks as the forested corridor or greenway is a much appreciated aesthetic resource.


Consider aesthetics in management plans -Pay special attention as relates to aesthetics, in addition to forest health, when first drafting Forest Management Plans on Massachusetts public lands along the rivers. 149 The natural, "wild" appearance of the greenways as one recreates on the river is a key component of the special enjoyment the public derives on these rivers.

• Adopt scenic river provisions - Encourage municipalities to adopt and enforce "Scenic River Protection" type bylaws (similar to Townsend's Squannacook River Protection bylaw and, at the Massachusetts state level, the Squannacook and Nissitissit Rivers Sanctuary Act passed in 1975).

<sup>148</sup> www.ncptt.nps.gov/blog/nps-visual-resource-protection/.

<sup>149</sup> There is no requirement that public lands in New Hampshire have a Forest Management Plan.

### **ORRV Category: Historical and Cultural Resources**



Squannacook River at Townsend Harbor Dam in West Townsend, MA. Photo: William Rideout.

The historic significance of our rivers in the landscape—and in the relationship of people to the landscape—is evident across the centuries. Our outstandingly remarkable resource values in the Historical and Cultural category range from sites and buildings to nationally noteworthy social experiments. The "Rivers as Corridors" Chapter details the influence of early conservationists, and this chapter shines a spotlight on "The Marion Stoddart Story." The arc of historical significance that we are tracing starts with the early settlers along the rivers.

Early Settlers. The rivers' abundant food sources and their usefulness for travel made them important to Native Americans, whose presence has been documented by numerous investigations of stream-side archaeological sites. One such site suggests a large semi-permanent Nashaway village just south of the Meeting of the Waters, where the North and South Branch of the Nashua join. A second example is a native encampment along the Nashua River in Pepperell (the "Reedy Meadow Brook" site), near its confluence with the Nissitissit River, which is considered a major prehistoric resource.

Nipmuc groups, who called the area Petapawag or a "swampy place," occupied Groton for many thousands of years. The many wetlands of Groton have played a big part in all of the town's history, from the earliest settlers many millennia ago to the most recent decades. Wetlands and rivers have served as transportation corridors, life-sustaining sources of drinking water for people, plants, and animals, as well as sources of power and places for recreation.

The locations and types of wetlands spread across Groton have influenced how the town has developed and continue to be important to the different themes that make up Groton. The interpretive themes presented in the following section refer back to the role of water and its influence on history within the town.<sup>150</sup>

It has been suggested that the region's geography resulted in unique human settlement patterns. Former Archaeological Curator of Fruitlands Museum, Michael Volmar, described the extensive, 1,000+ acre freshwater estuary at the present Oxbow National Wildlife Refuge as being communally used for hunting and gathering by Native Americans. The natural resources—including seasonal shad, salmon, and alewife fish runs—were so abundant as to be a place where different bands could utilize such without concern for the usual territorial boundaries.

While evidence of some settlements has been found, one might have expected more. Local history buffs have pondered if "the lack of settlements was because



Beaver lodges abound in the Oxbow National Wildlife Refuge. Photo: Mary Marro.

In 1653, the first grant to buy land for a town—Lancaster—was along the Nashua River from the Nipmuck Tribe, known as the "fresh water people."

the Native Americans considered the area sacred. This was their prime hunting ground so they took special care to protect it and keep it wild, [thus] settlements would have degraded it."151 There is a high probability of potential Native American archaeologic sites in our area that have not yet been identified, according to the Massachusetts Historical Commission (MHC) and local professional historian Michael Roberts of Timelines, Inc. 152

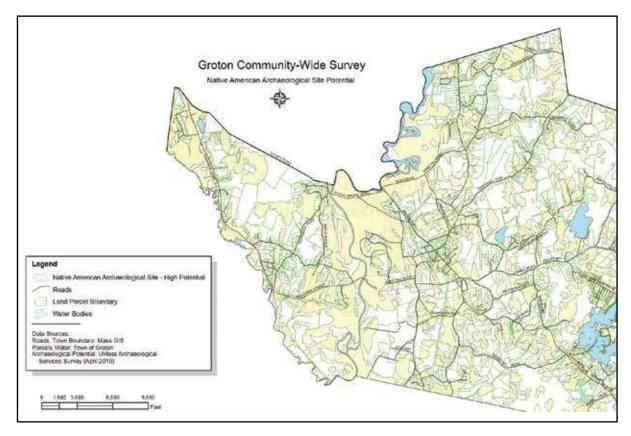
There is one confirmed Native American Graves Protection and Repatriation Act (NAGPRA) site in the Lake Potanipo area of Brookline, which was found when the ice harvesting facility (Fresh Pond Ice Company) was being constructed in 1905. The remains went through a NAGPRA review managed by Harvard University, and the remains were returned to the Abenaki native tribes in 2001.

Due to the presence of prime agricultural soils in the large floodplains along the banks of the river, there is a longterm agricultural history. Agrarian history dates back to the prehistoric Late Woodland Period. Native Americans burned the land to keep it open, which made it attractive to European settlers who arrived in the 17th century.

<sup>150</sup> University of Massachusetts, "Groton Community-Wide Archaeological Reconnaissance Survey," (March 2011), page 32.

<sup>151</sup> Robert Pine, Director of Environmental Planning and Engineering at Pine and Swallow Environmental in Groton, Massachusetts, personal communication, September 6, 2017.

<sup>152 &</sup>quot;It is expected that the town [Groton] includes large Native American sites that would have spanned many millennia. Petapawag [Ameri-Indian (Nipmuc) place-name for present-day Groton] would have been attractive to such early settlers, as it is located along one of the area's major rivers, and it is considered likely that such sites exist in the town. One or more of these sites may contain evidence of Paleoindian occupation that has not yet been recognized, or has been lost." ("Groton Community-wide Archaeological Reconnaissance Survey," pages 35-6) There is one other pre-historic site located just across the Squannacook River from Groton, the "Herfco Knoll" site, referenced on page 43 of this same Survey.



Map of "Native American Archaeological Site Potential" from Groton Community-wide Archaeological Reconnaissance Survey.

#### First Towns, Trading Posts, and Mills. Lan-

caster was one of the first inland towns established in Colonial America; a Native American trading post was set up near the Nashua River in 1643. Soon after, other European settlers followed to farm the rich soils of the Nashua Valley and, in time, the Squannacook Valley. Originally, it was "first begun for love of the Indians' trade, but since the fertility of the soil and pleasantness of the river hath invited many more."<sup>153</sup>

In 1653, the first grant to buy land for a town— Lancaster—was along the Nashua River from the Nipmuck Tribe, known as the "fresh water people." This tribe was associated with the Nashua, or the Nashaway, the "river with the beautiful pebbled bottom." Over time, the Native Americans did not



relinquish this land readily and there were many struggles. Mary Rowlandson wrote the first book written by a woman in America, A Narrative of the Captivity and Restoration of Mrs. Mary Rowlandson, records her experience in 1676 as an "Indian" captive taken from Lancaster to Canada.

By the 1770s, Lancaster<sup>154</sup> was the wealthiest agricultural town in the area, largely as a result of

<sup>153</sup> Massachusetts Historical Commission, Historic and Archaeological Resources of Central Massachusetts, (1985), page 62.

<sup>154</sup> The town of Lancaster was officially incorporated in 1653 as "Lancaster on the Nashua," summarizing the importance of that water resource to the citizens. See Town of Lancaster's town seal.

the productive lands of the "Nashua interval," the low-lying, rich bottom lands along the river. Similarly, Ash Swamp, the headwaters of the Squannacook River in Townsend, would become a "highly prized meadowland in colonial times, adjoining lowlands still in agriculture."155

The Nashua River served as barrier to westward settlement for 100 years after the European settlers arrived. A monument near the river in Pepperell marks the site of the last attack by Native Americans in the area in 1745.

In Townsend, a sawmill was established at the Harbor in 1733, and a gristmill was added shortly thereafter. In Ayer, circa 1770, a grist and sawmill (Pierce's) was built on Nonacoicus Brook, a tributary to the Nashua River in Ayer. Other early mills include a 1739 clothier mill on the Squannacook River (present day "Cooperage").

Fessenden Mill, on the Squannacook River, at the precursor site of present Sterilite Corporation, consumed 25,000 board feet of lumber daily in the making of barrels. At its heyday, ~1900-1929, the factory employed about 300 people; it closed in 1960. In 1875, Townsend had 11 barrel factories. Townsend's present state forest once belonged to Fessenden's; the land was sold to the state after the devastating fire of 1927, which rendered it useless as a source of material for that barrel factory. 156

The Petapawag Canoe Launch in Groton is situated on another Native American settlement site. The same spot was later a trading post and witnessed an early 17th century skirmish between English settlers and Native Americans. Another trading post in the vicinity dates back to 1656, where the owner John Tinker would use the river to transport goods from his home upriver in Lancaster. Groton's first European settlement was located in the nearby J. Harry Rich State Forest, and numerous cellar holes remain from that time. The old stagecoach road from



The Petapawag Boat Launch on Nashua River in Groton, MA. Photo: Cindy Knox Photography.

Boston to Keene, New Hampshire ran through the forest to a ford in the river at the present site of the Route 119 Bridge known as the "Stoney Fordway" or "Stoney-wading-place."


The first settlement of Groton by European Americans was heavily shaped by the water resources of Petapawag. The rivers were used for travel. The wetlands were filled with abundant flora and fauna, and the many wetlands frequently flooded nearby plains, richly fertilizing the soils. This initial European American settlement was also influenced by their predecessors, the Nashaway Nipmuc. In the same way that the primary transportation route was along the Nashua River for the Nipmuc, the first reported permanent settlement was situated on the Nashua River. This first settlement was a trading house established in 1656 to conduct business with the Nipmuc. The trading post focused on commerce in furs. Around 1655 the trading post was operated by John Tinker (Michael Roberts, 2010), and was situated at the

<sup>155</sup> NRWA "Squannacook River Protection Plan," 1984, reprinted November 4, 1996, page 33.

<sup>156</sup> Ibid, pages 41-42.



Historic postcard: Hollingsworth and Vose Paper Mill in Groton, MA on Squannacook River. Image: Elizabeth Ainsley Campbell postcard collection.

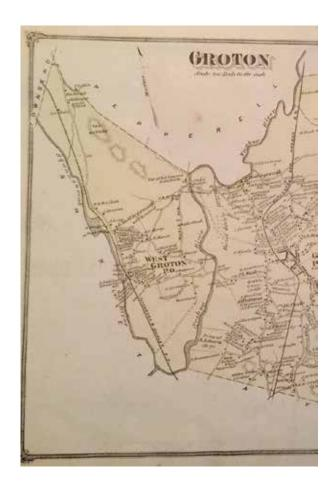


Historic postcard: "The River and the Falls" showing Babbitasset Falls in Pepperell, MA. This is now the site of the Pepperell Dam. Image: Elizabeth Ainsley Campbell postcard collection.

confluence of Nod Brook and the Nashua River. Settlers and their families soon followed the first traders, drawn by the environmental diversity, with freshwater resources for fishing, and fertile soils for farming. The trading post evolved into an early seventeenth century frontier European American settlement.... [A] second main settlement cluster developed in West Groton. Situated advantageously within a "V" formed by the Nashua and the Squannacook Rivers, West Groton arose as a late industrial period New England mill village. 157

The Nashua River provided the original impetus for Pepperell's growth, when in 1730 a gristmill was established at Babbitasset Falls, site of the present dam. Paper mills operated continuously at this site from 1835 to 2002. Today, the run of the river Pepperell Dam is used to generate hydropower.

Regarding another mill, in 1843 the Hollingsworth brothers of Groton were granted a patent for manufacture of paper. In 1846, their mill on the Squannacook River in West Groton burned and was rebuilt. In 1881, Zachary Hollingsworth formed a partnership with Charles Vose. By 1955, the West Groton division of the international Hollingsworth and Vose Co. manufactured approximately 25 tons



1875 "Beers Atlas" map of West Groton, MA.

<sup>157</sup> Groton Community-wide Archaeological Reconnaissance Survey, pages 48 and 50.



Historic Fitch's Bridge in Groton, MA, originally built in 1898, is shown here prior to being demolished in 2013 and replaced with a pedestrian-only bridge. Photo: Olin Lathrop.

per day of specialized industrial paper. The mill has remained in continuous operation since 1852.

It is interesting to note that many of the tributaries to our rivers also have historic mill sites; for example, the site of the historic Shoe Shank Mill on the North Nashua River.

The site of the first bridge in Groton to span the Nashua River in 1725 is near the current Fitch's Bridge. 158 It carried the old county road, one of the oldest westward trails, leading to the then-wilderness of New York. In 2013, the Town of Groton voted overwhelmingly to expend a considerable sum of municipal funds to restore this historic bridge for pedestrian use.

The area where the Ayer Ice House Dam (presently Ice House Partners, aka Grady Research) is located includes the site beside the Old Shirley Road where hydropower was first used in 1790. The area was purchased in 1871 by Mr. William Mitchell to open a wool shoddy mill. His new company would take inferior wool remnants and turn them into affordable wool clothing. In 1873, the profitable facility burnt down. Even though he only had the company for two years, the area has always been referred to as "Mitchellville."



Current Fitch's Bridge in Groton, MA. This pedestrian-only bridge connects over 100 miles of trails that had been bisected by the Nashua River. Photo: www.freedomsway.org.

There have been other businesses at that location that also used the water power provided by the Nashua River. In 1906, a power plant there was used by the Fitchburg and Leominster Street Railway. They would provide trolley service from Ayer to as far away as Fitchburg, Leominster, and Lunenburg, and their electricity powered Whalom Park. After it was retired as a trolley system power station, it was purchased in 1933 by Mr. Michael Horgan, who used the facilities to generate his own power to make ice. 159

**National Noteworthy Social Experiments** and Efforts. Three social undertakings are particularly noteworthy. Fruitlands Museum, a regional resource situated on 210 acres in Harvard, abuts the Oxbow National Wildlife Refuge. It includes the Fruitlands Farmhouse, a National Historic Landmark built in 1826 and home to Bronson Alcott's utopian experiment in agriculture and intellectual

A Historic District and its buildings along the Squannacook River in Townsend Harbor includes The Cooperage originally built in 1733 as a mill to saw boards.

<sup>158</sup> Ibid, Groton Community-wide Archaeological Reconnaissance Survey, page 82.

<sup>159</sup> Barry Schwarzel, Ayer Historical Commission, personal communication on November 8, 2017.

living in 1843. While short-lived, the experiment was influential in the Transcendentalist movement. Second, a Shaker Village existed along Nashua River in Shirley from the late 1700s to the early 1900s. Third, a Historic District along the Squannacook River in Townsend Harbor is known as a "safe harbor" due to the local Abolitionists who participated in the Underground Railroad network. The Conant House, reputed to be the oldest house in Townsend, is also reputed to be a "safe house." Another source indicates that the name "Harbor" derives from the earliest days of the colonial settlement, when four fortified garrison houses were located in the area to provide refuge during Native American attacks. <sup>160</sup>

#### Historic Properties, Districts, and Army Camps.


Harvard has three properties that are listed in the National Register of Historic Places: Fruitlands Museum (which is also a National Historic Landmark), Still River Baptist Church, and the Fiske Warren House, now part of Saint Benedict's Abbey abutting the Nashua River. There are four National Register Districts: Vicksburg Square at Fort Devens, Fruitlands Museum, Harvard Center, and Shaker Village.



Historic postcard: "Fruitlands: The Home of the Alcotts, Harvard, Mass." Image: Elizabeth Ainsley Campbell postcard collection.



Historic postcard: "Air View of Barracks at Fort Devens, Mass" with the Nashua River in the background.



Back of previous historic postcard of Barracks at Fort Devens, Mass.

Harvard has two local historic districts, Harvard Center and Shaker Village. Another National Register District is the Shirley Shaker Village (now part of Massachusetts Department of Corrections MCI-Shirley) near the banks of the Nashua River. Shirley was named "the Most Historic Small Town in the Nation." Devens has a Fort Devens Historic District and 89 properties listed on the National Register of Historic Places, four historic archaeological sites, and one prehistoric archaeological site.

A highlight of mid-19<sup>th</sup> century cultural history in our area is the former Civil War Camp called "Camp Stevens." It was built on the banks of the Nashua River along a stretch of the old Fitchburg Road. (The KTR European Motor Sports business occupies the

<sup>160</sup> See the Townsend Historical Society at www.townsendhistoricalsociety.org/ths.html.

<sup>161</sup> Shirley Historical Society, "Most Historic Small Town in the Nation" at www.shirleyhistory.org/mosthistoric.htm.




Senator Edward Kennedy at the public dedication in 1994 of conveyance of additional lands to the Oxbow National Wildlife Refuge from the North and Main Posts of Fort Devens. Photo: NRWA Archives.

old camp property today.) A memorial on the property commemorates the 950 men who served there and in the 53rd Regiment Massachusetts Volunteer Infantry. On November 2, 2013, the memorial was re-dedicated, following extensive work funded by the town of Ayer and a grant from the Massachusetts Sesquicentennial Committee to improve the site and allow easier access to the memorial.

A related component of 20th century cultural history is that parts of Ayer, Harvard, Lancaster, and Shirley were chosen as US Army Post Fort "Camp" Devens during World War I, where over 100,000 soldiers trained. It was substantially expanded during World War II to approximately 5,220 acres to become the largest military installation in New England. Notoriously, Fort Devens was the epi-center of the 1918 Influenza Pandemic. A Fort Devens Museum (incorporated in 2001) is dedicated to preserving the history of Camp Devens and Fort Devens. 162

While Fort Devens was active, the US Government conducted many studies of Devens and the surrounding region; indeed, Plow Shop Pond in Ayer is considered one of the most well-documented ponds




Historic postcard: Fresh Pond Ice Co. on Lake Potanipo in Brookline, NH.



Historic photo: Workers harvesting ice blocks at Fresh Pond Ice Co. on Lake Potanipo (source of the Nissitissit River) in Brookline, NH. Photo: www.brooklineicebreakers.com/brookline-history-tour/fresh-pond-ice-company.

Devens, sited on the Nashua River, has a Fort Devens Historic District and 89 properties listed on the National Register of Historic Places, 4 historical archaeological sites, and 1 prehistoric archaeological site. Devens also has a Fort Devens Historical Museum.

<sup>162</sup> See www.fortdevensmuseum.org.







Left: Marion Stoddart speaking to the public. Photo: NRWA Archives.

Middle: Historic photo of Marion Stoddart's sons holding their noses while standing beside "Hold Your Nose: Nashua River Ahead" hand-made sign. The smell of the river for some distance from its shores was described as obnoxious. At its most polluted the Nashua River reduced the value of abutting and close-by real estate. Photo: NRWA Archives.

Right: Historic newspaper clipping titled "Polluted Nashua One Large Cesspool: Area Paper Mills Use River as Sewer" and captioned "Mrs. Hugh Stoddart of Groton, leader of drive to clean Nashua River." Photo: NRWA Archives.

in the country. 163 According to Mass Development, the US Army has spent approximately \$160 Million to date in the environmental clean-up of Fort Devens. The Army base closed in the mid-1990s, leading to the expansion of Oxbow National Wildlife Refuge, which was initially established in 1974, through a number of land transfers from the Department of Defense to the US Fish and Wildlife Service. The Service acquired the Watt Farm, an additional 120 acres in the Town of Harvard in 2001.

Railroads. Interestingly, in 1846 the Nashua River valley became a railroad corridor to New Hampshire from Ayer and Worcester. Similarly, in 1847, the Peterborough and Shirley Branch Railroad was



Prior to 1900 a railroad brought ice from the Fresh Pond Ice Company at Lake Potanipo in Brookline, New Hampshire to Boston, Massachusetts.

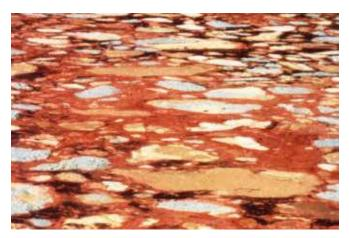
opened through the Squannacook River corridor; thus, Ayer became the center of both south-to-north and east-to-west rail line. Additionally, since these railroads no longer operate, the Nashua River Rail Trail was built in 2002 and the Squannacook River Rail Trail will probably be completed in 2019.

Area Paper Mills Use River as Sewer

Just prior to 1900, a railroad from Massachusetts to Milford, New Hampshire was built along the Nissitissit River over which, in the days before refrigeration, two daily shipments of ice were transported by the Fresh Pond Ice Company from Lake Potanipo in Brookline, New Hampshire to Boston for transport by clippers to such faraway places as Hawaii and India.

"The Marion Stoddart Story" of River **Restoration.** As described in Chapter 3 "The Rivers as Corridors," our area has a considerable history of having produced notable early conservationists including Benton MacKaye, William Wharton, Ellen Swallow Richards, Jeffrey P. Smith, and others. Each of these persons was influenced by this

<sup>163</sup> Ayer, Massachusetts, "Ayer Open Space and Recreation Plan" (2015).



Historic photo of paper sludge and colored dye in North Nashua River in the 1960s. Photo: NRWA Archives.

"The Marion Stoddart Story" of River Restoration has garnered international recognition, served as a model to groups across the country, and inspired countless individuals.

region's natural resources and took steps to conserve such. Marion Stoddart, who moved to Groton in the 1960s, is renowned for her conservation efforts.

In the 1960s when there were no laws against dumping pollutants into waterways, a group of concerned citizens set out to restore the Nashua River, one of the nation's ten most polluted rivers. They dared to envision the unthinkable: "sparkling blue water with a ribbon of green along its banks." They advocated for a revitalized river corridor that would be safe for people and wildlife alike. Led by Marion Stoddart, they galvanized the attention of towns, government agencies, businesses, and other residents—and soon all joined in pursuing the ambitious restoration goal.<sup>164</sup>

Although the Nashua River is thought to be a native word for "river with a clear- or pebbled-bottom,"




Historic photo of paper mill sludge in North Nashua River and hanging from trees in the 1960s. Photo: NRWA Archives.

by the 1960s its recovery seemed an impossible task as the river—known locally as the "Nauseous River" because of its awful smell—was all but biologically dead. One could smell the river from more than a mile away, riparian real estate was worthless, it notoriously ran various colors from dyes dumped into the river by the paper mills, and the only wildlife were rats and sludge worms. Sludge banks along the Nashua exceeded five-foot depth in places.

Visually, the Nashua is, in short, revolting. Sludge and scum fill the stream, and discoloration and turbidity resulting from paper mill discharges and other wastes can be found throughout most of the river's length. Fermentation bubbles are ubiquitous and obnoxious odors constitute a widespread nuisance. 165

<sup>164 &</sup>quot;How a Housewife Transformed an Open Sewer into a Swimmable River," Huffington Post, 7/07/2014 www.huffingtonpost.  $com/ellen-moyer-phd/nashua-river-transformed-\_b\_5552680.html.$ 

<sup>165</sup> Nashua River Watershed Association, "Plan for the Nashua River Watershed" (1972), page 40.



The now iconic "before and after" photos of the North Nashua River in Fitchburg, MA. Photos: NRWA Archives.

The river was so grossly polluted in 1969 that Fort Devens military personnel were warned to stay away from it. It was locally thought that if you fell into the river you should go to the hospital for inoculations. It had a "U" designation signifying "unsuitable," meaning its condition did not meet any of the existing water quality standards classifications. <sup>166</sup> Even the 1952 *Conservation Land Use Plan for the Town of Groton MA* stated "...the Nashua River and the lower end of the Squannacook River, are so badly polluted that they have little value to Groton for any purpose." <sup>167</sup>

In 1962, having rallied friends, neighbors, and local officials to work with her, Marion Stoddart and others formed the Nashua River Clean-up Committee. That Committee advocated for higher water quality standards for the river through the Massachusetts

Water Quality Standards established in 1967 (see Appendix B), and she even delivered a bottle of dirty river water to the then-Governor of Massachusetts, John A. Volpe. The Committee worked tirelessly for the passage of the federal Clean Water Act, solicited support for the clean-up from federal, state, and local government officials, engaged mill and other business owners in the cause, and educated citizens in every watershed town about the need to restore the river.

As the work of the Clean-up Committee progressed and drew more support, the decision was made to establish a non-profit environmental organization. In 1969, the Nashua River Watershed Association was formed. The Incorporators of the Association included community leaders from throughout the watershed, including Lee P. "Bill" Farnsworth, Benton MacKaye, Jeffrey P. Smith, William Wharton;

<sup>166 &</sup>quot;Class A waters were designated as sources of public water supply. Class B waters were designated for aquatic life, recreation (swimming and boating) and aesthetics. Class C waters were designated for indigenous aquatic life, limited recreation (boating) and aesthetics. Class D waters were designated for aesthetic enjoyment only." From Appendix C: Warren Kimball, History of Water Quality in the Nashua River and Tributaries.

<sup>167</sup> The Groton plan went on to say "There is not much that any town below the source of pollution can do to correct this condition beyond cooperation with the other towns affected, the industries concerned, and the State Department of public Health, which is working on the problem. We can make no recommendation other than the full cooperation of the town with the above agencies." 1952 Conservation Land Use Plan for the Town of Groton Massachusetts.



Nashua River Watershed Association (NRWA) Articles of Incorporation listing the names of the original NRWA incorporators, 1969; red arrows were added for illustration purposes. Image: NRWA Archives.

and, of course, Marion Stoddart. Marion's story has become the basis of the award-winning documentary Marion Stoddart: Work of 1000, which is described on the following pages.

"Changing values and attitudes, diligent enforcement of environmental laws and regulations, educational programs by schools and NGOs, the shift from manufacturing to service industries initiated the process of ecological recovery. The rate of recovery in the well-watered temperate climate of southern New England has been nothing short of remarkable."168

It took a quarter of a century to clean up a river that was "too thick to pour, too thin to plow." 169




Historic newspaper photo showing Senator Edward Kennedy, then -Mayor of Fitchburg Bill Flynn, and Marion Stoddart in 1960s (exact date unknown). It was through the involvement of the public and their elected officials that attention was brought to the plight of the river, which eventually resulted in its celebrated clean-up due in large part to the building of several wastewater treatment plants.

Today, a sparkling blue Nashua River runs from central Massachusetts to southern New Hampshire. It hosts many of the state's most popular fishing tournaments. Flora and fauna thrive in it, canoeists revel in it, and swimmers splash in some sections of it. It is now a nationally recognized example of river restoration. [See Appendix C: History of Water Quality, Warren Kimball.]

This inspiring story has been retold in A River Ran Wild: An Environmental History by Lynne Cherry, a children's non-fiction book first published in 1992, frequently used in school curriculums throughout the nation to address human effects on the environment, to show the changes of pollution throughout history, and to show how people in each period affected the Nashua River.

<sup>168</sup> Paul Barten et al., "Land Conservation, Restoration, and Stormwater Management for the Squannacook and Nissitissit River Watersheds, MA & NH," (2001)

<sup>169</sup> Nashua River Watershed Association, "Plan for the Nashua River Watershed" (1972), page ii.



Front cover of "A River Ran Wild" by Lynne Cherry.

Front cover of National Geographic magazine Special Edition titled: "Water: The Power, Promise, and Turmoil of North America's Fresh Water" which had a two-page spread of the now iconic "before and after" photos of the North Nashua River in Fitchburg, MA,

which was labeled "The Promise of Restoration."

In 1993, National Geographic magazine spotlighted the Nashua River's recovery in an article entitled "The Promise of Restoration: New Ideas, New Understanding, New Hope" in its special edition "The Power, Promise, and Turmoil of North America's Fresh Water." The article used dramatic "before and after" images of the North Nashua River, which continue to attract the most attention at the NRWA River Resource Center.

In 1987, the United Nations honored Marion Stoddart, naming her to the "Global 500 Roll of Honor." *National Geographic's* 2010 "Water: Messages of Hope for Earth's Most Precious Resource" contains an essay on the Nashua River clean-up by Marion Stoddart. Most recently, her story and that of the Nashua River were made into an independent, critically acclaimed documentary film, *Marion Stoddart: The Work of 1000*, 170 which speaks to a model for effective leadership, advocacy, grassroots organizing, and coalition building to achieve one's vision. Our locally celebrated natural resources are also a symbol of success.

The river's recovery has sparked recreational use at places like the Oxbow National Wildlife Refuge; J. Harry Rich State Forest; Townsend State Forest;



Kayaking on the Nashua River. Photo: Jim Kay.

the Bolton Flats, Squannacook River, and Nissitissit River Wildlife Management Areas; and the Groton and Shirley Town Forests, to name but some of the conserved lands abutting the rivers and protecting their shorelines.

<sup>170</sup> Susan Edwards and Dorie Clark, "Marion Stoddart: The Work of 1000" (2010). See Documentary Educational Resources at <a href="http://www.der.org/films/work-of-1000.html">http://www.der.org/films/work-of-1000.html</a>.



Marion Stoddart kayaking on the Nashua River. Photo: Nancy Ohringer.


# Some Key Findings on the Exemplary Status of Historical and Cultural Features

- The story of the Nashua River clean-up has merited international acclaim and has served as a model for watershed groups across the nation. The Nashua River, once one of the top ten most polluted rivers in the country, was revitalized due to the efforts of internationally recognized Marion Stoddart and others.
- The polluted "before" and revitalized "after" iconic photos of the North Nashua River instantly communicate this story, which has been recounted in the children's book *A River Ran Wild* by Lynne Cherry. The book has sold more than 1,000,000 copies and is often used in classroom curriculums.
- Marion Stoddart was recognized by the United Nations Environmental Program in 1987. The story of the clean-up was featured in *National Geographic* magazine.
- The story of the clean-up and Stoddart's role was documented in Susan Edward's award-winning film Marion Stoddart: Work of 1000, which has been shown in over two dozen film festivals across the country.
- Several notable early conservationists including Benton MacKaye, William P. Wharton, Ellen Swallow Richards, and Jeffrey P. Smith, among others, were influenced by this region's natural resources and took steps to conserve these resources.
- Parts of Ayer, Harvard, Lancaster, and Shirley were chosen as US Army Post Fort "Camp" Devens
  during World War I and expanded during World War II to ~5,220 acres to become the largest
  military installation in New England.
- Fruitlands Museum is a regional resource on 210 acres in Harvard that abuts Oxbow National Wildlife Refuge. The Museum includes the site of a former Transcendentalist community, Bronson Alcott's 1843 short-lived utopian experiment in agriculture and intellectual living.
- The Nashua, Squannacook, and Nissitissit Rivers are all included in the **federally- designated Freedom's Way National Heritage Area**. A few of the many outstanding resources acknowledged by this designation include: the site of a major prehistoric resource, a Nashaway village, by the Meeting of the Waters where the North and South Branch of the Nashua join, and a native encampment near the confluence of the Nashua and Nissitissit Rivers in Pepperell. In addition, the 1,000+ acre freshwater estuary at the present Oxbow National Wildlife Refuge is noteworthy as being so rich in natural resources as to be communally used for hunting and gathering by the indigenous Native Americans, irrespective of territorial boundaries.
- The first book written by a woman in America, A Narrative of the Captivity and Restoration of Mrs. Mary Rowlandson, records her experience as an "Indian" captive taken from Lancaster to Canada and later ransomed back home.
- The presence of **prime agricultural soils** in the large floodplains along the banks of the Nashua River were historically significant to the founding of the first colonial towns and are still heavily utilized to this day.

#### **Historical and Cultural Action Plan**



Historic postcard: "The Old Covered Bridge," the site of the current Chester Waterous Covered Bridge over the Nashua River in Pepperell, MA. On April 19, 1775 Prudence Wright led a group of Pepperell women to guard this bridge and captured a British spy. Image: Pepperell Historical Society.



Current Chester Waterous Covered Bridge over the Nashua River in Pepperell, MA. Photo: Jane Metzger.

#### A: REGIONAL CONSERVATION ETHIC

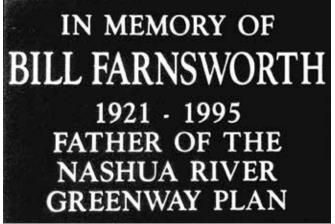
GOAL A.1: Celebrate the roles of influential conservationists inspired by the Nashua, Squannacook, and **Nissitissit Rivers.** 

**OBJECTIVE:** Deepen our understanding of local conservationists.

- Learn from the legacy of conservationists -Encourage further research into the lives, legacy, and impact of local conservationists Benton MacKaye, William Wharton, Jeffrey P. Smith, Lee P. "Bill" Farnsworth, Ellen Swallow Richards, Marion Stoddart, and others. (For more information on these notables, see Chapter 3 "The Rivers as Corridors".)
- Use their legacy to teach conservation -Encourage displays and programs that draw the public's attention to the work of these early conservationists and their connection to our region



Lee Pierce "Bill" Farnsworth (1921-1995), longtime Lancaster resident who initiated the Nashua River Study Committee in 1962.



GOAL A.2: Foster, stimulate, and support the next generation of conservationists.

## OBJECTIVE: Inspire youth stewardship.

- **Teach youth conservation** Develop and support programming that introduces youth to the concept of a conservation ethic and helps deepen their own conservation ethic.
- Teach watershed planning and management

   Work with local educational institutions
   within the Nashua River watershed and Squannacook and Nissitissit River sub-watersheds to incorporate watershed planning and management into existing school curriculums and activities.



Marion Stoddart speaks with youth circa early 2000s.

Photo: NRWA Archives.

#### **B: RIVER RENEWAL**

GOAL B.1: Preserve the history of the clean-up of the Nashua River as a national model and preserve "The Marion Stoddart Story."

## OBJECTIVE: Assure continued access to the historic story.

- Preserve the history of the Nashua River clean-up Support the NRWA in maintaining and adding to the materials in its Conservation Clearinghouse regarding the historic clean-up of the Nashua River, including Marion Stoddart's efforts to control discharge into the river.
- Celebrate *A River Ran Wild* Encourage the continued use of *A River Ran Wild* in schools and groups for youth; recognize and celebrate the impact the book has had across the country and internationally.



Marion Stoddart reads to youth from "A River Ran Wild" circa early 2000s. Photo: Nancy Ohringer.

GOAL B.2: Use the above goal as a springboard for initiating contemporary activities.

**OBJECTIVE:** Enable the story to be a "living story."

- Spread the message of Marion Stoddart -Develop programming and materials as appropriate to continue to tell "The Marion Stoddart Story" to a variety of audiences.
- Use Marion Stoddart's work to inspire citizen action - Develop programming and materials to utilize "The Marion Stoddart Story" as inspiration for undertaking local environmental projects that can be influenced or accomplished by citizen action—champion the difference that one person can make.
- Build grassroots advocacy Encourage multiple partners, including land trusts, local, state, federal, and other entities to promote successful grassroots advocacy and be involved in protecting gains made during the clean-up and assure continued progress.
- Engage users who affect water quality -Engage with businesses (including farmers) and municipalities whose discharges impact water quality through promotion of watershed management.



Front cover of "Marion Stoddart: Work of 1000" DVD which was independently produced and released by Pepperell resident Susan Edwards.

**GOAL B.3:** Continue to document the River Renewal.

OBJECTIVE: Recognize importance of the data.

- Continue water quality monitoring program - Continue the NRWA Volunteer Water Quality Monitoring program, started in 1992 and now in its 25th consecutive year; preserve previous water quality data from other sources as available.
- Continue to operate USGS river gage Ensure continued monitoring of the US Geological Service (USGS) gage on Squannacook River at Bertozzi Conservation Area, which has been operating and providing water flow records since 1949, and the Pepperell gage on the Nashua River, which has been in operation since 1935.



MA Division of Ecological Restoration stream gage on Gulf Brook, a tributary of the Nissitissit River, in Pepperell, MA.

GOAL B.4: Educate and engage the public in the ongoing story of the renewal of the river and what needs to be done to keep the rivers as healthy as possible.

OBJECTIVE: Encourage public engagement and action.

- Teach watershed science Educate citizens about the geographic extent and functions of the Nashua, Squannacook, and Nissitissit Rivers watersheds, the specific needs for protection of and improvement to the rivers systems, and the benefits of a healthy watershed to individuals and communities.
- Promote stewardship Encourage the public to speak out on issues and to participate in the stewardship of the proposed designated area.
- Build an educational network Encourage organizations with existing education and outreach programs to continue and expand their efforts, through cooperation among those organizations. Develop methods to provide information and education about the Nashua, Squannacook, and Nissitissit River watersheds.
- Champion the river as a classroom Support "on-water education," notably NRWA's River Classroom® program with Nashoba Paddler, which was started in 1998.
- Inspire Greenway Heroes Promote the Greenway Heroes: Profiles in Land Conservation® short inspirational film on local land protection and similar materials to be produced in the future.



Three teachers involved in hands-on water quality monitoring of Nashua River conducted as part of a teacher training course held by NRWA. Photo by Mary Marro.

#### C: HISTORICAL AND CULTURAL FEATURES

enhance important historical and cultural features, sites, and pathways related to the rivers and recognize the importance of the rivers to the development of the communities.

OBJECTIVE: Stimulate additional engagement with historical and cultural features.

- Study our historical relationship with the river Encourage local historical societies and other entities as appropriate to undertake further research into the historical relationship between the adjacent communities and the rivers (such as, Babbitassit Falls, aka Pepperell Dam).
- Emphasize our connection with the river Develop materials and public programming
  to highlight the connection between the communities and the rivers and to foster increased
  appreciation.

- Consider economic benefits of historical-cultural focused tourism - Consider doing an "economic benefits" analysis of historical-cultural focused tourism in the subject region, possibly in cooperation with Freedoms Way Heritage Association and regional planning commissions or others.
- Consider maintenance and restoration of sites - Consider maintenance and restoration of historical and cultural sites, for example, the Cooperage in Townsend Harbor.
- Work on tributaries Consider similar work on features located on tributaries as well, such as Ponakin Bridge, an 1871 post truss bridge on the North Nashua River in Lancaster, in the National Register of Historic places.



Harbor Pond and Squannacook River as seen from Townsend Harbor Dam in Townsend, MA. Photo: Cindy Knox Photography.

### **GOAL C.2:** Recognize and protect important landscape features related to the rivers.

## OBJECTIVE: Take protective actions as appropriate.

- Expand greenways Continue the expansion of a protected greenway along the rivers, their tributaries, and their headwaters.
- Preserve agricultural soil Protect prime agricultural soils in the large floodplains along the banks of the rivers, which were historically significant to the founding of the first colonial towns and are still utilized to this day.
- Protect historical and cultural character -Raise awareness so that new development along the river corridors is compatible with the historical and cultural character of the surroundings and fully reflects the need to protect those amenities, including mill redevelopment (for example, RiverCourt Residences in West Groton).
- Protect traditional landscapes Protect traditional New England visual resources and landscape patterns<sup>171</sup>—typified by colonial mills along rivers, leading to creation of a road system to connect the mills with town centers and farms, and in time by the presence of smaller villages which grew around mills—by supporting resource-based economic activities or "working landscapes" including sustainable farming, forestry, and ecotourism, in any way possible.
- Nominate historic sites Develop documentation leading to the nomination of historic sites, an example of which is Surrenden Farm's nomination to the National Register of Historic Places as a "Rural Historic Landscape."

<sup>171 &</sup>quot;Lancaster's rivers, its riverfront land, its traditional settlement pattern, and its extensive natural resources also are at the centerpiece of its historic heritage. Early settlers built homes and hamlets at the confluence of the rivers. Access in and out of town depended upon the bridges over these rivers." www.ci.lancaster.ma.us/sites/lancasterma/files/uploads/plan historic pres element vi.pdf.

- Conduct a visual inventory Conduct a
   National Park Service "Visual Resource Inventory" 172 for important sites on all three rivers.
- Protect prehistoric resources Investigate and protect all major prehistoric resources, including but not limited to the following sites: a Nashaway village by the Meeting of the Waters where the North and South Branches of the Nashua join, and a native encampment near the confluence of the Nashua and Nissitissit Rivers in Pepperell.
- Consider interpretive signage Pursue suggestions in regards to interpretive signage of prehistoric resources.<sup>173</sup>
- Protect post-colonial sites Protect post-colonial sites such as the Shaker Village along Nashua River (described on the National Register of Historic Places as an "ethnographic Shirley landscape"), which functioned from the late 1700s to the early 1900s. <sup>174</sup> Encourage further protection of the Shirley Shaker Village and prevent further degradation of remaining buildings.
- **Develop compatibly** For any new development along the river corridors that towns have accepted, encourage compatibility with existing historic development.
- Study and document historical and cultural resources Encourage further study of historical and cultural resources cited in the three Areas of Critical Environmental Concern to better understand, manage, and protect

- them (for example, post-colonial river fords like Union Turnpike in present-day Harvard). Document such historic sites, even if lacking structures, and landmark them with plaques<sup>175</sup> (for example, Thompsonville in West Groton and the riverside trading post of John Tinker, Groton's first settler, in J. Harry Rich State Forest).
- Consider restoring Grist Mill for operation

   Consider rehabilitation of the Grist Mill
   (owned by the Townsend Historical Society),
   immediately downstream of the dam at Harbor
   Pond in Townsend, to allow for public demonstration of an historic mill operation.
- Address structural needs of dams Pay attention to opportunities for comment and input on structural issues surrounding dams, particularly the Canal Street (aka Mason Road) Dam in Townsend.
- Support a Thoreau Trail Support development of potential "Thoreau Trail," proposed by Freedom's Way Heritage Association, which would cross the Nashua River on its 50+ mile course connecting Walden Pond and Wachusett Mountain.<sup>176</sup>
- Encourage participation in Freedom's Way Heritage Association Encourage greater participation in Freedom's Way Heritage Association activities, as a community's sense of place depends in part upon knowledge of its history, especially when historical sites and documents can be enjoyed first-hand.

<sup>172</sup> National Park Service, National Center for Preservation Technology and Training, NPS Visual Resource Protection at www. ncptt.nps.gov/blog/nps-visual-resource-protection/.

<sup>173</sup> The "Groton Community-wide Archaeological Reconnaissance Survey" suggests: "Several locations have been established along the Nashua River where large Native American settlements might have existed. Therefore, a suitable location for a sign would be a roadside view with a vista of the Nashua River or other scenic area to provide a sense of landscape...Content should also describe the Nipmuc homeland over the 12,000 years of occupation including that they were mobile people who moved with the seasons and made heavy use of the river for transportation, water, and food." University of Massachusetts, "Groton Community-Wide Archaeological Reconnaissance Survey," March 2011, page 82.

<sup>174</sup> Historical and archaeological information is sensitive in nature; therefore, specific site locations are not identified in public documents.

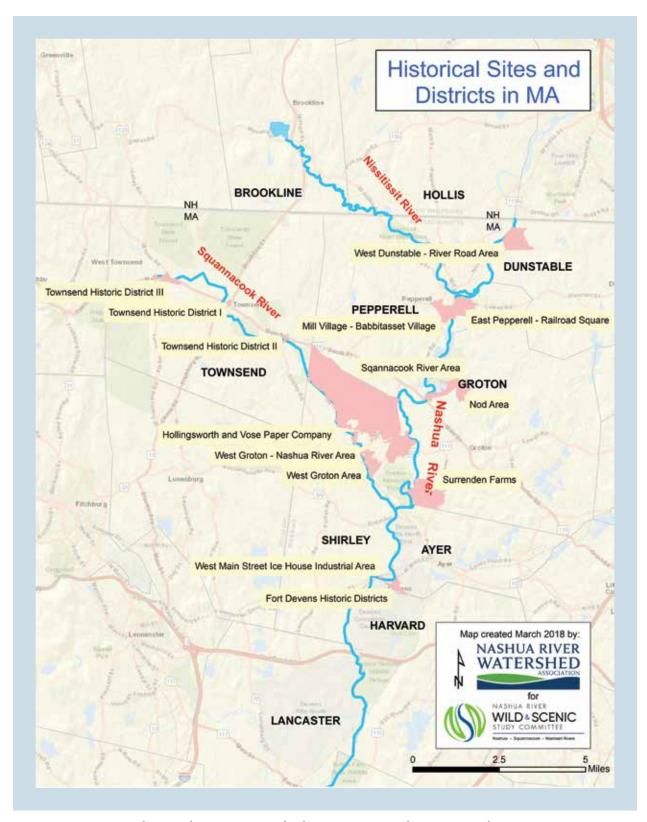
<sup>175</sup> The survey also recommends informational signage at the remains of paper mills and other archeological / historical sites. University of Massachusetts, "Groton Community-Wide Archaeological Reconnaissance Survey," March 2011, page 84. 176 Be mindful of the August 23, 2016 Massachusetts Division of Fisheries and Wildlife "Walking Trails Policy" which states their intention to keep MassWildlife properties in a natural state, in light of the possibility that the "Thoreau Trail" might bisect the Bolton Flats Wildlife Management Area.

- Support preservation at Fruitlands Museum -Encourage Fruitlands Museum to permanently protect undeveloped portions of its 200+ acre campus and its historic view.
- Provide environmental education Provide continued environmental educational opportunities for a broad audience. Develop methods to provide information and education about the subject rivers.
- Pursue archaeological investigations -Support grant applications and efforts by the towns to undertake archaeological investigations as appropriate.177

<sup>177</sup> For example, the Town of Groton efforts to plan and implement an Intensive Archaeological Survey on Surrenden Farm, as there are known cultural resources of moderate archaeological potential therein consisting of historic period features including standing structures, cellar holes, stone walls, field drainage systems and other remains of the past not yet located and analyzed. "Surrenden Farm Resource Management Plan DRAFT," October 2016, page 24.



Potential sites for Visual Resource Inventory based on NPS VRI Program. For more info see http://blmwyomingvisual.anl.gov/vr-inventory/nps/index.cfm.



Historical Sites and Districts in MA: datalayer source is Massachusetts Historical Commission. For more info see Massachusetts Cultural Resource Information System (MACRIS) at http://mhc-macris.net.



Nashua River. Photo: Ken Hartlage.

## **Chapter 5:**

# **Post-Designation**

## **Town Votes and Next Steps**

In the spring of 2018, the eleven participating towns will vote at their Annual Town Meetings on essentially the same warrant article.


In New Hampshire, the towns of Brookline and Hollis will vote on the following warrant article:

"To see if the town will accept the locally developed River Stewardship Plan drafted by the Nashua River Wild and Scenic Study Committee and its recommendation that the portion of the Nissitissit River flowing through {Brookline}{Hollis} be designated a Wild and Scenic River with the understanding it would not involve Federal acquisition or management of lands."

In Massachusetts, the towns of Ayer, Bolton, Dunstable, Groton, Harvard, Lancaster, Pepperell, Shirley, and Townsend will vote on the following warrant article:

"To see if the town of X\_\_\_\_ will accept the Nashua, Squannacook, and Nissitissit Rivers Stewardship Plan developed by the Nashua River Wild and Scenic River Study Committee, together with its recommendation to seek Wild and Scenic River designation."

If the town votes are affirmative, legislation will be submitted to Congress. For the rivers to be designated, the US Congress must pass the legislation and the President of the United States must sign it. Once designation occurs, the Study Committee will begin to morph into a Stewardship Council, as defined in the following section.



The Nissitissit River begins here at the outflow of Lake Potanipo in Brookline, NH. Photo: Ken Hartlage.

## Post-Designation Stewardship Council

Following designation, the Nashua, Squannacook, and Nissitissit Rivers Wild and Scenic Stewardship Council (Stewardship Council) will succeed the Study Committee and continue its efforts to create a participatory and cooperative stewardship framework.

**Organizational Structure.** The purpose of the Stewardship Council is to promote the longterm protection of the Nashua, Squannacook, and Nissitissit Rivers by:

- Bringing together on a regular basis various parties responsible for river stewardship.
- Facilitating coordination among them.
- Providing a focus and a forum for all river interests to discuss and make recommendations regarding issues of concern.
- Coordinating implementation of the Nashua, Squannacook, and Nissitissit Rivers Stewardship Plan.

The Stewardship Council will ensure that there is communication among all partners in the protection of the designated sections of the Nashua, Squannacook, and Nissitissit Rivers, and will provide a forum for discussion of river issues, priorities, and proposed actions.

The Stewardship Council will be the principal entity devoted to the implementation of the Nashua, Squannacook, and Nissitissit Rivers Stewardship Plan, and will establish priorities, work plans, action plans, and similar strategies to advance implementation of the Plan.

Advisory Function. The Stewardship Council will work to complement and support the roles and activities of partners working to implement the Stewardship Plan. It will *not* have regulatory authority. It will act as an advisor to existing entities that have management or regulatory authority on the rivers, including the individual member entities of the Stewardship Council. The Stewardship Council may undertake projects directly or sponsor projects in partnership with its individual member entities and partners.



Nashua River. Photo: Cindy Knox Photography.

**Responsibilities.** The Nashua, Squannacook, and Nissitissit Rivers Stewardship Council will have the following responsibilities:

- Meet on a regular basis, with all meetings of the Stewardship Council open to the public.
- Develop annual action plans and work plans based on the Nashua, Squannacook, and Nissitissit Rivers Stewardship Plan and the priorities set by the Stewardship Council to advance those work plans.
- Establish the approach and/or metrics for evaluation and assessment of progress towards its goals.
- Report annually to the member entities of the Stewardship Council on Council activities, accomplishments, and plans.
- Advise the National Park Service, participating member communities, and state and federal agencies, as well as other stakeholder entities, regarding issues and concerns related to the Nashua, Squannacook, and Nissitissit Rivers.
- Periodically review the Stewardship Plan and consider revisions and updates as appropriate. (See "Revision of the Plan" below.)

**Establishment.** If the participating towns vote at Town Meetings to accept the Stewardship Plan and its recommendation to seek designation, the Nashua River Wild and Scenic River Study Committee intends to remain active until designation is achieved. Once designation occurs, the Stewardship Council will be established. This will provide continuity and continued momentum between the completion of the study process and a formal designation. It demonstrates the high level of partner commitment to the longterm protection of the rivers.

With the continued presence of the Study Committee while pursuing designation, a number of actions recommended in the Stewardship Plan can be undertaken without delay, through local participation and volunteerism. In the event of no designation, the Plan will be a significant asset for planning and stewardship.

**Membership.** The Stewardship Council will consist of not more than 15 voting member entities. Core member entities will include the participating towns of Ayer, Bolton, Brookline,



Squannacook River. Photo: Cindy Knox Photography.

Dunstable, Harvard, Hollis, Groton, Lancaster, Pepperell, Shirley, and Townsend; the Nashua River Watershed Association; and the National Park Service. Each core voting member entity will have one vote. Two additional voting member entities may be elected by the core membership from not-for-profit or government entities that the Council feels will provide specialized knowledge and expertise to support the work of the Council.

Appointments. Each voting member entity will be encouraged to appoint one Representative and one Alternate. As stated above, each entity shall have only one vote. Appointments shall be made by each entity as appropriate, and are expected to be as follows: Boards of Selectmen (for towns); Regional Director or designee (for National Park Service); Boards of Directors or designee (for non-profits); and Division Director and/or District Supervisor or designee (for Massachusetts or New Hampshire Divisions or Departments).

**Terms.** It is recommended that Stewardship Council members be appointed for three years, if that length of time is compatible with the rules of the appointing entity. Stewardship Council members may be reappointed to serve additional terms.

**Conflict of Interest.** All Stewardship Council members will be required to fill out a Conflict of Interest form and follow conflict of interest laws as applicable.

**Suggested Appointees.** Appointees to represent the voting member entities could be selected from members of local government boards, riverfront landowners, local experts about a specific outstanding resource, and those who would provide active and informed committee representation.

**Advisory Committee.** The Stewardship Council may also form a non-voting Advisory Committee whose members may participate in committee deliberations without a vote. Members of the Advisory Committee might include representatives from:

- Devens, an Enterprise Zone, represented by the Devens Enterprise Committee
- Commonwealth of Massachusetts (for example, Division of Fisheries and Wildlife, Northeast and Central Districts; and, Division of Ecological Restoration)



Squannacook River. Photo: Kim King.

- State of New Hampshire (for example, Fish and Game Department)
- US Fish and Wildlife Service (for example, Refuge Manager, Oxbow National Wildlife Refuge)
- US Geological Survey
- Companies that own the three working dams (Hollingsworth and Vose Company; Ice House Partners, Inc./Grady Research, Inc.; and Eagle Creek Renewable Energy, LLC)

**Additional Participants.** Throughout the implementation of the Stewardship Plan, the Stewardship Council will stay in close touch with a wide variety of stakeholder groups and entities, some of whom may choose to attend regular meetings of the Stewardship Council. Such entities include, but are not limited to: Nashoba Paddler, LLC; Squann-a-tissit Chapter of Trout Unlimited; Ducks Unlimited; bass fishing clubs and local sportsmen's groups; Regional Planning Agencies; Massachusetts Department of Transportation and New Hampshire Department of Transportation; local and regional land trusts; conservation organizations such as Massachusetts Audubon, Massachusetts Rivers Alliance, and Beaver Brook Association; trail groups; Freedom's Way Heritage Association; historical societies; local sustainability commissions; and others.



Nashua River. Photo: Cindy Knox Photography.

### Procedures.

Decision Making. The Stewardship Council will endeavor to act by consensus whenever possible. Formal votes may be taken from time to time at the discretion of the Chair or by request of any member. On the occasions when votes are needed, a 2/3 vote of the formal voting member entities present is required to pass. *Roberts Rules of Order* will be followed.

Quorum. A quorum at any meeting of the Stewardship Council is 51% of the formal voting member entities.

Officers. The Stewardship Council shall elect a Chair and a Vice-Chair on an annual basis. Other officers may be elected by vote of the Stewardship Council, such as Treasurer and Secretary. The National Park Service shall not be eligible to hold any officer position of the Council, and only town-appointed members may serve as Chair and Vice Chair. Policies and Procedures. The Council may choose to develop detailed policies and procedures that expand upon the administrative provisions of this Plan. Such expanded policies and procedures shall be consistent with the intent and provisions of this Plan.

Revision of the Stewardship Plan. The Stewardship Council shall conduct a thorough review of the Stewardship Plan and its recommendations at least every five years. If and when

mendations at least every five years. If and when the Council determines that meaningful annual action plans cannot be developed consistent with the parameters of the existing plan, or a significant change of some sort needs to be made, the Council should undertake a revision.

When the Stewardship Council does a review of the Plan, it will include an assessment of whether the Plan is providing sufficient guidance regarding actions that can and should be taken on the tributaries of the designated rivers to protect their river-related ORRVs. Furthermore, it is the recommendation of the current Nashua River Wild and Scenic River Study Committee



Let our rivers be an inspiration. Photo: Cindy Knox Photography.

that the future Stewardship Council give careful consideration as to whether there are additional segments of the designated rivers, their tributaries, and their headwaters that might merit a future effort to seek expansion of Wild and Scenic Rivers designation. Examples include, but are not limited to, the North Nashua River.

Funding/Staff. The Stewardship Council will be responsible to secure funding for its work and staffing. Member entities will not be assessed or responsible for funding. That said, it is anticipated that the National Park Service (NPS) will provide a basic level of staff support and funding to the Stewardship Council and its operations through the Partnership National Wild and Scenic River designation, dependent upon congressional appropriations.

It is likely that the NPS may enter into a Cooperative Agreement with an incorporated member entity of the Council—as was done during the Study through the Nashua River Watershed Association—as the vehicle through which to provide such funding and staff support. Cooper-

ative Agreements are formal written agreements between NPS and a local partner to create the ability to designate federal funding or other federal assistance for supporting the implementation of the Stewardship Plan. The local partner would act, in essence, as the fiscal agent for the Stewardship Council and NPS. It is not anticipated that the NPS could enter into Cooperative Agreements directly with the Stewardship Council as an entity, as it lacks the sufficient legal foundation. It has been typical of Partnership Wild and Scenic Rivers in New England for the Cooperative Agreement to be established with a local non-profit organization, such as a land conservation group or a watershed association. Decisions about how available funding is to be spent are made by the Stewardship Council.

### **Roles of the Partners**

Towns. The Stewardship Plan calls for each town to be an active, voluntary participant in the Stewardship Council and in stewarding the ORRVs. As described above, each town will appoint a member and alternate to represent their interests and be responsible for communication between the town and the Council. It is expected that the Conservation Commissions and Planning Boards will continue to play important roles.

Nashua River Watershed Association. The Nashua River Watershed Association (NRWA), nearing the 50th anniversary of its founding, offers comprehensive knowledge of local issues associated with the ORRVs and has been working actively to steward them. The NRWA played a coordinating role in the Study Committee, and is available to play a similar role in the Stewardship Council if Council members so desire. The NRWA will appoint a member and an alternate to the Council.

National Park Service. If the Wild and Scenic River designation occurs, the NPS will coordinate any funding that is authorized by Congress for use in implementing the Stewardship Plan. The NPS will take an active role on the Stewardship Council, and, as funding allows, provide staff support and technical advice.

In addition, the NPS will represent the Secretary of the Interior in fulfilling the legislative mandates of the Wild and Scenic Rivers Act: the NPS will review proposed projects that require a federal permit or use federal funding. Any such projects will be evaluated for consistency in protecting and enhancing the ORRVs, which make the rivers appropriate as components of the Wild and Scenic Rivers System.

There are no new regulatory permits associated with the designation. NPS conducts its reviews through existing federal regulatory programs, such as permitting under the Clean Water Act by the US Army Corps of Engineers or the US Environmental Protection Agency, and through the processes required by the National Environmental Policy Act, which provides for environmental impact reviews of proposed federal actions.

Commonwealth of Massachusetts and State of New Hampshire. Both states have departments that are active in managing water quality, supporting open space conservation, planning roads, and interfacing in innumerable ways with the anticipated activities of the Stewardship Council.


Landowners. There are no new regulations or rules associated with designation that impact private landowners. Private landowners, especially riverfront landowners, will be kept informed through a variety of means regarding the activities of the Stewardship Council, the many avenues to offer input, and ways in which they can help steward the ORRVs.

Dam Owners. The owners of the Hollingsworth and Vose Dam, the Ice House Dam, and the Pepperell Dam are important stakeholders. Over the years, they have partnered with member entities of the Study Committee on impactful projects benefitting the ORRVs, such as riverbank restoration and management of aquatic invasives. Their continued partnership will be important to the success of the Stewardship Plan.

Other Stakeholders. There are many other engaged stakeholders, as the list of entities who offered input and support attests, and they each will play an important voluntary role in stewarding the ORRVs as we go forward.

# What if Designation Does Not Occur

If designation never occurs, this Stewardship Plan can nonetheless serve as a blueprint for how the local towns and stakeholders can work together to maintain and enhance the Outstandingly Remarkable Resource Values of the rivers. That said, in the opinion of the current Study Committee, it would be enormously beneficial for the rivers to be designated as Partnership Wild and Scenic Rivers and to be eligible for federal funding and assistance to work in partnership to steward these spectacular rivers for generations to come.



Bridge over Squannacook River. Photo: Kim King.

# References, Resources, and **Experts Consulted**

## References

Agassiz, Louis. Contributions to the Natural History of the United States. (Little Brown and Company, vol. 1, 1857)

Anderson, Larry. "Benton MacKaye and Freedom's Way: The 'New Exploration' of a Regional Environment." PowerPoint presentation at Annual Meeting of Freedom's Way Heritage Association, Lunenburg, Massachusetts, March 17, 2003.

Anderson, Larry. Benton MacKaye: Conservationist, Planner, and Creator of the Appalachian Trail. Johns Hopkins University Press, November 12, 2002.

Appalachian Mountain Club (video). "Trees, Paddlers, and Wildlife: Safeguarding Ecological and Recreational Values on the River." https://www.youtube.com/watch?v=UTTewlOS304

Archey, Warren E., Massachusetts Forest Legacy Committee (online PDF). "Nashua River Greenway Forest Legacy Area," (approved June 1, 2001) http://www.mass.gov/eea/docs/dcr/stewardship/forestry/other-reforest/ nashua-river-greenway-expansion-2001.pdf

Area of Critical Environmental Concern Nomination Report. "Central Nashua River Valley," 1993.

Armstrong, David S., Gene W. Parker, and Todd A. Richards. "US Geological Survey Scientific Investigations Report 2007-5291: Characteristics and Classification of Least Altered Streamflows in Massachusetts." U.S. Geological Survey, Reston, Virginia: 2008.

Ayer, Harvard, Lancaster, and Shirley, Massachusetts (online PDF). "Devens Reuse Plan," November 14, 1994. www.devensec.com/development/Devens\_Reuse\_plan.pdf

Ayer, Harvard, Lancaster, and Shirley, Massachusetts (online PDF). "Devens Water Resources Protection Report," November 1994. www.devensec.com/development/Water\_Resources\_Protection\_Report.pdf

Ayer, Massachusetts. "Ayer Open Space and Recreation Plan," 2015.

Barten, Paul, Yanli Zhang, and Avril de la Crétaz. "Land Conservation, Restoration, and Stormwater Management Priorities for the Squannacook and Nissitissit River Watersheds, Massachusetts and New Hampshire," (University of Massachusetts–Amherst Department of Natural Resources Conservation, 2001).

Biodrawversity, LLC. "Freshwater Mussel Survey in the Nashua River in the Bypass Reach, Tailrace, and Impoundment of the East Pepperell Dam Pepperell, Massachusetts," submitted with FERC License, May 2013.

Boston.com (website, accessed Feb 2018). "Amphibian alert: Each spring in Pepperell, volunteers provide safe passage for salamanders on their nocturnal breeding migration." http://archive.boston.com/news/local/articles/2011/05/08/in\_pepperell\_volunteers\_make\_sure\_salamanders\_get\_safe\_passage/

Brookline, New Hampshire (website). "2017 Brookline Sidewalk & Trail Development Plan." (Adopted by Selectboard on January 30, 2017) www.brookline.nh.us/sites/brooklinenh/files/2017\_sidewalk\_trail\_final\_report.pdf

Brookline, New Hampshire (website). "Nissitissit River Land Trust." www.brookline.nh.us/conservation-commission/pages/nissitissit

Camp, Dresser and McKee Inc., prepared for New England Interstate Water Pollution Control Commission. "Water Quality Management Plan Nashua River Basin," December 1975.

Carl Levin and Howard P. "Buck" McKeon, National Defense Authorization Act for Fiscal Year 2015, Public Law 113-291, H.R. 3979, 2014.

Cherry, Lynne. A River Ran Wild: An Environmental History, (HMH Books for Young Readers, April 1, 2002).

Code of Massachusetts Regulations. 321 CMR 10.00: Massachusetts Endangered Species Act, March 10, 2017.

Community Preservation Coalition (website). "Community Preservation Committees -- Composition and Duties." http://communitypreservation.org/CPCs

Community Preservation Coalition (website). "Where Does CPA Funding Come From?" http://www. communitypreservation.org/CPAFunding

Comtois, Pierre. "Landowners to close popular walking trail," Nashoba Valley Voice, May 6, 2011. (Website archive accessed Feb 2018) www.nashobavalleyvoice.com/groton\_news/ci\_18007525?source=rss

Connecticut River Joint Commissions. "Connecticut River Recreation Management Plan: Riverwide Overview -- 2009." http://crjc.org/pdffiles/Connecticut\_River\_Rec\_Management\_Plan-Web.pdf

Connecticut River Joint Council Report, 1998.

Devens Enterprise Commission (online PDF). "Eco-Industrial Development in Devens." www.devensec.com/ sustain/EID\_As\_a Sustainable\_Development\_Approach.pdf

Devens Enterprise Commission (online PDF). "Green Infrastructure Guidelines for Devens Projects."

www.devensec.com/development/Green\_Infrastructure\_Guidelines\_Final\_8-12-14.pdf

Devens Enterprise Commission (online PDF). "Overview of the Devens Transportation Management Initiative." www.devensec.com/development/TMI\_Overview.pdf

Devens Enterprise Commission (website). "Rules and Regulations," November 2013. www.devensec.com/ rules-regs/decregstoc.html

Devens Enterprise Commission (website). "Rules and Regulations 974 CMR 2.00 Subdivision 2.07 Street and Road Design Standards," November 2013. www.devensec.com/rules-regs/decregs207.html

Devens Enterprise Commission (website). "Rules and Regulations 974 CMR 3.00 Site Plan 3.04: Design Standards," November 2013. www.devensec.com/rules-regs/decregs304.html

Devens Enterprise Commission (website), "Rules and Regulations 974 CMR 3.00

Site Plan 3.04(8)(n)(g) Design Standards, Landscape Treatment, Maintenance, Invasive Plants," November 2013. www.devensec.com/rules-regs/decregs304.html

Devens Enterprise Commission (website). "Rules and Regulations 974 CMR 3.00 Site Plan 3.06 Steep Slope Protection," November 2013. www.devensec.com/rules-regs/decregs306.html

Devens Enterprise Commission (website). "Rules and Regulations 974 CMR 4.00 Industrial Performance Standards and General Regulations 4.06 General: Wetlands Protection," June 2012. www.devensec.com/rulesregs/decregs406.html

Devens Enterprise Commission (website). "Rules and Regulations 974 CMR 4.00 Industrial Performance Standards and General Regulations 4.08 General: Stormwater Management," June 2012. www.devensec.com/ rules-regs/decregs408.html

Devens Enterprise Commission (website). "Rules and Regulations 974 CMR 4.00 Industrial Performance Standards and General Regulations 4.09 General: Water Resource Protection Overlay Districts (WRPs)," June 2012.

Devens Enterprise Commission (website). "Rules and Regulations 974 CMR 4.00 Industrial Performance Standards and General Regulations 4.11 General: Greenhouse Gas Mitigation," June 2012. www.devensec. com/rules-regs/decregs411.html

Devens Enterprise Commission (website). "Rules and Regulations 974 CMR 5.00 Residential 5.02 Innovative Development," November 2013. www.devensec.com/rules-regs/decregs502.html

Devens Enterprise Commission (website). "Rules and Regulations 974 CMR 8.00 Public Health 8.09 Outdoor Water Use Restrictions," June 2012. www.devensec.com/rules-regs/decregs809.html

Devens Enterprise Commission (website). "Zoning By-Laws: Devens Regional Enterprise Zone." www. devensec.com/bylaws/bylawstoc.html

Donohue, Kathleen, David R. Foster, and Glenn Motzkin. "Effects of the past and the present on species distributions: land-use history and demography of wintergreen." *Journal of Ecology* 88, 2000.

Donta, Christopher, Mitchell T. Mulholland, Sheila Charles, Brian Jones. "Community-Wide Archaeological Reconnaissance Survey of Groton, Massachusetts. Public Version." Archaeological Services, Department of Anthropology, University of Massachusetts, Amherst, Massachusetts, March 2011. http://www.townofgroton.org/DesktopModules/Bring2mind/DMX/Download.aspx?PortalId=0&EntryId=14113

Dunstable, Massachusetts. "Open Space and Recreation Plan," 2010-2017.

Eastern Blanding's Turtle Technical Committee (online PDF-20 MB). Draft "Guidelines for Recreational Areas within High Priority Blanding's Turtle Sites in the Northeastern United States." www.blandingsturtle.org/uploads/3/0/4/3/30433006/nebtwg\_recreation.pdf

Eastern Brook Trout Joint Venture (website). "The Eastern Brook Trout Newsletter: North Eastern Division." http://easternbrooktrout.org/news/newsletters/2008/ebtjv-northeast-april-2008/view

Edwards, Susan and Dorie Clark. "Marion Stoddart: The Work of 1000," 2010. See: Documentary Educational Resources at http://www.der.org/films/work-of-1000.html

Eightmile River Wild and Scenic Study Committee. "Riparian Buffer Zones: Functions and Recommended Widths," April 2005.

Emergency Wetlands Resources Act of 1986, Massachusetts Public Law 99-645 (100 Stat. 3582).

Federal Energy Regulatory Commission (online PDF). "122 FERC ¶ 62,262 Order Granting Exemption From Licensing (5 MW or Less), Ice House Partners, Inc.," March 31, 2008. https://lowimpacthydro.org/assets/files/lihi-cert-app-files/APPENDIX-OrderGrantingExemption.pdf

Federal Energy Regulatory Commission. "Order Issuing Original License to Pepperell Hydro Company, LLC; Project No. P-12721, Appendix B," September 8, 2015.

Fitchburg, Massachusetts. "Report to the Board of Water Commissioners of the City of Fitchburg upon Water Power Privileges affected by the diversion of the waters of Ashby Reservoir," August 12, 1915.

Fort Devens Museum (website). www.fortdevensmuseum.org

Freedom's Way National Heritage Area (website). http://freedomsway.org/

Friends of the Winooski River (online PDF). "Living in Harmony with Streams: A Citizen's Handbook to How Streams Work," 2012. https://winooskiriver.org/images/userfiles/files/Stream%20Guide%201-25-2012%20 FINAL.pdf

Google maps (online map). "Nashua River Launch Sites." https://www.google.com/maps/d/viewer?mid=14jIr9h4POKSFESqlGegwnswU8M0&ll=42.58325225055194%2C-71.71002070263063&z=10

Groton Historical Commission (online PDF). "Hollingsworth and Vose Industrial Area." http://books.gpl.org/ GPLDL3/HollingsworthVoseAreaFormA.pdf

Groton Historical Society. "Images of America: Groton," Arcadia Publishing, 2009.

Groton, Massachusetts. "Conservation Land Use Plan for the Town of Groton Massachusetts," 1952.

Groton, Massachusetts. "Squannacook River Dam Phase I Inspection/Evaluation, Haley and Aldrich," October 17, 2017.

Groton, Massachusetts. "Surrenden Farm Resource Management Plan DRAFT," October 2016.

Harvard, Massachusetts. Zoning Bylaw, 125-42.B(9).

Harvard, Massachusetts. "Harvard Open Space and Recreation Plan," 2016.

Herrill, Harold. "Fall and Winter Birds of the Lancaster Area," The Bird Observer of Eastern Massachusetts, Vol. 5, No. 6, 1977.

Hollis, New Hampshire. "2014 Annual Report Hollis NH: 50 Years of Land Conservation: 1965 – 2015."

Hollis, New Hampshire. 1998 Master Plan Update. (Adopted by Hollis Planning Board on March 16, 1999).

Huffington Post (website archive, accessed Feb 2018). "How a Housewife Transformed an Open Sewer into a Swimmable River," July 7, 2014. www.huffingtonpost.com/ellen-moyer-phd/nashua-river-transformed-\_b\_5552680.html

Hunt, Pamela D., Margaret B. Watkins, and Rebecca W. Suomala. The State of New Hampshire's Birds-A Conservation Guide. New Hampshire Audubon, Concord, New Hampshire, 2011.

Kleinschmidt. "Pepperell Hydro, LLC. Recreation Plan for Pepperell Hydroelectric Project," FERC Project No. P-12721, June 2017.

Kline, Mike (online PDF), Vermont Agency of Natural Resources. "A Guide to River Corridor Easements," 2010. http://dec.vermont.gov/sites/dec/files/wsm/rivers/docs/rv\_RiverCorridorEasementGuide.pdf

Lamprey River Watershed Association (online PDF). "Recreation Enhancement of the Lamprey River Between Route 87 and Wadleigh Falls: Final Report to the Lamprey River Wild and Scenic 2015 Small Grants Program." www.lampreyriver.org/UploadedFiles/Files/woody\_obstacles\_report.pdf

Lancaster, Massachusetts (online PDF). "Master Plan: Chapter 8 - Historic and Cultural Resources," (adopted December 2007) www.ci.lancaster.ma.us/sites/lancasterma/files/uploads/plan\_historic\_pres\_element\_vi.pdf

Lennon, Heather Maurer. "Images of America: Lancaster," Arcadia Publishing, July 15, 2001.

Low Impact Hydropower Institute (website). "LIHI Certificate #44 – Ice House Hydropower Project, Massachusetts." http://lowimpacthydro.org/lihi-certificate-44-ice-house-hydropower-project-massachusetts-ferc-12769/

MacKaye, Benton. "Possible Layout for a Nashua-Squannacook Reservation." Hand-drawn map (1945) from the archives of Larry Anderson.

Marvin, Rev. Abijah P. *History of the Town of Lancaster: From the First Settlement to the Present Time*, 1643–1879. (Lancaster: Published by the town, 1879).

Mass.gov (online PDF). "Petapawag Area of Critical Environmental Concern (ACEC)." www.mass.gov/eea/docs/dcr/stewardship/acec/acecs/petwag.pdf

Mass.gov (website). "ACEC Program Overview." www.mass.gov/service-details/acec-program-overview

Mass.gov (website). "Becoming a Designated Green Community." https://www.mass.gov/guides/becoming-a-designated-green-community

Mass.gov (website). "BioMap2: Conserving the Biodiversity of Massachusetts in a Changing World." https://www.mass.gov/service-details/biomap2-conserving-the-biodiversity-of-massachusetts-in-a-changing-world

Mass.gov (website). "Boat and Recreation Vehicle Safety Bureau: Massachusetts Boating Safety Guide." www.mass.gov/orgs/boat-and-recreation-vehicle-safety-bureau

Mass.gov (website). "List of Endangered, Threatened, and Special Concern species." www.mass.gov/service-details/list-of-endangered-threatened-and-special-concern-species

Mass.gov (website). "Massachusetts Bays Program: Diadromous Fish." http://www.mass.gov/envir/massbays/bhha\_diadromous.htm

Mass.gov (website). "Massachusetts State Wildlife Action Plan." https://www.mass.gov/service-details/state-wildlife-action-plan-swap

Mass.gov (website). "MassWildlife's trails policy." www.mass.gov/eea/agencies/dfg/dfw/wildlife-habitat-conservation/wildlife-lands-trail-policy.html

Mass.gov (website). "Natural Community Fact Sheets." https://www.mass.gov/service-details/natural-community-fact-sheets

Mass.gov (website). "Natural Heritage & Endangered Species Program: MA Endangered Species Act (MESA) Overview," www.mass.gov/service-details/ma-endangered-species-act-mesa-overview

Massachusetts Audubon Society. "Focus Areas for Wildlife Habitat Protection in the Nashua River Watershed." Ecological Extension Service of the Massachusetts Audubon Society, September 2000.

Massachusetts Audubon Society (website). "Massachusetts Important Bird Area (IBA): Nashua River Watershed." www.massaudubon.org/our-conservation-work/wildlife-research-conservation/statewide-bird-monitoring/ massachusetts-important-bird-areas-iba/important-bird-area-sites/nashua-river-watershed

Massachusetts Audubon Society (website). "Nashua River Watershed Important Bird Area Site." www. massaudubon.org/our-conservation-work/wildlife-research-conservation/statewide-bird-monitoring/massachusetts-important-bird-areas-iba/important-bird-area-sites/nashua-river-watershed

Massachusetts Department of Environmental Protection. 314 CMR: Division of Water Pollution Control 314 CMR 4.00: Massachusetts Surface Water Quality Standards.

Massachusetts Department of Environmental Protection (website). "Massachusetts Clean Water Toolkit: A Guide to the Prevention and Control of Nonpoint Source Pollution in Massachusetts." http://prj.geosyntec. com/npsmanual/default.aspx

Massachusetts Department of Environmental Protection. "Nashua River Watershed 2003 Water Quality Assessment Report."

Massachusetts Department of Environmental Management. "The Massachusetts Landscape Inventory: A Survey of the Commonwealth's Scenic Areas." Boston, MA: Massachusetts Department of Environmental Management, 1982.

Massachusetts Department of Fish and Game, "Massachusetts Stream Crossing Handbook," 2<sup>nd</sup> edition, June 2012.

Massachusetts Department of Revenue, Division of Local Services, Technical Assistance Section, (online PDF) "What is Home Rule" www.mass.gov/dor/docs/dls/mdmstuf/technical-assistance/best-practices/homerule.pdf

Massachusetts Department of Transportation, Massachusetts Natural Heritage and Endangered Species Program, and University of Massachusetts (website). "Linking Landscapes for Massachusetts Wildlife." www. linkinglandscapes.info/turtle-roadkill-surveys.html

Massachusetts Division of Ecological Restoration (online PDF PowerPoint presentation). "Trees, Paddlers and Wildlife: Safeguarding Ecological and Recreational Values on the River." www.mass.gov/eea/docs/dfg/der/ pdf/trees-paddlers-wildlife-presentation.pdf

Massachusetts Division of Fisheries and Wildlife (online PDF). "NHESP Priority Types of Natural Communities," 2016. www.mass.gov/eea/docs/dfg/nhesp/natural-communities-facts/priority-natural-commun.pdf

Massachusetts Executive Office of Environmental Affairs 301 CMR 12.00, Areas of Critical Environmental Concern.

Massachusetts Executive Office of Energy and Environmental Affairs (online PDF). "Area of Critical Environmental Concern: Designation of the Central Nashua River Valley." <a href="https://www.mass.gov/eea/docs/dcr/stewardship/acec/acecs/cnr-des.pdf">www.mass.gov/eea/docs/dcr/stewardship/acec/acecs/cnr-des.pdf</a>

Massachusetts Executive Office of Energy and Environmental Affairs and Massachusetts, Emergency Management Agency (online PDF). "Massachusetts Drought Management Plan," May 2013. http://www.mass.gov/eea/docs/eea/wrc/droughtplan.pdf

Massachusetts Executive Office of Energy and Environmental Affairs (website). "EEA Article 97 Land Disposition Policy," February 19, 1998. www.mass.gov/eea/agencies/mepa/about-mepa/eea-policies/eea-article-97-land-disposition-policy.html

Massachusetts Forest and Park (Association) News, August 1970.

Massachusetts Historical Commission. "Historic and Archaeological Resources of Central Massachusetts: A Framework for Preservation Decisions," 1985.

Massachusetts Land Trust Coalition (website). "Conserving Land in Your Community." www.massland.org/conserving-land-your-community

Massachusetts Rivers Protection Act, Chapter 258 of the Acts of 1996.

Massachusetts Surface Water Quality Standards 314 CMR 4, December 6, 2013.

Massachusetts Municipal Separate Stormwater Sewer Systems (MS4) Permit.

Massachusetts Wetlands Protection Act, Massachusetts General Law Chapter 131 Section 40.

MassWildlife (website). "MassWildlife can help landowners create young forests: Get technical and financial assistance to create young forest on your property." https://www.mass.gov/news/masswildlife-can-help-landowners-create-young-forests

MassWildlife (website). "What is a CFR?" www.mass.gov/service-details/what-is-a-cfr

McHarg, Ina L. Design With Nature. (John Wiley & Sons, February 20, 1995).

Montachusett Regional Planning Commission (website). "Community Trail Maps." www.mrpc.org/home/pages/community-trail-maps

Montachusett Regional Planning Commission (website). "MRMapper: The Montachusett Region Web Mapping Site." https://mrmapper.mrpc.org

Montachusett Regional Trails Coalition. www.facebook.com/MontachusettTrails

Motzkin, Glenn, David Foster, Arthur Allen, Jonathan Harrod, and Richard Boone. Controlling Site to Evaluate History: Vegetation Patterns of a New England Sand Plain. Ecological Monographs 66, no. 3, 1996.

Naiman, Robert J., Henri Decamps, and Michael Pollock. "The Role of Riparian Corridors in Maintaining Regional Biodiversity." Ecological Applications Vol. 3, No. 2, May 1993.

Nashoba Conservation Trust and Pepperell Conservation Commission. "Pepperell Trail Guide," 2016. http:// nashobatrust.org/trail-guide/

Nashua River Watershed Association. "Canoe and Kayak Guide." (6th Edition). http://nashuariverwatershed. org/component/content/article/12-recreation/433-nashua-river-paddling-guide.html

Nashua River Watershed Association. "Nashua River Greenway Management Plan," 1984.

Nashua River Watershed Association. "Pepperell Greenway and Conservation Plan," 1982.

Nashua River Watershed Association. "Plan for the Nashua River Watershed," 1972.

Nashua River Watershed Association. "Regional Plan for the Nashua River Greenway," 1970.

Nashua River Watershed Association for the Nashua River Regional Aquatic Invasives Alliance. "Aquatic Invasive Plant Management Plan for the Nashua River," 2016.

Nashua River Watershed Association, Montachusett Regional Planning Commission, and Massachusetts Development Finance Agency (online PDF). "Devens Open Space and Recreation Plan 2008–2013," January 23, 2008.

Nashua River Watershed Association (website). "Hiking and Walking in the Nashua River Watershed." http://www.nashuariverwatershed.org/recreation/hiking-walking.html

Nashua River Watershed Association (website). "Nashua River Watershed 5 Year Action Plan 2003-2007." www.nashuariverwatershed.org/5yr\_plan/watershed/executive.html

Nashua River Watershed Association, Montachusett Regional Planning Commission, and Massachusetts Development Finance Agency (online PDF). "Devens Open Space and Recreation Plan 2008–2013," January 23, 2008. www.devensec.com/development/Devens\_OSRP\_1-23-08.pdf

Nashua River Wild and Scenic River Study Committee (website). https://www.wildandscenicnashuarivers.org/

National Geographic Society. Written in Water: Messages of Hope for Earth's Most Precious Resource. February 16, 2010.

National Park Service (online PDF). "Visual Resources Program: Inventory Factsheet." http://blmwyomingvisual.anl.gov/docs/NPS\_VRI\_Factsheet-08-2016.pdf

National Park Service (website). "National Center for Preservation Technology and Training: NPS Visual Resource Protection," www.ncptt.nps.gov/blog/nps-visual-resource-protection/

National Park Service Northeast Region. Wild and Scenic River Reconnaissance Survey of the Nashua River. Department of the Interior, National Park Service, Northeast Region, Boston, Massachusetts, 2013.

Natural Heritage and Endangered Species Program. "An Action Plan for the Conservation of State-listed Obligate Grassland Birds in Massachusetts," 2013.

Natural Heritage and Endangered Species Program (online PDF). "Massachusetts Forestry Conservation Management Practices for Blanding's Turtles." (August 2007, revised 2016). <a href="https://www.mass.gov/eea/docs/dfg/nhesp/regulatory-review/blandings-turtle-cmp.pdf">www.mass.gov/eea/docs/dfg/nhesp/regulatory-review/blandings-turtle-cmp.pdf</a>

Nature Conservancy (website). "New Hampshire: A Question of Flow." www.nature.org/ourinitiatives/regions/northamerica/unitedstates/newhampshire/freshwater/a-question-of-flow-for-floodplain-forests.xml

New Hampshire. "New Hampshire State Wildlife Action Plan: Restore or Maintain Watershed Connectivity to Provide Areas for Fish and Wildlife Passage and the Ability to Compensate for Increased Storm Events."

New Hampshire (online PDF). "Drought Management Plan," July 2016. www.des.nh.gov/organization/divisions/water/dam/drought/documents/drought-management-plan-for-web.pdf

New Hampshire Department of Environmental Services (online PDF). "Environmental Fact Sheet: Managing Large Woody Material in Rivers and Streams." https://www.des.nh.gov/organization/commissioner/pip/factsheets/rl/documents/rl-21.pdf

New Hampshire Department of Environmental Services (online PDF). "Environmental Fact Sheet: Vegetation Management for Water Quality," 2017. http://des.nh.gov/organization/commissioner/pip/factsheets/sp/documents/sp-5.pdf

New Hampshire Department of Environmental Services (online PDF). "New Hampshire Stream Crossing Initiative." https://www.des.nh.gov/organization/commissioner/pip/publications/documents/stream-crossings.pdf

New Hampshire Department of Environmental Services (website). "Designated Rivers." https://www.des.nh.gov/organization/divisions/water/wmb/rivers/desigriv.htm

New Hampshire Department of Environmental Services (website). "Drought Management Program." www. des.nh.gov/organization/divisions/water/dam/drought/categories/overview.htm

New Hampshire Department of Environmental Services (website). "Lakes Management and Protection: Overview." https://www.des.nh.gov/organization/divisions/water/wmb/lakes/categories/overview.htm

New Hampshire Department of Environmental Services (website). "Rivers Management and Protection Program." http://des.nh.gov/organization/divisions/water/wmb/rivers/index.htm

New Hampshire Department of Environmental Services (website). "Streams and Stream Crossings." www. des.nh.gov/organization/divisions/water/wetlands/streams\_crossings.htm

New Hampshire Department of Resources and Economic Development (DRED). "Nissitissit River NH and MA: A Preliminary Report on Proposals to Preserve," 1967.

New Hampshire Division of Forests and Lands and University of New Hampshire Cooperative Extension (online PDF). "New Hampshire Best Management Practices for Erosion Control on Timber Harvesting Operations." https://extension.unh.edu/resources/representation/Resource000247\_Rep266.pdf

New Hampshire Fish and Game Department (online PDF). "New Hampshire Wildlife Action Plan," 2015. http://www.wildlife.state.nh.us/wildlife/documents/wap/introandfrontpages.pdf

New Hampshire Fish and Game Department (website). Map of New Hampshire Wildlife Habitat Land Cover 2015. www.wildlife.state.nh.us/wildlife/images/wap11x17-habitat2015.jpg

New Hampshire Fish and Game Department (website). "Why Restore Anadromous Fish?" www.wildlife. state.nh.us/fishing/anadromous-why-restore.html

New Hampshire Natural Heritage Bureau DRED - Division of Forests and Lands (online PDF), "Rare Plants, Rare Animals, and Exemplary Natural Communities in New Hampshire Towns," July 2013. www. nhdfl.org/library/pdf/Natural%20Heritage/Townlist.pdf

New Hampshire Natural Preserves Forum, 1963.

New Hampshire Rivers Management and Protection Program, New Hampshire Statutes, Chapter 483. See: http://www.gencourt.state.nh.us/rsa/html/NHTOC/NHTOC-L-483.htm

New Hampshire Statutes Chapter 482-A: Fill and Dredge in Wetlands.

New Hampshire Statutes Chapter 483: New Hampshire Rivers Management and Protection Program, 1988.

New Hampshire Statutes Chapter 483-B: Shoreland Water Quality Protection Act.

North Atlantic Aquatic Connectivity Collaborative (website). "What is Aquatic Connectivity?" https:// streamcontinuity.org/aquatic\_connectivity/index.htm

O'Connor, Anne. "At Devens, planners must consider the view as business builds," Nashoba Valley Voice, October 25, 2017. (Website archive, accessed Feb 2018) www.nashobavalleyvoice.com/groton\_news/ci\_31402152/ at-devens-planners-must-consider-view-business-builds

Parfit, Michael. "Restoration: New Ideas, New Understanding, New Hope." National Geographic Special Edition "Water: The Power, Promise, and Turmoil of North America's Fresh Water." (Vol. 184, No. 5A, 1993)

Parker, Edward. History of Brookline, New Hampshire, 1914.

Pepperell, Massachusetts. "Pepperell Open Space and Recreation Plan," 2016.

Pepperell, Massachusetts (website). "History of the Town." http://www.town.pepperell.ma.us/131/History-ofthe-Town

Pepperell, Massachusetts Conservation Commission (website). "Trail Monitoring and Maintenance Program." www.town.pepperell.ma.us/172/Trail-Monitoring-and-Maintenance-Program

Quinebaug River Water Trail (online PDF). "Quinebaug River Paddle Guide." (First Edition, May 2012) www.americantrails.org/NRTDatabase/trailDocuments/3846\_QuinebaugRiverPaddleGuide2012a.pdf

RiverLink, Inc. (website). "Stormwater Problems and Impacts: Why All The Fuss?" http://riverlink.org/wp-content/uploads/2014/01/stormwaterseriesfinal1.pdf

Rowlandson, Mary. A Narrative of the Captivity and Restoration of Mrs. Mary Rowlandson, 1682.

Shirley Historical Society (website). "Most Historic Small Town in the Nation." www.shirleyhistory.org/mosthistoric.htm

Shirley, Massachusetts (website). "Shirley Trails Information." www.shirley-ma.gov/Pages/ShirleyMA\_ConCom/trails.pdf

Squannacook and Nissitissit Rivers Sanctuary, Massachusetts Gen Law Chap. 132A Section 17 (1975)

Stop Aquatic Hitchhikers (website). http://stopaquatichitchhikers.org/

 $Sudbury\ Valley\ Trustees\ (website).\ "Stewardship."\ \textit{www.svtweb.org/properties/stewardship\#Coordinate}$ 

The Trust for Public Land and American Water Works Association. *The Source Protection Handbook: Using Land Conservation to Protect Local Drinking Water Supplies*, 2005. See: https://www.tpl.org/sites/default/files/cloud.tpl.org/pubs/water\_source\_protect\_hbook.pdf

Timpane-Padgham, Britta, Tim Beechie, and Terrie Klinger. "A systematic review of ecological attributes that confer resilience to climate change in environmental restoration." (PLOS, March 16, 2017). https://doi.org/10.1371/journal.pone.0173812

Townsend Historical Society (website). "Townsend Historical Society Properties." http://www.townsendhistoricalsociety.org/properties.html

Townsend Historical Society (website). www.townsendhistoricalsociety.org/ths.html

Townsend Open Space and Recreation Plan. 2013.

Trout Unlimited, Squann-A-Tissit chapter (website). https://squanatissit.org

United Nations World Commission on Environment and Development. "Report of the World Commission on Environment and Development: Our Common Future" (Brundtland Report), 1987.

United States Department of Agriculture (online PDF). "National Water and Climate Center NWCC Technical Note 99–1: Stream Visual Assessment Protocol," 1998. www.nrcs.usda.gov/Internet/FSE\_DOCU-MENTS/stelprdb1044776.pdf

United States Fish and Wildlife Service. Comprehensive Conservation Plan for Oxbow National Wildlife Refuge, January 2005.

United States Fish and Wildlife Service. Oxbow National Wildlife Refuge: Final Comprehensive Conservation Plan, February 2005.

United States Fish and Wildlife Service. Oxbow National Wildlife Refuge Comprehensive Conservation Plan, 2013.

United States Fish and Wildlife Service. "Survey and Evaluation of Wetlands and Wildlife Habitat, Fort Devens, MA," 1992.

United States Fish and Wildlife Service (website). "ECOS Environmental Conservation Online System: Blanding's turtle (Emydoidea blandingii)." https://ecos.fws.gov/ecp0/profile/speciesProfile?spcode=C05M

United States Fish and Wildlife Service (website). "ECOS Environmental Conservation Online System: Dwarf wedgemussel (Alasmidonta heterodon)." https://ecos.fws.gov/ecp0/profile/speciesProfile?sId=784

United States Environmental Protection Agency (website). "What is the National Rivers and Streams Assessment?" www.epa.gov/national-aquatic-resource-surveys/what-national-rivers-and-streams-assessment

United States Fish and Wildlife Service (website). "Year of the Turtle: Blanding's Turtle." www.fws.gov/ northeast/ecologicalservices/turtle/species/blandingsturtle.html

United States Geological Survey (website). "National Water Information System: Web Interface - USGS 01096000 Squannacook River near West Groton, MA." https://waterdata.usgs.gov/nwis/uv?site\_no=01096000

United States Geological Survey (website). "National Water Information System: Web Interface - USGS 01096500 Nashua River at East Pepperell, MA." https://waterdata.usgs.gov/ma/nwis/uv/?site\_ no=01096500&PARAmeter\_cd=00065,00060

University of Massachusetts (website). "Existing Greenways: Natural Resources - Twentieth Century Green Spaces and Greenways." www.umass.edu/greenway/Ma/Existing/MA-EG-nat.html

University of Massachusetts, Amherst (website). "Massachusetts Wildlife Climate Action Tool." https:// climateactiontool.org

University of New Hampshire Cooperative Extension (online PDF). "Habitat Stewardship Series-New Hampshire Wildlife Action Plan: Floodplain Forests." https://extension.unh.edu/resources/files/Resource000414\_ Rep436.pdf

University of New Hampshire Magazine (website). "Finicky Bugs." http://unhmagazine.unh.edu/f99/finickybugs.html

Upper Missisquoi and Trout Rivers Wild and Scenic River Study Committee (online PDF)." FAQs About Wild and Scenic Designation." https://docs.wixstatic.com/

Vallee, David. "Climate Trends in New England and Their Impact on Our Rivers." PowerPoint presentation at Nashua River Watershed Association 2017 Annual Meeting, Devens, Massachusetts, Nov. 2, 2017. See: http://nashuariverwatershed.org/images/pdf/Vallee\_NashuaRvrBasin\_Climotalk\_Nov2.pdf

Vermont Department of Environmental Conservation (online PDF). "Vermont DEC River Management Program: River Management Program River Corridor Protection and Management Fact Sheet." http://dec.vermont.gov/sites/dec/files/wsm/rivers/docs/rv\_rcprotectmanagefactsheet.pdf

Volmar, Michael. Images of America: Harvard, MA. Arcadia Publishing, June 25, 2003.

Wicklow, B.J., Cormier, T.A., Bishop, J.B., Devers, J., von Ottingen, S., 2017. "The conservation status of the brook floater mussel, Alasmidonta varicose, in the United states: trend in distribution, occurrence, and condition of populations." Northeast Association of Fish and Wildlife Agencies (NEAFWA) Regional Conservation Needs Grant Program. 225 pages.

Wikipedia (website). "Ina McHarg." https://en.wikipedia.org/wiki/Ian\_McHarg

Wild and Scenic Rivers Act of 1968, Public Law 90-542, 16 U.S.C. 1271 (1968).

## **Resources**

Central Nashua River, Squannassit, and Petapawag ACEC Nomination Reports

Ecological Inventory of Town-owned Properties Brookline, NH, Jeffry N. Littleton, September 29, 2015

Fort Devens Supplemental Environmental Information for Fort Devens Realignment III-c-45

History of Nashaway - Marge Darby, Millie Chandler

Lancaster's Trail Vision, 2016 - Montachusetts Regional Planning Commission

Massachusetts 2015 State Wildlife Action Plan

New Hampshire 2015 Wildlife Action Plan

Open Space and Recreation Plans and Master Plans in all participating towns

Ayer https://issuu.com/conwaydesign/docs/ayer\_2015\_osrp

 $Dun stable \ www. dun stable-ma.gov/Pages/Dun stable MA\_B comm/Conservation/open.pdf$ 

Groton www.townofgroton.org//DesktopModules/Bring2mind/DMX/ Download.aspx?PortalId=0&Entry-Id=13519

 $Harvard\ www. harvard. ma. us/Pages/Harvard MA\_B Comm/Conservation/\ 2008\% 200 SRP\% 20 Final. pdf$ 

 $Lancaster\ www.ci.lancaster.ma.us/Pages/LancasterMA\_WebDocs/osrp$ 

Pepperell www.pepperell-mass.com/DocumentCenter/View/103

Shirley www.shirley-ma.gov/Pages/ShirleyMA\_ConCom/shirleyosrp\_2014.pdf

 $Townsend\ www.townsend.ma.us/Pages/TownsendMA\_Bcomm/ConCom/OpenspaceDocs/\ OSRPSection/OpenspaceDocs/OpenspaceDocs/OSRPSection/OpenspaceDocs/OSRPSection/OpenspaceDocs/OSRPSection/OpenspaceDocs/OSRPSection/OpenspaceDocs/OSRPSection/OpenspaceDocs/OSRPSection/OpenspaceDocs/OSRPSection/OpenspaceDocs/OSRPSection/OpenspaceDocs/OSRPSection/OpenspaceDocs/OSRPSection/OpenspaceDocs/OSRPSection/OpenspaceDocs/OSRPSection/OpenspaceDocs/OSRPSection/OpenspaceDocs/OSRPSection/OpenspaceDocs/OSRPSection/OpenspaceDocs/OSRPSection/OpenspaceDocs/OSPPS$ 

Massachusetts Historical Commission Reconnaissance Survey Town Report for the following towns: Ayer; Dunstable; Groton; Harvard; Lancaster; Pepperell; Shirley; Townsend

Massachusetts Heritage Landscape Inventory Program's Freedom's Way Landscape Inventory, June 2006: "Ayer Reconnaissance Report"; "Dunstable Reconnaissance Report"; and "Harvard Reconnaissance Report."

## **Experts and Individuals Consulted**

Larry Anderson - Author, Benton MacKaye: Conservationist, Planner and Creator of the Appalachian Trail

Neil Angus – Environmental Planner, Devens Enterprise Commission

Mark Archambault – former Smart Growth Circuit Rider, Nashua River Watershed Association

Dave Armstrong – Director, Squan-a-Tissit Chapter of Trout Unlimited and Hydrologist, Surface Water Quality Studies, USGS New England Water Science Center

Jordan Bailey – Stewardship Coordinator, Piscataquog Land Conservancy

Michael Bailey - Assistant Project Leader, Central New England Fish and Wildlife Conservation Office, US Fish and Wildlife Service

Jeffrey Barbaro - Chief, Groundwater Hydrology Studies, USGS New England Water Science Center

Celeste Philbrick Barr – Education & Community Affairs Director, Beaver Brook Association

John Barrett -- Townsend Historical Society

Therese Beaudoin -- Watershed Coordinator, Massachusetts Department of Environmental Protection

Roger Breeze – Bolton Historical Society

Chris Buelow -- Restoration Ecologist, Natural Heritage and Endangered Species Program, Massachusetts Division of Fisheries and Wildlife

Suzanne Cherau, MA, RPA -- Senior Archaeologist, The Public Archaeology Laboratory, Inc.

Betsy Colburn, Ph.D. -- Aquatic Ecologist, Harvard Forest

Marge Darby - Co-Author, *History of Nashaway* 

Tom Delaney -- Director, Department of Public Works, Groton

Cindy Delpapa -- Riverways Program Manager, Massachusetts Division of Ecological Restoration

Peter DiPasca, Jr. P.E. -- Environmental Compliance Manager, Hollingsworth & Vose

Michael Fleming – former Massachusetts Department of Conservation and Recreation

Anne Gagnon -- Land Agent, Massachusetts Division of Fisheries and Wildlife

Lynn Harper -- Habitat Protection Specialist, Natural Heritage and Endangered Species Program, Massachusetts Division of Fisheries and Wildlife

Richard Hartley - Fisheries Biologist, Massachusetts Division of Fisheries and Wildlife

Dr. Peter Hazelton -- Aquatic Ecologist, Massachusetts Division of Fisheries and Wildlife

Libby Herland - former Project Leader, US Fish and Wildlife Service, Eastern Massachusetts National Wildlife Refuge Complex, including Oxbow National Wildlife Refuge

Eino Kauppi – Angler, Townsend

References, Resources, and Experts Consulted Adam Kautza -- Coldwater Fisheries Project Leader, Massachusetts Division of Fisheries and Wildlife Tim Red Loon Kelly -- Lead Singer, Big Hill Singers, Nipmuc Nation Drew Kellner - former President, Beaver Brook Association Warren Kimball – former Massachusetts Department of Environmental Protection Michael Jones -- State Herpetologist, Massachusetts Natural Heritage & Endangered Species Program John Magee -- Fish Habitat Program Leader, New Hampshire Fish and Game Department Liisa Grady Marino - Owner, Vice President, Grady Research Meredith Marcinkewicz – Curator, Shirley Historical Society Robert Pine -- Director of Environmental Planning and Engineering and Principal, Pine and Swallow Environmental Tim Purinton – former Director, Massachusetts Division of Ecological Restoration Kathleen Puff -- Environmental & Safety Manager, Hollingsworth & Vose Rebecca Quinones - Rivers and Streams Project Leader, Massachusetts Division of Fisheries and Wildlife Martha Remington – Bolton Historical Society E. Heidi Ricci – Senior Policy Analyst, Massachusetts Audubon Todd Richards -- Assistant Director of Fisheries, Massachusetts Division of Fisheries and Wildlife Michael E. Roberts – Historian, Timelines, Inc. Mike Rosser – Director, Squan-a-Tissit Chapter of Trout Unlimited Barry Schwarzel -- Ayer Historical Commission Russ Schott - Director, Squan-a-Tissit Chapter of Trout Unlimited Peter Smith – Director of Natural Resources, Beaver Brook Association Bobbie Spiegelman – President, Groton Historical Society Marion Stoddart – Founding Director Emeritus, Nashua River Watershed Association Patricia Swain, Ph.D. -- retired Natural Community Ecologist, Natural Heritage and Endangered Species Program, Massachusetts Division of Fisheries and Wildlife Paula Terrasi – Conservation Agent, Town of Pepperell Dianne Timmins -- Coldwater Fisheries Program Leader, New Hampshire Fish and Game Department

Michael Veit -- Entomologist and Biology Teacher, Lawrence Academy

Michael Volmar -- former Archaeological Curator, Fruitlands Museum

Nicholas L. Venti -- Postdoctoral Research Fellow, The Massachusetts Geological Survey



Memorial Day commemoration on Squannacook River in Townsend, MA. Photo: Cindy Knox Photography.

# **Acronyms and Abbreviations**

Acronym	Definition
ACEC	Area of Critical Environmental Concern
ADA	Encourage Americans with Disabilities Act
AMC	Appalachian Mountain Club
ATM	Annual Town Meeting
ATV	All-terrain vehicle
ВМР	Best Management Practice
CE	Conservation Easement
CFR	Coldwater Fisheries Resource
CMR	Code of Massachusetts Regulations
CPA	Community Preservation Act
CPC	Community Preservation Committee
CR	Conservation Restriction
CRM	Cultural Resource Management
CSO	Combined Sewer Overflows
CSPA	New Hampshire Comprehensive Shoreland Protection Act
CVP	Certified Vernal Pool
DCR	Massachusetts Department of Conservation and Recreation
DEP	Massachusetts Department of Environmental Protection
DER	Massachusetts Division of Ecological Restoration

Acronym	Definition
DES	New Hampshire Department of Environmental Services
DFG	Massachusetts Department of Fish and Game
DFW	Massachusetts Division of Fisheries and Wildlife
DOR	Department of Revenue
DOT	Department of Transportation
DPW	Department of Public Works
DRED	New Hampshire Department of Resources and Economic Development
DWPC	Division of Water Pollution Control
EID	Massachusetts Eco Industrial Development
EOEEA	Massachusetts Executive Office of Energy and Environmental Affairs
EPA	US Environmental Protection Agency
FEMA	Federal Emergency Management Agency
FERC	Federal Energy Regulatory Commission
FIRM	Flood Insurance Rate Maps
FWHA	Freedom's Way Heritage Association
FWNHA	Freedom's Way National Heritage Area
FWS	US Fish and Wildlife Service
GIS	Geographical Information Systems
GPS	Global Positioning System
H&V	Hollingsworth and Vose Company
HDPE	High density polyethylene pipe
HOSPD	Hollis Open Space Planned Development
IBA	Important Bird Area
IDDE	Illicit Discharge Detection and Elimination
ISMCP	Invasive Species Monitoring and Control Plan
LCHIP	Land and Community Heritage Investment Program
LED	Light-emitting diode
LID	Low Impact Development
LWCF	Land and Water Conservation Fund
LWM	Large woody material
MA	Massachusetts
MCI	Massachusetts Correctional Institution
MESA	Massachusetts Endangered Species Act
МНС	Massachusetts Historical Commission
MRPC	Montachusett Regional Planning Commission
MS4	Municipal Separate Stormwater Sewer Systems
MWRA	Massachusetts Water Resource Authority
NAGPRA	Native American Graves Protection and Repatriation Act
NCT	Nashoba Conservation Trust

NEFF New England Forestry Foundation NGO Non-Governmental Organization NH New Hampshire NHB New Hampshire Natural Heritage Bureau NHESP Massachusetts Natural Heritage and Endangered Species Program NMCOG Northern Middlesex Council of Governments NOI Notice of Intent NPDES National Pollutant Discharge Elimination System NPS National Park Service NRPC Nashua Regional Planning Commission NRRT Nashua River Rail Trail NRWA Nashua River Watershed Association NWCC National Water and Climate Center NWR National Wildlife Refuge ONWR Oxbow National Wildlife Refuge ORRV Outstandingly Remarkable Resource Values ORW Outstanding Resource Waters OSD-PRD Open Space Conservation and Planned Residential Development OSPD Open Space Planned Development OSRD Open Space Residential Development OSRD Open Space and Recreation Plan PAB Public Access Board PHC Pepperell Hydro Company, LLC PP/SO Pitch Pine/Scrub Oak PSA Public Service Announcements PVP Potential Vernal Pool RFTA Refuge Devens Reserve Forces Training Area Devens RGPCD Residential Gallons Per Capita Day RPA Rivers Protection Act RPC Regional Planning Commission RSA Revised Statutes Annotated SGCN Species of Greatest Conservation Need SNRS Squannacook and Nissitissit Rivers Sanctuary SP Special Exception	Acronym	Definition
NGO Non-Governmental Organization NH New Hampshire NHB New Hampshire Natural Heritage Bureau NHESP Massachusetts Natural Heritage and Endangered Species Program NMCOG Northern Middlesex Council of Governments NOI Notice of Intent NPDES National Pollutant Discharge Elimination System NPS National Park Service NRPC Nashua Regional Planning Commission NRRT Nashua River Rail Trail NRWA Nashua River Watershed Association NWCC National Water and Climate Center NWR National Wildlife Refuge ONWR Oxbow National Wildlife Refuge ORW Outstandingly Remarkable Resource Values ORW Outstanding Resource Waters OSD-PRD Open Space Conservation and Planned Residential Development OSRD Open Space Residential Development OSRD Open Space Residential Development OSRD Open Space and Recreation Plan PAB Public Access Board PHC Pepperell Hydro Company, LLC PP/SO Pitch Pine/Scrub Oak PSA Public Service Announcements PVP Potential Vernal Pool RFTA Refuge Devens Reserve Forces Training Area Devens RGPCD Residential Gallons Per Capita Day RPA Rivers Protection Act RPC Regional Planning Commission RSA Revised Statutes Annotated SGCN Species of Greatest Conservation Need SNRS Squannacook and Nissitissit Rivers Sanctuary	NEFF	New England Forestry Foundation
NH New Hampshire NHB New Hampshire Natural Heritage Bureau NHESP Massachusetts Natural Heritage and Endangered Species Program NMCOG Northern Middlesex Council of Governments NOI Notice of Intent NPDES National Pollutant Discharge Elimination System NPS National Park Service NRPC Nashua Regional Planning Commission NRRT Nashua River Rail Trail NRWA Nashua River Watershed Association NWCC National Water and Climate Center NWR National Wildlife Refuge ONWR Oxbow National Wildlife Refuge ORRV Outstandingly Remarkable Resource Values ORW Outstanding Resource Waters OSD-PRD Open Space Conservation and Planned Residential Development OSPD Open Space Planned Development OSRD Open Space Residential Development OSRP Open Space and Recreation Plan PAB Public Access Board PHC Pepperell Hydro Company, LLC PP/SO Pitch Pine/Scrub Oak PSA Public Service Announcements PVP Potential Vernal Pool RFTA Refuge Devens Reserve Forces Training Area Devens RGPCD Residential Gallons Per Capita Day RPA Rivers Protection Act RPC Regional Planning Commission RSA Revised Statutes Annotated SGCN Species of Greatest Conservation Need SNRS Squannacook and Nissitissit Rivers Sanctuary	NGO	
NHESP Massachusetts Natural Heritage and Endangered Species Program  NMCOG Northern Middlesex Council of Governments  NOI Notice of Intent  NPDES National Pollutant Discharge Elimination System  NPS National Park Service  NRPC Nashua Regional Planning Commission  NRRT Nashua River Rail Trail  NRWA Nashua River Watershed Association  NWCC National Water and Climate Center  NWR National Wildlife Refuge  ONWR Oxbow National Wildlife Refuge  ORRV Outstandingly Remarkable Resource Values  ORW Outstanding Resource Waters  OSD-PRD Open Space Conservation and Planned Residential Development  OSRD Open Space Planned Development  OSRD Open Space Residential Development  OSRP Open Space and Recreation Plan  PAB Public Access Board  PHC Pepperell Hydro Company, LLC  PP/SO Pitch Pine/Scrub Oak  PSA Public Service Announcements  PVP Potential Vernal Pool  RFTA Refuge Devens Reserve Forces Training Area Devens  RGPCD Residential Gallons Per Capita Day  RPA Rivers Protection Act  RPC Regional Planning Commission  RSA Revised Statutes Annotated  SGCN Species of Greatest Conservation Need  SNRS Squannacook and Nissitissit Rivers Sanctuary	NH	
NHESP Massachusetts Natural Heritage and Endangered Species Program  NMCOG Northern Middlesex Council of Governments  NOI Notice of Intent  NPDES National Pollutant Discharge Elimination System  NPS National Park Service  NRPC Nashua Regional Planning Commission  NRRT Nashua River Rail Trail  NRWA Nashua River Watershed Association  NWCC National Water and Climate Center  NWR National Wildlife Refuge  ONWR Oxbow National Wildlife Refuge  ORRV Outstandingly Remarkable Resource Values  ORW Outstanding Resource Waters  OSD-PRD Open Space Conservation and Planned Residential Development  OSPD Open Space Planned Development  OSRD Open Space Residential Development  OSRP Open Space and Recreation Plan  PAB Public Access Board  PHC Pepperell Hydro Company, LLC  PP/SO Pitch Pine/Scrub Oak  PSA Public Service Announcements  PVP Potential Vernal Pool  RFTA Refuge Devens Reserve Forces Training Area Devens  RGPCD Residential Gallons Per Capita Day  RPA Rivers Protection Act  RPC Regional Planning Commission  RSA Revised Statutes Annotated  SGCN Species of Greatest Conservation Need  SNRS Squannacook and Nissitissit Rivers Sanctuary	NHB	New Hampshire Natural Heritage Bureau
NOI Notice of Intent  NPDES National Pollutant Discharge Elimination System  NPS National Park Service  NRPC Nashua Regional Planning Commission  NRRT Nashua River Rail Trail  NRWA Nashua River Watershed Association  NWCC National Water and Climate Center  NWR National Wildlife Refuge  ONWR Oxbow National Wildlife Refuge  ORRV Outstandingly Remarkable Resource Values  ORW Outstanding Resource Waters  OSD-PRD Open Space Conservation and Planned Residential Development  OSRD Open Space Planned Development  OSRD Open Space Residential Development  OSRP Open Space and Recreation Plan  PAB Public Access Board  PHC Pepperell Hydro Company, LLC  PP/SO Pitch Pine/Scrub Oak  PSA Public Service Announcements  PVP Potential Vernal Pool  RFTA Refuge Devens Reserve Forces Training Area Devens  RGPCD Residential Gallons Per Capita Day  RPA Rivers Protection Act  RPC Regional Planning Commission  RSA Revised Statutes Annotated  SGCN Species of Greatest Conservation Need  SNRS Squannacook and Nissitissit Rivers Sanctuary	NHESP	Massachusetts Natural Heritage and Endangered Species
NPDES National Pollutant Discharge Elimination System NPS National Park Service NRPC Nashua Regional Planning Commission NRRT Nashua River Rail Trail NRWA Nashua River Watershed Association NWCC National Water and Climate Center NWR National Wildlife Refuge ONWR Oxbow National Wildlife Refuge ONWR Outstandingly Remarkable Resource Values ORW Outstanding Resource Waters OSD-PRD Open Space Conservation and Planned Residential Development OSPD Open Space Planned Development OSRD Open Space Residential Development OSRP Open Space and Recreation Plan PAB Public Access Board PHC Pepperell Hydro Company, LLC PP/SO Pitch Pine/Scrub Oak PSA Public Service Announcements PVP Potential Vernal Pool RFTA Refuge Devens Reserve Forces Training Area Devens RGPCD Residential Gallons Per Capita Day RPA Rivers Protection Act RPC Regional Planning Commission RSA Revised Statutes Annotated SGCN Species of Greatest Conservation Need SNRS Squannacook and Nissitissit Rivers Sanctuary	NMCOG	Northern Middlesex Council of Governments
NPS National Park Service  NRPC Nashua Regional Planning Commission  NRRT Nashua River Rail Trail  NRWA Nashua River Watershed Association  NWCC National Water and Climate Center  NWR National Wildlife Refuge  ONWR Oxbow National Wildlife Refuge  ORRV Outstandingly Remarkable Resource Values  ORW Outstanding Resource Waters  OSD-PRD Open Space Conservation and Planned Residential Development  OSPD Open Space Planned Development  OSRD Open Space Residential Development  OSRP Open Space and Recreation Plan  PAB Public Access Board  PHC Pepperell Hydro Company, LLC  PP/SO Pitch Pine/Scrub Oak  PSA Public Service Announcements  PVP Potential Vernal Pool  RFTA Refuge Devens Reserve Forces Training Area Devens  RGPCD Residential Gallons Per Capita Day  RPA Rivers Protection Act  RPC Regional Planning Commission  RSA Revised Statutes Annotated  SGCN Species of Greatest Conservation Need  SNRS Squannacook and Nissitissit Rivers Sanctuary	NOI	Notice of Intent
NRPC Nashua Regional Planning Commission  NRRT Nashua River Rail Trail  NRWA Nashua River Watershed Association  NWCC National Water and Climate Center  NWR National Wildlife Refuge  ONWR Oxbow National Wildlife Refuge  ORRV Outstandingly Remarkable Resource Values  ORW Outstanding Resource Waters  OSD-PRD Open Space Conservation and Planned Residential Development  OSPD Open Space Planned Development  OSRD Open Space Residential Development  OSRP Open Space and Recreation Plan  PAB Public Access Board  PHC Pepperell Hydro Company, LLC  PP/SO Pitch Pine/Scrub Oak  PSA Public Service Announcements  PVP Potential Vernal Pool  RFTA Refuge Devens Reserve Forces Training Area Devens  RGPCD Residential Gallons Per Capita Day  RPA Rivers Protection Act  RPC Regional Planning Commission  RSA Revised Statutes Annotated  SGCN Species of Greatest Conservation Need  SNRS Squannacook and Nissitissit Rivers Sanctuary	NPDES	National Pollutant Discharge Elimination System
NRRT Nashua River Rail Trail  NRWA Nashua River Watershed Association  NWCC National Water and Climate Center  NWR National Wildlife Refuge  ONWR Oxbow National Wildlife Refuge  ORRV Outstandingly Remarkable Resource Values  ORW Outstanding Resource Waters  OSD-PRD Open Space Conservation and Planned Residential Development  OSPD Open Space Planned Development  OSRD Open Space Residential Development  OSRP Open Space and Recreation Plan  PAB Public Access Board  PHC Pepperell Hydro Company, LLC  PP/SO Pitch Pine/Scrub Oak  PSA Public Service Announcements  PVP Potential Vernal Pool  RFTA Refuge Devens Reserve Forces Training Area Devens  RGPCD Residential Gallons Per Capita Day  RPA Rivers Protection Act  RPC Regional Planning Commission  RSA Revised Statutes Annotated  SGCN Species of Greatest Conservation Need  SNRS Squannacook and Nissitissit Rivers Sanctuary	NPS	National Park Service
NRWA Nashua River Watershed Association  NWCC National Water and Climate Center  NWR National Wildlife Refuge  ONWR Oxbow National Wildlife Refuge  ORRV Outstandingly Remarkable Resource Values  ORW Outstanding Resource Waters  OSD-PRD Open Space Conservation and Planned Residential Development  OSPD Open Space Planned Development  OSRD Open Space Residential Development  OSRP Open Space and Recreation Plan  PAB Public Access Board  PHC Pepperell Hydro Company, LLC  PP/SO Pitch Pine/Scrub Oak  PSA Public Service Announcements  PVP Potential Vernal Pool  RFTA Refuge Devens Reserve Forces Training Area Devens  RGPCD Residential Gallons Per Capita Day  RPA Rivers Protection Act  RPC Regional Planning Commission  RSA Revised Statutes Annotated  SGCN Species of Greatest Conservation Need  SNRS Squannacook and Nissitissit Rivers Sanctuary	NRPC	Nashua Regional Planning Commission
NWCC National Water and Climate Center  NWR National Wildlife Refuge  ONWR Oxbow National Wildlife Refuge  ORRV Outstandingly Remarkable Resource Values  ORW Outstanding Resource Waters  OSD-PRD Open Space Conservation and Planned Residential Development  OSPD Open Space Planned Development  OSRD Open Space Residential Development  OSRP Open Space and Recreation Plan  PAB Public Access Board  PHC Pepperell Hydro Company, LLC  PP/SO Pitch Pine/Scrub Oak  PSA Public Service Announcements  PVP Potential Vernal Pool  RFTA Refuge Devens Reserve Forces Training Area Devens  RGPCD Residential Gallons Per Capita Day  RPA Rivers Protection Act  RPC Regional Planning Commission  RSA Revised Statutes Annotated  SGCN Species of Greatest Conservation Need  SNRS Squannacook and Nissitissit Rivers Sanctuary	NRRT	Nashua River Rail Trail
NWR Oxbow National Wildlife Refuge ONWR Oxbow National Wildlife Refuge ORRV Outstandingly Remarkable Resource Values ORW Outstanding Resource Waters OSD-PRD Open Space Conservation and Planned Residential Development OSPD Open Space Planned Development OSRD Open Space Residential Development OSRP Open Space and Recreation Plan PAB Public Access Board PHC Pepperell Hydro Company, LLC PP/SO Pitch Pine/Scrub Oak PSA Public Service Announcements PVP Potential Vernal Pool RFTA Refuge Devens Reserve Forces Training Area Devens RGPCD Residential Gallons Per Capita Day RPA Rivers Protection Act RPC Regional Planning Commission RSA Revised Statutes Annotated SGCN Species of Greatest Conservation Need SNRS Squannacook and Nissitissit Rivers Sanctuary	NRWA	Nashua River Watershed Association
ONWR Oxbow National Wildlife Refuge ORRV Outstandingly Remarkable Resource Values ORW Outstanding Resource Waters OSD-PRD Open Space Conservation and Planned Residential Development OSPD Open Space Planned Development OSRD Open Space Residential Development OSRP Open Space and Recreation Plan PAB Public Access Board PHC Pepperell Hydro Company, LLC PP/SO Pitch Pine/Scrub Oak PSA Public Service Announcements PVP Potential Vernal Pool RFTA Refuge Devens Reserve Forces Training Area Devens RGPCD Residential Gallons Per Capita Day RPA Rivers Protection Act RPC Regional Planning Commission RSA Revised Statutes Annotated SGCN Species of Greatest Conservation Need SNRS Squannacook and Nissitissit Rivers Sanctuary	NWCC	National Water and Climate Center
ORRV Outstandingly Remarkable Resource Values ORW Outstanding Resource Waters OSD-PRD Open Space Conservation and Planned Residential Development OSPD Open Space Planned Development OSRD Open Space Residential Development OSRP Open Space and Recreation Plan PAB Public Access Board PHC Pepperell Hydro Company, LLC PP/SO Pitch Pine/Scrub Oak PSA Public Service Announcements PVP Potential Vernal Pool RFTA Refuge Devens Reserve Forces Training Area Devens RGPCD Residential Gallons Per Capita Day RPA Rivers Protection Act RPC Regional Planning Commission RSA Revised Statutes Annotated SGCN Species of Greatest Conservation Need SNRS Squannacook and Nissitissit Rivers Sanctuary	NWR	National Wildlife Refuge
ORW Outstanding Resource Waters OSD-PRD Open Space Conservation and Planned Residential Development OSPD Open Space Planned Development OSRD Open Space Residential Development OSRP Open Space and Recreation Plan PAB Public Access Board PHC Pepperell Hydro Company, LLC PP/SO Pitch Pine/Scrub Oak PSA Public Service Announcements PVP Potential Vernal Pool RFTA Refuge Devens Reserve Forces Training Area Devens RGPCD Residential Gallons Per Capita Day RPA Rivers Protection Act RPC Regional Planning Commission RSA Revised Statutes Annotated SGCN Species of Greatest Conservation Need SNRS Squannacook and Nissitissit Rivers Sanctuary	ONWR	Oxbow National Wildlife Refuge
OSD-PRD Open Space Conservation and Planned Residential Development OSPD Open Space Planned Development OSRD Open Space Residential Development OSRP Open Space and Recreation Plan PAB Public Access Board PHC Pepperell Hydro Company, LLC PP/SO Pitch Pine/Scrub Oak PSA Public Service Announcements PVP Potential Vernal Pool RFTA Refuge Devens Reserve Forces Training Area Devens RGPCD Residential Gallons Per Capita Day RPA Rivers Protection Act RPC Regional Planning Commission RSA Revised Statutes Annotated SGCN Species of Greatest Conservation Need SNRS Squannacook and Nissitissit Rivers Sanctuary	ORRV	Outstandingly Remarkable Resource Values
Development  OSPD Open Space Planned Development  OSRD Open Space Residential Development  OSRP Open Space and Recreation Plan  PAB Public Access Board  PHC Pepperell Hydro Company, LLC  PP/SO Pitch Pine/Scrub Oak  PSA Public Service Announcements  PVP Potential Vernal Pool  RFTA Refuge Devens Reserve Forces Training Area Devens  RGPCD Residential Gallons Per Capita Day  RPA Rivers Protection Act  RPC Regional Planning Commission  RSA Revised Statutes Annotated  SGCN Species of Greatest Conservation Need  SNRS Squannacook and Nissitissit Rivers Sanctuary	ORW	Outstanding Resource Waters
OSRD Open Space Residential Development OSRP Open Space and Recreation Plan PAB Public Access Board PHC Pepperell Hydro Company, LLC PP/SO Pitch Pine/Scrub Oak PSA Public Service Announcements PVP Potential Vernal Pool RFTA Refuge Devens Reserve Forces Training Area Devens RGPCD Residential Gallons Per Capita Day RPA Rivers Protection Act RPC Regional Planning Commission RSA Revised Statutes Annotated SGCN Species of Greatest Conservation Need SNRS Squannacook and Nissitissit Rivers Sanctuary	OSD-PRD	·
OSRP Open Space and Recreation Plan  PAB Public Access Board  PHC Pepperell Hydro Company, LLC  PP/SO Pitch Pine/Scrub Oak  PSA Public Service Announcements  PVP Potential Vernal Pool  RFTA Refuge Devens Reserve Forces Training Area Devens  RGPCD Residential Gallons Per Capita Day  RPA Rivers Protection Act  RPC Regional Planning Commission  RSA Revised Statutes Annotated  SGCN Species of Greatest Conservation Need  SNRS Squannacook and Nissitissit Rivers Sanctuary	OSPD	Open Space Planned Development
PAB Public Access Board  PHC Pepperell Hydro Company, LLC  PP/SO Pitch Pine/Scrub Oak  PSA Public Service Announcements  PVP Potential Vernal Pool  RFTA Refuge Devens Reserve Forces Training Area Devens  RGPCD Residential Gallons Per Capita Day  RPA Rivers Protection Act  RPC Regional Planning Commission  RSA Revised Statutes Annotated  SGCN Species of Greatest Conservation Need  SNRS Squannacook and Nissitissit Rivers Sanctuary	OSRD	Open Space Residential Development
PHC Pepperell Hydro Company, LLC  PP/SO Pitch Pine/Scrub Oak  PSA Public Service Announcements  PVP Potential Vernal Pool  RFTA Refuge Devens Reserve Forces Training Area Devens  RGPCD Residential Gallons Per Capita Day  RPA Rivers Protection Act  RPC Regional Planning Commission  RSA Revised Statutes Annotated  SGCN Species of Greatest Conservation Need  SNRS Squannacook and Nissitissit Rivers Sanctuary	OSRP	Open Space and Recreation Plan
PP/SO Pitch Pine/Scrub Oak PSA Public Service Announcements PVP Potential Vernal Pool RFTA Refuge Devens Reserve Forces Training Area Devens RGPCD Residential Gallons Per Capita Day RPA Rivers Protection Act RPC Regional Planning Commission RSA Revised Statutes Annotated SGCN Species of Greatest Conservation Need SNRS Squannacook and Nissitissit Rivers Sanctuary	PAB	Public Access Board
PSA Public Service Announcements  PVP Potential Vernal Pool  RFTA Refuge Devens Reserve Forces Training Area Devens  RGPCD Residential Gallons Per Capita Day  RPA Rivers Protection Act  RPC Regional Planning Commission  RSA Revised Statutes Annotated  SGCN Species of Greatest Conservation Need  SNRS Squannacook and Nissitissit Rivers Sanctuary	PHC	Pepperell Hydro Company, LLC
PVP Potential Vernal Pool  RFTA Refuge Devens Reserve Forces Training Area Devens  RGPCD Residential Gallons Per Capita Day  RPA Rivers Protection Act  RPC Regional Planning Commission  RSA Revised Statutes Annotated  SGCN Species of Greatest Conservation Need  SNRS Squannacook and Nissitissit Rivers Sanctuary	PP/SO	Pitch Pine/Scrub Oak
RFTA Refuge Devens Reserve Forces Training Area Devens RGPCD Residential Gallons Per Capita Day RPA Rivers Protection Act RPC Regional Planning Commission RSA Revised Statutes Annotated SGCN Species of Greatest Conservation Need SNRS Squannacook and Nissitissit Rivers Sanctuary	PSA	Public Service Announcements
RGPCD Residential Gallons Per Capita Day  RPA Rivers Protection Act  RPC Regional Planning Commission  RSA Revised Statutes Annotated  SGCN Species of Greatest Conservation Need  SNRS Squannacook and Nissitissit Rivers Sanctuary	PVP	Potential Vernal Pool
RPA Rivers Protection Act  RPC Regional Planning Commission  RSA Revised Statutes Annotated  SGCN Species of Greatest Conservation Need  SNRS Squannacook and Nissitissit Rivers Sanctuary	RFTA	Refuge Devens Reserve Forces Training Area Devens
RPC Regional Planning Commission  RSA Revised Statutes Annotated  SGCN Species of Greatest Conservation Need  SNRS Squannacook and Nissitissit Rivers Sanctuary	RGPCD	Residential Gallons Per Capita Day
RSA Revised Statutes Annotated  SGCN Species of Greatest Conservation Need  SNRS Squannacook and Nissitissit Rivers Sanctuary	RPA	Rivers Protection Act
SGCN Species of Greatest Conservation Need SNRS Squannacook and Nissitissit Rivers Sanctuary	RPC	Regional Planning Commission
SNRS Squannacook and Nissitissit Rivers Sanctuary	RSA	Revised Statutes Annotated
	SGCN	Species of Greatest Conservation Need
SP Special Exception	SNRS	Squannacook and Nissitissit Rivers Sanctuary
	SP	Special Exception
SWQS Surface Water Quality Standards	SWQS	Surface Water Quality Standards
UFW Unaccounted for water	UFW	Unaccounted for water
URL Uniform Resource Locator	URL	Uniform Resource Locator
USFWS US Fish and Wildlife Service	USFWS	US Fish and Wildlife Service
USGS US Geological Service	USGS	US Geological Service

## Acronyms and Abbreviations

Acronym	Definition
VP	Vernal Pool
VRI	Visual Resource Inventory
WCE	Wildlife Conservation Easement
WCR	Wildlife Conservation Restriction
WMA	Massachusetts Wildlife Management Area
WPB	Wetland Protection Bylaw
WRPOD	Water Resource Protection Overlay District
WWTF	Wastewater Treatment Facility



Nashua River at the Petapawag site in Groton, original oil painting by Heather Stoddart Barros, created in honor of the 85th birthday of her mother, Marion Stoddart, a founder of the Nashua River Watershed Association and a champion of permanently protecting a greenway along both sides of the rivers and their tributaries.





Nashua River. Photo: Ken Hartlage



Squannacook River. Photo: Joan Wotkowicz




Nissitissit River. Photo: Cindy Knox Photography

# Nashua, Squannacook, and Nissitissit Rivers Stewardship Plan Appendices







## **Appendix A: Dams**



Ayer Ice House (now Grady Research) on the Nashua River in Harvard, MA.

Two historic run-of-river hydropower dams are located on the reach of the Nashua River proposed for designation: Ice House Dam in Ayer, owned by Ice House Partners, Inc. and Pepperell Dam in Pepperell, MA, owned by Pepperell Hydro Co. (a subsidiary of Eagle Creek Renewable Energy).

On the Squannacook River, there is one working run-of-river dam owned by Hollingsworth and Vose in West Groton, and four non-working historic runof-river dams, including: the Squannacook Dam in West Groton and the Townsend Dam, Adams Dam and Mason Road Dam in Townsend.

The Turner Dam on the Nissitissit River was removed in 2015 with federal, state, local and private funding and partnerships. The only other dam on the Nissitissit, the Guarnottas Dam, is breached; only remnants remain below the waterline.

All of the existing dams have important historical and cultural values deeply rooted in the history of the communities and their early development.



Falls at Ayer Ice House Dam.

## **Working Dams**

### **Pepperell Dam**

The first paper mill was established at the site near the current Pepperell Dam in either 1834 or 1835.1 Historical documents indicate the first dam was built at Babbitasset Falls (on the Nashua River) in the early 1860s. The location and layout of the dam changed over the years, and the current dam and powerhouse were built in 1920 by the Pepperell Paper Company.<sup>2</sup> The Pepperell Paper Company closed in the early 2000s, and Pepperell Hydro Company, LLC (PHC) purchased the property in 2004. The power plant was grandfathered for operation under the Federal Energy Regulatory Commission (FERC) until upgrades were begun in 2007 by PHC, triggering the need for a FERC license.

At the request of the NPS, the PHC project area was excluded from the Nashua River Wild and Scenic Rivers Study Act, so as not to have the Wild and Scenic River Study efforts interfere with PHC obtaining a FERC license. Subsequently, the NPS confirmed to FERC by letter dated July 17, 2015 that the licensing of the Pepperell Project would

<sup>1</sup> Pepperell "History of the Town," http://www.town.pepperell.ma.us/131/History-of-the-Town.

<sup>2</sup> Pepperell Hydro Company, LLC; FERC Order Issuing Original License Project, P-12721-006, Sept. 8, 2015.

not be in conflict with the Wild and Scenic River Study. PHC received a FERC license in 2015 (FERC Project Number P-12721), and in 2016 PHC was sold to Eagle Creek Renewable Energy (retaining the PHC name for the project).

The dam operates as run-of-river (outflow from the project equals inflow at all times) and is 23.5-feet high, with 3-foot-high flashboards, and is 251-feet long. Flow from the Nashua River flows through a gated intake structure to a 565.5-foot long penstock. Pepperell Hydro releases a minimum flow of 15 cubic feet per second (cfs) or inflow (whichever is less) into the bypassed reach over the spillway year round. The project includes a partially constructed permanent downstream passage facility for river herring.<sup>3</sup>

A Recreational Plan for the dam project area has been accepted by the FERC, and will include canoe and kayak portage areas around the dam as well as new parking facilities for paddlers. The FERC licensing requires eel passage and fish passage facilities, once enough anadromous fish have reached the dam from downriver.

There are numerous cultural, recreational, and scenic values associated with the river above and below the Pepperell Dam. These include the Nashua River Rail Trail, which follows the river on the east side; J. Harry Rich State Forest, which also abuts the river on the east; the historic Covered Bridge downriver from the dam; and the Petapawag Conservation Area and boat launch in Groton. Each year, approximately 1,200 students and adult chaperones paddle the Nashua River in the dam project area as part of the Nashua River Watershed Association's River Classroom® activities. The river is the site of numerous yearly bass fishing tournaments, and is a popular destination for hunting waterfowl. Thousands of canoeists and kayakers take to the river to enjoy the quiet and scenery, and it is a destination for birders to witness osprey and bald eagles fishing the river.

Challenges upriver from the dam include the nearly one hundred acres of invasive water chestnut plants and four other invasive aquatic plants that have taken hold there. As part of the FERC licensing for the dam, PHC reached a Settlement Agreement with Stakeholders and is providing funding to address the invasive plants through the established Nashua River Regional Aquatic Invasives Alliance.

The Study Committee and the National Park Service (consistent with the NPS letter of 7-2015) deem the facility to be compatible with a Wild and Scenic River designation as currently licensed and operating. The NPS Report to Congress will further document this finding. As such, the Pepperell Project will effectively be "grandfathered" as concerns the Wild and Scenic River designation, and the NPS will recommend a technical "exclusion" area be incorporated into the designation legislation to further codify this. This will in no way hinder the post-designation Stewardship Council from working cooperatively with Pepperell Hydro Company to protect and enhance river values consistent with the intent of the Stewardship Plan, including maintaining and improving river access, controlling invasive plants in the area above the dam, preventing migration of invasive plants below the dam, and otherwise enhancing the already remarkable values associated with the river into the future for the benefit of public use.

### Ice House Dam

The first dam at the current site of Ice House Dam dates back to the 1790s. The dam was used as a reference marker in laying out the towns, probably due to the rock outcrop in the riverbed, which served to anchor the dam. In 1907, a powerhouse was built to power trolley cars, and ice production began in the 1920s. Power production for ice manufacturing was stopped mid-century when refrigerators became popular.

<sup>3</sup> ibid

<sup>4</sup> Low Impact Hydropower Institute Certificate #44–Ice House Hydropower Project, Massachusetts, http://lowimpacthydro.org/lihi-certificate-44-ice-house-hydropower-project-massachusetts-ferc-12769/.

<sup>5</sup> ibid

Ice House Partners, Inc. restored the hydropower facility in the early 2000s, and received a FERC license exemption in 2008 (FERC Project Number P-12769). The facility is operated as run-of-river and consists of a 190-foot long, 12-foot high dam topped with 24-inch stoplogs. The Nashua River reach that is bypassed by operating the project (measured from the dam to the tailrace outlet) is about 300 feet long. A million gallon per day flow to the Nashua River is maintained in the bypassed reach year-round. 6

The Ice House project lies fully within the Oxbow National Wildlife Refuge. The river immediately up and down from the dam is riverine in nature, and affords paddlers and anglers every opportunity to enjoy the serene benefits of the Nashua River within the ONWR. Ice House Partners maintains a canoe put-in and take-out and fishing access on the opposite side of the river from the project works. Eel passage is maintained for elvers traveling upriver, but fish passage has not been required at the facility due to the existence of downstream fish blockages at other dam projects. The NRWA has hosted canoe and kayak-guided hand-pulls of small patches of invasive water chestnut plant upriver from the dam the past three years, which has nearly eliminated the plant from the reach.

The Study Committee and the National Park Service deem the facility to be compatible with a Wild and Scenic River designation as currently licensed and operating. The NPS Report to Congress will further document this finding. As such, the Ice House Project will effectively be "grandfathered" as concerns the Wild and Scenic River designation, and the NPS will recommend a technical "exclusion" area be incorporated into the designation legislation to further codify this. The exclusion area begins 700 feet upriver of the dam (latitude 42.55185; longitude -71.62135) and concludes 500 feet downriver of the dam (latitude 42.55325; longitude -71.61735). This

will in no way hinder the post-designation Stewardship Council from working cooperatively with Ice House Partners to protect and enhance river values consistent with the intent of the Stewardship Plan, including maintaining and improving river access, controlling invasive plants in the area above the dam, and otherwise enhancing the already remarkable values associated with the river into the future for the benefit of public use. The dam is deeded to Ice House Partners, Inc. and includes historical water rights, which will not be extinguished, impaired or interfered with by this designation.

## **Hollingsworth and Vose Dam**

The West Groton village, known as the Hollingsworth and Vose area mill village, was originally the site of a Federal Period starch mill. Paper manufacturing began at the site before the original mill burned in 1846, and continues today.<sup>7</sup> The village, consisting of the mill and approximately 20 houses, grew up around this industry.

H&V is now a specialty filter paper manufacturing company. The company maintains a small impoundment for process water. The dam was first constructed in the 1840s for the previous starch factory, but no original construction records are available. The dam's hydraulic height is 15 feet, and is 225 feet long, with the impounded volume of 350 acre-feet. Each year, 15-inch flashboards are installed in May and removed again in November. Water is withdrawn from the impounded area, and returned to the river downstream through a water treatment facility. H&V holds a National Pollutant Discharge Elimination System (NPDES) permit for this discharge.

Upriver of the dam, the H&V impoundment provides access to the Squannacook River for the NRWA's River Classroom® activities. Over 1,100 students and adult chaperones each year paddle north from the impoundment to learn about the

<sup>6</sup> Federal Energy Regulatory Commission, 122 FERC 62,262, Order Granting Exemption From Licensing, https://lowimpacthydro.org/assets/files/lihi-cert-app-files/APPENDIX-Order Granting Exemption.

<sup>7</sup> Groton Historical Commission, http://books.gpl.org/GPLDL3/HollingsworthVoseAreaFormA.pdf.

natural environment of the Squannacook River and its environs.

The Study Committee and the National Park Service deem the facility to be compatible with a Wild and Scenic River designation. The NPS Report to Congress will further document this finding, and although this project is not licensed by FERC, it does have a federal permit in the form of its NPDES discharge permit. As such, the H&V dam, together with its NPDES permit, will effectively be "grandfathered" as concerns the Wild and Scenic River designation, and the NPS will recommend a similar technical "exclusion" area be incorporated into the designation to further codify this. The exclusion area for the H&V dam is proposed to be approximately 2,665 feet downriver from the dam (latitude 42.60791; longitude -71.63240) and approximately 1,200 feet upriver to the shore of the impounded area (latitude 42.61421; longitude -71.63899). This will in no way hinder the post-designation Stewardship Council from working cooperatively with H&V to protect and enhance river values consistent with the intent of the Stewardship Plan into the future for the benefit of the public.

## **Non-Working Dams**

All the dams described below are run-of-river dams with no active current use.

### **Townsend Dam**

Dams have been recorded on this site back to the 1730s. The adjacent building called the Cooperage was built in 1733 as a mill for sawing boards. An historic gristmill is located at the site. The current dam, owned by Hollingsworth and Vose, was constructed in the 1870s and has no current active use. The dam's hydraulic height is 8.3 feet and its length is 93 feet.

The impoundment created by the dam is Harbor Pond, which is the end-point for the Squannacook River Canoe Race held each year by the Townsend Lions Club. Paddlers can maneuver up the Squannacook River above the dam, or put in below the dam and paddle down to Bertozzi Wildlife Management Area. The Squannacook River is a popular coldwater fishery. Groundbreaking for the Squannacook River Rail Trail will be held in late 2018, and will run alongside the river for three miles.

### **Squannacook River Dam**

Straddling the Groton-Shirley line in West Groton, this dam powered the former Groton Leatherboard Company. Currently having no active use, the dam is maintained by the Town of Groton. The dam is approximately 150 feet long and 18 feet high. It includes a concrete spillway on the left side that leads to a concrete outlet works. A low-level wooden outlet structure about 40 inches square is operated once each year, and is generally kept open a couple of inches. River Court Residences, a senior housing facility, abuts the dam on the eastern downriver side.

<sup>8</sup> Townsend Historical Society Properties, http://www.townsendhistoricalsociety.org/properties.html.

<sup>9</sup> Haley & Aldrich, "Squannacook River Dam Phase I Inspection/Evaluation," for the Town of Groton (October 17, 2017).

### **Adams Dam**

The run-of-river Adams dam was built in the early 1800s, and was used by Adams Mill. A mill building was present on the site until the 1970s, when it was torn down. The dam is currently owned by the Town of Townsend.

### **Mason Road Dam**

The Mason Road run-of-river dam was built in the early 1800s or earlier, and has no current active use. The stone dam is approximately 7.5 high. A 1915 Report to the Board of Water Commissioners of the City of Fitchburg, Massachusetts mentions this dam was no longer in active use at that time. 10

## **Non-working Dams Recommendation**

These non-working run-of-river dams need not be excluded from the proposed designation because they have little impact on the free-flowing character of the river and have important historical character that contributes to the proposed Wild and Scenic River designation. No federal permits or licenses exist related to these facilities. The Wild and Scenic River designation would not inhibit the maintenance and/or repair of these structures, nor would it inhibit dam removal in the event that a dam owner chose to pursue such removal. Any dam removal consideration must be consistent with state dam removal guidance and local interests.

<sup>10</sup> Fitchburg, Massachusetts, "Report to the Board of Water Commissioners of the City of Fitchburg upon Water Power Privileges affected by the diversion of the waters of Ashby Reservoir" (August 12, 1915).

### **Appendix B: Regulatory Review**



So-called "nursery log" in a local wetland is a miniature ecosystem. Photo: Kim King.

### **State Regulations for Resource Protection**

This chapter is a snapshot review of existing laws, regulations, programs and policies in Massachusetts and New Hampshire that enable and inform planning and resource protection efforts in the towns within this Stewardship Plan. It is designed to be useful as an information resource to communities and the future Stewardship Council.

Municipalities have important regulatory powers authorized under state laws governing land use that impact water quality and habitat. These include the framework to produce local Master Plans and Open Space Plans, as well as authority to adopt local bylaws including those addressing zoning, subdivision, Low Impact Development (LID), and wetlands.

### **Wetland Protection**

The Commonwealth of Massachusetts, through its Wetlands Protection Act, regulates all activities within a 100-foot buffer zone to all wetlands as defined in the Act. These include "...bank, riverfront area, fresh water wetland, coastal wetland, beach, dune, flat, marsh, meadow, or swamp bordering on the ocean or on any estuary, creek, river, stream, pond or lake, or any land under said waters of any land subject to tidal action, coastal storm flowage, or flooding."1

The **Rivers Protection Act** protects all land within 200 feet of the high water mark of rivers and perennial streams. Isolated lands subject to flooding greater than one-quarter acre with a water depth of six inches are also protected.

<sup>1</sup> Wetlands Protection Act, Massachusetts General Law Chapter 131 Section 40.

The Massachusetts **Wetlands Protection Act** identifies eight interests, which ideally all projects proposed within wetland resource areas must meet:

- 1. Protection of public and private water supplies
- 2. Protection of groundwater
- 3. Flood control
- 4. Prevention of storm damage
- 5. Prevention of pollution
- 6. Protection of land containing shellfish
- 7. Protection of wildlife habitat
- 8. Protection of fisheries

Home Rule powers under Article 89<sup>2</sup> of the Massachusetts Constitution have allowed more than half of Massachusetts's 351 cities and towns to adopt general (non-zoning) local wetland bylaws or ordinances. These bylaws and ordinances give Conservation Commissions further power to protect wetlands through enhanced buffer zones and other means.

The State of New Hampshire, on the other hand, has no statewide official buffer zone, although its Department of Environmental Services has a Wetlands Bureau that regulates activities in wetlands themselves. The New Hampshire legislature, through Revised Statutes Annotated RSA 482-A, allows municipalities to adopt local wetland protection ordinances, which can include provisions for buffer zones of various widths to provide additional protection above and beyond that afforded by the State. About 84 New Hampshire cities and towns have local wetland protection ordinances.

Since towns in both states can adopt local wetland protection bylaws and ordinances, the question then arises as to what width a buffer zone should be. Several studies have been conducted through the years to determine just how wide a buffer zone needs to be to protect certain values and functions of wetlands. These studies have shown that different

wetland values and functions require buffer zones of varying width. For instance, in order to filter out sediments and pollutants that would reach water bodies, wetlands may require a modest buffer zone of only 50 to 100 feet.

In order to protect the widest possible diversity of wildlife species that breed and live in wetlands, including amphibians that breed in wetlands but spend part of their life cycle in adjacent uplands, a wider buffer zone up to 700 feet wide is recommended. However, as such extremely wide buffers are often difficult to implement in many towns, the general practice is that a buffer of 100 feet provides a good deal of protection to wetlands and their associated wildlife habitat functions, while being a reasonable width to regulate.

In both Massachusetts and New Hampshire, the local Conservation Commissions are on the front lines of wetlands protection. In New Hampshire, their function is more advisory, whereas in Massachusetts they have the ability to issue permits for activities in and adjacent to wetlands. In both states, the Conservation Commissions are likely to draft local wetland protection bylaws and ordinances, although adoption requires approval of Town Meeting.

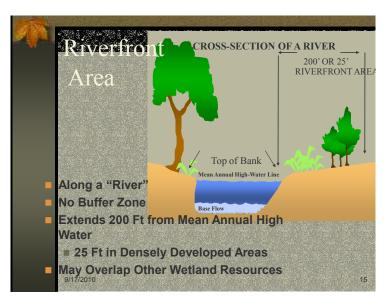
In each town, the Conservation Commission must weigh the environmental threats to wetlands against the political will to protect them. Some towns have public support for a reasonably wide buffer zone, whereas in others that is currently politically impractical. In the latter case, the Conservation Commission can set out to educate citizens on the important functions of wetlands and their contribution to our quality of life. Once people fully understand how valuable wetlands are, they are more likely to vote to approve a local wetlands bylaw or ordinance that provides more protection than state law provides.

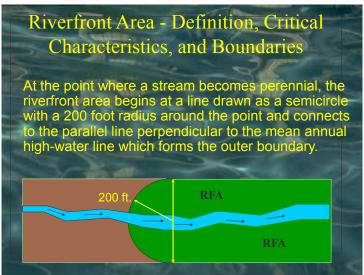
<sup>2</sup> Massachusetts Department of Revenue, Division of Local Services, Technical Assistance Section, (online PDF) "What is Home Rule" http://www.mass.gov/dor/docs/dls/mdmstuf/technical-assistance/best-practices/homerule.pdf.

### **River and Shoreland Protection**

In the Commonwealth of Massachusetts, the **Rivers Protection Act** (RPA), Chapter 258 of the laws of 1996, protects the shoreland areas along rivers and streams. The RPA creates a 200-foot wide riverfront area that extends along both banks of perennial rivers and streams. In certain urban areas where it is recognized that a natural buffer is no longer possible, a riverfront area of 25 feet has been designated.

The RPA does not set up a new permitting process or reviewing authority, but is administered by local Conservation Commissions and the Massachusetts Department of Environmental Protection, under the same procedures as the Wetlands Protection Act. Projects proposed within the riverfront area must meet the eight (8) purposes of the Massachusetts Wetlands Protection Act, which are listed in the preceding discussion of wetlands. The following figures illustrate the jurisdictional areas under the Massachusetts Rivers Protection Act.





Figures 1 and 2 Riverfront areas in the Massachusetts Rivers Protection Act. Source: Philip Nadeau, Massachusetts Dept. of Environmental Protection

In Massachusetts, the 1975 **Squannacook and Nissitissit Rivers Sanctuary Act** provides some additional protection to land adjoining those rivers in several of the participating towns in Massachusetts. The Act prohibits direct discharges of pollutants and stormwater into the waters of the two rivers. The short text of the act (MA Gen Law Chap. 132A § 17) follows:

**Section 17**. There is hereby established in the towns of Ashby, Groton, Pepperell, Shirley, Townsend and Lunenburg a protected area to be known as the Squannacook and Nissitissit Rivers Sanctuary. Said Squannacook and Nissitissit Rivers Sanctuary shall be comprised of the waters of the Squannacook River and its tributaries, to wit: Ash swamp, Ashby reservoir, Bayberry Hill Brook, Bixby Brook, Flat pond, Flat Pond Brook, Fitchburg reservoir, Locke Brook, Mason Brook, Pearl Hill Brook, Pumpkin Brook, Trap Fall Brook, Trout Brook, Walker Brook, Willard Brook, Witch Brook with the exclusion of that section of the Squannacook River from the Hollingsworth and Vose Dam at West Groton located approximately North 42° 36" 45°, West 71° 38" 7° on the U. S. Geological Survey map Shirley quadrangle to the confluence of the Nashua River; and the waters of the Nissitissit River and its tributaries to wit: Coon Tree Pond, Gulf Brook, Heald Pond, Mine Brook, Pork Barrel Pond, Park Barrel Pond Brook, Stewart Brook, Sucker Brook, Wolf Brook.

After the effective date of this act, no new discharge of treated or untreated sewage or other wastewater will be permitted to be discharged to the Squannacook and Nissitissit Rivers Sanctuary. For the purpose of this section, sewage shall mean the water-carried waste products or discharges from human beings, sink wastes, wash water, laundry wastes

and similar so-called domestic waters; wastewater shall mean sewage, liquid or water-carried waste products or discharges from human beings, sink wastes, wash water, laundry wastes and similar so-called domestic wastes, and also sewage, liquid or water-carried waste from industrial, commercial, municipal, private or other sources; and person shall mean any individual, association, partnership, corporation, company, business, organization, trust, estate, the commonwealth or any political subdivision thereof, any administrative agency, public or quasi-public corporation or body or any other legal entity or the legal representatives, agents, or assignees thereof.

No person shall install or construct, or cause to be installed or constructed, any new outfall, drainage pipe, ditch, channel or other conveyance to carry stormwater runoff, either directly or indirectly from any structure, parking lot, or storage yard, other than from a one- or two-family residence and appurtenant parking and storage facilities, into the Squannacook and Nissitissit Rivers Sanctuary or any tributaries thereof until plans have been approved by the planning board and conservation commission of the affected town in which the pipe, ditch, channel or other conveyance is located.

Said town may require the construction of any structure or structures or treatment works which it deems necessary to prevent the pollution of the Squannacook and Nissitissit Rivers Sanctuary by matter carried by such storm water runoff.

The attorney general shall take such action as may be necessary from time to time to enforce the provisions of this section. The superior court shall have jurisdiction in equity to enforce the provisions of this section. <sup>3</sup>

<sup>3</sup> Massachusetts Gen Law Chap. 132A § 17.

In New Hampshire, the Comprehensive Shoreland Protection Act (CSPA), RSA 483-B, is the State's regulatory approach to shoreland protection. It applies to all streams of fourth order<sup>4</sup> and greater, designated rivers, tidal waters and lakes, ponds and impoundments over 10 acres. The State maintains a directory of water bodies that are subject to the CSPA.

The CSPA applies to all development and land-use activities within 250 feet of the water's edge or the high water mark, which is called the "reference line." This entire 250-foot wide area is termed the protected shoreland. Within this protected shoreland, levels of protection vary, depending on the distance between the proposed impact and the reference line.

The most restrictive area is the "waterfront buffer," which extends from the reference line 50 feet landward. Within this zone, a natural buffer of native vegetation and natural ground cover must be maintained, with only minimal disturbance allowed. The next area out is the "natural woodland buffer," which must maintain a certain percentage of native vegetation and natural ground cover between 50 and 150 feet from the reference line. In order to determine the quantity of trees to remain within the waterfront buffer, the State has developed a point system that applies different scores to trees based on their diameter at breast height. A description of how this point system works can be found at the linked documents below. Between 150 and 250 feet of the reference line, there are no limitations on vegetation removal.

The CSPA places restrictions on impervious surfaces, lot subdivision, excavation, and filling within the protected shoreland. Lots may not have greater than 30% impervious cover. Developments proposing more than 20% impervious surfaces must install a stormwater management system to the satisfaction of the State. The guidance document prepared by the New Hampshire Department of Environmental

Services (NH DES) emphasizes low-impact development (LID) systems as the preferred stormwater management methodology. The New Hampshire DES recently published an environmental fact sheet detailing how vegetation must be maintained within the various areas of the protected shoreland: <a href="http://des.">http://des.</a> nh.gov/organization/commissioner/pip/factsheets/sp/documents/sp-5.pdf

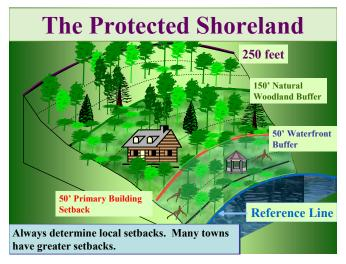


Figure: Jurisdictional areas in New Hampshire Comprehensive Shoreland Protection Act. Source: Jay Aube, Shoreland Protection Specialist, New Hampshire DES.

In addition to the Comprehensive Shoreland Protection Act, New Hampshire also has a Rivers Management and Protection Program, which was established in 1988 with the passage of RSA 483 to protect certain rivers, called designated rivers, for their outstanding natural and cultural resources. The program is administered by New Hampshire DES. More information on the New Hampshire statute, the Rivers Management and Protection Program, and a list of Designated Rivers can be found at the following URLs:

http://www.gencourt.state.nh.us/rsa/html/NHTOC/ NHTOC-L-483.htm

http://des.nh.gov/organization/divisions/water/wmb/ rivers/index.htm

https://www.des.nh.gov/organization/divisions/water/ wmb/rivers/desigriv.htm

<sup>4</sup> Stream order is a measure of the relative size of streams. The smallest tributaries are referred to as first-order streams, while the largest river in the world, the Amazon, is a twelfth-order waterway. First- through third-order streams are called headwater streams.

A similar program, called the Lakes Management and Protection Program, is applicable to New Hampshire lakes.

http://des.nh.gov/organization/divisions/water/wmb/lakes/categories/overview.htm

### Municipal Regulations for Resource Protection in the Study Area

This review summarizes the existing municipal regulations and planning documents in the towns participating in the Nashua, Squannacook, and Nissitissit Rivers Stewardship Plan. It shows how each town addresses the protection of the Outstandingly Remarkable Resource Values (ORRVs) and assesses the town's capacity to enforce and enhance regulatory measures to protect the ORRVs and the river corridors proposed for inclusion in the Nashua River Wild and Scenic River Corridor. Low Impact Development also helps retain and protect natural habitat for native plants and animals. The narrative analyzes the relevant municipal land use regulations, Master Plans, Open Space Plans, Recreation Plans, and other plans and policies of the participating towns.

The following major subjects and aspects of regulatory land-use controls are described for each participating towns:

- a. Master Planning The municipal Master Plan, Open Space and Recreation Plans, and other related pertinent plans.
- **b.** Land-Use Controls Provisions in municipal zoning bylaws (called ordinances in New Hampshire) and regulations
- Water Resources Zoning and Regulations

   Provisions for local wetland protection and stormwater management.
- **d.** Protection of Key Habitat and Natural Communities Relevant land protection and natural resource protection.
- **e. Planning Capacity** The town's resources in terms of a Town Planner or other planning

official, Wetland or Conservation Agent or Administrator and other staff, and whether towns have adopted programs, such as the Community Preservation Act in Massachusetts, that can provide some funding for conservation efforts.

### **Master Planning**

In both Massachusetts and New Hampshire, the municipal Master Plan serves as the framework that supports a town's regulatory measures, goals, and objectives relating to land use and development. Ideally, Master Plans are updated on a regular basis, with ten years considered the desired interval for assessing whether such Plans or sections of Plans are still current or need to be revised. For purposes of this Stewardship Plan, town **Master Plans** with a chapter devoted to the protection of water resources are considered superior to Plans in which water resources are described more generally under the chapter devoted to Natural Resource protection.

In Massachusetts, but not New Hampshire, towns are required to adopt State-approved "Open Space and Recreation Plans" if they want to be eligible for certain state-funded grant programs for the acquisition and improvement of open space and the development of recreational facilities.

The **Community Preservation Act** (CPA) is a smart growth tool that helps Massachusetts communities preserve open space and historic sites, create affordable housing, and develop outdoor recreational facilities.

CPA allows communities to create a local Community Preservation Fund for open space protection, historic preservation, affordable housing and outdoor recreation. Community preservation monies are raised locally through the imposition of a surcharge of not more than 3% of the tax levy against real property, and municipalities must adopt CPA by ballot referendum. To date, 172 municipalities in Massachusetts have adopted CPA. (See "Where Does CPA Funding Come From?" at <a href="http://www.communitypreservation.org/CPA\_Funding">http://www.communitypreservation.org/CPA\_Funding</a>.)

The CPA statute also creates a statewide Community Preservation Trust Fund, administered by the

Department of Revenue (DOR), which provides distributions each year to communities that have adopted CPA. These annual disbursements serve as an incentive for communities to pass CPA.

Each CPA community creates a local Community Preservation Committee (CPC) upon adoption of the Act, and this five-to-nine member board makes recommendations on CPA projects to the community's legislative body. This report will not describe each committee, but will note which towns have qualified and are participating in these programs as a wider indicator of their conservation-mindedness. (See "Community Preservation Committees - Composition and Duties" at http://communitypreservation. org/CPCs.)

### **Land-Use Controls**

Rather than examine the entirety of the scope of each town's zoning ordinance or bylaw, this Stewardship Plan focuses on those types of zoning and regulations that are most directly related to or can be used to enhance the protection of the ORRVs identified in this Stewardship Plan.

The first zoning tool that is examined is **Open Space** Residential Development (OSRD), also known as Natural Resource Protection Zoning, which is related to older, more basic approaches such as cluster zoning, conservation subdivision, or flexible zoning. Under this variation of subdivision development, a certain percentage of the entire parcel subject to development must be preserved as permanently protected open space, while generally permitting a similar number of housing units to be developed as in a conventional "grid" subdivision.

Over the years, the practice and standards for OSRD have evolved. The amount of open space preserved in early OSRDs was often low, in the range of 25% to 30% of the total tract area, often including large areas of wetlands and other undevelopable areas. The most recent standards for OSRD call for the preservation of at least 50% of the total tract being developed as open space, with no more than 50% of it, sometimes less, allowed to be wetlands or other undevelopable land. The open space areas thus set

aside can be linked to other protected land, preserving networks of open space across an entire town or on a regional level.

Early OSRD bylaws usually required that such developments obtain both subdivision and special permit approval, which can be a time-consuming, expensive, and uncertain permitting process for landowners and applicants. As a result, such bylaws often are not utilized for most development. Best practice now calls for OSRDs to be allowed "by right," meaning they are considered a preferred form of subdivision development that need only obtain subdivision approval.

Another important land-use control subject to regulation is development on steep slope areas, usually defined as slopes in excess of 15% or 20%. Development on steep slopes often leads to erosion problems that require expensive engineering solutions to prevent or correct. Development on slopes also often requires more extensive clearing and grading than development in more level areas, thereby removing more natural habitat and reducing the capacity of plants and soils to absorb precipitation.

Most towns do not specify a maximum slope for development per se (although some do), but rather limit the percentage maximum slope of roads and driveways, which indirectly helps to minimize development of such steep areas. These maximum permissible road and driveway slopes are often in the range of 10% to 15%. Some towns do a better job of addressing erosion control measures in their subdivision and site plan regulations. In general, the more specific such provisions are, the greater the erosion control.

Another important land use control is the maximum percent of a lot that may be rendered impervious to water. Hard surfaces such as asphalt, concrete, and even hard packed gravel can prevent water from infiltrating into the soil, resulting in rainwater running off the impervious surfaces. The runoff often is contaminated with petroleum products, road salt, pesticides, herbicides, lawn fertilizers, and other pollutants, which are then released into nearby water bodies. Increased imperviousness also reduces recharge of groundwater, which is important to maintain stream flows and water supplies. Reducing impervious surfaces by specifying a maximum lot coverage for buildings and parking lots can help to prevent stormwater runoff, which is now a leading cause of surface water pollution<sup>5</sup> according to the US Environmental Protection Agency. Parking requirements that reduce the number of required parking spaces or allow for shared parking between adjacent lots can also help reduce stormwater pollution.

Many towns have adopted aquifer protection overlay districts to protect their most important ground-water resource areas from pollution. These bylaws often prohibit the most risky land-uses, such as gas stations, underground storage tanks, certain industrial processes, dry cleaning, etc. from being sited over porous sand and gravel deposits (aquifers) that can supply a clean source of public drinking water. For other land uses, such overlay districts require a greater degree of care when building or undertaking certain activities.

As groundwater often supplies a large degree of "baseflow" to rivers and streams, especially in summer, protecting groundwater aquifers can help to safeguard water quality in coldwater streams hosting many of the ORRVs identified in this Stewardship Plan.

Floodplain overlay districts are used to restrict development in low-lying areas subject to flooding or adjacent to rivers and streams in upland areas that can also be subject to flash flooding. While not often prohibiting development outright, such districts can require that any building in a floodplain be elevated above the base flood level and require such buildings to have flood insurance. To prevent aggravated flooding in adjoining areas, filling is generally prohibited in regulated floodplains.

Changes in the hydrological cycle resulting from climate disturbance are leading to a greater number of intense rainfall events in many regions, including New England<sup>6</sup>. It is important that towns make sure they are using up-to-date floodplain maps and stormwater calculations that reflect this new reality. Because the standardized mapping only considers historic flood data, communities should consider including additional safety factors to plan for future flood events.

### **Water Resource Zoning and Regulations**

In both Massachusetts and New Hampshire, towns can adopt local Wetland Protection bylaws/ ordinances that supplement and expand upon the protection offered wetlands through the respective State Acts. As New Hampshire does not set a minimum regulatory buffer zone of 100 feet, as does Massachusetts, such bylaws are perhaps of even greater value in that state. However, bylaws are also important in Massachusetts, where the buffer zone is subject to review but not actual protection. Such bylaws can specify no-build and no-disturbance buffers, within which new buildings or disturbances to the land are prohibited within a specific distance to the edge of wetlands. Recent science on the performance of such buffers in protecting both wetlands and surface waters from degradation supports making the buffers as wide as possible, up to several hundred feet in some studies. The summary table and town descriptions provided in this document list the buffers, if any, of each town within the Nashua River Wild and Scenic area.

**Stormwater management** programs are also a vital part of water resource protection. The leading cause of water pollution today comes not from point sources such as outfall pipes of factories, but from runoff from impervious surfaces such as roads and parking lots, which carry loads of sediment

<sup>5 &</sup>quot;Stormwater Problems and Impacts: Why All The Fuss?" http://riverlink.org/wp-content/uploads/2014/01/stormwaterseriesfinal1.pdf.

<sup>6</sup> See presentation by David Vallee, Hydrologist-in-Charge of National Weather Service's Northeast River Forecast Center, on the topic of "Climate Trends in New England and Their Impact on Our Rivers" at the 2017 NRWA Annual Meeting at <a href="http://nashuariverwatershed.org/images/pdf/Vallee\_NashuaRvrBasin\_Climotalk\_Nov2.pdf">http://nashuariverwatershed.org/images/pdf/Vallee\_NashuaRvrBasin\_Climotalk\_Nov2.pdf</a>.

and pollution into surface water bodies. Many of the larger towns within the Nashua River Wild and Scenic area are subject to the Federal National Pollutant Discharge Elimination System (NPDES) Phase II program. As such, they must prepare local stormwater management bylaws as well as institute programs to clean catch basins, inspect for illegal (illicit) discharges, and otherwise educate municipal authorities and the public on how they can help to minimize stormwater pollution.

**Low-Impact Development** (LID) is an approach to development design that minimizes disruption of natural vegetation and soils and maintains water flow and infiltration patterns as much as possible. LID for stormwater management relies predominantly on vegetative approaches, such as rain gardens, as well as the use of natural features and naturalized areas like grassed swales, to both reduce the amount of and treat stormwater runoff. The table and town summaries describe the LID provisions, if any, of each of the participating Wild and Scenic towns.

### **Protection of Key Habitats and Natural Communities**

The protection of key habitats and natural communities is usually addressed at the Master Planning level (including Open Space Plans) and is reflected in each town's efforts to protect the resources thus identified. Identification of such features in local plans is an important first step. Actual protection requires further actions; such as acquisition for conservation purposes or imposition of regulatory protections. The majority of participating towns in both Massachusetts and New Hampshire place a high priority on conservation and the protection of wildlife habitat, even if their regulatory framework currently needs to catch up to the Master Plan goals and objectives.

Various resources to assist with this include Bio-Map2 and the rare species Priority Habitat maps available by town and periodically updated by the Massachusetts Natural Heritage and Endangered

Species Program (NHESP).7 Note the importance of reporting rare species observation to NHESP and certifying vernal pools. Advance documentation is required to ensure regulatory jurisdiction.

### **Planning Capacity**

This analysis describes the ability of a town, by having appropriate staff and by participating in programs that provide funding for planning and conservation, to implement the planning and regulatory tools that have been previously mentioned. Having either a full-time or a part-time Town Planner greatly enhances a town's ability to implement all types of planning, such as programs related to water resource and wildlife habitat protection. A Conservation Agent is someone trained in wetland science and management who assists local Conservation Commissioners with their responsibilities under state and local law. Conservation Agents can also assist their Commissions with identifying high value lands for conservation and in preparing and implementing Open Space and Recreation Plans.

### **Town-by-Town Review of Regulatory Framework**

This section presents a town-by-town narrative description of the municipal regulations in the towns participating in the Nashua, Squannacook, and Nissitissit Rivers Stewardship Plan. It describes the plans, policies, local planning capacity, zoning and regulations, and opportunities for potential improvement for each of the following communities:

- Ayer, Massachusetts
- Bolton, Massachusetts
- Brookline, New Hampshire
- Devens Enterprise Zone, Massachusetts
- Dunstable, Massachusetts
- Groton, Massachusetts
- Harvard, Massachusetts
- Hollis, New Hampshire
- Lancaster, Massachusetts

<sup>7</sup> www.mass.gov/service-details/ma-endangered-species-act-mesa-overview

- Pepperell, Massachusetts
- Shirley, Massachusetts
- Townsend, Massachusetts

### Ayer, Massachusetts



Ayer is a small to medium-size town on the outskirts of the greater Boston area, about 35 miles from Boston, with easy access to interstate Route 495 and Route 2. As of 2016, Ayer's

population stood at ~8,119. Ayer is fortunate in being situated on the Boston - Fitchburg Commuter Rail Line, which not only provides a commuting alternative to local residents, but can also serve as an incentive to economic development. The former Fort Devens Army Base abuts the town. Devens has since been turned into an Enterprise Zone and is a regional employment center.

Plans, Policies and Local Planning Capacity Summary of Master Planning. The town of Ayer is in the process of revising its master planning documents, including the Master Plan itself, as well as its Open Space and Recreation Plan. Approval of both master planning documents is anticipated in early 2018. These Plans will serve as the basis for future planning efforts for many years. Ayer is a designated Massachusetts Green Community<sup>8</sup>.

Local Planning Capacity. The town of Ayer has a full-time Planner and a full-time Conservation Administrator. The Town is part of the Montachusett Regional Planning Commission. Ayer was an early adopter of the CPA, which the town approved in 2002. A Community Preservation Committee oversees the acquisition and preservation of open space, the creation and support of affordable housing, the acquisition and preservation of historic resources,

and the creation and support of outdoor recreational uses. The Ayer Community Preservation Committee has a mission to maximize the benefits of the CPA funds for the citizens of Ayer.

### Zoning and Regulations

Ayer has an Open Space Residential Development bylaw, which allows this type of development by Special Permit from the Planning Board. It requires that 50% of the total tract area be preserved as permanently protected open space, which is in line with the most recent recommendations from the Massachusetts Executive Office of Energy and Environmental Affairs for this type of bylaw.

Although the town does not set a maximum slope for development per se, it does set a maximum slope of 12% for new subdivision roads, which helps to keep development out of particularly steep areas subject to erosion. Ayer has good zoning provisions for the regulation of land clearing and grading. The erosion control section of the bylaw addresses disturbances over 10,000 square feet or approximately ¼ acre. The town sets maximum building coverage as a percentage of lot area, as well as requiring a minimum percentage of open space or vegetated area on a lot, both of which help minimize impervious surfaces.

Directly defining and limiting impervious surfaces in all zoning districts may be even more effective in safeguarding water quality impacts resulting from development and redevelopment. Ayer has both floodplain and aquifer protection overlay districts, both of which date back to 1999 and as such should be reviewed in light of the latest science and models for these districts.

The town is in the process of a comprehensive update of its Zoning Bylaw, with a Town Meeting vote anticipated in March of 2018. This new bylaw

<sup>8 &</sup>quot;The MA Green Community Designation and Grant Program provides a road map along with financial and technical support to municipalities that 1) pledge to cut municipal energy use by an ambitious and achievable goal of 20 percent over 5 years and 2) meet four other criteria established in the Green Communities Act. The benefits of designation extend beyond the program itself, inspiring cities and towns to undertake additional energy-related initiatives, improve coordination between municipal staff and departments, and increase messaging with the public at large about energy-related issues and actions." <a href="https://www.mass.gov/guides/becoming-a-designated-green-community">https://www.mass.gov/guides/becoming-a-designated-green-community</a>

will provide the framework for greater protection of natural resources in the development review process. Ayer's subdivision and site plan regulations are also in need of updating. Revising those parts of these regulations that pertain to reducing impervious surfaces, limiting the cutting of vegetation, encouraging shared parking, and otherwise retaining green space in the development process will help to reduce stormwater runoff and its attendant impacts on water resources. Ayer's floodplain maps date to 1982 and are out of date. The Town should contact the Federal Emergency Management Agency (FEMA) and state agencies responsible for updating the flood insurance maps to determine when Ayer is scheduled for a map update.

The Ayer Conservation Commission attempted to pass a new local wetlands protection bylaw in 2017, but decided to withdraw it. Ayer is subject to the federal NPDES Phase II stormwater permit, and has both a standard Stormwater Management Bylaw and a bylaw addressing illicit discharges. Low-impact development techniques are mentioned and encouraged in the bylaw, but are not required. Activities disturbing greater than 40,000 square feet (about one acre) or disturbing more than 1,000 square feet on slopes greater than 15% require a stormwater permit to be issued by the Department of Public Works. This latter requirement is a good measure to help prevent and address erosion on steep slopes.

### Opportunities for Potential Improvement

The Ayer Conservation Commission should complete the process of revising the local Wetland Protection Bylaw and bringing it to Town Meeting for a vote in the near future. Additional public education and outreach may help to ensure a positive outcome to this effort.

The town should check on when the 1982 Flood Insurance Rate Maps (FIRM) are scheduled to be revised and then consider rewriting its existing floodplain overlay district provisions in light of the latest science and practices for floodplain protection.

Those sections of the subdivision and site plan regulations that pertain to reducing impervious surfaces, encouraging shared parking, and retaining green space in the development process should be added or enhanced.

### **Bolton, Massachusetts**



Bolton is a small town on the outskirts of the greater Boston area, just south of the town of Harvard and northeast of Worcester. Bolton is bisected by interstate Route 495, which benefits commuters but also

has increased development pressure in towns along its route. Between 1984 and 2004, Bolton's population increased by 80%, making it one of the fastest growing towns in Massachusetts. As of 2010, Bolton's population stood at 4,897. Most of Bolton is zoned for low-density residential use, although there are a small central business district and other non-residential zones. The western one-third of Bolton is within the Nashua River watershed, while most of central and eastern Bolton is within the Concord River watershed.

Plans, Policies and Local Planning Capacity Summary of Master Planning. The town of Bolton Master Plan dates back to 2006, which makes it just over 10 years old. Bolton may want to consider revising this Plan in the near future, as ideally Master Plans should be revisited every ten years or so in order to stay current and reflect the latest available planning tools. Bolton's most recently approved Open Space and Recreation Plan (OSRP) dates to 2005, though the town has recently completed a new draft OSRP that has yet to be approved by the Massachusetts Division of Conservation Resources. Bolton is a designated Green Community (see last footnote above).

Local Planning Capacity. Bolton has a full-time Planner as well as a Conservation Agent, which positions it well in terms of addressing the resource protection and planning efforts needed to safeguard the outstanding resource and recreational values of the Nashua River. Bolton is the only town in the

eleven town area that is part of the Metropolitan Area Regional Planning Commission based in Boston. Bolton has not yet adopted the Community Preservation Act, which could provide needed funds to help protect open space and cultural and historic resources. The Capital Planning Committee oversees land acquisition in the town. Bolton has a Trails Committee as well as an all-volunteer Conservation (Land) Trust.

### Zoning and Regulations

Bolton has a "Farmland and Open Space Planned Residential Development" bylaw, which is basically an OSRD-type bylaw that allows this type of development by Special Permit from the Planning Board. It requires that 33% of the total tract area be preserved as permanently protected open space, less than the 50% recommended by the Massachusetts Executive Office of Energy and Environmental Affairs for this type of bylaw.

Although the town does not set a maximum slope for development per se, it does set a maximum slope of 10% for minor subdivision roads and 5% for major roads, which helps to keep development out of particularly steep areas subject to erosion. Bolton's subdivision regulations were last revised in 2015.

The town of Bolton has a Local Wetlands Protection Bylaw, which is administered by the Conservation Commission. This bylaw features a 75-foot upland jurisdictional area, within which land-disturbing activities must be approved by the Commission. The bylaw also contains a 25-foot no-build area from wetlands and river areas subject to the Massachusetts Wetlands Protection Act.

Bolton is not subject to the federal NPDES Phase II stormwater permit and currently has no local Stormwater Management Bylaw or Regulations. However, the use of Low-Impact Development stormwater techniques is strongly encouraged in Section 5230.3 of the Subdivision Regulations. This section is quite comprehensive in addressing stormwater management in new subdivisions.

The Bolton Zoning Bylaw, in Section 250.23,

features provisions that go into detail on environmental protection and design standards for business, commercial, and industrial development. Bolton has a Floodplain Overlay District, which was most recently revised in 2011. It also has a general townwide performance-based bylaw for groundwater protection (Chapter 147 of the General Bylaws), which lists Best Management Practices to safeguard the town's groundwater resources. This bylaw is administered by the Board of Health.

### Opportunities for Potential Improvement

Directly defining and limiting impervious surfaces in all of Bolton's zoning districts may be even more effective than the current regulations in safeguarding water quality impacts resulting from development and redevelopment.

### **Brookline, New Hampshire**



Brookline is a small town of approximately 5,260 people located to the west of Hollis, New Hampshire, and north of Townsend, Massachusetts. State Route 13 that extends south

through Townsend to Fitchburg and State Route 130 that extends west from Hollis, New Hampshire are the main routes serving Brookline. The Nissitissit River flows from Lake Potanipo in central Brookline, through the town, to its confluence with the Nashua River in Pepperell, Massachusetts.

Plans, Policies and Local Planning Capacity Summary of Master Planning. Brookline's most recent Master Plan update dates to 2012. This Master Plan contains very detailed chapters on the protection of natural and water resources. Unlike in Massachusetts, towns in New Hampshire are not required to have up-to-date Open Space and Recreation Plans in order to qualify for State conservation funds. Nonetheless, Conservation Commissions often adopt their own land acquisition and stewardship plans to guide them in their conservation efforts.

Brookline's Conservation Commission has been

proactive in protecting valuable riparian and wildlife habitat in the town, which for many decades was one of the fastest growing in New Hampshire. The Conservation Commission has a stated goal of conserving 25% of the land in town and has made substantial progress toward this goal over the past 20 years.

Local Planning Capacity. Brookline has both a full-time Town Planner and Conservation staff person, which positions the town well for planning and conservation efforts aimed at better protecting the outstanding resources associated with the Nissitissit River and other valuable riparian areas. The Town updates its Zoning Ordinance, Subdivision Regulations and Site Plan Regulations on a regular basis. The town belongs to the Nashua Regional Planning Commission, which serves the towns in south-central New Hampshire.

### Zoning and Regulations

Brookline has an OSRD ordinance, termed "Open Space Development." Under Open Space Development, proposed subdivisions must preserve at least 35% of their area as permanently protected open space. Unless it is not feasible due to topography and the character of the land, all subdivisions on tracts greater than 20 acres must be submitted to the Planning Board as Open Space Developments.

Brookline's Local Wetlands Protection ordinance features a 50-foot regulatory buffer, within which there is twenty-five foot no-build zone. Unlike the Commonwealth of Massachusetts, the State of New Hampshire does not set a mandatory 100-foot wide regulatory buffer. While wetlands themselves are protected from development, it is up to New Hampshire towns to decide whether to have a local wetlands protection bylaw and how strict it will be. Local Conservation Commissions can also designate "Prime Wetlands," which can be afforded greater local protections. Brookline has designated 11 such prime wetlands since 1992.

The Zoning Ordinance also features a very detailed Aquifer Protection section, which oversees development over the town's widespread stratified drift aquifers. Several high-risk land uses such as

new underground petroleum tanks are prohibited. The Aquifer Protection zone has limits on impervious surfaces.

The town has previously not been subject to the federal NPDES Phase II stormwater permit, although it has detailed Stormwater Management provisions in Section 6.4 of the Planning Board's Site Plan Regulations. This section places strong emphasis on the use of "green" LID stormwater control techniques. LID is considered the default practice, unless applicants can demonstrate that it will not be effective in a particular case.

Brookline has a floodplain overlay district and the floodplain maps were updated in 2009.

### Opportunities for Potential Improvement

The first recommendation is for Brookline to consider increasing the 50-foot wetland protection regulatory buffer to 100 feet, and if possible, increasing the no-build zone from 25 to 50 feet. Doing so would provide even greater protection to wetlands and riparian habitats associated with the Nissitissit River. The Planning Board may also want to consider increasing the amount of permanently protected open space in Open Space Developments from 35% to 45% or 50%, in line with best practices for this planning technique. Directly defining and limiting impervious surfaces in all zoning districts may be even more effective in safeguarding water quality impacts resulting from development and redevelopment.

### **Devens, Massachusetts**

The Massachusetts Legislature established the Devens Regional Enterprise Zone in 1993 to guide and foster the successful reuse of the former Fort Devens military installation in a sustainable manner, achieving a balance of economic, social and environmental needs while maintaining and enhancing the natural resource base. Devens is located 35 miles outside of Boston, with a population of 1,840 as of the 2010 US Census. A focus on job re-creation, to make up for the over 7,000 military jobs that were lost since the closure of the US Army Base, has resulted in approximately 5,000 jobs.

### Governance

Chapter 498 of the Acts of 1993 established a legal framework for the governance and development of a Devens Regional Enterprise Zone to promote the expeditious and orderly clean-up, conversion, and redevelopment of Fort Devens for non-military uses. This includes but was not limited to housing, industrial, institutional, educational, governmental, recreational, conservation, and commercial or manufacturing uses. Objectives were to prevent further blight, economic dislocation, and additional unemployment, while helping to strengthen the local economy, the regional economy, and the economy of the Commonwealth.

Chapter 498 also established the Devens Enterprise Commission (DEC), the regulatory and permit granting authority for the redevelopment of Devens. The DEC acts as a local planning board, conservation commission, board of health, zoning board of appeals, historic district commission and in certain instances, as a board of selectmen. The DEC carries out these duties in the context of a unique and innovative one-stop, expedited Unified Development Permit System, which greatly streamlines the local regulatory process. Under this system, complete permit reviews for development projects are to take place within 75 days.

MassDevelopment is the state economic development agency that manages real estate, assessment, taxation, utilities and public works in Devens. Together MassDevelopment and the DEC share the municipal government functions of a typical city or town.

### **Plans, Policies and Local Planning Capacity** Master Planning:

- Devens Reuse Plan (1994): www.devensec.com/ development/Devens\_Reuse\_plan.pdf - Master Plan for the orderly and sustainable redevelopment of Devens Regional Enterprise Zone.
- Devens Open Space and Recreation Plan (2008-2013): www.devensec.com/development/ Devens\_OSRP\_1-23-08.pdf -. 1,800 acres of the 4,400 acres to be permanently protected as

- open space (natural resource protection, green infrastructure connections, recreation). To date, over 1,400 acres have been permanently protected, including over 900 acres along the Nashua River (US Fish and Wildlife Service and Massachusetts Division of Fisheries and Wildlife). Devens Open Space and Recreation Advisory Committee is comprised of representatives from MassDevelopment, DEC, Ayer, Harvard, Shirley, US Fish and Wildlife Service (USFWS), Massachusetts FWS, NRWA and Massachusetts Executive Office of Energy and Environmental Affairs (EOEEA).
- Devens Water Resource Protection Report:
   www.devensec.com/development/Water\_Re sources\_Protection\_Report.pdf Focus on specific
   strategies for development to ensure groundwater protection for a high quality and drinking
   water source.

**Local Planning Capacity.** Devens Enterprise Commission is a regional board appointed by the governor with representatives from Ayer, Devens, Harvard, Shirley, and the surrounding region. The DEC has a full-time Director of Planning and an Environmental Planner.

### Zoning and Regulations

**Devens Bylaws** (1994): www.devensec.com/bylaws/bylawstoc.html - Provide broad authority to help achieve reuse plan objectives, including 25% affordable and special-needs housing.

Devens Rules and Regulations (2013): www.devensec.com/rules-regs/decregstoc.html - Detailed development regulations use innovative approaches for:

- 1. Stormwater management (LID and green infrastructure): www.devensec.com/rules-regs/decregs408.html
- 2. Energy efficient, smart and sustainable residential development: www.devensec.com/rules-regs/decregs502.html
- Natural resource protection (Massachusetts Department of Environmental Protection SMS

- apply to all areas defined as resource areas not just wetlands) www.devensec.com/rules-regs/ decregs406.html
- 4. Landscape preservation, viewshed preservation and construction management: www.devensec. com/rules-regs/decregs304.html
- Green building incentives.
- Water resource protection districts: www.devensec.com/rules-regs/decregs409.html
- 7. Water use and water efficiency regulations: www. devensec.com/rules-regs/decregs809.html
- 8. Greenhouse Gas Mitigation regulations: www. devensec.com/rules-regs/decregs411.html
- 9. Renewable Energy regulations: www.devensec. com/rules-regs/decregs411.html
- 10. Steep slope regulations: www.devensec.com/rulesregs/decregs306.html
- 11. Complete Street Standards (narrow road widths, connectivity, multi-modal, universal accessibility) www.devensec.com/rules-regs/decregs207.html
- 12. Transportation demand management programs: www.devensec.com/development/TMI\_Overview.pdf
- 13. Parking maximums as opposed to minimums (pavement reduction).

Eco-Industrial Development (EID). Devens is internationally recognized as an Eco-Industrial Park, a sustainable development approach to traditional industrial parks. The "eco" of eco-industrial relates to its key concept, which is to learn from and model industrial development on natural systems ecology. Natural systems use resources so efficiently that there is no waste; all byproducts produced by nature are consumed or reused by other plants, animals or organisms. By applying this efficiency/no-waste model to industrial parks, EID can decrease or eliminate pollution and waste, while improving our economy and quality of life at the same time. www. devensec.com/sustain/EID\_As\_a\_Sustainable\_Development\_Approach.pdf

### **Dunstable, Massachusetts**



Dunstable is a small town on the Massachusetts/New Hampshire border, located north of Groton and east of Pepperell, Massachusetts. As of 2017, Dunstable's population stood at

3,199. Dunstable's current land use consists mainly of forest, agriculture and low-density residential use. The zoning is primarily residential, with a few very small areas devoted to commercial development.

### Plans, Policies and Local Planning Capacity Summary of Master Planning. The town of

Dunstable's Planning Board is in the process of updating its 1999 Master Plan. The town's Master Plan Committee is overseeing the process. Much of the new Master Plan exists in draft form and is very comprehensive. The Master Plan Committee is aiming for approval of the Master Plan at the 2018 Annual Town Meeting. Dunstable's most recently approved Open Space and Recreation Plan (OSRP) dates up to 2017, though the town has begun the process of updating this Plan. Dunstable is not a designated "Green Community."

Local Planning Capacity. Dunstable does not have any professional planning and zoning or conservation staff beyond an Administrative Assistant and therefore relies on the work of citizen volunteers in addressing local permitting and planning. The town belongs to the Northern Middlesex Council of Governments (NMCOG), which functions as a regional planning commission. The town adopted the Community Preservation Act in 2006, which provides additional funding for land acquisition.

### Zoning and Regulations

Dunstable has an OSRD bylaw, which allows this type of development by Special Permit from the Planning Board on tracts of at least 14 acres. It requires that 35% of the total tract area be preserved as permanently protected open space, less than the 50% recommended by the Massachusetts Executive Office of Energy and Environmental Affairs for this type of bylaw.

Dunstable has a Local Wetlands Protection Bylaw, administered by the Conservation Commission. The bylaw features a sixty-foot (60) wide setback from wetland resource areas for new permanent structures. This is a good measure, one that could be enhanced by an accompanying no-disturbance buffer of 40 feet or more.

Although Dunstable is not currently subject to the federal NPDES Phase II stormwater permit, it will be subject to the 2016 permit for the "Urbanized Areas" in town. Dunstable is preparing the Municipal Separate Stormwater Sewer Systems (MS4) permit application. Dunstable also has a local Stormwater Management Bylaw in its general bylaws. This bylaw has two tiers of permitting; one for relatively minor projects ("Tier 1") disturbing from 22,000 to 40,000 square feet of area and one for major projects ("Tier 2") disturbing more than 40,000 square feet of area. Any activity disturbing land on slopes greater than 15% that results in greater than 200 square feet of disturbance is also subject to a (major) stormwater permit. Dunstable also has a Water Supply Protection Bylaw, administered as an overlay district with permitting through the Planning Board.

The town has a floodplain overlay district in the Zoning Bylaws [15.2. Floodplain District [Amended ATM May 10, 2010] 15.2.1]. The Floodplain District is established as an overlay district effective in all districts. The uses permitted in the underlying district are allowed with the provision that they meet additional requirements. The Floodplain District includes all special flood hazard areas designated as Zone A or Zone AE on the town of Dunstable Floodplain District Overlay Map.

### Opportunities for Potential Improvement

Dunstable should adopt its updated Master Plan as soon as possible, which will enable the town to better propose and adopt innovative land-use controls to protect its outstanding resources. The Planning Board may also wish to increase the amount of permanently protected open space in OSRD subdivisions from 35% to 50%, and perhaps require permanent protection in environmentally sensitive zones that could be regulated as overlay districts (aquifer, riparian, etc.).

Dunstable's Local Wetlands Protection Bylaw has a 60-foot setback for new permanent structures, which could be enhanced by a somewhat less wide no-disturbance buffer, perhaps 40 feet or greater.

Directly defining and limiting impervious surfaces in all zoning districts may be even more effective in safeguarding water quality impacts resulting from development and redevelopment.

### **Groton, Massachusetts**



Groton is a mid-sized town near the Massachusetts/New Hampshire border, located north of Ayer and south of Dunstable, Massachusetts. As of 2012, Groton's population stood at 10,873. Groton's diverse mix of land uses

includes substantial active agricultural lands, forests, and residential and commercial development in its downtown. Groton has a very comprehensive set of zoning bylaws and regulations, reflecting the importance the town places on planning and conservation.

Plans, Policies and Local Planning Capacity Summary of Master Planning. The town of Groton completed its most recent Master Plan in 2011. This Master Plan is organized around the concept of sustainability, as reflected in the three-legged stool of sustainable environmental, economic, and societal factors. As described in the introduction, "Sustainability is the overarching focus of Groton's Master Plan and a common thread in all of the plan's elements. To facilitate a wide-ranging discussion of sustainability, the Groton Planning Board adopted the well-known Brundtland Commission's definition of sustainable development, originally published in Our Common Future (1987): "Sustainable development is development that meets the needs of the present without compromising the ability of future generations to meet their own needs."

Groton's most recently approved Open Space and Recreation Plan (OSRP) dates to 2012. The 2011 Master Plan has a comprehensive chapter devoted to open space and recreation. Groton has protected about 7,790 acres of land, representing about 30% of its land area.

Local Planning Capacity. Groton has had a fulltime Town Planner for several decades, as well as a full-time Conservation Agent/Administrator. The town belongs to the Montachusett Regional Planning Commission. The town adopted the Community Preservation Act in 2004 and has an active Community Preservation Committee to oversee and plan projects using CPA funds. Groton has always placed strong emphasis on municipal planning and as such has a very strong planning capacity to address the aims of Wild and Scenic River designation.

### Zoning and Regulations

Groton has an OSRD bylaw, termed "Flexible Development," which provides for this type of development through Special Permit from the Planning Board. The bylaw requires that 35% of the total tract area be preserved as permanently protected open space, less than the 50% recommended by the Massachusetts EOEEA for this type of bylaw.

Groton recently revised its Local Wetlands Protection Bylaw, which is administered by the Conservation Commission. This bylaw features a 50-foot combined no-disturbance/no-build buffer from all wetland resource areas. The bylaw also treats upland areas within the 100-foot regulatory buffer as resource areas, affording them and adjacent wetlands greater protection from the adverse impacts of land disturbance.

The town addresses erosion control measures in Section 352-19 of its Stormwater Regulations. Limits on impervious surfaces are specified in Section 218-20 of the Groton Zoning Bylaws. These limits range from a low of 25% for low-density residential uses to a high of 75% for industrial uses. Section 218-23 of the Zoning Bylaws contains provisions for shared parking for non-competing abutting uses, which can also reduce the creation of new impervious surfaces.

Groton also has thorough groundwater and aquifer protection measures in its zoning bylaws. The town is subject to the federal NPDES Phase II

stormwater permit and does have a local Stormwater Management Bylaw, both for land disturbing activities and illicit discharges to the storm drain system and receiving waters. This bylaw has two tiers of permitting: one for relatively minor projects disturbing from 20,000 to 40,000 square feet of area and one for major projects disturbing more than 40,000 square feet of area. LID techniques must be incorporated into development and redevelopment projects unless it can be demonstrated that the use of such techniques is not feasible in a given situation. LID must also be used for stormwater management in the Town Center Overlay District centered on Station Avenue.

The Town does have a floodplain overlay district that the Building Inspector shall review for reasonable utilization toward meeting the elevation or floodproofing requirements and that no building or structure shall be erected in the one-hundred-year floodplain designated as Zones A and Zone A and AE on the Flood Insurance Rate Map.

### Opportunities for Potential Improvement

Directly defining and limiting impervious surfaces in all zoning districts may be even more effective in safeguarding water quality impacts resulting from development and redevelopment.

### Harvard, Massachusetts



Harvard is a small to mid-sized town in north-central Massachusetts, with State Route 2 running through the town from east to west and Interstate Route 495 slicing its eastern border. As of

2017, Harvard's population stood at 6,021.

Plans, Policies and Local Planning Capacity Summary of Master Planning. Harvard most recently updated and approved its Master Plan in 2016, making it one of the most recent Master Plans of the Nashua River Wild and Scenic River area towns. This Master Plan contains a very detailed water resources protection chapter. Harvard has a very comprehensive set of zoning bylaws and regulations, reflecting the importance

the town places on planning and conservation. In 2016, Harvard also adopted a new Open Space and Recreation Plan. This Plan is very comprehensive and focuses in particular detail on protection of the Bare Hill Pond watershed.

Local Planning Capacity. Harvard has recently contracted for a part-time Town Planner after many years of having a Land Use Administrator/Conservation Agent. The town belongs to the Montachusett Regional Planning Commission. It was an early adopter of the Community Preservation Act in 2001. The Conservation Commission functions as a land acquisition and management body, in close cooperation with the non-profit Harvard Conservation Trust.

### Zoning and Regulations

Harvard has an OSRD bylaw, termed "Open Space Conservation and Planned Residential Development" (OSP-PRD), which provides for this type of development through Special Permit from the Planning Board. It requires that 50% of the total tract area be preserved as permanently protected open space, one of the highest such requirements found in the Nashua River area towns. OSD-PRD can be undertaken on tracts as small as 4.5 acres, and the Planning Board does not establish a minimum building lot area per se, which is a very innovative approach.

Harvard's Local Wetlands Protection Bylaw, which is administered by the Conservation Commission, is also one of the more stringent in the Nashua River watershed. This bylaw features a 50-foot no-disturbance zone as well as a 75-foot no-build zone. The bylaw also treats upland areas within the 100-foot regulatory buffer as resource areas, affording them and adjacent wetlands greater protection from the adverse impacts of land disturbance.

One of Harvard's most unique zoning provisions is the Nashua River Watershed Greenspace

Buffer District, which is a component of Harvard's Watershed Protection and Flood Hazard overlay district. This buffer district extends along the Nashua River, from its highest point in Harvard northward

to its lowest point in Harvard, and includes an area 300 feet from the centerline of the Nashua River. Detailed provisions for this overlay district are found in Section 125-25 c. of the Harvard Zoning Bylaws, which states that:

"No building for human occupancy and no sewage disposal system or other potential source of substantial contamination is permitted. However, if an applicant proves satisfactorily that his land is in fact not subject to inundation and not unsuitable for residential use because of drainage conditions and not an inland wetland under Chapter 131 G.L., the Planning Board may authorize by special permit (see §125-46, Special permits) the use of such land as if in an AR District or, if such land does not abut an AR District but does abut a district other than a W District, as if in the other district."

Harvard's zoning does not explicitly describe limits on impervious surfaces per se, although it effectively limits such areas by requiring that the floor area of all new buildings not exceed 10% of the lot area (Sec.125-30a). The town is presently not subject to the federal NPDES Phase II stormwater permit. The town has a floodplain overlay district, which uses recently undated Flood Insurance Rate Maps (FIRM) dating to 2011 and 2014 for delineation of floodplain and floodway boundaries. No new permanent structures are permitted in the floodplain overlay district. Harvard presently does not have an aquifer or groundwater protection overlay district.

### Opportunities for Potential Improvement

In general, Harvard has an excellent set of bylaws, regulations, and an up-to-date Master Plan. Its wet-lands protection bylaw features the most protective no-disturbance and no-build buffers in the Nashua River watershed region. Though the town is not subject to the federal NPDES Phase II stormwater general permit, adopting a stormwater control bylaw and regulations would offer even greater protection for Harvard's surface water resources. The town should consider adopting an aquifer and/or groundwater protection overlay districts. Directly defining and limiting impervious surfaces in all zoning districts may be even more effective in safeguarding

water quality impacts resulting from development and redevelopment.

### Hollis, New Hampshire



Hollis is a small town of 7,817 people located west of Nashua, New Hampshire and to the east of Brookline, New Hampshire, with Pepperell, Massachusetts bordering on the south. The

Nissitissit River flows through southwestern Hollis after entering the town from Brookline before flowing into the Nashua River in Pepperell. Southern and central Hollis contain extensive agricultural land encouraged by the presence of agricultural soils of extensive prime and statewide importance, while northern Hollis is more forested.

Plans, Policies and Local Planning Capacity Summary of Master Planning. Hollis's most recent Master Plan update dates to 1998. Though not up to date, this Master Plan contains very detailed chapters on the protection of natural and water resources.

Unlike in Massachusetts, towns in New Hampshire are not required to have up-to-date Open Space and Recreation Plans to qualify for state conservation funds. Nonetheless, Conservation Commissions often adopt their own land acquisition and management plans to guide them in their conservation efforts. Hollis's Conservation Commission and Land Protection Study Committee have been proactive in protecting valuable riparian and wildlife habitat in the town. Approximately one-third of Hollis's land area is protected open space, much of it held by the non-profit Beaver Brook Association.

Local Planning Capacity. Hollis has a part-time Town Planner as well as a Conservation Commission staff person, which enables the Town to better implement its plans and enforce the provisions of the zoning ordinance and related regulations. The

town updates its Zoning Ordinance, Subdivision Regulations, and Site Plan Regulations on a regular basis. The town belongs to the Nashua Regional Planning Commission, which serves the towns in south-central New Hampshire.

### Zoning and Regulations

Hollis has an OSRD ordinance, termed "Hollis Open Space Planned Development" (HOSPD). Under HOSPD, all proposed major subdivisions must preserve from 40-50% of their area as permanently protected open space, depending on the density of units proposed on the tract. Major subdivisions are those creating five or more new building lots.

Hollis's Local Wetlands Protection ordinance features a 100-foot regulatory buffer zone. While wetlands themselves are protected from development, it is up to New Hampshire towns to decide whether to have a local wetlands protection bylaw and how strict it will be. The wetlands ordinance prohibits new primary structures that are not "grandfathered" by virtue of being proposed on lots predating the wetland ordinance.

Local Conservation Commissions can also designate "Prime Wetlands" through a state-approved process that affords these wetlands additional scrutiny in the permitting process. Although Hollis has not designated Prime Wetlands meeting the State definition, it has designated certain wetlands as sensitive environmental areas that should be given special consideration and protection during the permit application process.

The Zoning Ordinance also features a very detailed Aquifer Protection section, which oversees development over the town's widespread stratified drift aquifers. Several high-risk land uses such as new underground petroleum tanks are prohibited. Limits on impervious surfaces are found in the Aquifer Protection zone. The town has previously

<sup>9</sup> From Hollis, New Hampshire wetland ordinance definitions: PRIME WETLAND: Under the New Hampshire statute (RSA 482-A) for protecting wetlands from "despoliation and unregulated alteration", municipalities are able to designate some of their high value wetlands as "Prime Wetlands" (RSA 482-A:15). These designated wetlands are given special consideration by the Wetlands Board in permit application reviews.

not been subject to the federal NPDES Phase II stormwater permit, although it has had a Stormwater Management Committee. Hollis has a floodplain overlay district and the floodplain maps were updated in 2009.

### Lancaster, Massachusetts



Lancaster is a small to mid-size town in north central Massachusetts that is close to Routes 2, I-190, and I-495, and has been growing steadily for more than 10 years. Lancaster aims to shape

and guide its growth so that the town retains its character and identity, while fostering the expansion of the tax base and citizen services. As of 2016, Lancaster's population stood at 8,186.

Plans, Policies and Local Planning Capacity Summary of Master Planning. Lancaster completed its most recent Master Plan in 2007, its first new Master Plan in 40 years. Although 10 years old, this plan is extremely comprehensive and still suitable as the basis for current and future planning, zoning and regulatory efforts. The Master Plan does not have a dedicated Water Resources chapter, as these are discussed in the more comprehensive Open Space and Natural Resources chapter. The town will begin the process of updating the Plan in 2018, to reflect new planning practices and trends.

Lancaster's most recently approved Open Space and Recreation Plan (OSRP) dates to 2010. This Plan includes detailed chapters on water resource and wildlife habitat protection. Massachusetts recommends that OSRPs be revised every seven years in order to serve as the basis for state-funded grant applications. Lancaster's Open Space and Recreation Committee have been working on an update since January 2017 and expects to have a copy ready for re-certification by the end of 2017.

The 2014 Lancaster Green Belt Vision Plan was created to form a continuous, contiguous greenway of parcels that run from south Lancaster, along the Nashua River, to north Lancaster. The Green Belt

will provide town-wide recreational trails, as well as a corridor for migratory wildlife.

Local Planning Capacity. Lancaster has a full-time Town Planner as well as a Conservation Agent. The Town land use boards and commissions (Planning Board, Conservation Commission, and Zoning Board of Appeals) regularly update their respective bylaws and regulations. Lancaster is also a member of the Montachusett Regional Planning Commission (MRPC), which is chartered to carry out comprehensive regional planning. MRPC offers technical and professional services to its members, including planning in the areas of community development, economic development, transportation, housing, environment, and geographic information systems.

### Zoning and Regulations

Flexible Development Bylaw. Lancaster's open space residential development bylaw provides for this type of development through a Special Permit from the Planning Board. This bylaw, called "Flexible Development," requires that 40% of the total tract area be preserved as permanently protected open space, in exchange for smaller lot sizes in a clustered arrangement.

Wetlands Protection Bylaw. Lancaster's local Wetlands Protection Bylaw was last revised in 2007. The bylaw features a 25-foot no-disturbance buffer from all wetland resource areas. Although this is certainly better than not having a no-disturbance buffer, the latest science on wetland buffer zones supports a wider no-disturbance buffer for adequate protection of water quality and habitat values of wetlands adjacent to development.

Stormwater Management Bylaw. The town is subject to the federal NPDES Phase II stormwater permit. As such, the town adopted a Stormwater Management Bylaw in 2007, an Illicit Discharge Bylaw in 2007, and a Water Withdrawal Bylaw in 2010. All of the bylaws serve the town well in the protection of its rivers and water bodies, as they are heavily enforced.

Overlay Districts. Lancaster has a Water Resource

Protection Overlay District in the Zoning Bylaw. This bylaw primarily addresses the protection of groundwater, most specifically the stratified drift aquifers in town. Any use that would render any lot in the overlay district with 15% or greater impervious surfaces requires a special permit from the Planning Board. The Town also has a Floodplain Overlay District and Bylaw that was recently revised in 2011, coincident with the town's floodplain (FIRM) map revisions by FEMA.

### Other Initiatives

Green Community. In 2010, Lancaster was designated as a Green Community by the Massachusetts Department of Energy Resources, one of the first municipalities in the state to receive that distinction. The designation mandates that the town's municipal facilities and vehicles must reduce energy consumption by 20%. The town has undertaken several actions to meet this goal, such as new heating systems, upgraded lighting, insulation and weatherization measures, LED street lighting, and electric vehicles with a docking station.

Complete Streets. In 2017, Lancaster was designated as a "Complete Streets" community by the Massachusetts Department of Transportation (DOT). The Complete Streets program provides funding to municipalities for construction of pedestrian- and bicycle-friendly roads, sidewalks, and connections to places of public interest. A prioritization plan was adopted, and in its first year the town will start sidewalk reconstruction on Main Street, along with curb ramps and cross walks. Bicycle racks will also be installed at the library, Community Center, and elementary and middle schools.

### Land and Water Conservation Fund Grant.

In 2016, a Land and Water Conservation Fund (LWCF) grant was received from the National Park Service and administered by the Massachusetts Department of Conservation Services, for the construction of a multi-purpose, multi-generational park space called the Nathaniel Thayer Memorial Park. Phase 1 of the park project, a playground with a splash pad and bathroom facility, will be constructed in 2018. Other pieces of the park will include

athletic fields, passive recreation fields, a basketball court, tennis courts, dog park, walking paths, and an amphitheater.

Bartlett Pond Dam Removal. In 2014, the dam at the Bartlett Pond Recreation Area was removed. The dam removal has improved the water quality of the Wekepeke Brook, which was classified as a distressed waterbody. The removal of the dam and concrete impoundment has allowed for the replacement of warm still water with free-flowing, oxygenated, cooler, deeper water, which has had a large-scale benefit for local habitat.

Designated Blue Trail. In 2016, the Lancaster Friends of the Nashua River officially designated the Town's first "blue trail," or water trail, on the North Nashua River. The blue trail runs from a launch point at I-190 to a take-out point some miles downstream at the Pellechia Recreation Area, south of the Cook Conservation Area along the North Nashua River. Signs along the roadside and riverside direct the public to these locations.

### Opportunities for Potential Improvement

The first recommendation is that Lancaster should consider updating its 2007 Master Plan. Although the existing Master Plan reflects the first major revision in decades, several sections would likely benefit from updating. The town should continue its efforts to update the 2010 Open Space and Recreation Plan, which is due to be completed by the end of 2017. The town should also continue its efforts to plan for the Green Belt as outlined in the 2014 Green Belt Vision Plan.

The Conservation Commission may also want to consider increasing the no-disturbance buffer in its local Wetlands Protection Bylaw to greater than 25 feet. The science supports having much more extensive no-disturbance buffers, especially for the protection of riparian habitats and their associated assemblage of species. Finally, directly defining and limiting impervious surfaces in all zoning districts may be even more effective in safeguarding water quality impacts resulting from development and redevelopment.

### Pepperell, Massachusetts



Pepperell is a mid-sized town on the Massachusetts/New Hampshire border, located north of Groton and south of Brookline and Hollis, New Hampshire. As of 2016, Pepperell's population

stood at 12,152. Like other older mill towns once dependent on waterpower for industry, Pepperell has several villages within its borders, including East Pepperell near the Pepperell Dam on the Nashua River, Pepperell Center, and Pepperell's Historic District to the west of the center. Over the decades, the Pepperell Conservation Commission and other land protection entities such as MassWildlife, Nashoba Conservation Trust, and Nissitissit River Land Trust have protected several thousand acres of land, much of it centered on Gulf Brook, a trout stream that flows into the Nissitissit River. This conservation land forms a linear network of protected land, which can serve as a good model for effective protection of wildlife habitat.

Plans, Policies and Local Planning Capacity Summary of Master Planning. Pepperell—designated a Green Community in 2015—completed its most recent Master Plan in 2007. This plan, although now 10 years old, is very comprehensive and still suitable as the basis for future planning and zoning and regulatory efforts. This Master Plan does not have a Water Resources chapter per se, though water resources are described in the Natural Resources chapter. The Northern Middlesex Council of Governments (NMCOG) has been contracted to update Pepperell's Master Plan. A Master Plan Committee has been organized as of 2018 and a new Master Plan should be ready for adoption by Town Meeting in the near future.

Pepperell recently updated its Open Space and Recreation Plan (OSRP) in 2016, which has been approved by the State. OSRPs are considered current for seven years. This Plan includes detailed chapters on water resource and wildlife habitat protection.

**Local Planning Capacity.** Pepperell has a full-time

Town Planner as well as a part-time Conservation Administrator. The Town Land Use Boards (Planning, Conservation Commission, and Zoning Board) regularly update their respective bylaws and regulations. Unlike most of the other towns in the Nashua River Wild and Scenic area that belong to the MRPC, Pepperell, along with Dunstable, are members of the NMCOG, a regional planning agency.

### Zoning and Regulations

Pepperell's OSRD bylaw provides for this type of development through Special Permit from the Planning Board. It requires that 40% of the total tract area be preserved as permanently protected open space, slightly less than the 50% recommended by the Massachusetts Executive Office of Energy and Environmental Affairs for this type of bylaw.

Pepperell's Local Wetlands Protection Bylaw, last revised in 2002, features a combined 50-foot no-disturbance/no-build buffer from all wetland resource areas. This is one of the wider such no-disturbance buffers within the Nashua River watershed region.

Pepperell also has a thorough groundwater and aquifer protection bylaw, termed the Water Resource Protection Overlay District (WRPOD). The WRPOD covers much of the western part of the town and an area around the Jersey Street wells and the Nashua Road well, which is on the Hollis, New Hampshire state line.

Section 5530 of Pepperell's Zoning Bylaw has a good section on erosion control. The town is subject to the revised federal NPDES Phase II stormwater permit, which it will need to address in 2018, if the current federal schedule holds. The town was able to obtain an exemption from the previous version of the permit issued in 2004. Pepperell will need to adopt a local Stormwater Management Bylaw and undertake the other minimum controls specified in the stormwater permit. The town will need to comply with the new stormwater permit, which is currently under appeal. Pepperell has contracted with a consulting firm to assist in preparing its Notice of Intent (NOI).

The town is a member of the Northern Middlesex Stormwater Collaborative and participates in meetings and training sessions related to stormwater regularly. Pepperell is planning to adopt a Stormwater Bylaw and exploring ways to fund efforts (perhaps a stormwater utility) to comply with the permit. All zoning regulations will be reviewed to determine which regulations will require updating, changes, etc. for compliance with the Permit or to address minimizing impervious surface impacts.

The town floodplain overlay district, included in the Code of the town of Pepperell, was adopted on June 7, 1993 and amended on May 3, 2010. This floodplain bylaw only addresses construction in the floodway, however, and not within the wider 100 and 500-year floodplain zones.

### Opportunities for Potential Improvement

Pepperell might consider revising its floodplain protection bylaw and/or regulations to address all impacts within the 100 and 500-year floodplains, not just within the floodway itself.

Directly defining and limiting impervious surfaces in all zoning districts may be even more effective in safeguarding water quality impacts resulting from development and redevelopment. This will be addressed as part of the review process under stormwater.

### **Shirley, Massachusetts**



Shirley is a small to mid-sized town of approximately 5,700 town residents and 1,458 prison inmates located to the west of Ayer and Harvard and adjacent to Devens in north-central

Massachusetts.

Plans, Policies and Local Planning Capacity Summary of Master Planning. The Shirley Planning Board adopted a revised Master Plan in late 2017. The town's Open Space and Recreation Plan (OSRP) has also recently been updated; it was approved by EOEEA and accepted by the Shirley

Town Meeting voters in late 2017. The OSRP includes detailed chapters on water resources and wildlife habitat protection as well as broad recommendations in regard to recreation. Shirley is a designated "Green Community."

Local Planning Capacity. Shirley currently lacks a Town Planner. A part-time or full-time Planner would be very useful in ensuring the successful implementation of recommendations made in the revised Master Plan. The town is part of the Montachusett Regional Planning Commission. Shirley has not adopted the Community Preservation Act.

### Zoning and Regulations

Shirley has an OSRD bylaw, termed "Low-Impact Development," not to be confused with stormwater-related low-impact development. It requires that 35% of the total tract area be preserved as permanently protected open space, less than the 50% recommended by the Massachusetts Executive Office of Energy and Environmental Affairs for this type of bylaw. LID is allowed through Special Permit from the Planning Board. Amendments to the bylaw are recommended in the new Open Space and Recreation Plan.

Shirley's Non-Zoning Wetlands Bylaw was originally adopted in 2005 and was amended March 16, 2015. This bylaw features a 25-foot no-disturbance and a 40-foot no-build buffer from all wetland resource areas. Lots in existence when the bylaw was adopted are exempt from its provisions. Shirley also has a Water Supply and Wellhead Protection Overlay District for the protection of its groundwater resources.

The Town is subject to the federal NPDES Phase II stormwater permit and does have a local Stormwater Management Control Bylaw, adopted March 16, 2015, both for land-disturbing activities and illicit discharges to the storm drain system and receiving waters. Activities disturbing one or more acres of land are required to obtain a stormwater management permit. Shirley has a floodplain overlay district and the floodplain maps were updated in 2010.

### Opportunities for Potential Improvement

There are many opportunities to meet goals of this Stewardship Plan through implementing recommendations found in Shirley's new Master Plan and Open Space and Recreation Plan. One of these recommendations includes considering revisions to the town's Low Impact Development bylaw to protect more open space, and perhaps to rename the bylaw to alleviate confusion with the stormwater management use of the term. Revisions to the Shirley Non-zoning Wetlands Bylaw are also recommended. A no disturbance zone wider than 25 feet in the Local Wetlands Protection Bylaw would provide better protection to Shirley's wetlands and surface waters. Directly defining and limiting impervious surfaces in all zoning districts may be even more effective in safeguarding water quality impacts resulting from development and redevelopment. Review of all of the town's land-use and resource-protection bylaws and regulations in the next few years is anticipated. Opportunities for increasing public and town officials' awareness about natural resources, especially the protection of water quality, have also been identified, as have measures to increase public access to and recreational use of conservation lands and waterways. Alternative economic uses for undeveloped forest land, such as outdoor recreation and forest management, and options for land protection by entities other than the town, are also being discussed.

### Townsend, Massachusetts



Townsend is a mid-sized town on the Massachusetts/New Hampshire border, located north of Lunenburg and south of Brookline and Mason, New Hampshire. As of 2010,

Townsend's population stood at 8,926. Townsend features several villages within its borders, such as the Harbor Pond area on an impoundment of the Squannacook River, West Townsend near the Ashby border, and Townsend Center with its classic town common at the intersection of Routes 13 and 119. Much of Townsend's land area is protected

land within the Townsend and Willard Brook State Forests, which are administered by Massachusetts Department of Conservation and Recreation.

Plans, Policies and Local Planning Capacity Summary of Master Planning. Townsend completed its most recent Master Plan in 2001. An attempt to update the Master Plan in 2008 was not brought to completion. The 2001 Master Plan should be revised as soon as practicable. Townsend's most recently approved Open Space and Recreation Plan (OSRP) dates to 2013. This Plan includes detailed chapters on water resource and wildlife habitat protection. Townsend is a designated Green Community.

Local Planning Capacity. Townsend has a full-time Planning Administrator as well as a Conservation Agent. Much of the Planning Administrator's function is related to plan review and the clerical functions of the Planning Board rather than Master Planning and other long-range projects. The town is part of the Montachusett Regional Planning Commission. The town attempted, but failed, to adopt the Community Preservation Act in the mid-2000s.

### Zoning and Regulations

Townsend has an OSRD Bylaw, termed "Open Space Preservation Development," which provides for this type of development through Special Permit from the Planning Board. It requires that 30% of the total tract area be preserved as permanently protected open space, less than the 50% recommended by Massachusetts Executive Office of Energy and Environmental Affairs for this type of bylaw. The bylaw also requires applicants to demonstrate that an Open Space Planned Development (OSPD) is at least as good as or superior to a conventional development, which is a burden of proof that could discourage this type of development. The bylaw dates to 1986, with some revisions since then, and should be revisited in light of current recommended planning practices.

Townsend's Local Wetlands Protection Bylaw was originally adopted in 1983 and has been revised periodically since then. This bylaw features a 35-foot no-disturbance buffer from all wetland resource

areas. This no-disturbance buffer is a good provision, although the latest wetland science supports a wider buffer to protect water quality and riparian wildlife habitat. Townsend has thorough groundwater and aquifer protection measures in its zoning bylaws.

The town is subject to the federal NPDES Phase II stormwater permit and does have a local Stormwater Management Bylaw, both for land disturbing activities and illicit discharges to the storm drain system and receiving waters. Activities disturbing 40,000 square feet or more of land, or 1,000 square feet or more on slopes greater than 15%, require a stormwater management permit. LID techniques are recommended but not absolutely required in the Stormwater Management Bylaw.

The town does have a floodplain overlay district, although the Building Inspector must check on whether construction is proposed in a floodplain and whether flood insurance is required. Townsend does have a floodplain overlay district and the floodplain maps were updated in 2010.

### Opportunities for Potential Improvement

The first recommendation is to update the Master Plan, which dates to 2001 and is perhaps no longer an effective basis for zoning and other regulatory amendments that could help to safeguard the outstanding resource values identified in this report. Secondly, Townsend's Open Space Planned Development Bylaw should be revised to reflect the latest planning practices such as protecting a greater amount of open space and providing for more flexible dimensional requirements. Directly defining and limiting impervious surfaces in all zoning districts may be even more effective in safeguarding water quality impacts resulting from development and redevelopment.

### **Regulatory Summary Tables**

This review provides tables for New Hampshire and Massachusetts that summarize the planning and regulatory matters for each town participating in the Stewardship Plan.

### **New Hampshire Regulatory Summary for Brookline and Hollis**

Category	Brookline	Hollis
Regulatory Measure	Valerie Rearick, Town Planner, 603-673- 8855 x 215	Wendy Trimble, PB Secretary; 603-465-2209 x 108
Master Diamina		
Current Master Plan?	YES-2012.	NO – dates to 1998.
Water Resources Protection Chapter?	YES	YES
Current Open Space Plan?	YES	YES
Has the Zoning Bylaw been revised in the	YES	YES
last five years?		
Land-Use Controls		
Does the town have OSRD zoning?	YES	YES
If so, what is protected open space require-	35%	40% - 50% depending on overall density of housing.
ment?		
Is OSRD allowed by right or Special Permit?	By right – follow subdivision Process.	Special Exception (SP).
Does the town have a maximum slope for	Not per se – limits on new road and	Not per se – limits on new road and driveway slopes.
development?	driveway slopes.	
Does the town have Erosion Control mea-	It has a Stormwater Management section	Good standards for construction on steep slopes and hill-
sures for construction on steep slopes?	6.4 in Site Plan Regs.	sides in "Rural Character Preservation Ord." Follow BMPs.
	LID is default method. Very good.	
Does the zoning limit the % or area of	Industrial – Commercial District Not >75%	Max. Building coverage in Commercial Zone; Except for
impervious surfaces?	impervious;	Industrial Zone, impermeable surface may cover Not >15%
	Aquifer protection District Not > 15% or	of any lot in the
	2,500 square feet or a stormwater plan is	Aquifer Protection Overlay Area and Wetland
	required.	Conservation Overlay Zone. All other districts Not >25%.

Category	Brookline	Hollis
Do parking requirements for commercial	YES – good provisions for such in Site	YES – shared parking is encouraged when possible.
devt. provide for shared or alternative	Plan Regs sec. 4.6.01.	
parking?		
Any resource protection overlay zones	YES - Aquifer Protection and Floodplain.	YES - Aquifer Protection Overlay Zone and Wetland Con-
(besides wetlands)?		servation Overlay Zone.
Water Resource Zoning and Regulations		
Does the town have a local Wetlands Protec-	YES (Zoning Ordinance).	YES
tion Bylaw?		
If so, are there no-disturbance or no-build	There is a 50 foot no-build area.	Not per se – but the bylaw is otherwise comprehensive.
setbacks?		
If yes to a WPB, are upland areas adjacent	NO – may not be applicable in NH law?	NO – may not be applicable in NH law?
to wetlands considered resource areas?		
Does the town have an Aquifer or general	YES	YES
groundwater protection bylaw?		
Does the town have wellhead protection as	YES	YES
part of this?		
Does the town have a Stormwater Control	YES – Section 6.4 of Site Plan Regula-	There was a stormwater committee that has since disbanded.
Bylaw with LID provisions?	tions. Pretty good example.	
What area of land disturbance triggers	ON	> 1acre. If proposal will impact wetlands or resources areas
Stormwater Review?		< 1 acre triggers stormwater review.
Is minimizing impervious surfaces a goal of	YES – right up front	YES
the stormwater bylaw or regs?		
Is the use of LID required in certain circum-	YES – it is the default method	NO
stances?		
Protection of key wildlife habitat and natural comm	al communities?	
Is protection of wildlife habitat and natural	YES	YES
communities specified in OSRD or other		
zoning?		
Is such addressed in Open Space or Master Plans?	YES	YES
If so, what areas are called out in such plans?	See Natural Resource Chapter	Good provision for "Wildlife Habitat Inventory and Assessment" in Site Plan Regs (page 4)
-		

Category	Brookline	Hollis
Planning Capacity		
NH programs?		
Does the Town have a full or part-time Town	YES	YES - Full-time Planning Secretary and part- time Planner.
Planner or Planning Administrator?		
Does the Town have a full or part-time	YES - Kristin Austin 603-673-8855 x 216	YES – Connie Cain 603-465-2209 x 105
Conservation Administrator?		
Does the Town have a land acquisition	YES to both:	YES to both:
Committee and/or fund for open space?	100% of Land-Use change tax goes to	50% of Land-Use change tax goes to fund.
	fund	
Which RPC does the Town belong to?	NRPC	NRPC
отнек		Hollis has a "Rural Character Preservation Ordinance" that is
		quite innovative.

## Massachusetts Regulatory Summary for Ayer, Bolton, Devens, Dunstable, and Groton

Category	Ayer	Bolton	Devens	Dunstable	Groton
Regulatory Measure	Heather Hampson,	Erica Uriarte, Iown	Peter Lowitt, Director	Cheryl Mann, Secretary	lakashi lada, lown
	Planning Admin.	Planner	Neil Angus, Planner	978-649-4514 x 230	Planner
	978-772-8218	978-779-3308	Devens Enterprise		978-448-1105
	Mark Archambault,		Commission		
	Town Planner				
	978-772-8218				
Master Planning					
Current Master Plan?	YES – it is in the	YES – revised in	YES - 1994 Devens	YES- in the process of being	YES – revised in 2011.
	process of being	2006.	Reuse Plan, Revised	updated.	
	updated as of 2017.		most recently in 2016.	Expected to be approved	
	Set for adoption in			at fall STM 2017. Previous	
	2018.			Master Plan dates to 1999.	
Water Resources	YES	NO – though water	YES – in Reuse Plan,	NO – but water resources	YES
Protection Chapter?		resource protection is	Bylaws, Rules and	covered in Natural Resourc-	
		mentioned.	Regulations, and Open	es.	
			Space and Recreation		
			Plan.		
Current Open Space	NO – though it is	YES	YES – Plan is 2008 to	YES – covers the period	YES - revised in 2012.
and Recreation Plan	slated for adoption in		2013 but is still active (2	2010 - 2017. Will be	
	2018.		parcels remaining for	updated this year.	
			permanent protection).		
Designated "Green	YES	YES	N/A	ON	ON
Community"?					
Has the Zoning	YES – in the process	YES	YES – as recently as	YES – as recently as 2016.	YES
Bylaw been revised	of being comprehen-		2016.		
recently?	sively updated as of				
	2017 and scheduled				
	for a Town Meeting				
	vote in 2018.				

				- Identification	
category	Ayeı	BOILOIL	Devells	Dulistable	
Land-Use Controls					
Does the town have	YES	YES - called "Farm-	YES - called 'Innovative	YES – section 6.6 Min of 14	YES – called "Flexible
OSRD zoning?		land and Open Space	Residential Develop-	acres.	Development".
		Planned Res. Devt."	ment'		
If so, what is protected	20%	33% (Master Plan	Not fixed	35%	35%
open space require-		recommends increas-			
ment?		ing to 50%)			
Is OSRD allowed	Special Permit.	Special Permit.	'Unified Permit' – OSRD	YES – by Special Permit.	Special Permit.
by right or Special	(OSRD is optional)		is optional but incentiv-	(OSRD is optional)	
Permit?			ized though this process		
Does the town have	ON	Maximum slope of	YES – Steep Slope	YES – under Stormwater	Maximum slope of 10%
a maximum slope for		10% for the smallest	Protection Regulations	and Erosion Control Bylaw	for subdivision roads
development?		subdiv. lanes, other	(974 CMR 3.06)	(in General bylaw)≥15%	and driveways
		max. slopes specified	http://www.devensec.c	slope and	
		in Sec. 5220.4 Subdiv.	om/rules- regs/de-	>200 square feet distur-	
		Regs.	cregs306.html	bance in slope	
Does the town have	YES – Ayer has good	NO – Not per se.	YES – Steep Slope	Regulations for Stormwater	YES – Section 352-19
Erosion Control mea-	zoning provisions		Protection Regulations	and erosion control bylaw	in Stormwater Regula-
sures for construction	for regulation of land		(974 CMR 3.06)	are currently be drafted.	tions
on steep slopes?	clearing and grading.		http://www.devensec.c		
	Covers disturbances		om/rules- regs/		
	over 10,000 square		decregs306.html and		
	feet.		Erosion and Sediment		
			Control Requirements		
			[974 CMR 3.02(3)(e)]		
			www.devensec.com/rul		
			es- regs/decregs302.		
			<u>html</u>		

	, O	2010			200
category	Ayei	DOILOII	Devells	Dullstable	GIOTOIL
Does the zoning	Percentage of 'open	YES – there is a max-	YES - varied provisions	There is a 25% lot coverage	YES – described in the
limit the % or area of	space' (non- imper-	imum 50% impervious	in the Density / Intensity	reqt. For buildings. (Sec.	Schedule of Intensity
impervious surfaces?	vious) required on a	in Comm. Zone.	Regulations	11.4)	Regulations: Sec.
	lot specified in Dim.				218-20.
	Table. Also max.				
	building coverage.				
Do parking require-	YES, by Special	ON	YES – parking regula-	No commercial development	YES – good guidelines
ments for commercial	Permit. See Sec. 9.1.5		tions emphasize shared	in town.	for shared parking in
devt. provide for	(D) in zoning bylaw.		parking as well as		Section 218-23.
shared or alternative			alternative pavement.		
parking?					
Any resource protec-	Floodplain and Aquifer	Floodplain and Mixed-	Floodplain and Water	Section 15.2.1 of Zoning	Floodplain and Water
tion overlay zones	Protection Overlay	Use Village Overlay	Resources Protection.	bylaw- Floodplain District	Resources Protection.
(besides wetlands)?	Districts	Districts		Overlay	
DATE of FIRM maps	1982	2011	2011	2010	2010
flood zoning is based					
on					
Water Resource Zoning and Regulations	ng and Regulations				
Does the town have	NO	YES	YES	YES – the wetland protec-	YES
a local Wetlands				tion bylaw was revised in	
Protection Bylaw to				2013.	
supplement the WPA?					
If so, are there	The Bylaw proposes	100 foot regulatory	100 foot regulatory	100 feet regulatory	YES – there is a 50
no- disturbance or	a 100 foot <i>regulatory</i>	buffer with a 25 foot	buffer with a 50 foot	buffer zone.	foot combined no-
no- build setbacks?	buffer.	wide no disturbance	no-build zone and a	60' No new permanent	disturbance / no-build
		zone from the edge of	25 foot no-disturbance	stricture setback	zone.
		WPA juris. wetlands.	zone.		
If yes to a WPB, are	YES – within the 100	YES – land within 75	YES - land within 100	ON	YES
upland areas adjacent	foot buffer zone.	feet of a wetland is	feet of wetlands are pre-		
to wetlands consid-		considered a resource	sumed important to the		
ered resource areas?		areas subject to	protection of Resource		
		review and permitting.	Areas and any activity		
			requires permitting.		

Category	Aver	Bolton	Devens	Dunstable	Groton
Does the town have	YES – Section 8.1	YES – there is a	YES - Devens Bylaws	YES - Water Supply Protec-	YES
an Aquifer or general		general town-wide	Chapter XI: Water	tion Bylaw.	
groundwater protec-		bylaw for groundwater	Resource Protection	Aguifer protected under this.	
tion bylaw?		protection. General	Requirements http://		
		good practices listed.	www.devensec.c om/		
			bylaws/bylawstoc.h tml		
Does the town have	YES	YES	YES	YES – Zone 1 and 2 well-	YES
wellhead protection as				head delineation protection.	
part of this?					
Does the town have	YES and NO – has	NO – though Sec.	YES - 2012 - excellent	Has Stormwater and Ero-	YES
a Stormwater Control	stormwater control	5230.3 of the Subdiv.	Stormwater Manage-	sion control bylaw but does	
Bylaw with LID	bylaw, but LID not	Reds. Has good	ment Section in 974	not include LID.	
provisions?	emphasized.		CMR 3.04(4)		
			and 974 CMR 4.08.		
			www.devensec.com/rul		
			es-egs/decregstoc.html		
What area of land	Typically 40,000 sq.ft.	N/A	All development is	>20, 000 square feet	> 20,000 square feet
disturbance triggers	except for slopes >		subject to stormwater	requires Land disturbance	requires minor permit /
Stormwater Review?	15% then 1,000 sq.ft.		review.	permit from PB	> 40,000 square feet
					major permit
Is minimizing impervi-	ON	N/A	YES	In Water Supply Protection	YES
ous surfaces a goal of				Bylaw 15% or 2500 square	
the stormwater bylaw				feet (whichever greater) im-	
or regulations?				perv. requires authorization	
				if the water supply area.	

	Aver	DO#02	Dayone	Dinetable	roton 0
required in certain circumstances?	OZ	LID is required in the Commercial Zone and is strongly encouraged in Section 5230.3 of the Subdiv. Regs.	YES – emphasis on bioretention and biofiltration.  LID is considered the default stormwater management technique in Sec. 4.08 2 ix.	O <sub>Z</sub>	YES - Low-impact development (LID)/ green infrastructure techniques must be incorporated into development and redevelopment projects in the Town unless it can be shown per \$ 352-9A(1) that the use of LID techniques is not feasible
Protection of key wildlife habitat and natural comm	fe habitat and natural o	communities?			
Is protection of wildlife	YES – in the Erosion	ON	YES – in Site Plan	YES – purpose in OSRD to	YES
habitat and natural	Control section.		design standards there	preserve natural features	
communities specified			are requirements to	and conditions.	
in OSRD or other zoning?			preserve trees and reduce edge habitat on new development sites.	Not specific for wildlife habitat though.	
Is such addressed in Open Space or Master	YES	YES – Open Space and Recreation Plan	YES – especially the Open Space and	Preserving open space, protecting natural communities	YES
Plans?		(OSRP) is currently being revised. Town has excellent planning process.	Recreation Plan.	and resource conservation are primary objectives in both Open Space and Master plans.	
If so, does it describe	YES	The OSRP goes	See Devens Open	YES - endangered wildlife	YES
for further protection in detail?		for	Plan.	aquifers, fields and forests, river greenways, shorelines, scenic roads and views, etc.	

Category	Aver	Bolton	Devens	Dinetable	Groton
Planning Canacity					
Has the Town adopted the Community Preservation Act (CPA)?	YES – adopted in 2002.	ON	N/A	YES	YES – adopted in 2004.
Does the Town have a full or part-time Town Planner or Planning Administrator?	YES	YES	YES	ON	YES
Does the Town have a full or part-time Conservation Agent?	YES	YES – Rebecca Longvall	YES	ON	YES
Does the Town have a land acquisition committee and/or fund for open space?	There is a Community Protection Advisory Committee (CPAC).	Capital Planning Committee oversees land acquisition	YES – Devens Open Space and Recreation Advisory Committee. DEC acting as local Conservation Commission has a fund for maintaining open spaces that it holds CR's on but not a separate fund for acquisition of land).	Neither. Town has a local land trust, the Dunstable Rural Land Trust.	YES – a Conservation Fund.  No separate land acquisition committee as this is done by Conservation Commis- sion.
Which Regional Planning Commission is the town part of? Does it actively engage with the RPC?	Montachusett Regional Planning Commission (MRPC)	Metropolitan Area Regional Planning Commission (MAPC)	MRPC	Northern Middlesex Council of Govts.	MRPC

# Massachusetts Regulatory Summary for Harvard, Lancaster, Pepperell, Shirley, and Townsend

	Harvard	Lancaster	Pepperell	Shirley	Lownsend
Regulatory Measure	Bill Scanlan, Town Planner:	Noreen Piazza, Planner:	Steve Parker, Plan- ner:	Michael Gibbons, PB Clerk: 978-425-2600 x 240	Beth Faxon, Admin. Assist. To PB,
	978-456-4100 x 329	978-365-3326 x 1311	978-433-0336		978-597-1700 x 1722
Master Planning					
Current Master Plan?	YES	YES – revised in	A committee has	Presently being revised. Draft as	NO – adopted in
			rormed to update such.	of May, 2016.	of 2008 was never
					auopieu.
					Presently being updated by PB in
					2018.
Water Resources	YES – revised in	YES	Not per se. Water	YES. In the Open Space and	YES
Protection Chapter?	2016.		resources mentioned	Recreation Plan.	
			but not explicitly		
			addressed.		
Current Open Space	YES	YES - 2014-2024.	YES – completed in	YES – draft as of 2014.	YES. Adopted in
and Recreation Plan			2016.		2013.
Designated "Green	YES	YES	YES	YES	YES
Community"?					
Has the Zoning	YES	YES – annually.	YES – most recently	YES – as recently as 2016.	YES
Bylaw been revised			in 2016.		
recently?					
Land-Use Controls					
Does the town have	YES. OSC-PRD	YES. It's called 'Flex-	YES.	YES - though they call it 'Low	YES, though it dates
OSRD zoning?	section 125-35) In			Impact Devt.' Section 4.2A, page	to 1986. See Zoning
	the process of being	Sec. 220-15.		40.	Bylaw Sec. 145-39.
	revised.				

	Harvard	Lancaster	Pepperell	Shirley	Townsend
If so, what is pro-	20%	40%	40%	35%	30%
tected open space					
requirement?					
Is OSRD allowed	Special Permit.	Special Permit.	Special Permit	Special Permit (OSRD is optional)	Special Permit
by right or Special	(OSRD is optional)				(OSPD is optional)
Permit?					
Does the town have	Maximum slope	Maximum slope for	Has a good Erosion	Bylaws section 4.,4.0.1 Design	15% slopes with
a maximum slope for	for new roads and	subdivision roads of	Control section in the	Guides:1.b.:shall reduce, to the	> 1,000 sq.ft. of
development?	driveways / not	10%.	Zoning Bylaw: Sec.	extent reasonably possible, land	disturbance require
	development per se		5530	having a slope of more than 15%.	stormwater permit.
Does the town have	ON	There is an Erosion	YES – Section 5530:	Bylaws section 4., 4.0.1 Design	20% maximum im-
Erosion Control mea-		and Stormwater		Guides: 1. Lreduce to the	pervious surfaces in
sures for construction		Control section of the		extent reasonably possible, soil	OSPD. Also a section
on steep slopes?		Zoning Bylaw: Sec.		loss or instability during and after	in Stormwater Bylaw
		220-37.2.		construction.	regarding erosion
					control and slopes.
Does the zoning	Not explicitly. There	ON	Yes – 1.5% in Water	YES for developments in the	YES
limit the % or area of	is a maximum floor/		Resource Protection	WHPOD. See Sec. 4.13.4 c	
impervious surfaces?	area ratio of .1.		Overlay District.		
			No more than 15%		
			of a lot shall be		
			impervious.		
Do parking require-	See the Community	ON	YES, and parking	YES - See page 148 in Master	Check Zoning Bylaw
ments for commercial	Design Guidelines		requirements can be	Plan.	Section 145-33
devt. provide for	for the Commercial		reduced by Special		Provisions Applicable
shared or alternative	District off PB page.		Permit.		to All Districts.
parking?					

	Harvard	Lancaster	Pepperell	Shirley	Townsend
Any resource protection overlay zones (besides wetlands)?	Floodplains	Water Resource Protection and Floodplain Overlay District	Water Resource Protection Overlay District (WRPOD)	YES – Water Supply and WH- POD, section 4.13 and Floodplain.	Aquifer Protection Overlay District; Floodplain District and Groundwater Protection Overlay District.
DATE of FIRM maps flood zoning is based on	2011 and 2014	2011	June 2010	2010	2010
Water Resource Zoning and Regulations	g and Regulations				
Does the town have	YES	YES - 2007	YES – adopted in	YES – adopted in 2005.	YES – originally
a local Wetlands			2002.		adopted in 1983,
Protection Bylaw to supplement the WPA?					revised since then.
If so, are there	YES – there is a 50	YES – there is a 25	YES – there is a 50	YES - there is a 25 foot no-distur-	YES – there is a 35
no- disturbance or	foot no-disturbance	foot no-disturbance	foot combined no-	bance zone and a 40 foot no-build	foot non-disturbance
no- build setbacks?	zone as well as a 75	zone.	disturbance / no-build	zone.	zone.
	foot no- build zone.		zone.		
If yes to a WPB, are	(See Riparian project	Sort of. See section	YES – if within the	ON	NO
upland areas adjacent	table)	215-4 of Wetland	above 50 feet.		
to wetlands consid-		Bylaw. Talk to			
ered resource areas?		Conservation Agent.			
Does the town have	NO	YES – Water	YES – the WRPOD	YES – Water Supply and WH-	YES – Section
an Aquifer or general		Resource Protection	overlay district.	POD, section 4.13	145-40. Aquifer
groundwater protection bylaw?		District, sec. 220-39.	`		Protection Overlay District.
Does the town have	ON	YES	YES – wellhead	YES – a good one.	YES – Section
wellhead protection			protection for Zone		145-54 Groundwater
as part of this?			lls, 3 of which are		Protection District.
			specified.		

	Harvard	Lancaster	Pepperell	Shirlev	Townsend
Does the town have a Stormwater Control Bylaw with LID provisions?	NO – not subject to Phase II.	YES	NO – though subject to new permit	YES	YES – for Phase II stormwater control.
What area of land disturbance triggers Stormwater Review?	One acre under State permit only.	One acre or 43,560 square feet.	Not applicable yet	One acre (43,560 square feet).	40,000 square feet.
Is minimizing impervious surfaces a goal of the stormwater bylaw or regulations?	N/A	YES	Not applicable yet	YES – See General Town By- Laws, Article XXXII. Stormwater Mgmt. Control Bylaw, Sec. 1.0. Purpose	Not explicitly.
Is the use of LID required in certain circumstances?	Is the use of LID N/A – NO NO NO required in certain circumstances?	NO communities?	Not yet applicable.	YES See Protective Zoning Bylaws (November 2015) in section 4.2A. Low Impact Development.	Not required but encouraged. (See SW by-law).
Is protection of wildlife YES habitat and natural communities specified in OSRD or other zoning?	YES	YES	YES	YES See Protective Zoning Bylaws (November 2015) in section 4.2A. Low Impact Development.	YES – See Zoning Bylaw Section 145-41.
Is such addressed in Open Space or Master Plans?	YES – in the Master Plan and 2016 Open Space & Recreation Plan.	YES	YES	YES	YES in OS Plan; approved in 2014.
If so, does it describe areas recommended for further protection in detail?	YES - 2016 Open Space & Recreation Plan.	YES	Gulf Brook, Sucker Brook, Nashua River, Nissitissit River watersheds and Bio- map2 core areas.	In the recently updated Open Space Plan it includes several remaining large blocks of forest and habitat connections E-W across the middle part of town and N-S along the western boundary.	Not included in OS Plan, but see Appendix B re: endangered species.

	Harvard	Lancaster	Pepperell	Shirley	Townsend
Planning Capacity					
Has the Town adopted the Community Preservation Act (CPA)?	YES – adopted in 2001.	ON	ON	ON	ON
Does the Town have a full or part-time Town Planner or Planning Administrator?	YES	YES	YES	ON	YES
Does the Town have a full or part-time Conservation Agent?	YES	YES	YES	YES	YES
Does the Town have a land acquisition committee and/or fund for open space?	Conservation Commission.  There is also a local land trust - Harvard  Conservation Trust.	Conservation Commission, Con- servation Trust Fund	Conservation Commission.	YES – Conservation Commission has a dedicated "Conservation Land Acquisition Fund". No dedicated land acquisition committee. Land acquisition handled by Conservation Commission at present.	YES Conserva- tion Land Fund. Contributions voted at Town Meeting intermittently.
Which Regional Planning Commission is the town part of? Does it actively engage with the RPC?	MRPC	MRPC	Northern Middlesex Council of Govts.	MRPC	MRPC

## **Appendix C:**

### **History of Water Quality** in the Nashua River and Tributaries

by Warren Kimball



Nashua River. Photo: Cindy Knox Photography.

#### **Water Quality Standards**

This Appendix describes the development of water quality standards in Massachusetts and summarizes several decades of classification data on water quality for representative segments of the Nashua River and its tributaries. Water Quality Standards were first established for the Commonwealth of Massachusetts by the Division of Water Pollution Control (DWPC) in 1967. They created four inland water classifications as water quality goals:

- Class A waters were designated as sources of public water supply.
- Class B waters were designated for aquatic

life, recreation (swimming and boating) and aesthetics.

- Class C waters were designated for indigenous aquatic life, limited recreation (boating) and aesthetics.
- Class D waters were designated for aesthetic enjoyment only.

Table 1 shows the original Classifications assigned to certain segments of the Nashua River Watershed in 1967. It also shows the current condition of these waters in the early 1970s as listed in the first DWPC Nashua River Basin Management Plan<sup>1</sup>. A "U" designation signified "unacceptable," meaning the current condition did not meet any of the existing

<sup>1</sup> Camp, Dresser and McKee Inc., prepared for New England Interstate Water Pollution Control Commission, "Water Quality Management Plan Nashua River Basin," December 1975.

Classifications. Waters in the Nashua River Watershed not listed here were Classified either A or B and were generally thought to meet those Classifications.

It can be seen that the condition of the main body of the Nashua River was grossly polluted at the time. Furthermore, the expectation for the river's future was below Class B. Class B coincided with the national "fishable/swimmable" goal established in the Federal Clean Water Act of 1972.

During the public hearing process for the 1967 Massachusetts Water Quality Standards, Marion Stoddart testified on behalf of the Nashua River Clean-Up Committee. She presented a comprehensive package prepared by the Committee that showed overwhelming evidence for support of a B classification for the river. She also called for the elimination of Class D from the Standards.

When the Water Quality Standards were revised in 1974, Class D was eliminated. Also, Class C segments on the mainstem of the Nashua River, the South Branch, and the lower Squannacook River were reclassified to a new Class B1 designation. Class B1 had all the same criteria as Class B except for dissolved oxygen, which was held at a Class C level. The North Branch of the River remained at Class C.

The Standards were revised again in 1978. In this revision, all Class C and B1 segments of the river were upgraded to Class B. This was to reflect the desire to attain the national "fishable/swimmable" goal and did not indicate the current condition of the river.

The Squannacook and Nissitissit Rivers are both designated Class B, coldwater fisheries. This affords these rivers more stringent dissolved oxygen and temperature criteria within the B Classification. Other waters in this discussion are designated warmwater fisheries and have less stringent criteria than coldwater fisheries. Class C waters are not assigned a "fisheries" designation and have less stringent dissolved oxygen and temperature criteria than warmwater fisheries.

#### Water Quality Report Cards

In order to show the history of water quality of the Nashua River Watershed, the DWPC created water quality report cards to graphically display the water quality of the river at a point in time. Four report cards were created in order to show the existing water quality during each decade from the early 1970s to the early 2000s. They display the results of water quality surveys conducted primarily by the DWPC (and its successor agencies) during this time.

Reports selected for this Appendix single out the information on historically polluted portions of the river including the South Branch, North Branch, and mainstem of the Nashua River as well as two relatively clean tributaries, the Squannacook and Nissitissit Rivers. These rivers were divided into nine segments for the sake of discussion. Information on fish tissue was available only in the more recent assessments, and was spotty. Therefore, for the sake of trend analysis it is shown as "not assessed" on all the report cards in order to make the assessment more comparable.

For each of the nine segments, eight categories of pollutants are assessed for the aquatic life use and three categories of pollutants for the recreational uses. The level of pollution is color coded to verbal categories of "good," "fair," "poor," and "very poor," "Good" means meeting Class B criteria and the other categories roughly coincide with Class C, Class D, and U respectively. In order to provide a uniform basis of comparison, all water quality was assessed using criteria for a modern Class B water, meaning the criteria that would be used today.

Severity points were also assigned to these categories (1, 2, and 3 respectively) indicating the level of impacts depending on the degree to which Class B criteria are violated. Severity points in a segment can be totaled to compare with other segments or to the same segment over time. Total severity points can be further weighted by multiplying by the segment's length. In this manner, the number of parameters

violated, the severity of the violation, and the river miles affected can be tallied to glean additional useful information.

Caution should be used in viewing the report cards so that they are not afforded a degree of precision that is unwarranted. Water quality is highly variable and the data sets used to fill out the report card were seldom uniformly comparable. In a few instances, the information was contradictory. Additionally, the criteria used to assess the segments have changed over time as well as the Classifications of the waters. Considerable judgment was used in formulating the report cards. The use of broad verbal categories such as "good," "fair," and "poor" water quality and "slight," "moderate," and "severe" impacts is intentional and meant to envelop all the above considerations and sources for error. These same terms were often used in the source material to describe the river, the levels of pollution and the judgments used in the report cards.

The report cards are aimed at showing the relative change in water quality over time. For this purpose they are quite demonstrative.

### **Early Water Quality History**

The Nashua River watershed was once settled by the Nashaway native members of the Algonquin Tribe. One commonly accepted translation for their name for the river is "the river with the beautiful pebbled bottom." They harvested plentiful salmon and alewives from the river. The area was subsequently settled and cleared by Massachusetts Bay colonists for farming and raising livestock.

During the 19th century, the watershed experienced extensive industrial development including gristmills, textile mills and paper manufacturing mills. It seems water quality at this time met the fishable/ swimmable goal, according to a nineteenth century account from the history of the Town of Lancaster:

"Some value the river for its enriching qualities, and some for its abundant water power, and some because they can idle away their time catching pout and pickerel. There are some also who delight in it as 'a thing of beauty' and a 'joy forever." They love to wander on its banks, to plunge into its depths and float upon its surface. They return again and again to gaze on its flow when its shimmers in the sun, or is mottled by the raindrops, or ruffled by the breeze". 2

Unfortunately, the increased industrial development profoundly impacted the river. Paper manufacturing became the leading industry in the basin and numerous dams were built along the river and its tributaries to create storage impoundments for industrial process and cooling water and hydroelectric power. The paper mills discharged untreated process wastes to the river that coated the bottom with paper sludge. The use of dyes in the Fitchburg Mills made the river notorious for changing color downstream in accord with the color of paper being manufactured that day.

The City of Fitchburg installed one of the first wastewater treatment plants in the United States (1915). The plant provided secondary treatment, a degree of treatment rare at that time. In 1932, the City of Leominster installed an activated sludge treatment plant for its municipal wastes. However, the industries did little or nothing to treat their discharges, largely negating the attempts by Fitchburg and Leominster to improve water quality. These two towns have combined sewer systems, a type that is purposely designed to overflow to the river during heavy rainfall, further exacerbating pollution problems. The severity of this pollution gave the river the dubious distinction of being the most polluted stream in Massachusetts.

By the 1970s, the Division of Water Pollution Control listed 40 municipal and industrial discharges to the river and its tributaries. There were also numerous potential nonpoint sources of pollution

<sup>2</sup> Rev. Abijah Marvin, History of the Town of Lancaster: From the First Settlement to the Present Time, 1643–1879, (Lancaster: Published by the town, 1879).

Rank	WasteLoad	ReceivingWater
1	FitchburgPaperMills	NorthBranch
2	FitchburgWastewaterTreatmentPlant	NorthBranch
3.	LeominsterWastewaterTreatmentPlant	NorthBranch
4.	ClintonWastewaterTreatmentPlant	SouthBranch
5.	AyerWastewaterTreatmentPlant	Mainstem
6.	FitchburgCombinedSewers	NorthBranch
7.	PepperellPaperMills	Mainstem
8.	LeominsterCombinedSewers	NorthBranch

such as urban storm water from Fitchburg, Leominster, Clinton, and Ayer; agricultural runoff (apple orchards); malfunctioning on-site disposal systems; as well as landfills and open dumps near the riverbanks. However, nonpoint source pollution was largely masked by the much more prominent point sources of pollution.

The table above is a ranking of the most significant pollutant loads to the river in the early 1970s.

As can be seen, by the 1970s municipal treatment plants contributed high levels of pollution to the river. These treatment plants were antiquated, overloaded, and provided inadequate treatment of municipal wastewater.

Dams are another factor affecting water quality. They can increase water temperature, increase sedimentation of sludge, decrease oxygen levels and, in some cases, stimulate eutrophication. The North Branch of the Nashua is punctuated by eleven dams. The South Branch has two dams. The Wachusett Reservoir Dam is the largest in the watershed and has been implicated in contributing to water quality problems due to the meager minimum release of water. The mainstem has two dams: the Ayer Ice Company Dam and the Pepperell Pond Dam. The Pepperell Pond impoundment is long (over four river miles) and shallow. River velocities slow in this segment and pollutants settle to the bottom, affording time for biochemical reactions.

# Water Quality in the Early 1970s

The figure on page 8 shows the Report Card for water quality in the Nashua River in the early 1970s. The information for this report card comes primarily from a water quality survey conducted by Massachusetts Division of Water Pollution Control 1973 and its Management Plan from 1975. It also draws from a 1975 Management Plan by Camp, Dresser, and McKee Inc., prepared for New England Interstate Water Pollution Control Commission<sup>3</sup>.

Data from the early 1970s serves as a snapshot of water quality before major clean-up efforts were initiated by state and federal programs. Municipal treatment plants in Fitchburg, Leominster, Clinton and Ayer were present, but they were antiquated and ineffective. Industrial pollution was largely unabated.

The report card shows that the Nashua River in the early 1970s is biologically dead. Fish cannot live in the river. Dissolved oxygen, necessary for the survival of aquatic life, has been depleted by oxygen-demanding paper waste and sewage. Aquatic habitat has been destroyed by the coating of the river bottom with paper sludge and in the water column with turbidity. Even if fish could survive in the water column, they would not be able to lay eggs and propagate in this degraded habitat. Domestic wastewater has added levels of ammonia to the water column that were toxic to fish.

<sup>3 &</sup>quot;Water Quality Management Plan Nashua River Basin," December 1975.

The most severe pollution is to the North Nashua Branch from the paper mills, municipal systems, and combined sewer overflows. The South Branch also has similar, but not quite as severe, water quality problems. Industrial cooling water discharges on the North and South Branches contribute to high instream water temperature, unsuitable for fish survival. Together, the North and South Branches combine to pollute the Mainstem. The Mainstem shows signs of recovery along its length as the river's natural processes attempted to clean the river, only to be insulted again below Pepperell Pond by more paper mill wastewater.

Recreational uses on the river fare no better than the aquatic life. Bacteria from urban runoff and combined sewer over overflows on the North Branch combined with dyes, turbidity, odors, and paper sludge repel people from the river. The South Branch contributes to bacterial problems because the Clinton Treatment Plant is not practicing chlorination at the time. Again, the North and South Branches combine to pollute the Mainstem, with effects lingering through Pepperell Pond. Below Pepperell Pond, more discharges of paper mill wastewater and malfunctioning onsite private septic systems contribute to more degraded conditions.

Compared with the Nashua River, the Squannacook and Nissitissit Rivers are relatively pristine. There are slight excursions from the stringent dissolved oxygen and temperature criteria for coldwater fisheries and occasional elevated bacteria levels from faulty onsite septic systems. A paper company downstream on the Squannacook River provides generally good treatment for its wastewater, but occasionally contributes to some slight turbidity. These rivers are considered fishable and swimmable in stark contrast to the rest of the assessed waters.

#### **Water Quality in the Early 1980s**

In 1975, the City of Fitchburg completed construction of two new wastewater treatment plants. The Westerly Plant was designed primarily to process paper manufacturing waste. The Easterly Plant was designed to treat domestic wastewater at an advanced level that included both phosphorus removal and nitrification (ammonia removal). Leominster was rebuilding its treatment facility at the turn of the decade to increase its capacity and add phosphorus removal. Pepperell was also constructing a modern facility. Clinton and Ayer were planning upgrades to their facilities.

The upgrades of the Fitchburg treatment facilities make a huge difference in pollution loads to the North Branch. DWPC estimates that total suspended solids are decreased by 90% and oxygen-demanding wastes are decreased by 50%. Bottom deposits of sludge are replaced by pollution-tolerant insects. The river's habitat is recovering but still not up to water quality goals. The dissolved oxygen levels begin to recover in the lower portion of the North Branch but are again depressed when it joins the South Branch. They then recover in Pepperell Pond and remain good in the lower portion of the river. Temperature problems in the river are largely eliminated.

Recreational uses of the river remain impaired. Urban runoff and combined sewer overflows keep bacterial levels high on the North Branch. In the South Branch, bacterial levels remain high until the Clinton Treatment Plant adds chlorination to its treatment process. Start-up problems with this upgrade, however, contribute to toxicity problems in the river. The removal of sludge in the North Branch reduces aesthetic nuisance conditions considerably. The North Branch recovers considerably in its lower segment and even the turbidity from South Branch does not diminish the recovery.

Aesthetic problems are less severe in the Mainstem. However, as Pepperell Pond recovers from one type of pollution, it becomes susceptible to another. The abundance of nutrients compiled in the sediments contributes to sever eutrophication of the pond. Nuisance vegetation, such as duckweed, covers the surface of the impoundment, impairing recreational uses.

In the Squannacook River, nutrients in the lower part of the river create some slight aesthetic issues. Faulty septic systems continue to be an issue. The Nissitissit River is referred to by DWPC in 1977 as one of the cleanest rivers in the state. Minor temperature and bacteria excursions form criteria are noted in the survey data.

In the Nashua River Watershed, the recovery from the 1970s is evident. Two segments, the South Branch above Clinton and the Mainstem below Pepperell Pond, are largely fishable and approaching swimmable. The rest of the river is still not fishable/swimmable but improvements are evident. The total weighted severity points for the system drop from 1027.9 to 808.4, a better than 20% improvement. The appearance of more green areas on the report card shows that most of these improvements were to the aquatic life use (see page 9).

# Water Quality in the Mid 1990s

The information for this report card (page 10) comes from a comprehensive survey conducted in 1998 by the Massachusetts Division of Watershed Management, the Massachusetts Water Resources Authority, the Nashua River Watershed Association and the U.S Environmental Protection Agency.

In the South Branch, urban runoff causes slight problems above the Clinton treatment plant, but problems below the plant persist because of lack of instream dilution and high nutrient loadings from the facility. Recreational uses continue to be impaired by urban runoff.

Remarkably, the North Branch, once the most polluted system in the Nashua River watershed, now has recovered to pollution levels equal to or below other

portions of the river. This can be seen by examining the total severity points in the various segments. Above Leominster, the two Fitchburg facilities have drastically reduced pollution in the river, but the combined sewer overflow problems have not been addressed. The aquatic life is impacted by apparent instream toxicity, perhaps from a legacy of pollutants trapped in the sediments. Recreational uses are impaired by the bacteria, turbidity, and odors from the combined sewer overflows. Below Leominster, nutrients from the treatment facility and continued impacts by combined sewers impair uses.

In the mainstem of the river, carryover pollution from the North and South Branches and high nutrient levels from the Ayer treatment facility contribute to water quality problems above Pepperell Pond. Within the pond, recycling of nutrients creates a highly eutrophic condition with the water becoming choked with nuisance vegetation. This, in turn, reduces benthic dissolved oxygen and adversely affected aquatic life. Very poor aesthetic conditions adversely affect recreation. In terms of total severity points, Pepperell Pond now becomes the most polluted segment of the river. Below Pepperell Pond, carryover pollution from the pond and rapid flow fluctuations from the hydropower operation are sources of problems but these are characterized as slight.

Both the Nissitissit and the Squannacook Rivers have slight temperature and pH perturbations causing slight impacts to aquatic life. The water quality problems of the Nashua River are shifting from the impacts from paper companies and municipal wastewater on the North Branch to the impacts of combined sewer overflows (CSO) on the North Branch.

CSO's were once ranked sixth most important source of pollution. These impacts carry over to the mainstem of the river. Nutrients remain high through most of the watershed due to inadequate removal at municipal facilities and from the combined sewer overflows. The focus of abatement actions in the watershed is shifting from the North Branch to the Clinton facility and to Pepperell Pond.

The weighted severity points for the watershed show an approximate 50% reduction in pollution from the early 1970s—a remarkable achievement.

### **Water Quality in the Early 2000s**

The information for this report card (page 11) comes primarily from the Massachusetts Department of Environmental Protection' 2003 Assessment Report or the Nashua River Watershed Association. The South Branch above the Clinton wastewater facility was assessed as fishable/swimmable, although there are some lingering concerns about flow releases from Wachusett Reservoir. Below the facility, phosphorus concentrations are still high due to the discharge and there are slight impacts to recreational uses from urban runoff.

In the North Branch, evidence of instream toxicity persists in the segment above Leominster, impairing aquatic life. Recreational uses suffer from the continued discharge of combined sewer overflows. Below Leominster, nutrients levels are high due to municipal wastewater discharges and aesthetic concerns are derived from odors from combined sewer overflows. The severity points show that the pollution level on the North Branch is about a third of the level of the early 1970s.

In the Mainstem of the river, nutrient levels remain high due to carryover from upstream sources and recycling from the sediments in Pepperell Pond. The adverse effect of these nutrients are largely shown in Pepperell Pond, in the form of massive blooms of nuisance and nonnative vegetation. This condition impairs both the aquatic life and recreational uses of the waterbody. Pepperell Pond continues to be the focus of pollution issues in the river with other sections of the Mainstem generally reaching fishable/ swimmable status.

The most recent fish sampling both the Squannacook and Nissitissit Rivers displays a lack of coldwater species. This is disturbing, for these rivers are thought to be relatively pristine. Water quality

monitoring reveals higher-than-desired temperatures for coldwater populations. The source of this impairment is unknown and suspected sources include dams, beaver activity or climate change.

The South Branch, North Branch, and Mainstem of the Nashua River have undergone an approximate 70% reduction in pollution levels during the period of the early 1970s to the early 2000s, as demonstrated by the weighted score on the report cards. This dramatic reduction is largely brought about by the treatment of industrial and municipal wastewater mandated by the National Pollutant Discharge Elimination System permit program. The problems that persist are largely due to high phosphorus levels and untreated combined sewer overflows. The phosphorus levels are from several municipal wastewater sources but adverse effects are largely exerted in Pepperell Pond. The combined sewer overflows are on the North Branch but effects carryover to the Mainstem.

			Nash	Nashua River Watershed	Watershe	p			
			Wate	Water Quality- Early 1970's	Early 197	0,s			
Segment	South	South Nashua	North	North Nashua		Main Stem			
	Above Clinton	Below Clinton	Above Leominster	Below Leominster	Above Pepperell	Pepperell	Below Pepperell	Squannacook	Nissitissit
	WWTF	WWTF	WWTF	WWTF	Pond	DIOL	Pond		
AQUATIC LIFE	3 V							E	
Biology									
Dissolved Oxygen	84								
Temperature	2.7								
рН									
Nutrients									
Toxics									
Habitat									
Hydrology								~	
RECREATION		s E							
Bacteria									
Aesthetics									
Fish Tissue	8 (2)							H.	
Total Boints		17	22	22	Or.	16	oc.		c
Segment Miles	3.0	1.6	9.6	9.9	13.5	8.8	3.7	14.3	4.5
Weighted Score	33	27.2	211.2	217.8	270	132	74	42.9	13.5
	Key	Water Quality	ty	Severity Points	its			Total	1027.9
	8	Good		0- no impacts	S		8		
		Fair		1- slight impacts	acts				
		Poor		2- moderate impacts	impacts				
		Very poor		3- severe impacts	pacts				
		Not Assessed	P	data not available	ilable				

			Nasl	Nashua River Watershed	Natershed	_			
			Wate	Water Quality Early 1980's	arly 1980	,s			
Segment	South	South Nashua	North	North Nashua		Main Stem			
	Above Clinton WWTF	Below Clinton WWTF	Above Leominster WWTF	Below Leominster WWTF	Above Pepperell Pond	Pepperell Pond	Below Pepperell Pond	Squannacook	Nissitissit
AQUATIC LIFE									
Biology									
Dissolved Oxygen		200							
Temperature									
Hd									
Nutrients	<b>V</b>								
Toxics									
Habitat									
Hydrology									
RECREATION									
Bacteria									
Aesthetics									
Fish Tissue									
Total Points	7	19	22	15	14	16	6	7	2
Segment Miles	3.0	1.6	9.6	6.6	13.5	8.8	3.7	14.3 (3.6)	4.5
Weighted Score	21	30.4	211.2	148.5	189	140.8	33.3	25.2	6
	Key	Water Quality	ty	Severity Points	ts			Total	808.4
	9	Good	8	0- no impacts	10		8:		00
		Fair		1- slight impacts	cts				
		Poor		2- moderate impacts	impacts				
		Very poor		3- severe impacts	acts				
		Not Assessed	P	data not available	lable				

			Nasł	Nashua River Watershed	Natershed	_			
			Wate	Water Quality Mid 1990's	Mid 1990'	S			
Segment	South Nash	Nashua	North	North Nashua		Main Stem			
ć.	Above	Below	Above	Below	Above Pepperell	Pepperell Pond	Below Pepperell	Squannacook	Nissitissit
AQUATIC LIFE	I MM	LI MAM	WWIL	WWIL	rond		rond		
Biology									
Dissolved Oxygen									
Temperature									
Hd									
Nutrients									
Toxics									
Habitat									
Hydrology									
RECREATION		100	100						
Bacteria									
Aesthetics									
Fish Tissue									
Total Points	5	10	10	7	10	12	9	3	3
Segment Miles	3.0	1.6	9.6	6.6	13.5	8.8	3.7	14.3	4.5
Weighted Score	15	16	96	69.3	135	105.6	22.2	42.9	13.5
	Key	Water Quali	4	Severity Points	ts			Total	515.5
		Good		0- no impacts					
		Fair		1- slight impacts	ıcts				
		Poor		2- moderate impacts	impacts				
		Very poor		3 - severe impacts	acts				
		Not Assessed	d	data not available	lable				

			Nasi	Nashua Kiver watershed	vatersner	_			
			Wate	Water Quality Early 2000's	arly 2000	,s			
Segment	South	South Nashua	North	North Nashua		Main Stem			
	Above Clinton WWTF	Below Clinton WWTF	Above Leominster WWTF	Below Leominster WWTF	Above Pepperell Pond	Pepperell Pond	Below Pepperell Pond	Squannacook	Nissitissit
AQUATIC LIFE									
Biology							4.1		
Dissolved Oxygen							***		
Temperature			7						
Hd									
Nutrients									
Toxics									
Habitat									
Hydrology									
RECREATION									
Bacteria									
Aesthetics									
Fish Tissue									
Total Points	1	2	7	9	5	80	6	9	5
Segment Miles	3.0	1.6	9.6	6.6	13.5	8.8	3.7	14.3	4.5
Weighted Score	3	8	67.2	59.4	67.5	70.4	11.1	85.8	22.5
20	Key	Water Quality	h	Severity Points	ts		8-0	Total	394.9
		Good		0- no impacts			5		
		Fair		1- slight impacts	cts				
		Poor		2- moderate impacts	mpacts				
		Very poor		3-severe impacts	acts				
		200			1000				

**Table 1: Nashua River Watershed Water Use Classifications** (by Warren Kimball)

Segment Number	Description	River Miles	Classific	cation		Early 1970's Condition
			1967	1974	1978	
1	South Branch Outlet Lancaster Mill Pond, Clinton, to Clinton WWTF, Clinton	3.0	В	В	В	U
2	Clinton WWTF to confluence with North Nashua River, Lancaster	1.6	С	B1	В	U
3	North Branch Fitchburg Paper Co. Dam #1, Fitchburg to Leominster WWTF, Leominster	8.4	С	С	В	U
4	Leominster WWTF to confluence with the Main Stem Nashua River, Lancaster	9.9	С	С	В	U
5	Main Stem Nashua River Confluence of North and South Branches, Lancaster to Confluence with Squannacook River, Shirley/ Groton	13.5	С	B1	В	U
6	Confluence with Squannacook River to Pepperell Pond Dam, Pepperell	8.8	С	B1	В	U
7	Pepperell Pond Dam to New Hampshire State Line	3.7	С	B1	В	U
8	Squannacook River Entire length	14.3	B/C	B/B1	В	B/C
9	Nissitissit River Massachusetts portion	4.5	В	В	В	В

### **Table 2: Nashua River Report Card Severity Point Criteria** (by Warren Kimball)

Indicator	1 slightly impacted	2 impacted	3 severely impacted
I. Aquatic Life			
A. Biology	Diversity-medium	Diversity-low	Diversity-low/absent
Invertebrates	Density-low/medium	Density-medium/high	Density-high/absent
	54-79% reference	21-50% reference	17% reference
B. Chemistry			
Baseline			
Dissolved Oxygen			
minimum 	< 5.0 mg/l	< 3.0 mg/l	< 2.0 mg/l
daily average	< 75% saturation	< 5.0 mg/l	
Temperature			
maximum	> 80.6°F	>83°F	> 90 °F
weekly average	>75 °F	>77°F	
pH	6.0-6.5 or	5.5-6.0 or	< 5.5
standard units	8.0-8.5	8.5-9.0	> 9.0
Nutrients	> 0.05 mg/l	> 0.10 mg/l	> 0.20 mg/l
Total Phosphate-P			
Toxics	> 0.5 mg/l	> 1.0 mg/l	> 2.0 mg/l
Ammonia-N	2 0.5 mg/i	- 1.0 mg/l	2.0 mg/i
Sediments	> threshold effects	> probable effects	> 2 x probable effects
C. Hydrology	Criteria not available-BP	J	
D. Habitat			
Suspended Solids	> 10 mg/l	> 25 mg/l	> 80 mg/l
Sludge Deposits	rare	occasional	common
II. Recreation			
A. Bacteria			
(Geometric mean)	4000/400	<b>=</b> 000//00	40.0004400
Total Coliform	> 1000/100 ml	> 5,000/100 ml	> 10,000/100ml
Fecal Coliform	> 200/100 ml	> 1000/100 ml	> 2,000/100ml
E. coli	> 126/100 ml	> 630/100 ml	> 1260/100 ml
B. Aesthetics	rare	occasional	common
Color/odor/turbidity			
Nuisance conditions			
C. Fish Flesh	Limited Advisory	Full Advisory	Best Professional
		, <b>,</b>	Judgment (BPJ)
			2 2 3 (21 0)

#### **Bibliography:**

Massachusetts Water Resources Commission, Division of Water Pollution Control.

- -"The Nashua River Water Quality Monitor Data, August 1968–September 1969." Boston MA (1969).
- -"The Nashua River 1973 Water Quality Data." Westborough MA, (December 1973).
- -"Nashua River Basin 1975, Water Quality Management Plan." Westborough, MA (March 1975).

Massachusetts Department of Environmental Quality Engineering, Division of Water Pollution Control.

- -"Nashua River Water Quality Data 1977." Westborough MA. (April 1978).
- -"Nashua River Basin, Water Quality Survey Data 1978-1981." Westborough MA. (August 1983).
- -"Nashua River Basin, 1982 Water Quality Survey Data and Wastewater Discharge Data." Westborough MA. (November 1983).
- -"Nashua River Basin, Water Quality Survey Data, Wastewater Discharge Survey Data." Westborough MA. (1986).
- -"The Nashua River 1989 Water Quality Data, Wastewater Discharge Data and Analysis." Westborough MA. (September 1990).
- -"Nashua River Basin, Water Quality Analysis 1977, Westborough." (September 1979).
- -"1977 Nashua River Macroinvertebrate Water Quality Survey." Westborough MA. (August 1978).
- -"A Biological Assessment of Water Quality Conditions in the Nashua River and Selected Tributaries, Results of the 1985 Survey." Westborough, MA. (June 1990).
- -"The Nashua River Basin Water Quality Management plan 1981." Westborough MA. (September 1981).

Massachusetts Department of Environmental Quality Engineering, Division of Watershed Management.

- -"1983 Nashua River Watershed Biological Monitoring Survey." Westborough MA. (May 1977).
- -"Nashua River Basin 1998 Water Quality Assessment Report." Worcester MA. (January 2001).

### **Appendix D:**

#### **Special Designations in the Massachusetts Portion** of the Nashua River Watershed

by Warren Kimball



Two anglers on the Nissitissit River. Photo: Cindy Knox Photography.

The Nashua River and its tributaries have received numerous designations by Massachusetts agencies that substantiate its significant resource value. This Appendix describes several special designations that are most relevant to this Wild and Scenic Rivers study.

#### **Outstanding Resource Waters**

Outstanding Resource Waters (ORWs) are designated in the Massachusetts Surface Water Quality Standards [314 CMR 4.04(3)]. These waters are determined by the Massachusetts Department of Environmental Protection based on their outstanding socio-economic, recreational, ecological and/or aesthetic values. These are waters whose high quality will be protected and maintained. With minor exceptions new or increased discharges of pollutants are prohibited to these waters assuring that existing high water quality is preserved. Those waterways

designated in the Squannacook and Nissitissit Rivers Sanctuary (see below) are designated as ORW's.

#### **Coldwater Fisheries Resources**

A Coldwater Fisheries Resource (CFR) is a body of water that is used by coldwater fish species to fulfill one or more of their life history requirements. These species include trout and slimy sculpin, among others. These fish require cold, well-oxygenated water and suitable habitat for spawning, feeding and refuges. Such requirements make these habitats particularly sensitive to alterations or pollution. Changes in land and water use can reduce the ability of these waters to support coldwater fish. The Massachusetts Division of Fisheries and Wildlife identifies CFR's and maintains a list that is updated annually.

Coldwater Fisheries are also designated in the Massachusetts Surface Water Quality Standards (SWQS) and are given more stringent temperature and dissolved oxygen criteria than other inland waters. However, these SWQS regulations (314 CMR 4.00) are updated less frequently and do not reflect the most recent information available from Massachusetts Fish and Wildlife. There are 90 CFR's in the Nashua River watershed, although many are unnamed streams, since naming a water body as a CFR is generally considered to include its unnamed tributaries.

#### Areas of Critical Environmental Concern

Areas of Critical Environmental Concern (ACEC) are designated by the Massachusetts Executive Office of Environmental Affairs pursuant to 301 CMR 12.00. ACECs are those areas within the Commonwealth where unique clusters of natural and human resource values exist and which are worthy of a high level of concern and protection. The aim is to preserve and restore these areas and all EOEEA agencies are directed to take actions with this in mind.

Three ACECs exist in the Nashua River Watershed:

- The Squannassit ACEC includes over 37,000 acres on the west side of the Nashua River in Ashby, Ayer, Groton, Harvard, Lancaster, Lunenburg, Pepperell, Shirley and Townsend.
- The Petapawag ACEC includes over 25,000 acres in Ayer, Dunstable, Groton, Pepperell and Tyngsborough on the east side of the Nashua River.
- The Central Nashua River valley ACEC contains nearly 13,000 acres in Bolton, Harvard, Lancaster and Leominster.

It is important to state that the Nashua River corridor is a central feature of all three ACEC's.


#### The Squannacook and Nissitissit Rivers Sanctuary

The Massachusetts General Laws Chapter 132A, Section 17 establishes the Squannacook and Nissitissit Rivers Sanctuary (SNRS). The sanctuary comprises the surface waters of both rivers and their tributaries. A small section of the Squannacook River is excluded: from the Hollingsworth and Vose Dam to the confluence with the Nashua River.

In these sanctuary waters, no new discharge of treated or untreated sewage or other wastewater is permitted. Storm water discharges and conveyances must be approved by the planning board and conservation commissions of the affected towns. The Attorney General has the authority to enforce these rules. This sanctuary was subsequently designated as an ORW in the Surface Water Quality Standards underscoring the desire to preserve these waters.

### **Appendix E:**

#### **Special Designations of Massachusetts Rivers and Tributaries**



Pearl Brook, a headwater tributary of the Squannacook River, in Townsend, MA. Photo: Joan Wotkowicz.

This Appendix lists the Massachusettsrecognized water bodies that are located entirely or partially within the towns participating in the Wild and Scenic Rivers study. The following table gives the river mileage and special designation for each river and tributary. (Note that there are additional miles of the Nashua and Nissitissit Rivers in New Hampshire that are not included below.)

#### **Abbreviations:**

**ORW** - Outstanding Resource Waters:

**CFR** - Coldwater Fisheries Resource

**ACEC** - Areas of Critical Environmental Concern

Sanctuary - Squannacook and Nissitissit Rivers Sanctuary

Stream Name	Miles	ORW	CFR	ACEC	Sanctuary
Nashua River	30.5			Х	
Unkety Brook	6.5		Х	Х	
Reedy Meadow Brook	2.2		Х	Х	
Nissitissit River	4.2	Х	Х	Х	X
Mine Brook	0.5	Х	Х	X	X
Sucker Brook	3.7	Х	X	Х	X
Beaver Brook	0.1	X		X	X
Gulf Brook	2.5	Х	X	Х	X
Stewart Brook	2.1	X		X	X
Varnum Brook	0.9			X	
Greens Brook	1.3			Х	
Robinson Brook	1.7			X	
Bancroft Brook	2.2			X	
Wrangling Brook	2.3			Х	
Dead River	0.8			Х	
James Brook	4.3			Х	
Squannacook River	14.1	Х	Х	X	X
Trap Swamp Brook	0.6	Х		Х	X
Pumpkin Brook	2.0	Х		Х	X
Witch Brook	2.8	Х		Х	X
Trout Brook	1.6	Х		Х	X
Bixby Brook	2.3	Х		Х	X
Bayberry Hill Brook	1.9	Х	Х	Х	X
Mason Brook	1.5	Х	Х	Х	X
Walker Brook	2.5	Х		Х	X
Willard Brook	5.6	Х		X	X
Pearl Hill Brook	6.3	Х	Х	Х	X
Locke Brook	4.3	Х	Х	Х	X
Trapfall Brook	5.0	X	X	X	X
Mulpus Brook	9.5		X	X	
Nonacoicus Brook	1.4			X	
Willow Branch Brook	1.4			X	
Cold Spring Brook	1.2			Х	
Bowers Brook	6.3				
Walker Brook	1.9		Х		
Morse Brook	1.4		Х		
Trout Brook	1.3				
Catacunemaug Brook	5.4		Х		
Still River	3.3		Х	Х	

### **Appendix F:**

### **Noteworthy Federal Involvement** in the Nashua River Watershed



Wood ducks can be found on beaver ponds and river floodplains, along slow-moving streams, and in deep marshes throughout the state. Photo: Gaynor Bigelbach.

The Nashua River as a tributary of the Merrimack River is listed as part of the North American Atlantic Salmon Anadromous Fish Program. The Nashua River is also recognized as having international importance as a migratory flyway as it provides breeding and migration habitat for migratory waterfowl in the form of open palustrine and emergent wetlands. The extensive and regionally significant wetlands occurring on and adjacent to the Oxbow National Wildlife Refuge (ONWR), including its associated tributary headwaters, have been listed as a priority for protection under the Emergency Wetlands Resources Act of 1986 (P.L.) 99-645 (100 Stat. 3582). It is also named as a priority for protection due to their importance to the Atlantic Flyway for migrating birds under the North American Waterfowl Management Plan: an agreement between Canada, Mexico, and the United States. Indeed, the

ONWR was initially created to support the national migratory bird management program. In 2016 the "Bill Ashe Visitor Facility" at ONWR and associated boat launch on the Nashua River were built.

The Nashua River is listed in the 1987 US Environmental Protection Agency (EPA) Priority Wetlands of New England, in recognition of the value of its wetland habitats to northeast waterfowl populations (Central Nashua River ACEC Nomination Report, pg. 10). As we understand it, the US Fish and Wildlife Service (USFWS) is pursuing a goal to reintroduce alewife and American shad to the Nashua River in the next ten years (personal communication with Michael Bailey, USFWS Assistant Project Leader, 2016) and has a river herring restoration program in place on the Nashua River; passage for river herring may be required in the future. The USFWS has already stocked alewife and American shad in Lake

Potanipo, Brookline, New Hampshire headwaters of the Nissitissit River since 2014.

As part of the large scale plan for fish restoration in the Merrimack River, the Nashua River Watershed is a current and future release location for river herring. Anadromous fish restoration is a cooperative effort among state agencies including the Massachusetts Division of Marine Resources, MassWildlife, and federal agencies including the Service, National Marine Fisheries Service and U.S. Forest Service. The Nashua River is considered a self-sustaining river in that it has existing fish passage facilities at dams which need to be modified or improved as part of the plan. This watershed will also be monitored and evaluated to ensure effective and efficient upstream and downstream passage of fish. Fish that would benefit from this effort include the river herring (Alosa pseudoharengus), American shad (Alosa sapidissima) and American eel (Anguilla rostrata).1

Nearly the entire Nashua River watershed has been included as the "Nashua River Greenway Forest Legacy Area" under the US Forest Service administered Forestry Legacy Program in partnership with Massachusetts Department of Conservation and Recreation's Bureau of Forestry (see <a href="https://www.mass.gov/eea/docs/dcr/stewardship/forestry/other-reforest/nashua-river-greenway-expansion-2001.pdf">www.mass.gov/eea/docs/dcr/stewardship/forestry/other-reforest/nashua-river-greenway-expansion-2001.pdf</a>).

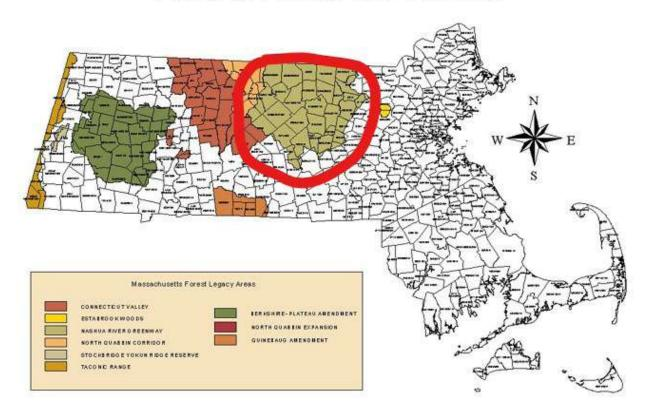
Note: This Forest Legacy Area met the eligibility criteria for a Forest Legacy Area as follows:

- 1. Forests are threatened by immediate and future conversions to non-forest, house lots.
- 2. Individual landowners have been approached about selling conservation easements and are interested in selling easements.
- 3. Scenic resources ... are recognized as distinctive.
- 4. Public has traditionally utilized the ... areas for recreation and there are opportunities to extend the existing greenway systems.
- 5. Numerous private wells, six public water supply wells, and designated Zone 2 drinking water protection areas lie within the sections, protection of the water supply sources.
- 6. Riparian habitat for fish, waterfowl and migratory songbirds, and associated forested wetland plants and animals.
- 7. Contain rare and endangered flora and fauna.
- **8.** Provide river access to all types of passive recreation including fishing.
- 9. Contain significant historic sites and potential sites of archaeologic importance.
- **10.** Have highly productive floodplain soils for forestry and agriculture.

There are two Forest Legacy protected tracts in our study area: Belmont Springs tract (bisected by Gulf Brook, a tributary to Nissitissit River; 255 acres in Pepperell) and Pumpkin Brook Link tract (tributary to Squannacook River; 174 acres in Shirley).

<sup>1</sup> USFWS Oxbow National Wildlife Refuge, Final Comprehensive Conservation Plan, Feb. 2005, pg. 33

### MASSACHUSETTS FOREST LEGACY AREAS



The Nashua, Squannacook, and Nissitissit Rivers are all included in the federally designated Freedom's Way National Heritage Area (FWNHA) as are all our participating towns. The FWNHA extends from metro-Boston, through the site of "the shot heard round the world" in Concord, to Mount Wachusett. One ongoing project is to build a trail following Henry David Thoreau's famous 1842 walk there through Bolton, Lancaster, and the Still River village within Harvard. FWNHA describes itself as:

...intimately tied to the character of the land as well as those who shaped and were shaped by it. Here landform and climate combined to create an environment propitious to settlement, with a network of natural features, including river systems and forests, sustaining successive generations of inhabitants. Like veins on a leaf, the

paths of those who settled the region are connected, providing both tangible and intangible reminders of the past. Their stories can be found on village commons, along scenic roadways lined with stone walls, in diaries and artifacts, in a cabin by a pond, along a battle road or hidden deep within a secret glen by the bank of a meandering river.<sup>2</sup>

In regards to previous federal grant-awarded projects in our study area, the Environmental Protection Agency (EPA) Targeted Watersheds Grants program funded the Nashua River 2004-2007 "Protecting Today's Water for Tomorrow: Combating Threats to Source Water in the Squannacook Nissitissit Sub-basin of the Nashua River Watershed" project. The NRWA and three partner organizations—Beaver Brook Association, New England Forestry Foundation, and the Trust for Public Land—were one

<sup>2</sup> http://freedomsway.org

of only fourteen awarded nationwide to combat threats to drinking water and protecting key water resources by conserving key land parcels. The project was highlighted in The Trust for Public Land's *Source Protection Handbook Using Land Conservation to Protect Drinking Water Supplies*, 2005. This project built upon an earlier federal EPA 2001 Source Water Stewardship Project focused on the Squannacook-Nissitissit Rivers: one of four such sites awarded nationally.

Finally, there are two US Geological Service (USGS) river gages in our area: one on the Nashua River in East Pepperell <a href="https://waterdata.usgs.gov/ma/nwis/uv/?site\_no=01096500&PARAmeter\_cd=00065,00060">https://waterdata.usgs.gov/nwis/ter\_cd=00065,00060</a> and one on the Squannacook River in West Groton <a href="https://waterdata.usgs.gov/nwis/uv?site\_no=01096000">https://waterdata.usgs.gov/nwis/uv?site\_no=01096000</a>. The former gage has been operating and providing water flow records since 1935; the latter gage has been there since 1949 and is considered by USGS to be a reference gage which is described as follows:

[l]ong periods of unmodified streamflow, ... natural forest and wetland landcover with no water withdrawals, return flows, dams, or development. Few stations in southern New England meet these criteria, however, given population the density and history of land use in the region. GIS data for water withdrawals, water returns, dams, and land-use characteristics were evaluated to indicate difference in potential flow alteration in records for selected stations in MA.<sup>3</sup>

<sup>3 &</sup>lt;u>Characteristics and classification of least altered streamflow in MA</u>. Armstrong, D.S., Parker, G.W. and Richards, T.A. USGS Scientific Investigations Report 2007, pg 11.

## **Appendix G:**

## **Existing Major Protected Conservation Areas** in the Towns in the Stewardship Plan



Nashua River and greenway corridor. Photo: Cindy Knox Photography.

River Segment	Protected Area	Acreage	Features
Nashua Mainstem in MA	Bolton Flats WMA	~1,335	"extends along the Nashua River in Harvard, Lancaster, and Bolton. The river here is slow and meandering, with adjacent High-Terrace Floodplain Forest and Low-Energy Riverbank. The combination of a slow river, floodplain forest, and dry sand makes for excellent turtle habitat. In fact, 3 state-listed rare turtle species Blanding's Turtles, Wood Turtles, and Spotted Turtles have all been documented from this stretch of river."
	Oxbow National Wildlife Refuge	~1,667	"particular value in carrying out the national migratory bird management program" along nearly 8 miles of the Nashua River, the Refuge's interspersion of wetland, forested upland and old field habitats is ideally suited for this purpose. There are a number of non-contiguous sections in Shirley, Ayer, Harvard and Lancaster on both sides of the river, some of which was acquired as part of the decommissioning of portions of Fort Devens. Rare species. Hunting and the fact that the Refuge has different rules (no dogs, etc)

Appendix G: Existing Major Protected Conservation Areas in the Towns in the Stewardship Plan

River Segment	Protected Area	Acreage	Features
	Portion of Mulpus Brook WMA	124-acres portion of 517-acre total	Mulpus Brook is an important coldwater tributary to the Nashua. However, note that the majority of Mulpus Brook WMA is outside the ¼ mile corridor of the Nashua River.
	J. Harry Rich State Forest	~679	"along the Nashua River is wooded with broad level trails for easy walking. It offers excellent views of the river and surrounding area as it winds along the banks" through a portion of which linear Nashua River Rail Trail passes. One of the few state-owned tree farms in the nation and one of the first such in MAand described as "the most intensively managed forest acreage in New England".  www.nashuariverwatershed.org/recreation/hiking-walking.html
	Groton Town Forest	~513	"provides protection for the watershed, educational activities, recreation, and wildlife habitatcreated by vote of the Town Meeting in 1922, was among the first dozen such town forests in the Commonwealth". As part of the Surrenden Farm protection effort, the town of Groton granted the MA Dept of Fish and Game a Conservation Restriction on the Groton Town Forest, thereby opening it up to hunting and permanently protecting it as open space.
	Sabine Woods and Groton Place (abutting properties)	~146 and ~54, respectively	"owned and managed by the New England Forestry Foundation (NEFF), is a former estate featuring open fields and river vistas, broad trail with ~1,800 feet of frontage on the east side of the Nashua Riverproclaimed "Wild Life Sanctuary for The Benefit and Pleasure of the People of Groton".
	Ayer Game Farm & MA DFW NE Headquarters	~116 91 + 15.7	Previously used to raise pheasants for stocking, this property is now used as offices for the DFW Office of Fishing & Boating Access. This property directly abuts the Groton Town Forest and Surrenden Farm.
			Another section abuts the DFW Northeast District Headquarters.
	Surrenden Farm/ General Field	~325	Sitting prominently in a 1,500-acre block of contiguous protected open space, 360-acre Surrenden Farm was Groton's highest conservation priority until it was purchased by the town and several conservation organizations in 2006. With 3/4 mile of Nashua River frontage, forest and scenic rolling hayfields, Surrenden Farm had been one of the largest remaining unprotected landscapes in town. The General Field is 143 acres of agricultural land that has survived since early colonial times. DFW has a CR on 10 acres of Groton Water Dept. land and a Conservation Restriction on 159 acres on Surrenden Farm West.
	Unkety Brook WMA	Portion = 185 acres of a total of 527 acres	In Dunstable and Pepperell, a 185-acre portion of the Unkety Brook WMA is located along the eastern bank Nashua River.  These parcels lie between the river and DCR's rail trail, providing important wildlife habitat south of the confluence of Unkety Brook with the Nashua.

River Segment	Protected Area	Acreage	Features
Nissitissit in MA	Nissitissit River WMA	~447 acres total 22 parcels acquired from 1974 to 2017	Very popular for catch and release, hunting, bird watching, and hiking on abandoned rail bed which runs along the river. The section of the river from the NH border to the Prescott bridge in Pepperell is one of only 9 designated catch and release areas in the state. In addition, in this section anglers must use a conventional fly rod and fly line. The former Turner dam was removed in 2015, benefitting fish passage and restoring coldwater habitat.
Nissitissit in NH		~309 acres total (with ~ 171 acres in Brookline and ~138 acres in Hollis)	The Brookline parcels are held by the Town of Brookline Conservation Commission, Beaver Brook Association and the Nissitissit River Land Trust. The Hollis parcels are held by Beaver Brook Association and the Nissitissit River Land Trust. These holdings are nearly contiguous along the entire river.
Squannacook in MA	Squannacook River WMA, WCR and WCE	~1,934 comprised of 1,641 in fee, 49 parcels from 1965 to 2017	This non-contiguous WMA extends from Shirley through Groton and Townsend to Ashby, consisting of almost 50 different fee-owned parcels. The Squannacook WCR is a 68-acre donated restriction on development of the South Fitchburg Hunting and Fishing Club that does not allow public access. The Squannacook WCE consists of 4 Conservation-Restricted parcels totaling 299 acres, which are open to the public, 2 in Shirley at the confluence with the Nashua and 2 in Townsend, 1 of which is located in the headwaters. (2,008 total)
	Townsend State Forest	~3,082	Non-contiguous parcels owned by the MA Dept. of Conservation and Recreation. Portions are located across the river from and adjacent to portions of the Squannacook River WMA, while other large blocks extend away from the river to the NH border and include many small tributaries to the river and hiking trails.
	Willard Brook State Forest	~2,930	Willard Brook State Forest established through state purchases in the 1930's sits on 2,930 acres in Ashby and Townsend, MA. Visitors can enjoy developed recreational features at Damon Pond, Trap Brook Falls, and the adjacent 1,000+ acre Pearl Hill State Park and campground managed by MA Department of Conservation and Recreation.
	Bertozzi Conservation Area	~56 (42 acres in Groton and 14 acres are across the river in Shirley)	Municipal land adjacent to state Squannacook River WMA; popular swimming hole.

### **Appendix H:**

### Lists of Endangered, Threatened, and Special Concern Species in the Watershed Wild and Scenic Communities by State



Blanding's turtle (Emydoidea blandingii). Photo: Arthur, Wikimedia Commons.

**Table 1: List of Riparian Associated Endangered, Threatened, and Special Concern Species** in Massachusetts Nashua River Watershed Communities

Massachusetts Town	Taxonomic Group	Scientific name	Common Name	Status	Most Recent Observation in Town
AYER	Amphibian	Ambystoma laterale	Blue-spotted salamander	SC	2007
AYER	Bird	Ixobrychus exilis	Least bittern	Е	1947
AYER	Fish	Notropis bifrenatus	Bridle shiner	SC	1928
AYER	Mussel	Strophitus undulatus	Creeper	SC	2006
AYER	Reptile	Emydoidea blandingii	Blanding's turtle	Т	2011

Massachusetts Town	Taxonomic Group	Scientific name	Common Name	Status	Most Recent Observation in Town
AYER	Reptile	Terrapene carolina	Eastern box turtle	SC	1979
AYER	Reptile	Glyptemys insculpta	Wood turtle	SC	2006
AYER	Vascular Plant	Lygodium palmatum	Climbing fern	SC	2011
AYER	Vascular Plant	Senna hebecarpa	Wild senna	E	2010
BOLTON	Amphibian	Ambystoma laterale	Blue-spotted salamander	SC	2006
BOLTON	Amphibian	Ambystoma opacum	Marbled salamander	Т	2014
BOLTON	Beetle	Cicindela duodecimguttata	Twelve-spotted tiger beetle	SC	2007
BOLTON	Bird	Botaurus Ientiginosus	American bittern	E	2015
BOLTON	Bird	Gallinula chloropus	Common moorhen	SC	2011
BOLTON	Bird	Rallus elegans	King rail	Т	1999
BOLTON	Reptile	Emydoidea blandingii	Blanding's turtle	Т	2013
BOLTON	Reptile	Emydoidea blandingii	Blanding's turtle	Т	2013
BOLTON	Reptile	Terrapene carolina	Eastern box turtle	SC	2013
BOLTON	Reptile	Glyptemys insculpta	Wood turtle	SC	1999
BOLTON	Vascular Plant	Corallorhiza odontorhiza	Autumn coralroot	SC	2010
BOLTON	Vascular Plant	Carex typhina	Cat-tail sedge	Т	1999
BOLTON	Vascular Plant	Carex typhina	Cat-tail sedge	Т	1999

Massachusetts Town	Taxonomic Group	Scientific name	Common Name	Status	Most Recent Observation in Town
DUNSTABLE	Amphibian	Ambystoma laterale	Blue-spotted salamander	SC	2016
DUNSTABLE	Dragonfly/Damselfly	Ophiogomphus aspersus	Brook snaketail	SC	2011
DUNSTABLE	Dragonfly/Damselfly	Gomphus abbreviatus	Spine-crowned clubtail	SC	2015
DUNSTABLE	Fish	Notropis bifrenatus	Bridle shiner	SC	1988
DUNSTABLE	Mammal	Synaptomys cooperi	Southern bog lemming	SC	1976
DUNSTABLE	Reptile	Emydoidea blandingii	Blanding's turtle	Т	2016
DUNSTABLE	Reptile	Terrapene carolina	Eastern box turtle	SC	2004
DUNSTABLE	Reptile	Glyptemys insculpta	Wood turtle	SC	2010
DUNSTABLE	Vascular Plant	Scheuchzeria palustris	Pod-grass	E	1928
GROTON	Amphibian	Ambystoma laterale	Blue-spotted salamander	SC	2016
GROTON	Bird	Botaurus Ientiginosus	American bittern	E	2001
GROTON	Bird	Gavia immer	Common loon	SC	1915
GROTON	Bird	Podilymbus podiceps	Pied-billed grebe	E	Historic
GROTON	Crustacean	Eubranchipus intricatus	Intricate fairy shrimp	SC	2014
Groton	Crustacean	Eubranchipus intricatus	Intricate fairy shrimp	SC	2014
GROTON	Dragonfly/Damselfly	Ophiogomphus aspersus	Brook snaketail	SC	2003
GROTON	Dragonfly/Damselfly	Somatochlora forcipata	Forcipate emerald	E	2001

Massachusetts Town	Taxonomic Group	Scientific name	Common Name	Status	Most Recent Observation in Town
GROTON	Dragonfly/Damselfly	Gomphus abbreviatus	Spine-crowned clubtail	SC	2015
GROTON	Dragonfly/Damselfly	Neurocordulia obsoleta	Umber shadowdragon	SC	2004
GROTON	Fish	Notropis bifrenatus	Bridle shiner	SC	1986
GROTON	Mammal	Sorex palustris	Water shrew	SC	2007
GROTON	Reptile	Emydoidea blandingii	Blanding's turtle	Т	2016
GROTON	Reptile	Terrapene carolina	Eastern box turtle	SC	2004
GROTON	Reptile	Glyptemys insculpta	Wood turtle	SC	2005
GROTON	Vascular Plant	Lygodium palmatum	Climbing fern	SC	2010
GROTON	Vascular Plant	Amelanchier sanguinea	Roundleaf shadbush	SC	1905
GROTON	Vascular Plant	Sparganium natans	Small bur-reed	E	2006
HARVARD	Amphibian	Ambystoma laterale	Blue-spotted salamander	SC	2016
HARVARD	Amphibian	Ambystoma opacum	Marbled salamander	Т	2002
HARVARD	Bird	Rallus elegans	King rail	Т	2005
HARVARD	Bird	Ixobrychus exilis	Least bittern	E	2005
HARVARD	Bird	Podilymbus podiceps	Pied-billed grebe	E	1984
HARVARD	Fish	Notropis bifrenatus	Bridle shiner	SC	1928
HARVARD	Reptile	Emydoidea blandingii	Blanding's turtle	Т	2016
HARVARD	Reptile	Terrapene carolina	Eastern box turtle	SC	2008
HARVARD	Reptile	Glyptemys insculpta	Wood turtle	SC	1995

Massachusetts Town	Taxonomic Group	Scientific name	Common Name	Status	Most Recent Observation in Town
HARVARD	Vascular Plant	Carex typhina	Cat-tail sedge	Т	1999
HARVARD	Vascular Plant	Lygodium palmatum	Climbing fern	SC	2015
HARVARD	Vascular Plant	Alnus viridis ssp. crispa	Mountain alder	SC	1932
HARVARD	Vascular Plant	Eleocharis ovata	Ovate Spike-sedge	Е	1991
HARVARD	Vascular Plant	Platanthera flava var. herbiola	Pale green orchis	Т	2009
HARVARD	Vascular Plant	Amelanchier sanguinea	Roundleaf shadbush	SC	1947
HARVARD	Vascular Plant	Sparganium natans	Small Bur-reed	Е	1994
LANCASTER	Amphibian	Ambystoma laterale	Blue-spotted salamander	SC	2011
LANCASTER	Beetle	Cicindela duodecimguttata	Twelve-spotted tiger beetle	SC	2007
LANCASTER	Bird	Bartramia Iongicauda	Upland sandpiper	E	1994
LANCASTER	Mammal	Sorex palustris	Water shrew	SC	1986
LANCASTER	Reptile	Emydoidea blandingii	Blanding's turtle	Т	2003
LANCASTER	Reptile	Terrapene carolina	Eastern box turtle	SC	2009
LANCASTER	Reptile	Glyptemys insculpta	Wood turtle	SC	2009
LANCASTER	Vascular Plant	Carex typhina	Cat-tail sedge	Т	1999
LANCASTER	Vascular Plant	Arceuthobium pusillum	Dwarf mistletoe	SC	1924
LANCASTER	Vascular Plant	Eragrostis frankii	Frank's lovegrass	SC	1939

Massachusetts Town	Taxonomic Group	Scientific name	Common Name	Status	Most Recent Observation in Town
LANCASTER	Vascular Plant	Eleocharis ovata	Ovate spike-sedge	E	1991
LANCASTER	Vascular Plant	Platanthera flava var. herbiola	Pale green orchis	Т	1944
LANCASTER	Vascular Plant	Panicum philadelphicum ssp. philadelphicum	Philadelphia panic-grass	SC	1995
PEPPERELL	Amphibian	Ambystoma opacum	Marbled salamander	Т	1999
PEPPERELL	Dragonfly/Damselfly	Ophiogomphus aspersus	Brook snaketail	SC	2003
PEPPERELL	Dragonfly/Damselfly	Somatochlora kennedyi	Kennedy's emerald	E	2007
PEPPERELL	Dragonfly/Damselfly	Gomphus abbreviatus	Spine-crowned clubtail	SC	2016
PEPPERELL	Dragonfly/Damselfly	Neurocordulia obsoleta	Umber shadowdragon	SC	2003
PEPPERELL	Fish	Notropis bifrenatus	Bridle shiner	SC	1998
PEPPERELL	Mussel	Alasmidonta varicosa	Brook floater (swollen wedgemussel)	E	2011
PEPPERELL	Mussel	Strophitus undulatus	Creeper	SC	2010
PEPPERELL	Reptile	Emydoidea blandingii	Blanding's turtle	Т	2016
PEPPERELL	Reptile	Terrapene carolina	Eastern box turtle	SC	2003
PEPPERELL	Reptile	Glyptemys insculpta	Wood turtle	SC	2016
SHIRLEY	Amphibian	Ambystoma laterale	Blue-spotted salamander	SC	2006
SHIRLEY	Dragonfly/Damselfly	Ophiogomphus aspersus	Brook snaketail	SC	2006
SHIRLEY	Dragonfly/Damselfly	Somatochlora kennedyi	Kennedy's emerald	E	1939

Massachusetts Town	Taxonomic Group	Scientific name	Common Name	Status	Most Recent Observation in Town
SHIRLEY	Dragonfly/Damselfly	Neurocordulia obsoleta	Umber shadowdragon	SC	2004
SHIRLEY	Fish	Notropis bifrenatus	Bridle shiner	SC	1954
SHIRLEY	Mussel	Strophitus undulatus	Creeper	SC	2006
SHIRLEY	Reptile	Emydoidea blandingii	Blanding's turtle	Т	2017
SHIRLEY	Reptile	Glyptemys insculpta	Wood turtle	SC	2016
SHIRLEY	Vascular Plant	Lygodium palmatum	Climbing fern	SC	Historic
TOWNSEND	Bird	Botaurus Ientiginosus	American bittern	E	2014
TOWNSEND	Dragonfly/Damselfly	Ophiogomphus aspersus	Brook snaketail	SC	2005
TOWNSEND	Fish	Notropis bifrenatus	Bridle shiner	SC	1996
TOWNSEND	Mussel	Strophitus undulatus	Creeper	SC	1996
TOWNSEND	Reptile	Emydoidea blandingii	Blanding's turtle	Т	2016
TOWNSEND	Reptile	Terrapene carolina	Eastern box turtle	SC	2009
TOWNSEND	Reptile	Glyptemys insculpta	Wood turtle	SC	2016

Abbreviations: E=Endangered, T=Threatened, SC=Special Concern

The MESA List is the official list of Endangered, Threatened, and Special Concern species as defined in Section 10.60 of Chapter 321 of the Code of Massachusetts Regulations. The MESA List is prepared under the authority of the Massachusetts Endangered Species Act (MESA). Under this act (MGL c. 131A and its implementing regulations (321 CMR 10.00)), MESA-listed species are protected from "take."2

<sup>1</sup> See https://www.mass.gov/service-details/list-of-endangered-threatened-and-special-concern-species

<sup>2 &</sup>quot;Take is defined as the following: In reference to animals, means to harass, harm, pursue, hunt, shoot, hound, kill, trap, capture,

Table 2: List of Riparian Associated Endangered, Threatened, and Special Concern Species in New Hampshire Nashua River Watershed Wild and Scenic Communities<sup>3</sup>

New Hampshire Town	Taxonomic Group	Scientific Name	Common Name	Status
BROOKLINE	Amphibians	(Ambystoma opacum)	** Marbled salamander	E
BROOKLINE	Fish	Enneacanthus obesus)	** Banded sunfish	SC
BROOKLINE	Fish	(Etheostoma fusiforme)	** Swamp darter	SC
BROOKLINE	Fish	(Anguilla rostrata)	**American eel	SC
BROOKLINE	Reptiles	Emydoidea blandingii	** Blanding's turtle	E
BROOKLINE	Reptiles	Clemmys guttata)	** Spotted turtle	Т
HOLLIS	Amphibians	(Ambystoma opacum)	** Marbled salamander	E
HOLLIS	Birds	(Pandion haliaetus)	** Osprey	SC
HOLLIS	Dragonfly/ Damselfly	(Rhionaeschna mutata)	** Spatterdock darner	
HOLLIS	Dragonfly/ Damselfly	(Argia apicalis)	** Blue-fronted dancer	
HOLLIS	Dragonfly/ Damselfly	Calopteryx dimidiata)	** Sparkling jewelwing	
HOLLIS	Fish	Enneacanthus obesus)	** Banded sunfish	SC
HOLLIS	Fish	(Esox americanus americanus)	** Redfin pickerel	SC
HOLLIS	Fish	Rhionaeschna mutata)	** Spatterdock darner	
HOLLIS	Fish	(Etheostoma fusiforme)	**Swamp darter	SC
HOLLIS	Mussel	(Alasmidonta varicosa)	** Brook floater	E
HOLLIS	Natural Communities	Palustrine	** Black gum - red maple basin swamp	
HOLLIS	Natural Communities	Palustrine	** Kettle hole bog system	
HOLLIS	Natural Communities	Palustrine	Sand plain basin marsh system	Historical
HOLLIS	Reptiles	Emydoidea blandingii	** Blanding's turtle	E
HOLLIS	Reptiles	(Glyptemys insculpta)	* Wood turtle	SC

#### Abbreviations: E=Endangered, T=Threatened, SC=Special Concern

collect, process, disrupt the nesting, breeding, feeding or migratory activity or attempt to engage in any such conduct, or to assist such conduct,....and in reference to plants, means to collect, pick, kill, transplant, cut or process or attempt to engage or to assist in any such conduct. Disruption of nesting, breeding, feeding or migratory activity may result from, but is not limited to, the modification, degradation or destruction of Habitat." www.mass.gov/service-details/ma-endangered-species-act-mesa-overview

3 New Hampshire Natural Heritage Bureau DRED - Division of Forests and Lands, "Rare Plants, Rare Animals, and Exemplary Natural Communities in New Hampshire Towns" (July 2013)www.nhdfl.org/library/pdf/Natural%20Heritage/Townlist.pdf

<sup>\*</sup> High - A marginal example of a state rarity

<sup>\*\*</sup> Very High - A marginal example of a global rarity or a good example of a state rarity

<sup>\*\*\*</sup> Extremely High - A good example of a global rarity or an excellent example of a state rarity

# **Appendix I:**

# **List of Canoe Launches by Town**



Canoes on Squannacook River. Image: Nancy Ohringer.

Directions to and descriptions of these launch sites can be found in the NRWA Canoe and Kayak Guide. [See: www.NashuaRiverWatershed.org/ Recreation/Paddling]. View launch locations and directions on Google map: www.google.com/maps/d/ viewer?mid=14jIr9h4POKSFESqlGeqwnswU8M0&l *l*=42.583252250551965%2C-71.71002070263063 dz=10

# **Massachusetts**

### **Devens**

### On the Nashua River:

• Hospital Road/Oxbow National Wildlife Refuge Launch

### Groton

### On the Nashua River:

- Nashoba Paddler Private Launch
- Petapawag Boat Launch

### On the Squannacook River:

• West Groton Water Dept. Launch

#### Harvard

### On the Nashua River:

• Still River Depot Road - Oxbow National Wildlife Refuge Launch

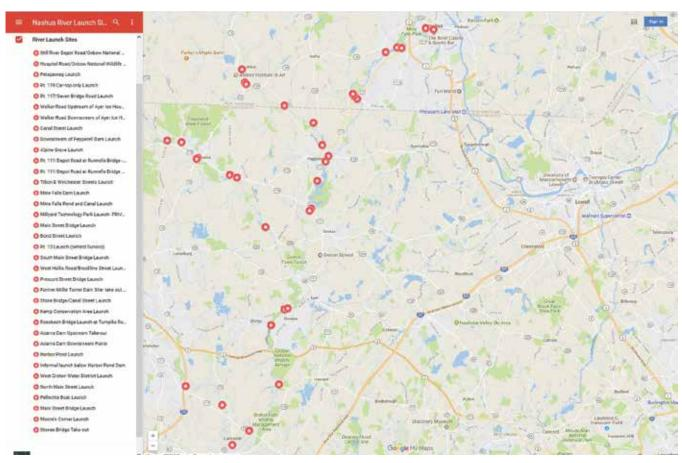
### Lancaster

### On the Nashua River:

• Rt. 117/Seven Bridge Road Launch

### On the North Nashua River:

- North Main Street Launch
- Pellechia Canoe Launch
- Main Street Bridge/Rt. 70 Launch



Canoe Launch Sites throughout the Nashua River Watershed. Source: NRWA 2018 http://nashuariverwatershed.org/recreation.

### **Pepperell**

### On the Nashua River:

- Rt. 119 Car-top Only Launch
- Kemp Conservation Area Launch (future status unclear as of 2016)
- Canal Street Launch
- Downstream of Pepperell Dam Launch

### On the Nissitissit River:

• Prescott Street Bridge Launch

### **Shirley**

### On the Nashua River:

- Walker Road Upstream of Ayer Ice House Dam Launch
- Walker Road Downstream of Ayer Ice House Dam Launch

### **Townsend**

### On the Squannacook River:

- Stone Bridge/Canal Street Launch
- Off Elm Street Launch

- Harbor Pond Church (above Harbor Pond Dam) Launch
- Rt. 119/Main Street (below Harbor Pond Dam) Launch

# **New Hampshire**

### **Brookline**

### On the Nissitissit River:

- Bond Street Launch
- Rt. 13/Fire Road Launch
- South Main Street Bridge Launch

### **Hollis**

### On the Nashua River:

• Rt. 111/Depot Road at Runnells Bridge

### On the Nissitissit River:

• West Hollis Road Launch

# **Appendix J:**

# **Archaeological Sites in the Former Fort Devens Area**



Catecunemaug Brook. Photo: MA RIFLS Program.

As of 2013, there were 20 recorded pre-contact Native American archaeological sites within the former Fort Devens section of the Nashua River drainage. All of these sites were identified as a result of local collector activities going back to the early 1940s and Cultural Resource Management (CRM) investigations conducted within the former Fort Devens lands in the past two decades. These sites include five areas along the Catacunemaug Brook near its confluence with the Nashua River, which represent probable short-term, task-specific occupations, and two sites along Nonacoicus Brook near its confluence with the Nashua River, which may be larger year-round base camps.

Based on the data collected through avocational activities, academic archaeological studies, and CRM surveys, generalizations about site types and distribution within the Nashua River drainage can be made. Archaeological and documentary evidence of pre-contact settlement patterns and land use in the Nashua River valley spans the earliest human

occupations during the PaleoIndian Period (ca. 10,000 years before present [B.P.]) through the Late Woodland (ca. 1000 B.P.) and contact (ca. 400 B.P.) periods. Native American populations appear to have exploited the diverse natural resources of the Nashua River valley. Settlement/land use patterns associated with temporal periods or specific cultural groups consisted of sites of varying internal complexity and size. These include large base camps, as well as less complex sites of various sizes used temporarily during hunting or other foraging and resource collection activities and lithic manufacture.

Also, as of 2013, there were 89 recorded post-contact Euro-American archaeological sites within the former Fort Devens section of the Nashua River in the towns of Ayer, Harvard, Shirley, and Lancaster. Most of these sites appear on eighteenth and nineteenth century town maps and consist of residential home-farmsteads related to former villages and neighborhoods. For example, the lands on the east side of the Nashua River on the former Fort Devens


Main Post were formed from lands situated in the northwestern portion of the town of Harvard, historically known as the Shabikin District. This historic neighborhood was on the periphery of the principal civic-institutional and manufacturing village centers in the town and attempted to secede to the town of Shirley in the mid-1700s. It contained scattered home-farmsteads during the eighteenth and nineteenth-centuries, most of which were still standing at the time of military acquisition for the formation of Camp Devens in 1917.

In addition to recorded residential and small-scale industrial (mill) sites, expected types of

undocumented early Euro-American sites in this same general area could include scattered farmsteads, garrison houses, fur trading posts (locally known as truck houses), and saw/gristmill features. The archaeological remains of such sites would typically consist of cellar holes and dry-laid fieldstone foundations related to wood-frame structures, privies, wells, animal pens, dams, wheel pits, tail and head races, and associated artifact assemblages (domestic, architectural, and/or trade-good items).

Suzanne G. Cherau, MA, RPA
Senior Archaeologist/Principal Investigator

# **Appendix K: Historic Flood Crests**



The flood of 2010 on the Nashua River below Pepperell Dam. Photo: Pam Gilfillan.

# Nashua River Historic Crests (flood stage = 8)

(1) 19.10 ft on 03/20/1936	(13) 10.75 ft on 04/06/1960
(2) 16.19 ft on 04/07/1987	(14) 10.56 ft on 03/08/1979
(3) 15.75 ft on 03/17/2010	(15) 10.38 ft on 02/28/2010
(4) 14.08 ft on 09/23/1938	(16) 10.26 ft on 04/18/1996
(5) 13.78 ft on 04/01/2010	(17) 10.16 ft on 10/22/1996
(6) 13.10 ft on 04/18/2007	(18) 10.10 ft on 04/01/1993
(7) 11.86 ft on 06/26/1944	(19) 9.95 ft on 04/03/1962
(8) 11.77 ft on 03/20/1968	(20) 9.88 ft on 03/21/1983
(9) 11.73 ft on 06/02/1984	(21) 9.85 ft on 09/13/1954
(10) 11.40 ft on 06/08/1982	(22) 9.76 ft on 03/12/1998
(11) 11.02 ft on 10/17/1956	(23) 9.64 ft on 03/09/2011
(12) 10.81 ft on 04/03/2004	(24) 9.51 ft on 03/24/2001

### Appendix K: Historic Flood Crests

- (25) 9.38 ft on 05/16/2006
- (26) 9.21 ft on 04/02/2014
- (27) 9.06 ft on 04/05/2005
- (28) 9.00 ft on 10/17/2005
- (29) 8.95 ft on 04/24/2000
- (30) 8.90 ft on 03/17/1953
- (31) 8.79 ft on 03/10/1942
- (32) 8.63 ft on 04/04/1959
- (33) 8.52 ft on 03/31/2005
- (34) 8.43 ft on 03/10/2008
- (35) 8.23 ft on 06/16/1998
- (36) 8.23 ft on 04/04/1970
- (37) 8.20 ft on 12/14/2008
- (38) 8.18 ft on 03/25/2010
- (39) 8.17 ft on 03/17/1986
- (40) 8.15 ft on 03/23/1948

### **Squannacook River Historic Crests**

(flood stage = 7)

- (1) 8.50 ft on 04/17/2007
- (2) 8.16 ft on 04/06/1987
- (3) 8.07 ft on 04/02/2004
- (4) 8.04 ft on 10/16/1955
- (5) 8.03 ft on 03/15/2010
- (6) 7.62 ft on 10/21/1996
- (7) 7.56 ft on 03/31/2010
- (8) 7.46 ft on 04/17/1996
- (9) 7.41 ft on 03/20/1983
- (10) 7.32 ft on 01/10/1956
- (11) 7.31 ft on 02/26/2010
- (12) 7.30 ft on 04/01/1987
- (13) 7.22 ft on 03/14/1977
- (14) 7.21 ft on 04/06/1984
- (15) 7.21 ft on 03/08/2011
- (16) 7.07 ft on 05/15/2006
- (17) 7.00 ft on 09/12/1954

# **Appendix L:**

# **Highlights of Outreach Events, Forums, and Activities** January 12, 2015 through February 15, 2018



Paddle for municipal officials on Nashua River arranged as an outreach event by the Study Committee in October 2017. Photo: Al Futterman.

### **Establishing a Transparent Process**

January 12, 2015 Congresswoman Tsongas's announcement and celebration of the passage and signing into law of the Nashua River Wild and Scenic River Study Act, held at the NRWA River Resource Center, Groton, MA and covered by the press. \*

The appointment of Representatives and Alternates to the Study Committee was discussed with and made by each participating town's Board of Selectmen.

The first formal meeting of the Study Committee was held October 8, 2015. The Study Committee meetings, held on the first Thursday of each month, are open to the public. Notes from all Study Committee meetings are posted on the Committee's website: www. WildandScenicNashuaRiver.org. Twenty-five meetings of the Study Committee have been held through February 15, 2018.

Links from each Town's web-site to the Committee's web-site were established.

Link from the Nashua River Watershed Association's web-site to the Committee's web-site was established.

All Study Committee and related events were listed on the web-site.

# The Study Committee's Activities were **Highlighted at Special Events**

May 27, 2016 Bill Ashe Visitor Facility Dedication, Oxbow National Wildlife Refuge, Devens: Outreach Sub-Committee displayed materials, and Study

(\* Free and Open to the Public)

Committee Chair included Wild and Scenic in her remarks\*

September 17, 2016 Congresswoman Tsongas's 10th Annual River Day at Oxbow National Wildlife Refuge, Devens; focus was on Wild and Scenic, Elizabeth Ainsley Campbell outlined the Study Process, and a videotape of that was produced for posting on the Committee's web-site\* The Study was also highlighted at Congresswoman Tsongas's 2017 River Day event.

November 2, 2017, Nashua River Watershed Association's Annual Meeting, held at Devens, included a featured speech by the Study Committee Chair on the status of the Study Committee's work.

# Displays Were Made for Many Events and Situations, for example:

September 2016 and September 2017 Grotonfest, Groton, MA: Outreach Sub-Committee displayed materials\*

June 2016 and June 2017 Groton Greenway Festival along the Nashua River in Groton: Outreach Sub-Committee displayed materials\*

March 5, 2017 NRWA's special "For the Common Good" event held at the Bull Run Restaurant in Shirley

May 31, 2017 Harvard Environmental Fair (and a similar Fair earlier in the year in Acton)

Updates on the Study's findings were periodically displayed in the Lobby of the NRWA's River Resource Center in Groton

Lobby of the Bull Run Inn and Restaurant in Shirley requesting public input on the Stewardship Plan

# Wild & Scenic Information was included in many presentations, sometimes as a major focus and other times as just a shorter mention. Such presentations include:

Series by NRWA Staff/Study Committee members: Protecting Your Waterways: Water Quality Issues and How You Can Help

August 1, 2017 at Groton Public Library: Protecting Groton's Waterways \*

August 3, 2017 at Ashby Free Public Library, "Protecting Ashby's Waterways (which include headwater tributaries to the Squannacook River) \*

August 15, 2017 at Pepperell's Lawrence Library: Protecting Pepperell's Waterways\*

August 17, 2017 at Dunstable Free Public Library: Protecting Dunstable's Waterways \*

May 4, 2017 at Townsend Public Library: Protecting Townsend's Waterways \*

October 18, 2017 at Ayer Public Library: "Protecting Ayer's Waterways"\*

November 28, 2017 at Shirley Hazen Memorial Public Library: "Protecting Shirley's Waterways"\*

Spring 2017, Presentation by NRWA Staff to the Squann-a-tissit Chapter of Trout Unlimited

July 13, 2017, Presentation by Study Committee member/NRWA Staff at Public Meeting of Townsend's Conservation Commission about Large Woody Material Management on the Squannacook River

January 25, 2018 Presentation by NRWA Staff to the Pepperell Rotary, Pepperell

### On-River Events were held

July 19, 2017 Study Committee group paddle on the Nashua River with invited guests

October 16, 2017 Study Committee group paddle on the Nashua River with municipal officials

### Walks were Held

November 12, 2017 Fall walk along the Squannacook River; co-sponsored by the Study Committee and the non-profit organization Squannacook Greenways\*

January 27, 2018 Keyes Trail hike along Nissitissit River in Hollis and Brookline with Beaver Brook Association trip leader, co-sponsored with Hollis Conservation Commission\*

# **Major Public Update and Listening Sessions Held by the Study Committee to Gather** Input for the Stewardship Plan:

April 27, 2017 Public Update and Listening Session\*

October 24, 2017 Recreation and Scenic Resource Values Public Input Meeting, at NRWA\*. Event was videotaped for local cable stations, and also put on Study Committee web-site.

November 29, 2017 Historical and Cultural Resource Values Public Input Meeting at Nashua River Watershed Association\* Event was videotaped for local cable stations, and also put on Study Committee web-site.

November 28, 2017 Biodiversity Resource Values Public Input Meeting at Nashua River Watershed Association\* Event was videotaped for local cable stations, and also put on Study Committee web-site.

# **Presentations to Boards of Selectmen by** the Study Committee, Including Requests for Input on Stewardship Plan

Ayer: November 1, 2016

Bolton: June 29, 2017

Brookline: August 28, 2017

Dunstable: November 2, 2016

Groton: July 24, 2017

Harvard: December 6, 2016

Hollis: September 11, 2017

Lancaster: December 5, 2016

Pepperell: November 14, 2016

Shirley: November 21, 2016

Townsend: May 23, 2017

# **Presentations to Conservation Commission** and Planning Boards by the Study Committee, Including Requests for Input on the Stewardship Plan

July 25, 2017: Brookline Conservation Commission

September 11, 2017: Hollis Conservation Commission

December 5, 2017: Bolton Conservation Commission

December 6, 2017: Townsend Conservation Commission

December 7, 2017: Harvard Conservation Commission and Harvard Conservation Trust

December 11, 2017: Dunstable Conservation Commission

December 12, 2017: Pepperell Conservation Commission

December 18, 2017: Devens, Devens Enterprise Commission (DEC)

January 22, 2018: Harvard Planning Board

January 24, 2018: Shirley Planning Board

February 5, 2018: Dunstable Planning Board

February 20, 2018: Hollis Planning Board

Outreach to all Heads of Departments of Public Works (aka Highway Department) and Water Departments was done via phone and/or email.

# Other Presentations and Requests for Input on the Stewardship Plan Addressed by the Study Committee

February 6, 2018: Brookline Lion's Club presentation

February 14, 2018: Hollis-Brookline Rotary Club presentation

February 15, 2018: Meeting with Brookline Fire Department Chief

Organizations and Agencies, in addition to the Town Boards above, and in addition to the Experts Consulted, who were specifically alerted to the opportunity to give input on the draft Stewardship Plan and invited to comment:

Appalachian Mountain Club; Mass Bass Fishing Club members; Beaver Brook Association; Bolton Conservation Trust; Ducks Unlimited; Dunstable Rural Land Trust; Forbush Bird Club; Freedoms Way Heritage Association; Friends of the Oxbow NWR; Groton Conservation Trust; Groton School; Groton Trails Committee; Groton Turtle Conservation; Harvard Conservation Trust; Johnny Appleseed Trail Association; Lancaster Land Trust; Lancaster Trails Committee; Massachusetts Audubon; MA Department of Transportation; MA Rivers Alliance; MA Watershed Coalition; Metropolitan Area Planning Commission; Montachusett Regional Trails Coalition; Montachusett Regional Planning Commission; Nashoba Conservation Trust; Nashoba Paddler, LLC; Nashua Rail Trail friends group; Nashua Regional Planning Commission; New England Forestry Foundation; New England Mountain Bike Association - Wachusett Chapter; NH Department of Transportation; Nissitissit River Land Trust; North Central MA Chamber of Commerce; North County Land Trust; North Middlesex Regional Council of Government; Other sports groups (including 30+ Bass Fishing groups); Pepperell Horse Owners Association; Piscataquog Land Conservancy; Squannacook Greenways Rail Trail; The Nature Conservancy; The Trustees of Reservations; Townsend Conservation Land Trust; Trailwrights;. Trout Unlimited; Trust for Public Land

### **Related Press Work**

### Websites

The Nashua River Wild and Scenic River Study Committee created and maintained its own website, www.WildandScenicNashuaRivers.org

Programs and announcements were routinely posted on NRWA website, www.NashuaRiverWatershed.org

### **PSAs**

PSAs sent to eleven town public access cable channels requesting public input for the River Stewardship Plan

### **Earned Press**

"Move to Highlight the Squannacook River"— *Low-ell Sun* December 3, 2017

"Nashua, Squannacook, & Nissitissit Rivers Should Receive 'Wild & Scenic' Protection"—*Groton Herald* May 19, 2017

**NRWA e-news (4,000)**—enews used as basis for upcoming events flyers used in thank you letters and handed out at public programs

### **Lead story**

January 2018—call for images for Stewardship Plan and Study Committee's video

December 2017—call for input on Stewardship Plan

September 2017— "River Day" with update on Wild and Scenic project

April 2017-- public update and input meeting; one water quality program including info on Wild and Scenic

June 2015—mention of passage of Study Act as part of a recent highlights story

March 2015—mention of passage of Study Act in opening line of story about Squannacook River Rail Trail

February 2015—passage of Nashua River Wild and Scenic River Study Act

### Other story

February 2018—image banner, and thank you for image sharing

November 2017—Squannacook River Rail Trail walk; two Public Input meetings for Stewardship Plan- one on biodiversity and one on history/culture

October 2017—three water quality programs in three communities including info on Wild and Scenic; Recreationalists Public Input Meeting

August 2017—2 water quality programs in 2 communities including info on Wild and Scenic

July 2017—one water quality program including info on Wild and Scenic

May 2017—public update and input meeting; one water quality program including info on Wild and Scenic

### NRWA hardcopy newsletter (3,000+)

Fall 2017—cover story on Outstandingly Remarkable Resource Values and process update—graphic created for Wild and Scenic process

Fall 2015—short paragraph on the Wild and Scenic project in updates list

### NRWA Annual Report (3,000+)

2017 Annual Report—cover story

2016 Annual Report

2015 Annual Report

### **NRWA E-invites**

2018 Feb-einvite to Hollis and Brookline contacts regarding informational guided hikes

2018 Jan-einvite to Hollis and Brookline contacts about first informational guided hike

2017 Nov—einvite to NRWA enews list regarding Wild and Scenic Public input sessions

2017 Nov—einvite to Shirley contacts regarding program on water quality in Shirley and Wild and Scenic project

2017 Oct—einvites to Ayer and Ashby contacts regarding program on water quality in Ayer and Ashby Wild and Scenic project

2017 Sept—einvites for River Day where update on Wild and Scenic project was highlighted

2017 Sept—envite to Dunstable contacts regarding program on water quality in Dunstable and Wild and Scenic project

2017 August—einvite to Pepperell contacts regarding program on water quality in Pepperell and Wild and Scenic project

2017 May—einvite to Townsend contacts regarding program on water quality in Townsend and Wild and Scenic project

2017 April—einvite to NRWA enews list regarding Wild and Scenic update and informational meeting

2015 January—einvite to NRWA enews list regarding Congresswoman Tsongas's press event to announce passage of the Nashua River Wild and Scenic River Study Act

#### **Press Releases**

2018 Feb—press release about Wild and Scenic project and public meetings in Brookline and Hollis submitted to Hollis-Brookline Journal

2018 Jan—press release about the Stewardship Plan, public input sought, sent to nine media outlets

2017 Nov—press release on two Stewardship Plan public input sessions on topics of biodiversity and history & culture sent to 20+ media outlets

2017 Nov-press release regarding program on water quality in Shirley and Wild and Scenic project sent to Nashoba Valley Voice

2017 Oct—press release on Stewardship Plan public input session for recreationalists sent to 20+ media outlets

2017 Oct-- press release regarding program on water quality in Ashby and Wild and Scenic project sent to Sentinel and Enterprise

2017 Sept—press release regarding program on water quality in Ayer and Wild and Scenic project sent to *Nashoba Valley Voice* 

2017 August—press release regarding program on water quality in Dunstable and Wild and Scenic project sent to *Groton Herald* 

2017 July—press releases regarding program on water quality in Pepperell and Groton and Wild and Scenic project sent to *Nashoba Valley Voice* and *Groton Herald* 

2017 April—press release regarding program on water quality in Townsend and Wild and Scenic project sent to *Nashoba Valley Voice* 

2015 Jan—press release about Congresswoman Tsongas's press event to announce passage of the Nashua River Wild and Scenic River Study Act sent to 20+ media outlets

### Miscellaneous

Multiple posts were made on the topics listed above on NRWA's Facebook page

All programs were posted to town listserves Talk about Groton and NextDoor Harvard

Hollis and Brookline events were posted to community Facebook page

NRWA had displays on the Wild and Scenic project in its lobby for the public to view during education programs or other visits to the NRWA's River Resource Center

### Sample

E-Blast to 4,000 NRWA subscribers:

Stewardship Plan Being Drafted for the Nashua, Squannacook, and Nissitissit Rivers

### Your Input Requested!

Do you care about the biodiversity, history & culture, or recreational & scenic opportunities that are tied to the Nashua, Squannacook, and Nissitissit Rivers? Maybe you love to paddle, fish, or hike along these rivers. Maybe you love the variety of wildlife that makes its home in the river and along the banks. Or maybe you love the history of this area, the stories of the early inhabitants, the rise of the mills, and the story of the Nashua River's clean-up. The Nashua River Wild and Scenic River Study Committee is looking for your input on its draft Stewardship Plan for sections of these three rivers.

As part of the Nashua River Wild and Scenic River Study, this locally-driven Stewardship Plan is being drafted for two purposes. One is to provide necessary background information to the National Park Service as part of the process for Partnership Wild and Scenic Rivers designation. The other is to provide guidance to volunteers focused on river stewardship actions going forward.

The importance of the Nashua, Squannacook, and Nissitissit Rivers goes well beyond the confines of the rivers' corridors, and a number of resources contribute to give these river sections regional and national significance. These include:

- Public, permanently protected lands in the "greenway" corridor, including private and municipal conservation areas and forests, four state forests, three state wildlife management areas, and other "wild-like" parcels.
- Outstanding fisheries, which are the best for trout in eastern Massachusetts and are being improved through local restoration projects.
- High quality biodiversity, recreation & scenic, and historic & cultural experiences in close proximity to Boston MA, Worcester

MA, and Nashua NH, thus providing local economic stimulus from visitors from these nearby urban areas.

• Varied canoeing and boating opportunities.

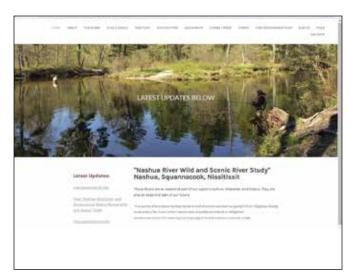
A Stewardship Plan for these three rivers is needed, particularly for the Nashua River which is so intensively used, because the residents of this region are concerned about maintaining and enhancing the unique resources. According to this draft Plan, people are seemingly most concerned about sustaining the relatively high water quality, gains that have been decades long in the making, but that are still and increasingly threatened today; and, most people participating in this locally-determined study expressed support for a concerted effort to conserve the key resources of the rivers' for future generations.

What's important to you? How can we work together across community lines to conserve and enhance these outstanding resources? Representatives from 11 communities in MA and NH are working together on this Plan, and they welcome your input to help make the Plan as robust as possible. You can read the draft Stewardship Plan online. Please share your comments by email with Al Futterman, NRWA Land Programs Director, at AlF@NashuaRiverWatershed.org.


(Disclaimer: Outreach events that occurred after February 15, 2018 are not included here, but will be listed in the National Park Service's Study Report to Congress and will be listed on our website: www.wildandscenicnashuarivers.org)



"Nashua Study Takes the River a Step Closer to Wild & Scenic", The Groton Line news article on passage of the Nashua River Wild and Scenic River Study Act, January 13, 2015.



Frontpage of www. WildandScenicNashuaRivers.org, the website of the Nashua River Wild and Scenic River Study Committee.



For more information about NPS Wild & Scenic Rivers see: www.nps.gov/pwsr/index.htm




Front and back of Nashua River Wild and Scenic River Study flyer used at early public outreach events.



Audience at the US Fish and Wildlife Service's Bill Ashe Visitor Facility dedication ceremony in May, 2016. The facility is on the banks of the Nashua River. The Study Committee had a display on the Study at this event, and many others. Photo left to right in front row: US Representative Niki Tsongas, then USFWS Director Dan Ashe, Betty Ashe, and honoree Bill Ashe. Image: Wynne Treanor-Kvenvold.





"River Day" 2016 (held on Sept. 19, 2016), hosted by Representative Niki Tsongas, at the Bill Ashe Visitor Facility on the Nashua River within the Study Area. Image left: Audience for presentations portion of the event, that included an update on the Study by Elizabeth Ainsley Campbell, NRWA Executive Director and Study Committee member (seen center in black hat); seated behind Campbell (far left) is then USFWS Deputy Director Jim Kurth. Campbell's remarks were videotaped and posted to the Study Committee's website. Photo: Wynne Treanor-Kvenvold. Image right: Nashua River Wild and Scenic River Study display piece at River Day event, and other events.



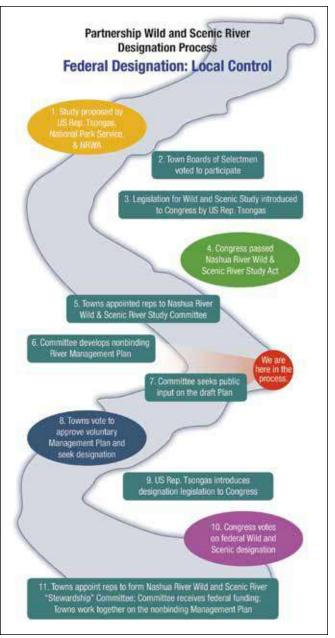
E-invitation to Nashua River Wild and Scenic River Study Public Update and Input Session held on April 27, 2017, emailed to list of approximately 4,000.



"Nashua, Squannacook, & Nissitissit Rivers Should Receive 'Wild & Scenic' Protection" from The Groton Herald, May 19, 2017, by Mary Metzger.



Frontpage of NRWA's Fall 2017 newsletter with story on progress of the Nashua River Wild and Scenic River Study, including graphic created to clarify the designation process. Mailed to 3,000 NRWA supporters and local community offices and libraries, posted to NRWA website, and used as handout at outreach events.



Close-up of Wild and Scenic designation process graphic for NRWA newsletter. Graphic design: Geralyn Miller Design.

### Paddle on the Nashua River



Join Nashua River Wild and Scenic Study Committe members on a free paddle. Pre-registration required.


Monday October 16 - 4:00 to 5:30 PM

Nashua River launching from Nashoba Paddler, LLG

The one-mile stretch of the river we will paddle passes by Groton Place/ Sabine W. Groton Town Forest, Groton School boat house, Surrenden Farm, Dead River and n foin other local officials in learning about the "Outstandingly Remarkable Rese Values" (ORINYs) on the Nashius to see first hand and up-close the many that main rivers eligible for National Park Service Wild & Scenic status. There is perhaps no b vers eligible for National Park Service Wild & Scenic status. There is perhaps no bert my to appreciate these ORRV's them from a boat on the river itself. This is a mig-popartunity to get acquainted with our rivers' natural, cultural, historic, recreational in renic characteristics in the company of one's municipal colleagues and counterports. To a great time of year to paddle on an exceptionally undeveloped stretch of river spiore. Beginner paddlers & those who have never paddled here before are welcome.

The paddle will begin promptly at 4:00 P.M. and last about 90 minutes (please arrive early to sign liability forms & hear boat safety/paddle instruction The paddle is free, but registration is required and spaces are limited to two patown first come first served. To register, contact your Town Administrator. Please direct questions to Al Futterman at alf@NashuaRiverWatershed.org or (978) 448-0299

Nashua River Wild and Scenic River Study Committee invitation sent to municipal officials inviting them on a paddle as part of outreach efforts to town officials.



Flyer for Nashua River Wild and Scenic River Study Committee public input session on Recreation and Scenic outstandingly remarkable resource values, held in October 2017.



Municipal officials paddle held in October 2017. Photo: Martha Morgan.



Flyer for Nashua River Wild and Scenic River Study Committee public input sessions on Biological Diversity and Historical and Cultural outstandingly remarkable resource values, held in November 2017.

THE SUN LOCAL SPORTS SUNDAY, DECEMBER 3, 2017 17

# Move to highlight the Squannacook River

ton flows one of the finest rivers in the United States. It is full of trout and a few bass, with anglers from all over coming to

this area to fish for the prizes found within the banks and it's tributaries.

The Squannacook River starts in West Townsend and empties its con-

tents some nine miles later into the now beautiful Nashua River. This is a secret no more as thousand upon thousand of sportsmen and people who just love the river come here and love its shores.

The folks at the Nashua River Watershed, led by Al Futterman, have done a study to get the river a "Wild and Scenic" designation. Their 34page report pointing out all the

reasons why the river should be is one of the most compressive you will ever read.

The study went over the biodiversity, recreational, scenic historic and cul-

Field &

tural aspects of this fine river. One of the positive things they are going to look at is the rail trail that will be built this spring along the banks.

Also the river can reproduce trout and bass. Brown and brook trout can reproduce here and largemouth bass have for decades in West Groton. Some bass here grow past five pounds.

There were two public meet-ings held this past week about the proposal and citizens gave their thoughts on the project. There was no negative comments, all positive ones, and people added things to help get

the project to go forward. Once this is all completed Futterman and his crew will go to Board of Selectmen in the region and look for approval for them to take this to Town Meeting for approval as well. If they all approve, then it will be on to Washington, D.C.

This designation will help

with projects as far away as a 1/4 mile away from the center of the river.

The Harbor Pond now inundated with weeds could get money to help clean out the weeds and repair the river area to what it used to be.

If designated by the president of the United States, it is hoped it will take place by the summer of 2018 this will allow for federal money to come this way to help with river projects. To see the draft conversa-

tion, or to comment, go to alf@wildandScenicnashuarivers.org.

This has been a good fall hunting shotgun only deer sea-son. It opened last Monday and

will run another week. Hunters are seeing quality deer and lots of them. Well, not all of them, I have not seen one yet but the fat lady has not sung yet.

New Hampshire deer hunters are having a great season. So far they have taken 11,385 deer, which is up 12 percent over last year and the season does not end until the archery season closes Dec. 15.

Hunters are finding deer in all the typical spots like apple orchards, but the white oaks

and acorn crop seems to be best. One hunter, Russ Philbrick of Ashby, took a buck of a life-time. This animal was 11 points, with a well over 20-inch spread, a gross score over 188 inches, and weighed 193 pounds. It is being measured again for status for the top scoring in the North

East Big Bucks Club. Scot Lieb, a New Hampshire resident, did something I had never heard of before but since then I have confirmed it is possible. He shot a pregnant doe There were twins in the sack Biologists state it is a doe that either had a very late breed or more likely never dropped her

Massachusetts hunting and fishing licenses for 2018 are now for sale. You can buy now

I recently was on a local cable channel called the "Buzz," which is fed into homes in Chelmsford and Lowell. The program will air in the very near future. There was talk about deer and bears and we just starting talking salmon when we ran out of time.

Bill Biswanger's email address is bboutdoor 1@aol.com

# The Squannacook River: Protecting a jewel in our own backyard

Nashoba Publishing Posted: 12/08/2017 07:36:35 AM EST

In Townsend and West Groton flows one of the finest rivers in the United States. It is full of trout and a few bass, with anglers from all over coming to this area to fish for the prizes found within the banks and it's tributaries

The Squannacook River starts in West Townsend and empties its contents some nine miles later into the now beautiful Nashua River. This is a secret no more as thousands upon thousands of sportsmen and people who just love the river come here and love its shores.

The folks at the Nashua River Watershed, led by Al Futterman, have done a study to get the river a "wild and scenic" designation. Their 34 page report pointing out all the reasons why the river should be among the National Wild and Scenic River System is one of the most comprehensive you will ever read

The study went over the biodiversity, recreational, scenic historic and cultural aspects of this fine river. One of the positive things they are going to look at is the rail trail that will be built this spring along the banks.

Also the river can reproduce trout and bass. Brown and brook trout can reproduce here and largemouth bass have for decades in West Groton. Some bass here grow past five pounds.

There were two public meetings held this past week about the proposal and citizens gave their thoughts on the project. There were no negative comments, all positive ones, and people added things to help get the project to go forward.

Once this is all completed Futterman and his crew will go to Board of Selectmen in the region and look for approval for them to take this to Town Meeting for approval as well.


If they all approve, then it will be on to Washington, D.C.

This designation will help with projects as far as a quarter-mile away from the center of the river. The Harbor Pond, now inundated with weeds, could get money to help clean out the weeds and repair the river area to what it used to be.

If designated by the president of the United States, it is hoped it will take place by the summer of 2018. This will allow for federal money to come this way to help with river projects.

To see the draft conversation, or to comment, go to wildandscenicnashuarivers.org.

Top: "Move to highlight the Squannacook River" in Lowell Sun, December 3, 2017, by Bill Biswanger. Bottom: Reprinted in the Nashoba Valley Voice on December 8, 2017, titled "The Squannacook River: Protecting a jewel in our own backyard."



NRWA January 2018 monthly e-newsletter with feature article calling for photo and video submissions to be used in connection with the Nashua River Wild and Scenic River Study, sent to list of approximately 4,000.



NRWA January 2018 monthly e-newsletter with feature article calling for photo and video submissions to be used in connection with the Nashua River Wild and Scenic River Study, sent to list of approximately 4,000.




Nashua River Wild and Scenic River Study Committee PSA seeking input on Stewardship Plan, posted to all local cable access channels in the participating communities.



Nashua, Nissitissit, and Squannacook Rivers: FOREVER WILD AND SCENIC

Opening screen of "Nashua, Squannacook, and Nissitissit Rivers: Forever Wild & Scenic", a short informational video being created by the Nashua River Wild and Scenic River Study Committee. It will be posted to YouTube, the Committee's website, NRWA's website, shown on local cable access channels in participating communities, and shown at public outreach events.

Producer: NorthPoint Productions.



Front and back of flyer distributed at public information meetings in Hollis and Brookline, New Hampshire beginning in February 2018.





Nashua River. Photo: Ken Hartlage



Squannacook River. Photo: Joan Wotkowicz



Nissitissit River. Photo: Cindy Knox Photography